STAFF REPORT

DATE: March 20, 2024

RE: 828 Eaton Street (830 Eaton and 404 Margaret Streets)

(permit application # T2024-0073)

FROM: Karen DeMaria, City of Key West Urban Forestry Manager

An application was received requesting the removal of (1) Sapodilla. A site inspection was done and documented the following:

Tree Species: Sapodilla (Manilkara zapota)



Photo of whole tree showing location.



Photos of tree canopy, views 1 & 2.





Two photos of base of tree, views 1 & 2.






Photo of base of tree, view 3.



Photo of gall on main trunk.



Photo of interior of tree canopy, view 1.



Close up photo of woody growth at cut/break area in tree canopy.




Photo of interior of tree canopy, view 2.



Photo of tree canopy, view 3, looking up main trunk.



Photo of main trunk.




Photo of tree canopy, view 4.




Photo of interior of tree canopy, view 3.




Photo of crotch area with gall.




Photo of interior canopy showing gall growth, view 1.




Photo of interior canopy showing gall growth, view 2.




Photo of interior tree canopy, view 4.



Photo of tree trunk and canopy, view 1.




Photo of tree canopy, view 5.




Photo of tree trunk and canopy, view 2.



Photo of tree canopy, view 6.



Photo of tree trunk and canopy, view 3.



Photo of tree trunk and canopy, view 4.



Photo of tree canopy, view 7.

Diameter: 32.4"

Location: 70% (growing in rear yard area, very visible from Margaret

Street, interacts with canopy of neighboring sapodilla tree.)

Species: 100% (on protected tree list)

Condition: 50% (overall condition is fair, lots of gall growth throughout

tree, termites not observed during site visit.)

Total Average Value = 73%

Value x Diameter = 23.6 replacement caliper inches

Application

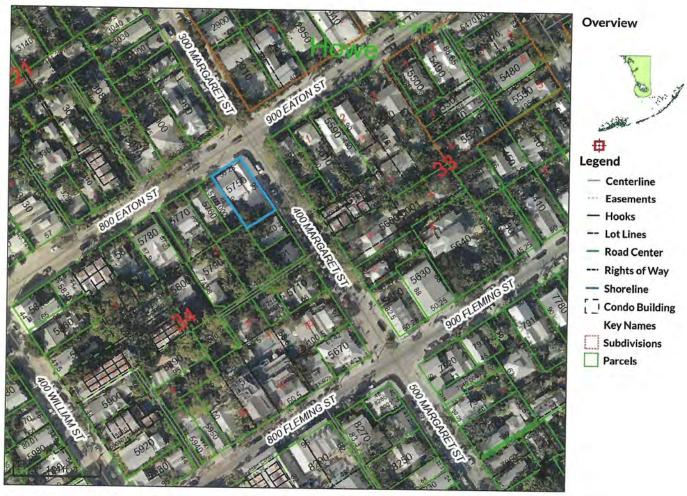


Tree Permit Application

Please Clearly Print All Inform	mation unless in	dicated otherwis	e. Date: FER 26, 2024	
Cross/Corner Stree	5 918-930 E	ATON, 404 M	SAKGARET	
	- MATEURIE	ET @ EATON		
List Tree Name(s) and Quantit		AXI		
Reason(s) for Application () Remov		(Safety () Other,	/Explain below	
() Transplan			y () Other/Explain below	
() Heavy Maintenance Trin			ning/Thinning () Crown Reduction	
Additional Information and			- BALANCE SINCE	
	POST - IDAN	1 TOUR WALL	G, NOW INFESTED	
	WITH TERM	MITES AND	CEANING MORE	
	***************************************	VI CO III	continuo iopopo	
Property Owner Name	WILD KEY	WEST. LLC	(WILLIAM CHRISTOPHER	11/11
Property Owner email Address		VESTO YAHOU		Dyvo
Property Owner Mailing Address	PO BOX 119		ST. FLURIDA 33041	
Property Owner Phone Number	305 393		2017	=
Property Owner Signature	whis will	el .		
*Representative Name				
Representative email Address				_
Representative Mailing Address				_
Representative Phone Number				_
*NOTE: A Tree Representation Authorization	n form must accompa	any this application if	someone other than the owner will be	
representing the owner at a Tree Commission	meeting or picking up	an issued Tree Permit.		
As of August 1, 2022, application fees	are required Sec	hash of southers.	District Control	
, to or ringuot 1, 2022, application rees	are required. See	back of application	i for fee amounts.	
Sketch location of tree (aerial view)	including cross/co	rner street. Please	e identify tree(s) on the property	
regarding this application with colore	d tape or ribbon.			
Í must	,			
114	4	~~		1
· value	ý	826 826	12	
		NOW S	3/11	
N N			1205	
)	in and a	&	0 01.2	1
<i>y</i>	404	250	150	
	NAR	GAZET		
1			Store compo	



Monroe County, FL



Alternate ID 1005967

STORE COMBO

Class

Parcel ID Sec/Twp/Rng 00005750-000000

06/68/25

Property Address 828 EATON St

KEY WEST

District

Brief Tax

KW PT LOT 2 SQR 34 G5-59 G8-534 OR1073-94 OR1085-2315 OR1085-2245/48 OR1285-420/24 OR2287-1726/27 OR2837-

Owner Address WILD KEY WEST LLC

PO Box 417

Key West, FL 33041

Description 1786/87 OR3014-1881

(Note: Not to be used on legal documents)

Date created: 2/29/2024

Last Data Uploaded: 2/29/2024 5:16:48 AM

Developed by Schneider

Monroe County, FL

Disclaimer

The Monroe County Property Appraiser's office maintains data on property within the County solely for the purpose of fulfilling its responsibility to secure a just valuation for ad valorem tax purposes of all property within the County. The Monroe County Property Appraiser's office cannot guarantee its accuracy for any other purpose. Likewise, data provided regarding one tax year may not be applicable in prior or subsequent years. By requesting such data, you hereby understand and agree that the data is intended for ad valorem tax purposes only and should not be relied on for any other purpose.

By continuing into this site you assert that you have read and agree to the above statement.

Summary

Parcel ID 00005750-000000 Account# 1005967 Property ID 1005967 Millage Group Location Address Legal Description 10KW

10KW 828 EATON St, KEY WEST KW PT LOT 2 SQR 34 G5-59 GB-534 OR1073-94 OR1085-2315 OR1085-2245/48 OR1285-420/24 OR2287-1726/27 OR2837-1786/87

OR3014-1881 (Note: Not to be used on legal documents.)

Neighborhood

Property Class Subdivision STORE COMBO (1200) Sec/Twp/Rng Aftordable 06/68/25



Owner

WILD KEY WEST LLC Key West FL 33041

Valuation

A MARKON CONTRACT	2023 Certified Values	2022 Certified Values	2021 Certified Values	2020 Certified Values
+ Market Improvement Value	\$228,457	\$228,457	\$213,008	\$213,008
+ Market Misc Value	\$6,550	\$6,557	\$6.563	\$6,742
+ Market Land Value	\$1,368,467	\$957.927	5912.311	\$775.465
 Just Market Value 	\$1,603,474	\$1,192,941	\$1,131,882	\$995,215
 Total Assessed Value 	\$1,312,235	\$1,192,941	\$1,094,736	\$995,215
- School Exempt Value	\$0	\$0	1247 CACH	200
 School Taxable Value 	\$1,603,474	\$1,192,941	\$0 \$1.131.882	\$995.215

Historical Assessments

Year	Land Value:	Building Value	Yard Item Value	Just (Market) Value	Assessed Value	Exempt Value	Taxable Value	Market B. C. Cher
2022	\$957,927	\$228,457	\$6,557	\$1,192,941	\$1,192,941			Maximum Portability
2021	#040 044	Name of the last	The state of the s	A STATE OF THE STA	51,192,941	\$0	\$1,192,941	50
2021	\$912,311	\$213,008	\$6,563	\$1,131,882	\$1,094,736	\$0	\$1,131,882	\$0
2020	\$775,465	\$213,008	\$6,742	\$995,215	\$995,215	\$0	\$995.215	***
2019	\$738,538	\$217,832	\$6,921	\$963,291	The state of the s	and the second	L. St. State of the St.	\$0
2018	#700 F00		1000	3703,271	5963,291	\$0	\$963,291	\$0
2018 \$738,538 \$211,983	\$211,983	\$7,099	\$957,620	\$957,620	\$0	\$957,620	50	

The Maximum Pertability is an estimate only and should not be relied upon as the actual portability amount. Contact our office to verify the actual portability amount.

Land

Land Use	Number of Units	Unit Type	Frontage	Provide the same of the same o
(1200)	4,774.00	Source Foot	O	Depth

Buildings

Building ID Style Building Type Building Name Gross Sq Ft M.F. - R2/R2 1493 Finished Sq Ft 1358 Stories 2 Floor AVERAGE 216 Condition Functional Obs 0 Economic Obs Depreciation %

Code	Description	Sketch Area	Finished Area	Perimet
FLA	FLOOR LIV AREA	1,358	1.358	0
OPU	OP PR UNFIN LL	60	o	0
OPF	OP PRCH FIN LL	75	0	0
TOTAL		1,493	1,358	0

Exterior Walls ABOVE AVERAGE WOOD Year Built EffectiveYe WD CONC PADS Roof Type GABLE/HIP METAL Roof Coverage Flooring Type Heating Type CONC S/B GRND Full Bathroom

Half Bathro 400 Number of Fire PI

Building ID 39365 Style Building Type 1 STORY STORES / 11C Gross Sa Ft 1139 1 Floo Finished Sq Ft

GOOD Perimeter 168 Functional Obs Degreciation % 40

Code Description Perimete CAN CANOPY CPF COVERED PARKING FIN 242 0

Exterior Walls AB AVE WOOD SIDING Year Built 1938 **EffectiveYearBuilt** Roof Type Roof Coverage Flooring Type Heating Type

Bedrooms 0 Full Bathrooms Half Bathroom 00 400 Number of Fire Pi



Мар



TRIM Notice

2023 TRIM Notice (PDF)

The Monroe County Property Appraisers of five maintaine data un property within the County solely for the purpose of fulfilling its responsibility to secure a just valuation for advalorent ascuracy for any other purpose. Likewise, data provided regarding one tax year may not be applicable in prior or subsequent years. By requesting such data, you hereby understand and agree that the 1 User Privacy Policy | GDPR Privacy Notice Last Data Upload: 2/29/2024, 5:16:46 AM

Contact Us





Department of State / Division of Corporations / Search Records / Search by Entity Name /

Detail by Entity Name

Florida Limited Liability Company

WILD KEY WEST, LLC

Filing Information

Document Number

L11000104838

FEI/EIN Number

45-3235568

Date Filed

09/13/2011

Effective Date

09/13/2011

State

FL

Status

ACTIVE

Principal Address

828 EATON STREET KEY WEST, FL 33040

Changed: 04/19/2013

Mailing Address

P.O. Box 1192

KEY WEST, FL 33041

Changed: 02/03/2016

Registered Agent Name & Address

WILD, WILLIAM C 828 EATON STREET KEY WEST, FL 33040

Address Changed: 04/19/2013 Authorized Person(s) Detail

Name & Address

Title MGRM

WILD, WILLIAM C 828 EATON STREET KEY WEST, FL 33040

Annual Reports

Report Year

Filed Date