

# THE CITY OF KEY WEST PLANNING BOARD

# **Staff Report**

**To:** Chair and Planning Board Members

**From:** Kevin Bond, AICP, LEED Green Associate, Senior Planner

**Through:** Thaddeus Cohen, Planning Director

**Meeting Date:** May 21, 2015

Agenda Item: Future Land Use Map (FLUM) Amendment – 801-807 Fleming Street

(RE # 00005930-000000; AK # 1006157) — A request to amend the comprehensive plan future land use map (FLUM) category from Historic Residential (HR) to Historic Commercial (HC) on property located at 801-807 Fleming Street pursuant to Chapter 90, Article VI, Division 3 of the Land Development Regulations of the Code of Ordinances of the City of

Key West, Florida

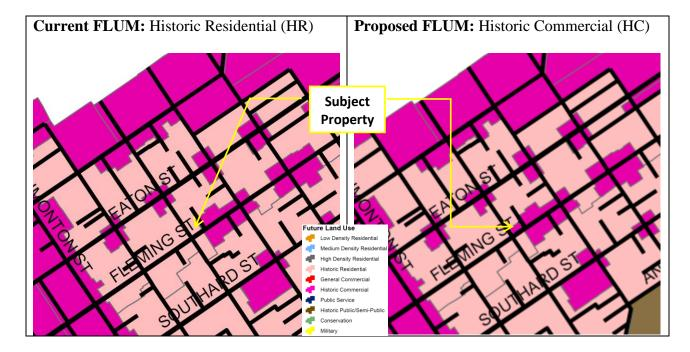
**Request:** A site-specific amendment to the comprehensive plan future land use map

from Historic Residential (HR) to Historic Commercial (HC)

**Applicant:** Trepanier & Associates, Inc.

**Property Owner:** Tom Talomaa, 801 Fleming Street LLC

**Location:** 801-807 Fleming Street (RE # 00005930-000000; AK # 1006157)



# **Background:**

The property, located at the northern corner of Fleming and William Streets, consists of two buildings each with a single-family residence according to Monroe County Property Appraiser records. The property is located within the historic district and the buildings are contributing structures built in 1889 and 1892 according to the City's 2011 Historic Resources Survey. Historic uses of the property over the last 100 years include residential dwellings, stores, a restaurant, a grocery and a cigar factory according to Sanborn maps from 1892 to 1961. More recent uses of the property include residential and retail (1995-2008) and general service (1995-2001) based on City business tax receipts. The prior zoning of the property between 1985 and 1997 was HP-3, which was the light commercial historic preservation district.

# **Request / Proposed Map Amendment:**

The applicant is requesting an amendment to the City's Comprehensive Plan Future Land Use Map (FLUM) for the subject property. The current FLUM category is Historic Residential (HR). The proposed FLUM category is Historic Commercial (HC). Concurrent with the FLUM amendment, the applicant is also requesting an amendment to the City's Official Zoning Map for the subject property. The current zoning is Historic Medium Density Residential (HMDR). The proposed zoning is Historic Neighborhood Commercial – Old Town NE & SE (HNC-2). If approved, the request would result in an expansion of the existing adjacent HC FLUM and HNC-2 Zoning District.

# **Surrounding FLUM and Uses:**

North: Historic Residential (HR), Single-family residential use

South: Historic Residential (HR), Multifamily residential and nonconforming hotel uses

**East:** Historic Commercial (HC), Multifamily residential use **West:** Historic Residential (HR), Church and residential uses

# **Future Land Use Map (FLUM) Amendment Process:**

Development Review Committee: March 26, 2015
Planning Board: May 21, 2015
If denied, then appeal may be filed within 10 calendar days.

City Commission (1st Reading/Transmittal)

Render to DEO

DEO Review

June 19, 2015

10 working days

Up to 60 days

City Commission (2nd Reading/Adoption) Within 180 days after ORC

Local Appeal Period: 30 days

Render to DEO 10 working days DEO Review: Up to 45 days

DEO Notice of Intent (NOI) Effective when NOI posted to DEO website

### **Analysis:**

The purpose of Chapter 90, Article VI, Division 3 of the Land Development Regulations (the "LDRs") of the Code of Ordinances (the "Code") of the City of Key West, Florida (the "City") is to provide a means for changing the boundaries of the Future Land Use Map (FLUM) of the Comprehensive Plan (i.e., specific comprehensive plan amendment) consistent with Chapter 163 of the Florida Statutes (F.S.). It is not intended to relieve particular hardships nor to confer

special privileges or rights on any person, but only to make necessary adjustments in light of changed conditions. In determining whether to grant a requested amendment, the City Commission shall consider, in addition to the factors set forth in this division, the consistency of the proposed amendment with the intent of the Comprehensive Plan.

Pursuant to Code Section 90-556(a), the Planning Board, regardless of the source of the proposed change in the Comprehensive Plan, shall hold a public hearing thereon with due public notice as described in Code Chapter 90, Article VI, Division 3. The Planning Board shall consider recommendations of the City Planner, City Attorney, Building Official and other information submitted at the scheduled public hearing. The Planning Board shall transmit a written report and recommendation concerning the proposed change in the Comprehensive Plan to the City Commission for official action. In its deliberations the Planning Board shall consider the criteria in Code Section 90-555.

# <u>Criteria for Approving Amendments to Comprehensive Plan Future Land Use Map pursuant to Code Section 90-555</u>

In evaluating proposed changes to the Comprehensive Plan FLUM, the City shall consider the following criteria:

(1) Consistency with plan. Whether the proposal is consistent with the overall purpose of the Comprehensive Plan and relevant policies within the Comprehensive Plan, including the adopted infrastructure minimum levels of service standards and the concurrency management program.

Consistency with the overall purpose of the Comprehensive Plan

The City's Comprehensive Plan (the "Plan") was developed in response to the requirements of the Local Government Comprehensive Planning and Land Development Regulation Act (Chapter 163, Part II, Florida Statutes). The Plan and its updates are consistent with the State, Regional and County plans; and serves as the basis for all land development decisions within the City of Key West. In addition to fulfilling legislative requirements, the City's Plan:

- protects and maintain its natural, historic and cultural resources;
- preserves its community character and quality of life;
- ensures public safety, and;
- ❖ directs development and redevelopment in an appropriate manner.

The proposed FLUM amendment would not be inconsistent with the overall purpose of the Plan.

Consistency with relevant policies within the Comprehensive Plan

The proposed FLUM amendment would be consistent with the following relevant policies within the Comprehensive Plan:

- Policy 1-1.1.1: Planning Horizons.
- Policy 1-1.1.4: Affordable Housing and Compact Development Incentives.
- Policy 1-1.1.6: Historic Preservation Areas.
- Policy 1-1.2.1: Provide Access to Goods and Services and Protect Residential Areas from the Adverse Impacts of Transition in Land Use.
- Policy 1-1.2.2: Promote Orderly Land Use Transition.

 Policy 1-1.3.2: Designate Various Types of Mixed Use Commercial Nodes to Accommodate Diverse Commercial Uses.

Consistent with the adopted infrastructure minimum LOS standards and concurrency

The applicant's concurrency analysis concludes that the demand for some public facilities would increase and some would decrease. However, the small size of the property (0.10 acres) limits the maximum development potential, so any increased demand would be relatively small. Therefore, the projected impacts of the land uses allowed by the proposed FLUM amendment are not anticipated generate public facility needs that would trigger capital improvements.

(2) Conformance with ordinances. Whether the proposal is in conformance with all applicable requirements of the Code of Ordinances.

The conformity of the proposed FLUM amendment with all applicable requirements of the City Code is being evaluated herein. The submitted application contains all of the information requirement by Code Section 90-554 for FLUM amendments.

(3) Changed conditions. Whether, and the extent to which, land use and development conditions have changed since the Comprehensive Plan's effective date and whether such conditions support or work against the proposed change.

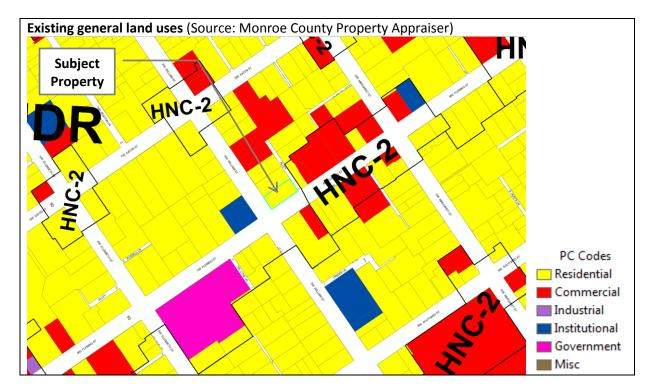
The Comprehensive Plan was adopted on March 5, 2013 and became effective on May 2, 2013. The new Future Land Use Map maintained the residential FLUM category that the property has had since the 1994 Comprehensive Plan and the 1997 Land Development Regulations. Prior to that, the property was zoned HP-3, which allowed residential uses as-of-right and allowed commercial and institutional uses as a special exception (similar to a conditional use). The Sanborn maps document a historical mix of residential and commercial uses on the property. While land use and development conditions may not have changed much since the effective date of the 2013 Comprehensive Plan, the Plan does have policies that support expanding opportunities for mixed uses and reducing automobile dependency while promoting walkable communities.

(4) Land use compatibility. Whether, and the extent to which, the proposal would result in any incompatible land uses, considering the type and location of uses involved.

The property is currently used residentially, but there is documentation of prior commercial uses. The proposed HC FLUM and HNC-2 Zoning District would allow for mixed uses, but prohibit transient uses and bars that would potentially be incompatible with the surrounding land uses. The map below shows the general land uses of property within 300 feet of the subject property. Allowed uses within the proposed HNC-2 Zoning District are listed in Code Sections 122-837 and 122-838.

Pursuant to Code Section 122-836, the historic neighborhood commercial district (HNC-2) is restricted to small offices, neighborhood shops, restaurants with very limited seating, or other commercial uses similar in character to traditional neighborhood commercial services, which have very limited square footage and generate low volumes of traffic. In the future, in-fill within the HNC-2 district shall be strictly governed by performance criteria which ensures continued land use compatibility and stability within and among adjacent residential areas.

The HNC-2 district mixed use subareas are comprised of both residential and commercial activities and shall continue to be allowed to develop as mixed use neighborhood centers. Qualitative and quantitative performance criteria shall be used to prevent encroachment by incompatible commercial uses characterized by excessive scale and intensity.



(5) Adequate public facilities. Whether, and the extent to which, the proposal would result in demands on public facilities and services, exceeding the capacity of such facilities and services, existing or programmed, including transportation, water and wastewater services, solid waste disposal, drainage, recreation, education, emergency services, and similar necessary facilities and services. Approval of a plan amendment does not constitute a concurrency determination, and the applicant will be required to a concurrency determination pursuant to Code Chapter 94.

The applicant's concurrency analysis concludes that the demand for some public facilities would increase and some would decrease. However, the small size of the property (0.10 acres) combined with the existing historically-contributing structures means that the any increased demand on public facilities would be relatively small. Therefore, the proposed FLUM amendment is not anticipated to result in the capacity of any public facilities being exceeded.

(6) Natural environment. Whether, and to the extent to which, the proposal would result in adverse impacts on the natural environment, including consideration of wetlands protection, preservation of groundwater aquifer, wildlife habitats, and vegetative communities.

The property does not contain any wetlands or groundwater aquifers. Any impacts on vegetative communities would be reviewed and mitigated at the time of a proposed

development. The proposed FLUM amendment is not expected to result in adverse impacts on the natural environment.

# (7) *Economic effects*. Whether, and the extent to which, the proposal would adversely affect the property values in the area or the general welfare.

The taxable values of property within residential zoning districts is comparable to the taxable values of property within mixed use neighborhood commercial zoning districts in the area. The proposed FLUM amendment is not expected to adversely affect the property values in the area or the general welfare.

# (8) Orderly development. Whether the proposal would result in an orderly and compatible land use pattern. Any negative effects on such pattern shall be identified.

The proposed FLUM amendment would result in the extension of an existing area within the HC FLUM category, rather than create an isolated parcel with this designation. There is documentation of historic commercial and residential uses of the subject property over a 100+ year span of time. Orderly future development of the property would be ensured through the application of the City's LDRs and the historic district design guidelines.

# (9) Public interest; enabling act. Whether the proposal would be in conflict with the public interest, and whether it is in harmony with the purpose and interest of this subpart B and its enabling legislation.

The proposed FLUM amendment would not be in conflict with the public interest, and would be in harmony with the purpose and interest of the LDRs.

# (10) Other matters. Other matters which the planning board and the city commission may deem appropriate.

The main result of the proposed FLUM amendment and the related zoning map amendment would be opening up the possibility of limited commercial uses on the subject property, such as business and professional offices, commercial retail, medical services, restaurants and veterinary medical services without outside kennels; all of which are currently prohibited by the existing FLUM and zoning. Hotels, motels, transient lodging, bars and lounges are prohibited within the proposed zoning district.

### **RECOMMENDATION:**

The Planning Department, based on the criteria established by the Comprehensive Plan and the Land Development Regulations, recommends to the Planning Board that the request to amend the Comprehensive Plan Future Land Use Map (FLUM) be **APPROVED.** 

# **Draft Resolution**

# PLANNING BOARD RESOLUTION NO. 2015-

A RESOLUTION OF THE KEY WEST PLANNING BOARD RECOMMENDING APPROVAL OF AN ORDINANCE OF THE CITY OF KEY WEST, FLORIDA, AMENDING THE COMPREHENSIVE PLAN FUTURE LAND USE MAP (FLUM) CATEGORY FROM HISTORIC RESIDENTIAL (HR) TO HISTORIC COMMERCIAL (HC) ON PROPERTY **LOCATED AT 801-807 FLEMING STREET (RE # 00005930-**000000; AK # 1006157) PURSUANT TO CHAPTER 90, **ARTICLE** VI, **DIVISION** 3 **OF** THE DEVELOPMENT REGULATIONS OF THE CODE OF ORDINANCES OF THE CITY OF KEY WEST, FLORIDA; PROVIDING FOR SEVERABILITY; PROVIDING FOR REPEAL OF INCONSISTENT PROVISIONS; PROVIDING FOR AN EFFECTIVE DATE

WHEREAS, the property located at 801-807 Fleming Street (RE # 00005930-000000; AK # 1006157) is currently located within the Historic Residential (HR) Future Land Use Map (FLUM) category; and

WHEREAS, the applicant initiated the proposed FLUM amendment to change the property to the adjacent Historic Commercial (HC) FLUM category; and

**WHEREAS**, the Planning Board held a noticed public hearing on May 21, 2015, where based on the consideration of recommendations by the City Planner, City Attorney and other information submitted at the hearing, the Planning Board recommended approval of the proposed FLUM amendment; and

WHEREAS, the Planning Board determined that the proposed FLUM amendment: is consistent with the Comprehensive Plan; is in conformance with all applicable requirements of the Code of Ordinances; was not stimulated by changed conditions after the effective date of the existing regulations; will promote land use compatibility; will not result in additional demand on Page 1 of 3

Resolution No. 2015-

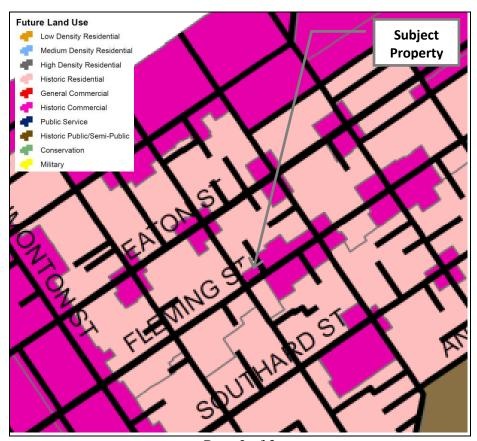
_	Chair
	Planning Director

public facilities; will have no impact on the built environment; will not negatively impact property values or the general welfare; will result in more orderly and compatible land use patterns; and is in the public interest.

# NOW, THEREFORE BE IT RESOLVED by the Planning Board of the City of Key West, Florida:

**Section 1.** That the above recitals are incorporated by reference as if fully set forth herein.

**Section 2.** That the Comprehensive Plan Future Land Use Map (FLUM) of the City of Key West, Florida is hereby recommended for amendment for property located at 801-807 Fleming Street (RE # 00005930-000000; AK # 1006157) from Historic Residential (HR) to Historic Commercial (HC), and will appear as follows:



Page 2 of 3 Resolution No. 2015-

\_\_\_\_\_ Chair \_\_\_\_\_ Planning Director

Section 3. This resolution shall go into effect in	mmediately upon its passage and			
adoption and authentication by the signatures of the presiding officer and the Clerk of the Board.				
Read and passed on first reading at a regular meeting he	eld this 21st day of May, 2015.			
Authenticated by the Chair of the Planning Board and t	he Planning Director.			
Richard Klitenick, Planning Board Chair	Date			
Attest:				
Thaddeus Cohen, Planning Director	Date			
Filed with the Clerk:				
Cheryl Smith, City Clerk	Date			
Page 3 of 3 Resolution No. 2015-				
Resolution No. 2015-	Chair			

\_ Planning Director

# **Application**

February 27, 2015

Kevin Bond, AICP, Acting Planning Director City of Key West 3140 Flagler Avenue Key West, FL 33040

**RE:** 801-807 Fleming St.

**Future Land Use Map and Zoning Map Amendments** 



Dear Mr. Bond:

Please accept this letter as an official request to initiate legislative procedures in accordance with the Land Development Regulations, Chapter 90, Article VI- Amendments.

Included herein are application materials to support the following requests:

- 1. Amend the Comprehensive Plan Future Land Use Map category for the above referenced property from Historic Residential to Historic Commercial.
- 2. Amend the Zoning Map category for the above referenced property from Historic Medium Density Residential to Historic Neighborhood Commercial-2.

The application materials address the relevant criteria for approving the amendment to the Comprehensive Plan Future Land Use map in accordance with Chapter 90, Article VI, Division 3 and for approving the amendment to the Official Zoning map in accordance with Chapter 90, Article VI, Division 2 of the City of Key West Land Development Regulations.

Thank you in advance for your consideration.

Best Regards,

Kevin Sullivan, AICP

# Site Specific Comprehensive Plan **Future Land Use Map Amendment**

Pursuant to Chapter 90, Article VI, Division 3 City of Key West Land Development Regulations.

801-807 Fleming Street. (RE No. 00005930-000000)

1

2

3

4 5

6 7

8

9

10

11

12

13

14 15

16

17

18

19

20

21 22

23

24

25 26

27

28

29

30

31

32

33

34

35

36 37

38 39

40

41 42


43

44 45

### Project Description (Sec. 90-551):

Trepanier & Associates, Inc., on behalf of the property owner, 801 Fleming Street, LLC, seeks a site specific future land use map amendment for property known as 801-807 Fleming Street. This property is currently zoned Historic Medium Density Residential ("HMDR") and has a Future Land Use Map designation of Historic Residential ("HR"). One side of the property is adjacent to HMDR zoning & HR future land use; the other side is adjacent to Historic Neighborhood Commercial ("HNC") zoning and Historic Commercial ("HC") future land use district. There are currently two (2) existing "Snow Bird" dwelling units on site.

The character of the surrounding community is residential with corner HNCzoned commercial properties. The corners in the vicinity have historically and currently been comprised of mixed residentialcommercial uses. The four corners of the William and Fleming Streets intersection specifically have historically all commercial uses at various points in time<sup>1</sup>. Over the years the building at 801 Fleming has been converted from residential to commercial and vice versa many times. The property has been mixed use as recently as the 1982<sup>2</sup>.



The property has historically operated as mixed use property (commercial and residential) dating as far back as 19123. The cycle of use between residential and commercial continued into the "recessional" years of the '70's & 80's when it cycled into residential use. It just







TREPANIER

LAND USE PLANNING DEVELOPMENT CONSULTANTS

1 1912, 1926, 1942 and 1962 Sanborn maps

<sup>2</sup> Polk City Directory 1981-82

<sup>3 1912</sup> Sanborn fire insurance map

 happened to be residential at the time the first comprehensive plan was drafted and the property was identified and captured by the plan as, the then use, residential. Many of the cross streets along Fleming and Eaton Streets in this neighborhood are Historical Commercial. The surrounding cross streets for Fleming and Eaton Streets in this neighborhood have all been Historic Commercial in the past with a Historic Commercial FLUM.

Application and Fee (Sec. 90-554): \$6,000.00

# (1) Property Description:

**Legal Description:** On the Island of Key West, known as all that Part of Lot Four

(4) Square Thirty-Four (34) according to diagram of William A. Whitehead delineated in February, 1829, described as follows: Commencing at the corner of William and Fleming Streets, and runs thence in a Northeasterly direction on Fleming Street 95 feet; thence at right angles in a Northwesterly direction parallel with William Street 44 feet; thence at right angles in a Southwesterly direction 95 feet out to William Street; thence at right angles in a Southeasterly direction along William Street

44 feet to the Point of Beginning<sup>4</sup>.

Site Address: 801-807 Fleming St. (NW corner of Fleming and William St.)

**Real Estate (RE):** 00005930-000000

Alternate Key: 1006157

Total Land Area: 4,180 sq. ft.

Flood zone: X-zone

**Historic Resources:** The property is located within the Historic Medium Residential

District and is listed as a contributing historic structure within

the Historic Resources Survey of the City of Key West.

**Encumbrances:** The owner and applicant are unaware of any variances,

easements, deed restrictions or other encumbrances on the

property.

### (2) Comprehensive Plan Land Use:

- Current: Historic Residential Future Land Use District ("HR")
- Proposed: Historic Commercial Future land Use District ("HC")

### (3) Zoning District:

- Current: Historic Medium Density Residential ("HMDR")
- Proposed: Historic Neighborhood Commercial ("HNC-2")

<sup>&</sup>lt;sup>4</sup> Exhibit A- Warranty Deed

# 1 (4) Land Use: 2 3 • Pa 4 5 6 7 8 • Cu 9

10

11 12 13

14 15

16

17 18

19 20

21

22

23

24 25 26

27 28

29 30

31

32

33

34 35

36

37

38

39 40

41 42 43

44 45 46

47

48

49

Past:

i. 1912 Sanborn: Mixed Useii. 1926 Sanborn: Mixed Useiii. 1942 Sanborn: Mixed Use

iv. 1970 Polk County Directory: Mixed Use

Current: ResidentialProposed: Mixed Use

# (5) Disclosure of ownership

Name of Applicant:

Trepanier and Associates, Inc. Owen Trepanier, President

Richard Puente, Vice President

Address of Applicant:

1421 1st Street, Unit 101. Key West, FL 33040

Agent Phone #:

305-293-8983 Fax: 305-293-8748

Email Address:

kevin@owentrepanier.com

Name of Owner:

801 Fleming Street, LLC<sup>5</sup>

Tom Talomaa, Managing Member

Address of Owner:
Agent Phone #:

520 Southard St., Key West, FL 33040 C/o 305-293-8983 Fax: C/o 305-293-8748

Email Address:

C/o kevin@owentrepanier.com

# (6) Justification

### a. Comprehensive plan consistency.

No increase in density is associated with the proposed change; residential density of Historic Residential and Historic Commercial are both 16 units per acre. The proposed change is consistent with Goal 1-1 as it represents an orderly extension of the adjacent and existing node of Historic Commercial future land use to the intersection of Williams and Fleming streets; more adequately ensuring availability of a mixed use commercial node at this intersection, and furthering the pedestrian-oriented goals of the community's Comprehensive Plan, the Strategic Plan, and the Sustainability Plan. The proposed change will be consistent with the historic use of the property; accommodating both residential and neighborhood commercial uses along this major pedestrian and vehicular thoroughfare. The proposed change is consistent with the Comprehensive Plan's policy of promoting compact infill development.

The full Comprehensive Plan consistency analysis is presented under the criteria for approval in Section 90-555(1) below.

# b. Impact on surrounding properties and infrastructure.

The subject property is 4,180 square feet, if the application is approved this will represent a 6% increase in area to the existing, adjacent Historic Commercial

<sup>&</sup>lt;sup>5</sup> Exhibit B

district (68,602 square feet). Compatibility with adjacent residential property to the North will be insured in accordance with design principles and criteria in Comprehensive Plan Policy 1-1.2.1, Policy 1-1.2.2 and Policy 1-1.9.5. No impact is anticipated on other adjacent properties as they are currently designated Historic Commercial.

Surrounding Properties			
Adjacency	Existing Use	Future Land Use	Zoning
North	Residential	Historic Residential	HMDR
South	Public Right of Way	NA	NÄ
East Residential Historic Commercial HNC-2			
West	Public Right of Way	NA	NA

Levels of Service - Based on the evaluation criteria of Sec. 90-555(5) the impacts of the proposed changes are generally summarized as follows:

- The proposed change is expected to increase demand on the surrounding transportation system (188 trips/1k sq. ft./day)...
- The proposed change is expected to increase demand for Potable Water (403 gallons/ day).
- The proposed change is expected to decrease Wastewater supply (63 gal/capita/day).
- The proposed change is expected to increase Solid Waste supply (61.4 lbs/capita/day).
- The proposed change is not expected to impact Stormwater LOS.
- The proposed change is not expected to impact Recreation LOS.

As demonstrated in Section 90-555(5) (below) adequate public facilities are available to provide service to the development and the request is consistent with adopted infrastructure minimum levels of service standards.

### c. Avoidance of special treatment.

1. Single out a small piece of land and confer special and privileged treatment not provided to abutting properties with similar characteristics and land use relationships;

No special or privileged treatment will be conferred through approval of the request. If the request is granted, the property's mixed use nature will be restored and it will share the same obligations and privileges as other Historic Commercial/ HNC-2 properties abutting it and as found elsewhere in the City of Key West.

2. Provide for land use activities which are not in the overall public interest but only for the benefit of the landowner;

As mentioned above, no singling out will be conferred through approval of the request. The change will act to recognize the historic mixed-use nature of the property, and further the pedestrian-oriented goals of the City of Key West. The request does not confer any land use activities not already provided to the Historic Commercial future land use district as

adopted in the Comprehensive Plan. Detailed analysis is provided in criteria for approval, Section 90-555, below.

d. Undeveloped land with similar comprehensive plan future land use map designation. The amount of undeveloped land in the general area and in the city having the same zoning classification as that requested shall be stated.

Of the 130 parcels located within 300 feet<sup>6</sup> two (2) are undeveloped<sup>7</sup>.

FLUM	RE. No.	Zoning	Size (sq.ft.)
HR	00008760-000000	HMDR	6,691
HC	00005970-000000	HNC-2	3,317

Criteria for Approval (Section 90-555)

- (1) Consistency with plan. Whether the proposal is consistent with the overall purpose of the comprehensive plan and relevant policies within the comprehensive plan, including the adopted infrastructure minimum levels of service standards and the concurrency management program
  - a. Consistency with Comprehensive Plan.

Policy 1-1.1.9: Allowed Uses in Historic Neighborhood Commercial:

Approval of the request will be more consistent with the historic use of the property; accommodating both residential and neighborhood commercial uses along this major thoroughfare.

Policy 1-1.3.2: Designate Various Types of Mixed Use Commercial Nodes to Accommodate Diverse Commercial Uses.

Approval of the request will more adequately ensure availability of a mixed use commercial node at the intersection of Fleming St. and William St.

Policy 2-1.1.3: Dense Urban Land Area.

- The City of Key West is a substantially developed dense urban land area and is thereby exempted from transportation concurrency requirements for roadways. The City recognizes that its development characteristics make substantive expansion of capacity of the roadway system prohibitive. The City will therefore prioritize improving the safety and function of existing roads and multi-modal transportation improvements (i.e. transit, air, boat, bicycles, pedestrianism, mixed-use development) as its primary strategies for addressing current and projected transportation needs.
- b. Consistency with adopted infrastructure minimum levels of service standards

Levels of Service - Based on the evaluation criteria of Sec. 90-555(5) the impacts of the proposed changes are generally summarized as follows:

<sup>6 300</sup> ft radius report-MCPA

<sup>&</sup>lt;sup>7</sup> Categorized as 'vacant' by Monroe County Property Appraiser

- The proposed change is expected to increase demand on the surrounding transportation system (188 trips/1k sq. ft./day)..
- The proposed change is expected to increase demand for Potable Water (403 gallons/ day).
- The proposed change is expected to decrease Wastewater supply (63 gal/capita/day).
- The proposed change is expected to increase Solid Waste supply (61.4 lbs/capita/day).
- The proposed change is not expected to impact Stormwater LOS.
- The proposed change is not expected to impact Recreation LOS.

As demonstrated in Section 90-555(5) (below) adequate public facilities are available to provide service to the development and the request is consistent with adopted infrastructure minimum levels of service standards.

c. Concurrency management program.

The request is consistent with the concurrency management program of Objective 9-1.5. Specific concurrency applications in accordance with Section 94-32 may be required for specific future development plans. No Plans are proposed as part of this application. At this time, no system improvements are anticipated as a result of the proposed change as evidenced in the findings of Section 90-555(5), below.

(2) Conformance with ordinances. Whether the proposal is in conformance with all applicable requirements of the Code of Ordinances.

The proposal is in conformance with the procedures for amending the Comprehensive Plan as demonstrated herein. The proposal is in conformance with the procedures for amending the Land Development Regulations as demonstrated in the accompanying Zoning map amendment application.

(3) Changed conditions. Whether, and the extent to which, land use and development conditions have changed since the comprehensive plan's effective date and whether such conditions support or work against the proposed change.

The effective date of the Land Development Regulations is July 3, 1997. The Comprehensive Plan was adopted on March 5, 2013. Both the comp plan and the LDRs are "Living Documents" that are, by their very nature, designed to evolve and change with the community's goals.

In this case, the community has experienced wild fluctuations in the economy and a concerted shift back to more historical and sustainable sidewalk- & pedestrian-oriented development. The subject site has historically been a sidewalk-oriented mixed-use property. The property owner seeks to restore the historic nature and further the community's related goals.

(4) Land use compatibility. Whether, and the extent to which, the proposal would result in any incompatible land uses, considering the type and location of uses involved.

The proposed map amendment would serve to extend the adjacent Historic Commercial District to the intersection of Williams and Fleming St. The proposed map amendment would serve to extend the adjacent Historic Commercial District to the intersection of William and Fleming and restore the historic mixed-use nature of the property for neighborhood-oriented commercial uses. Within this district, similar historic neighborhood commercial corners exist throughout the immediate vicinity and compatibility is demonstrated by the success of this "New Urbanist" approach to community development.

The entire of the New Urbanist - Andrés Duany type pedestrian-oriented community development patterns are heavily modeled after the autochthonous Old Town Key West development. The proposed change is not a creation of something new to be tested for compatibility, but it is recognition of the successful historic development pattern that is now the model for superior community development world-wide.

The request restores the historic potential for neighborhood commercial uses on the property. Similar circumstances exist throughout the immediate vicinity and compatibility is normally addressed in accordance with Comprehensive Plan Policy 1-1.2.1, Policy 1-1.2.2 and Policy 1-1.9.5. Therefore, the proposal will not result in any incompatible land uses because existing instances of Historic Commercial abutting Historic Residential can be found throughout the City and existing design regulations in the Land Development Regulations specifically address compatibility via the implementing language in the Comprehensive Plan.





Figure 1 Future Land Use Map

Comprehensi	ve Plan- Future Land Use Comparison		
Existing	Proposed		
Historic Residential	Historic Commercial		
Maximum Density	Maximum Density		
16 dwelling units per acre	16 dwelling units per acre		
Maximum F.A.R.	Maximum F.A.R.		
0.0	0.9		
Allowable uses in areas designated	Areas zoned Historic Neighborhood Commercial within the		
Historic Residential are single family,	Historic Commercial Future Land Use District are intended to		
duplex and multi-family residential that	accommodate both residential and neighborhood commercial		
preserve the historic character and	uses typically located along major thoroughfares which lead		
quality of the Historic Preservation	into or are adjacent to the central core commercial area of the		
District central residential community.	City of Key West. Residential activities within this designated		
Accessory uses, including approved	area include single family and duplex structures and multiple-		
home occupations and customary	family structures. Commercial uses generally permitted in the		
community facilities are also allowed.	area include:		
Transient uses are not permitted	Professional Offices		
	2. Restaurants		
	<ol><li>Banking and financial institutions</li></ol>		
	Personal and Service shops		
	5. Specialty shops		
	<ol><li>Retail sales and service, excluding automotive sales</li></ol>		

and services as well as drive-in or drive-through restaurants, theaters or other drive-in facilities which potentially generate similar traffic flow problems

7. Transient living accommodations

3.

The HNC zoned areas may also accommodate community facilities.

Within HNC areas redevelopment or conversion of permanent housing structures to transient residential (excepting HNC-2 areas which do not allow transient uses), office, or other allowable commercial uses shall be permitted only if no on-site reduction in housing units for permanent residents occurs. The allowable maximum residential density shall be sixteen (16) units per acre. The maximum intensity for nonresidential activities shall not exceed a floor area ratio of 1.0 as stratified above (.8, .9, or 1.0) considering floor area allocated to all such uses. Performance standards shall be included in the Land Development Regulations which restrict the allowable neighborhood commercial uses to very limited square footage in order to maintain land use compatibility with residential uses in the vicinity. In addition, the performance standards shall incorporate other qualitative and quantitative standards which protect residential properties.

1

Land Use Compatibility Analysis	HR / HMDR	HC / HNC-2
Permitted Uses		
Single-family and two-family residential dwellings.	X	X
Multiple-family residential dwellings.	Х	X
Group homes with less than or equal to six residents (section 122-		
1246).	X	X
Places of worship.		Х
Business and professional offices.		X
Commercial retail low intensity		
less than or equal to 2,500 square feet.		X
Medical services.		X
Parking lots and facilities.		X
Veterinary medical services, without outside kennels.		X
Parks and recreation, active and passive on the Truman Waterfront		
parcel, only		X
Conditional Uses		
Group homes with seven to 14 residents (section 122-1246).	X	X
Cultural and civic activities.	Х	X
Educational institutions and day care.	Х	X
Nursing homes/rest homes and convalescent homes.	X	X
Parks and recreation active and passive.	X	X
Places of worship.	X	
Protective services.	X	X
Public and private utilities.	X	X
Parking lots and facilities.	X	
Commercial retail low intensity 2,500 to 5,000 square feet.		X
Restaurants, excluding drive-through.		X

# (5) Adequate public facilities. Whether, and the extent to which, the proposal would result in demands on public facilities and services, exceeding the capacity of such facilities and services, existing or programmed, including

# • Policy 2-1.1.1- Transportation

The maximum predicted potential trip generation of the current land use is less than the maximum predicted potential trip generation from the proposed land use. Transportation impacts are expected to rise with an increase in potential for neighborhood commercial activity. It is expected that the impact will be offset by non-vehicular means of transportation based largely in part to the location of the property in the Historic downtown.

 The LOS analysis concludes that overall trip generation from the site will be expected to increase as part of the proposal; however, it should not result in a substandard LOS for any affected City roads.

Designation	Residential		Commercial		Total
Designation	Rate	Trips	Rate	Trips	i otai
HR	10 trips/unit	10 trips/unit x 2 units = 20 trips	N/A	0.0	20 Trips
НС	10 trips/unit	10 trips/unit x 2 units = 20 trips	50 trips/1k sq.ft./day	50 trips/1k sq. ft./day x 3,762 sq.ft. = 188 trips	208 trips

Policy 2-1.1.1		
Roadway Facilities	Min LOS Standard Peak Hour	
City Urban Collectors	D	

# Policy 4-1.1.2.C – Water

Summary Response: The Potable Water Level of Service is identical for the current and the proposed land use category; therefore, it is not expected that the proposal will result in excess capacity on this public facility.

Designation	Residential		Commercial		Total
Designation	LOS	Capacity <sup>8</sup>	Rate	Capacity	Total
HR	100 gal/capita/day	4.03 capita x 100 gal = 403 gal	N/A	0.0	403 gal
НС	100 gal/capita/day	4.03 capita x 100 gal = 403 gal	100 gal/capita/day	4.03 capita x 100 gal = 403 gal	403 gal

<sup>&</sup>lt;sup>8</sup> For the purposes of LOS, "capita" was calculated as *maximum* density x persons / household using the 2009-2013 US Census Data - 2.63 persons per household

Policy 4-1.1.2.A- Sanitary Sewage Summary Response: The expected impact of the current land use is greater than the expected impact from the proposed land use; therefore, it is not expected that the proposal will result in excess capacity on this public facility.

Rate

N/A

660 gal/acre/day

Rate

N/A

6.37 lbs/capita/day

Commercial

Commercial

Capacity

0.0

0.095 acres x 660

Capacity

0.0

9.64<sup>11</sup>x 6.37

lbs=61.4lbs

gal = 63 gal

Total

403 gal

466 gal

Total

10.7 lbs

72.1 lbs

Designation
HR
НС

Designation

6 7

8 9 10

11 12

# Policy 4-1.1.2.D- Solid Waste

Residential

LOS

gal/capita/day

gal/capita/day

LOS

lbs/capita/day

lbs/capita/day

2.66

2.66

100

100

Residential

Capacity<sup>9</sup>

4.03 capita x 100

4.03 capita x 100

Capacity<sup>10</sup>

4.03 capita x 2.66

4.03 capita x 2.66

lbs = 10.7 lbs

lbs = 10.7 lbs

gal = 403 gal

gal = 403 gal

Summary Response: The expected impact of the current land use is less than the expected impact from the proposed land use. The LOS analysis concludes that overall solid waste disposal will be expected to increase as part of the proposal; however, it should not result in a substandard LOS.

нс

HR

13

14 15 16

17

Policy 4-1.1.2.D- Recyclable Waste Generation Level of Service has changed with the adoption of the new Comprehensive Plan.

۲
L

Designation	Residential		Commercial		Total
	LOS	Capacity <sup>12</sup>	Rate	Capacity <sup>13</sup>	Total
HR	0.05 lbs/capita/day	4.03 capita x 0.5 lbs = 2.01 lbs	F.A.RN/A	0.0	2.01 lbs
НС	0.05 lbs/capita/day	4.03 capita x 0.5 lbs = 2.01 lbs	0.25 lbs/capita/day	8.06x 0.25 lbs=2.01lbs	4.02 lbs

### 18 19

# Policy 4-1.1.2. E- Drainage

21 22

20

Summary Response: Stormwater concurrency will be insured as part of any future development order in accordance with Chapter 94.

23 24 25

Policy 4-1.1.2. E- Drainage Facilities Level of Service has not changed with the adoption of the new Comprehensive Plan.

<sup>9</sup> For the purposes of LOS, "capita" was calculated as maximum density x persons / household using the 2009-2013 US Census Data - 2.63 persons per household

<sup>10</sup> For the purposes of LOS, "capita" was calculated as maximum density x persons / household using the 2009-2013 US Census Data - 2.63 persons per household

Adopted LOS 6.37/Adopted LOS 2.66= 2.39 multiplier; 4.03\*2.39=9.64

<sup>&</sup>lt;sup>12</sup> For the purposes of LOS, "capita" was calculated as maximum density x persons / household using the 2009-2013 US Census Data - 2.63 persons per household

Adopted LOS 0.5/Adopted LOS 0.25= 2.00 multiplier; 4.03\*2.00=8.06

- The Drainage level of service standard below will be applicable to all types of development. Where two or more standards impact a specific development, the most restrictive standard shall apply:
  - 1. Post development runoff shall not exceed the predevelopment runoff rate for a 25-year storm event, up to and including an event with a 24 hour duration.
  - 2. Stormwater treatment and disposal facilities shall be designed to meet the design and performance standards established in Chapter 62-25 Section 25.025, Florida Administrative Code, with treatment of the runoff from the first one inch of rainfall on-site to meet the water quality standards required by Chapter 62-302, Florida Administrative Code. Stormwater facilities which directly discharge into "Outstanding Florida Waters" (OFW) shall provide an additional treatment pursuant to Section 62-25.025 (9), Florida Administrative Code.
  - 3. Stormwater facilities must be designed so as to not degrade the receiving water body below the minimum conditions necessary to assure the suitability of water for the designated use of its classification as established in Chapter 62-302 Florida Administrative Code.

### Recreation

Policy 7-1.1.9- The proposed change is not expected to have any adverse effect on availability of recreation services.

### Education

No level of service currently exists in Comprehensive Plan but the proposed change is not expected to have an adverse effect on availability education services.

### • Emergency services

No level of service currently exists in Comprehensive Plan for emergency services but the proposed change is not expected to have an adverse on availability emergency services.

# · Similar necessary facilities and services-

No level of service currently exists in Comprehensive Plan for similar or necessary facilities but the proposed change is not expected to have an adverse effect on availability of such services.

 Approval of a plan amendment does not constitute a concurrency determination, and the applicant will be required to a concurrency determination pursuant to chapter 94.

Applicant understands and concurs with this criterion. Concurrency determination will be made at the time specific development order(s) are proposed

 (6) Natural environment. Whether, and to the extent to which, the proposal would result in adverse impacts on the natural environment, including consideration of wetlands protection, preservation of groundwater aquifer, wildlife habitats, and vegetative communities.

The site is currently developed in the urban downtown. No wetlands, aquifer recharge area, protected habitats or sensitive vegetative communities exist on site. No quantifiable impacts can be directly correlated or associated with the proposed change; therefore, no foreseeable adverse impacts are expected.

(7) Economic effects. Whether, and the extent to which, the proposal would adversely affect the property values in the area or the general welfare.

Assuming mixed-use properties have a higher median sales value than residential properties in the general area, no foreseeable adverse impacts on property values would be expected as part of this request. Increased potential for mixed use development associated with the request would result in increased appraisal values for the property; this should not adversely affect surrounding property values. Typically, properties with higher value yield more in tax revenue. In addition, the applicant is coordinating with the Monroe County Property Appraiser on this matter.

(8) Orderly development. Whether the proposal would result in an orderly and compatible land use pattern. Any negative effects on such pattern shall be identified.

The proposed map amendment would serve to extend the adjacent Historic Commercial District in an orderly and logical manner to the intersection of Williams and Fleming St. Current patterns of Historic Commercial land use along Fleming St. are consistent with the request: Other Historic Commercial areas are currently centered round the intersections of Margaret and Grinnell St. Similar patterns of Historic Commercial District 'mixed-use hubs' can be seen along Eaton St. at the intersections of Elizabeth, William, Margaret and Grinnell streets. The current and proposed land use pattern is therefore substantially similar and spatially consistent in pattern and scope and is compatible with current (and historical) surrounding patterns of urban land use. No new negative effects are expected.

(9) Public interest; enabling act. Whether the proposal would be in conflict with the public interest, and whether it is in harmony with the purpose and interest of this subpart B and its enabling legislation.

The proposal is not in conflict with the public interest and is in harmony with the purpose and intent of the Land Development Regulations and the Comprehensive Plan as demonstrated in the above findings of the criteria for approval. Moreover, the request is hypothesized to provide increased opportunity for the Historic downtown: restoring the historic use of this property while providing for mixed –use development opportunities in the form of neighborhood commercial and compact infill as promoted by the current Comprehensive Plan.

1 2	(10) Other matters. Other matters which the planning board and the city commission may deem appropriate.
3 4 5	At the time of application submittal, no other matters are deemed appropriate.

# **Authorization Form**

# City of Key West Planning Department



# **Authorization Form**

(Where Owner is a Business Entity)

Please complete this form if someone other than the owner is representing the property owner in this matter. I, Tom Taloman

Please Print Name of person with authority to execute documents on behalf of entity Name of office (President, Managing Member)

of 801 Fleming Street, LLC

Name of owner from deed authorize Trepanier & Associates, Inc. Please Print Name of Representative to be the representative for this application and act on my/our behalf before the City of Key West. Signature of person with authority to execute documents on behalf on entity owner Subscribed and sworn to (or affirmed) before me on this 2 | > 15 by Name of Authorized Representative He/She is personally known to me or has presented \_\_\_\_\_ as identification. Notary's Signature and Seal DANIEL E. SKAHEN MY COMMISSION # EE 187151 Name of Acknowledger typed, printed or stamped

Commission Number, if any

Detail by Entity Name 5/13/2015

# FLORIDA DEPARTMENT OF STATE DIVISION OF CORPORATIONS

# **Detail by Entity Name**

### Florida Limited Liability Company

801 FLEMING STREET, LLC

# **Filing Information**

 Document Number
 L11000109225

 FEI/EIN Number
 611662984

 Date Filed
 09/23/2011

 Effective Date
 09/23/2011

State FL Status ACTIVE

# **Principal Address**

801 FLEMING STREET KEY WEST, FL 33040

# **Mailing Address**

C/O DANIEL SKAHEN, P.A. PREFERRED PROPERTI 520 SOUTHARD STREET KEY WEST, FL 33040

# Registered Agent Name & Address

THE SMITH LAW FIRM 333 FLEMING STREET KEY WEST, FL 33040

### Authorized Person(s) Detail

### Name & Address

Title MGR

TALOMAA, TOM 520 SOUTHARD STREET KEY WEST, FL 33040

# **Annual Reports**

Report Year	Filed Date
2013	03/15/2013
2014	02/21/2014
2015	02/23/2015

Detail by Entity Name 5/13/2015

Document Images		
02/23/2015 ANNUAL REPORT	View image in PDF format	ı
02/21/2014 ANNUAL REPORT	View image in PDF format	ı
03/15/2013 ANNUAL REPORT	View image in PDF format	r
02/10/2012 ANNUAL REPORT	View image in PDF format	r
09/23/2011 Florida Limited Liability	View image in PDF format	
	- 1 22 - 112 H. G. 2 26 HB 262	
	<u>Frsuljkw</u> Ł #dqg# <u>Sulydf #Srdflhv</u>	

Vwdwh#ri#Iarulgd/#Ghsduwphqw#ri#Vwdwh

# **Verification Form**

# **City of Key West Planning Department**



# **Verification Form**

(Where Authorized Representative is an entity)

I, Owen Trepanier	, in my capacity as	President/ Owner	
(print name)		(print position; president, managing member)	
of Trepanier & As	ssociates, Inc.		
(print nan	ne of entity serving as Auth	horized Representative)	
		orized Representative of the Owner (as appear ubject matter of this application:	S OI
801-807 Fleming	St. Key West, F	FL 33040	
	Street Address of su	ubject property	
application, are true and corre-	ct to the best of my known any representation her drepresentation shall be	ans and any other attached data which make up nowledge and belief. In the event the City or crein which proves to be untrue or incorrect, e subject to revocation.	r the
Subscribed and sworn to (or aff  Mr. Dwen Trepo  Name of Authorized Representa	nier.	is Feb 27 201 by	
Ge/She is personally known to  Pichol  Notary's Signature and	Paent	as identification.	
Richard Name of Acknowledger typed, prin	•	RICHARD PUENTE Commission # FF 067969 Expires March 2, 2018 Bonded Thru Troy Fein Insurance 800-365-7019	
FF 067-969 Commission Number, if			

# Ownership Disclosure 801 FLEMING STREET, LLC 801 FLEMING STREET, KEY WEST, FL 33040 Name and Address % Ownership NAME, ADDRESS 100 %

By signing this form, the signer certifies that he or she is a person who is familiar with the information contained in the form, and that to the best of his or her knowledge such information is true, complete and accurate.

Printed Name / Signature of Person Completing Form:

State of Florida, County of Monroe

The foregoing instrument was acknowledged before me this 26 day of 6000 he he/she is personally known to me or has produced

day of (cb, 2015

as identification.

Notary Public

My Commission Expires

DANIEL E. SKAHEN
MY COMMISSION # EE 187151
EXPIRES: July 8, 2016
Bonded Thru Notary Public Underwriters



10.00 \$ 5.250.00

11/01/2011 9:16AM Doc# 1856782

This Document Prepared By and Return to: Feldman Koenig Highsmith & Van Loon, P.A. David Van Loon, Esquire 3158 Northside Drive Key West, FL 33040 305-296-8851

11/01/2011 9:16AM DEED DOC STAMP CL: DS

\$5,250.00

Consideration \$750,000.00

Doc# 1856782 Bk# 2540 Pg# 639

# Warranty Deed

This Indenture, Made this 26th day of Justine Trubey, a married woman October

, 2011 A.D.,

Between

State of New York of the County of Kings 801 Fleming Street, LLC, a Florida limited liability company , grantor, and

whose address is: 520 Southard Street, Key West, FL 33040

of the County of Monroe

State of Florida

Witnesseth that the GRANTOR, for and in consideration of the sum of

\_\_\_\_\_TEN DOLLARS (\$10)-----and other good and valuable consideration to GRANTOR in hand paid by GRANTEE, the receipt whereof is hereby acknowledged, has granted, bargained and sold to the said GRANTEE and GRANTEE'S heirs, successors and assigns forever, the following described land, situate, State of Florida lying and being in the County of MONROE

On the Island of Key West, known as all that Part of Lot 4, in Square 34, according to diagram of William A. Whitehead delineated in February, 1829, described as follows:

Commencing at the corner of William and Fleming Streets, and runs thence in a Northeasterly direction on Fleming Street 95 feet; thence at right angles in a Northwesterly direction parallel with William Street 44 feet; thence at right angles in a Southwesterly direction 95 feet out to William Street; thence at right angles in a Southeasterly direction along William Street 44 feet to the place of beginning.

and the grantor does hereby fully warrant the title to said land, and will defend the same against lawful claims of all persons whomsoever.

In Witness Whereof, the grantor has hereunto set her hand and seal the day and year first above written

Signed, sealed and delivered in our presence:

Printed Name: Madeline McIntosh

Witness

melanie O. Greco

Printed Name: Melanie O. Greco

Witness

STATE OF New York COUNTY OF Kings

The foregoing instrument was acknowledged before me this Justine Trubey, a married woman

Justine Trubey

P.O. Address: 759 President Street, Apartment 41

Brooklyn, NY 11215

October

, 2011 by

(Seal)

she is personally known to me or she has produced her New York driver's license as identification

#402433128 Experiences

KENNETH E. COEN, Notary Public State of New York 01CO5070788 Qualified in Suffolk County Certificate Filed in Suffolk County Commission Expires Dec. 23,

Printed Name: Notary Public

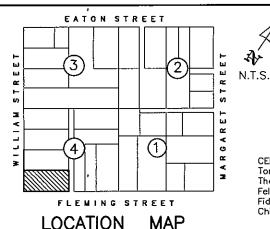
My Commission Expires:

21102-255

Laser Generated by © Display Systems, Inc., 2011 (863) 763-5555 Form FLWD-1

MONROE COUNTY OFFICIAL RECORDS





#### SURVEYOR'S NOTES:

North arrow based on assumed median Reference Bearing: R/W Fleming Street 55 denates existing elevation Elevations based on N.G.V.D. 1929 Datum Bench Mark Na.: Bosic Elevotion: 14.324

#### MONUMENTATION:

 $\Theta$  = set 1/2" Iron Pipe, P.L.S. No. 2749  $\bullet$  = Found 1/2" Iron Bor  $\Delta$  = Set P.K. Noil, P.L.S. No. 2749

▲ = Found P.K. Nail

#### CERTIFICATION MADE TO:

Tom Talamaa The Smith Law Firm: Feldman, Koenig, Highsmith & VanLoon, P.A.; Fidelity National Title;

Chicago Title

Square 33, City of Key West

#### LEGAL DESCRIPTION:

On the Island of Key West, known as all that Port of Lot Faur (4) in Square Thirty-Four (34) according to diagram of William A. Whitehead delineated in February, 1829, described as follows:

Commencing at the corner of William and Fleming Streets, and runs thence in a Northeasterly direction on Fleming Street 95 feet: thence at right angles in a Northwesterly direction parallel with William Street 44 feet: thence at right angles in a Southwesterly direction 95 feet out to William Street; thence at right ongles in a Southeasterly direction along William Street 44 feet to the Point of Beginning.

#### Abbreviations:

o/h = Overhead u/g = Underground Sty. = Story R/W = Right-of-WayF.FL.= Finish Floor Elevation fd. = Found conc.= concrete p. = Plat I.P. = Iron Pipe = Measured I.B. = Iron Bar = Deed C.A. = Concrete Block N.T.S.= Not to Scale C.B.S.= Concrete Black Stucco

© = Centerline cov'd. = Cavered Elev. = Elevation ■ = Concrete Utility Pole

B.M. = Bench Mark

Field Work performed on: 10/7/11

#### CERTIFICATION: '

I HEREBY CERTIFY that the attached BOUNDARY SURVEY

is true and correct to the best of my knowledge and beleif; that it meets the minimum technical standards adopted by the Florida Board of Land Surveyors, Chapter 5J-17, Florida Statute Section 472.027, and the American Land Title Association, and that there are no visible encraachments unless shown hereon.

FREDERICK H. HILDEBRANDT

Professional Land Surveyor & Mopper No. 2749

Professional Engineer Na. 36810

State of Florida NOT VALID UNLESS EMBOSSED WITH RAISED SEAL & SIGNATURE

P.O.C. = Point of Commence P.O.B. = Point of Beginning P.B. = Plat Book

STREET

20

1.01 JJ:

O

pq. = page wd. = Wood Bal. = Balcony Pl. = Planter

A/C = Air Conditioner

Tom Talomaa 801 Flemirng Street, Key West, Florido 33040 BOUNDARY SURVEY 11 - 326Flood panel No. 1516 K Scale: 1"=20" Dwn. By: F.H.H. lood Zone: Flood Elev. Date: 10/10/11 REVISIONS AND/OR ADDITIONS

specified.

2 1/2 Story

Frame Residence

coroce

F.FL. 9.46'±

1 1/2 Story Frame Residence, No. 801

F.FL. 10.43'

0.65

NOTE: All angles are

90" unless otherwise

**FLEMING** 

waod deck

//.19.45<sup>\*</sup>//

1/2 Story

Frame Residence 5

F.FL 9.50

wood

12.20

covered a

nursery

wood dack


STREET

Concrete anv. Sidewalk 180 de



3152 Northside Drive Suite 201 Key West, ₹1. 33040 (305) 293-0466 Fox. (305) 293-0237 fhildeb1@bellsouth.net LB. No. 7700

fred/kw/blk29/801fleming





THIS PROPERTY LOCATION MAP HAS BEEN COMPILED FOR INTERNAL OFFICE USE AS AN AID IN THE PREPARATION OF THE MONROE COUNTY TAX ROLL. IT IS NOT A SURVEY AND THE OWNERSHIP INFORMATION DEPICTED THEREON SHOULD NOT BE RELIED UPON FOR TITLE PURPOSES. NEITHER MONROE COUNTY NOR THE OFFICE OF THE PROPERTY APPRAISER ASSUMES RESPONSIBILITY FOR ANY ERRORS OR OMISSIONS.

1:1,189 Date: 7/21/2014



1 of 1








Image capture: Mar 2011 © 2014 Google





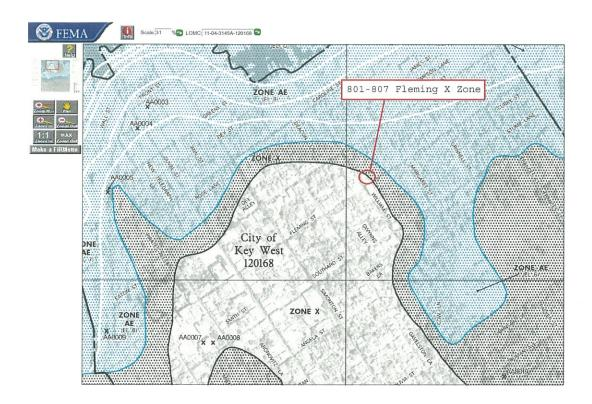








# **Other Information**



# **Property Appraiser Record Card**



Key West (305) 292-3420 Marathon (305) 289-2550 Plantation Key (305) 852-7130

# **Property Record Card -**

Website tested on IE8, IE9, & Firefox. Requires Adobe Flash 10.3 or higher

Maps are now launching the new map application version.

Alternate Key: 1006157 Parcel ID: 00005930-000000

# **Ownership Details**

#### Mailing Address:

801 FLEMING STREET LLC 520 SOUTHARD ST KEY WEST, FL 33040-6895

## **Property Details**

PC Code: 08 - MULTI FAMILY LESS THAN 10UNITS

Millage Group: 10KW
Affordable Housing: No
Section-TownshipRange: 06-68-25

**Property Location:** 801 FLEMING ST KEY WEST 807 FLEMING ST KEY WEST

Legal Description: KW PT LT 4 SQR 34 OR230-278/87 OR418-812/14 OR857-2055D/C OR1103-931TR OR1284-2030/31M/T OR2521-

1192 OR2540-639

# Click Map Image to open interactive viewer



#### **Land Details**

Land Use Code	Frontag	je Depth	Land Area
01SD - RES SUPERIOR DRY	44	95	4,180.00 SF

# **Building Summary**

Number of Buildings: 2 Number of Commercial Buildings: 0 Total Living Area: 1931

Year Built: 1944

# **Building 1 Details**

Building Type R1Condition GQuality Grade 500Effective Age 10Perimeter 216Depreciation % 8Year Built 1944Special Arch 0Grnd Floor Area 1,238

Functional Obs 0 Economic Obs 0

**Inclusions:** R1 includes 1 3-fixture bath and 1 kitchen.

Roof Type GABLE/HIP Roof Cover METAL Foundation CONC BLOCK Heat 1 NONE Heat 2 NONE Bedrooms 3

Heat Src 1 NONE Heat Src 2 NONE

Extra Features:

 2 Fix Bath
 0
 Vacuum
 0

 3 Fix Bath
 1
 Garbage Disposal
 0

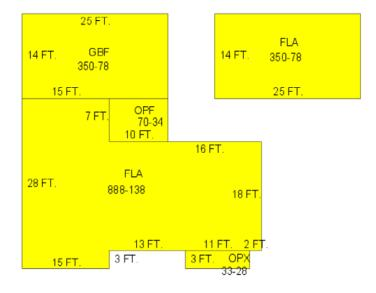
 4 Fix Bath
 0
 Compactor
 0

 5 Fix Bath
 0
 Security
 0

 6 Fix Bath
 0
 Intercom
 0

 7 Fix Bath
 0
 Fireplaces
 0

 Extra Fix
 0
 Dishwasher
 0



#### Sections:

Nb	r Type	Ext Wall	# Stories	Year Built	Attic	A/C	Basement %	Finished Basement %	Area
1	GBF		1	1987	Ν	Ν	0.00	0.00	350
2	OPF		1	1987	Ν	N	0.00	0.00	70
3	FLA	12:ABOVE AVERAGE WOOD	1	1987	N	Υ	0.00	0.00	888

4	OPX		1	1987	Ν	Ν	0.00	0.00	33
5	FLA	12:ABOVE AVERAGE WOOD	1	1987	N	Υ	0.00	0.00	350

# **Building 2 Details**

Heat Src 1 NONE

Building Type R1 Condition G Quality Grade 500

Effective Age 10 Perimeter 108 Depreciation % 8

Year Built 1944 Special Arch 0 Grnd Floor Area 693

Functional Obs 0 Economic Obs 0

Inclusions: R1 includes 1 3-fixture bath and 1 kitchen.

Roof Type GABLE/HIP Roof Cover METAL Foundation CONC BLOCK Heat 1 NONE Heat 2 NONE Bedrooms 2

Heat Src 2 NONE

Extra Features:

 2 Fix Bath
 0
 Vacuum
 0

 3 Fix Bath
 0
 Garbage Disposal
 0

 4 Fix Bath
 0
 Compactor
 0

 5 Fix Bath
 0
 Security
 0

 6 Fix Bath
 0
 Intercom
 0

 7 Fix Bath
 0
 Fireplaces
 0

 Extra Fix
 0
 Dishwasher
 0

FLA 693-108 33 FT. 21 FT. OPF 105-52

#### Sections:

Nbr Type		Ext Wall	# Stories	Year Built	Attic A/C		Basement %	Finished Basement %	Area
1	FLA	12:ABOVE AVERAGE WOOD	1	1943	Ν	Υ	0.00	0.00	693
2	OPF		1	1943	N	Ν	0.00	0.00	105

# **Misc Improvement Details**

Nbr	Туре	# Units	Length	Width	Year Built	Roll Year	Grade	Life
0	FN2:FENCES	570 SF	95	6	2006	2007	2	30

0	PO4:RES POOL	320 SF	20	16	2012	2013	4	50
0	WF2:WATER FEATURE	1 UT	0	0	2012	2013	4	20
0	WD2:WOOD DECK	742 SF	0	0	2012	2013	3	40
2	FN2:FENCES	546 SF	0	0	1979	1980	2	30
5	PT2:BRICK PATIO	212 SF	0	0	1969	1970	4	50
6	FN2:FENCES	114 SF	19	6	2012	2013	5	30

# **Appraiser Notes**

2014-02-19 MLS \$1,695,000 5/3 TWO HOUSES IN OLD TOWN! THIS EXTENSIVELY RENOVATED PRIME OLD TOWN PROPERTY CONSISTS OF 2 HISTORIC HOMES THAT EACH HAVE 2BR/1BA PLUS AN APARTMENT OVER THE ENCLOSED GARAGE. ADDED FEATURES INCLUDE A LARGE POOL WITH WATERFALL LOCATED BETWEEN BOTH HOMES ALONG WITH OUTDOOR SHOWER, MODERNIZED BATHROOMS AND STAINLESS STEEL APPLIANCES. IF PEOPLE WATCHING IS YOUR CUP OF TEA, THERE ARE PORCHES OFF EACH HOME THAT OVERLOOK THE POPULAR FLEMING STREET. WITHIN WALKING DISTANCE TO FAMED DUVAL STREET, SHOPS, RESTAURANTS, AND BARS.

# **Building Permits**

Bldg	Number	Date Issued	Date Completed	Amount	Description	Notes
6	07-5340	12/13/2007	02/29/2008	1,800	Residential	REPLACE APPROX. 40 SF OF WOOD SIDING & 10 LF OF WOD TRIM, 40 SF OF WOOD TRIM
7	07-5341	12/14/2007	02/29/2008	5,500	Residential	REPLACE APPROX. 400 SF OF V-CRIMP, REPLACE APPROX. 400 SF OF DRYWALL IN BACK ROOM, REPLACE 60 SF OF WOOD SIDING AND 200 LF OF TRIM
	08-0200	01/25/2008	02/29/2008	3,200	Residential	INSTALL 2500 SF SILVER COAT TO ROOF, 90 LF OF DRIP EDGE
	11-4710	12/28/2011	08/09/2012	25,000		INTERIOR KITCHEN & BATH REPAIRS,
	12-0166	01/19/2012	08/09/2012	5,000		UPGRADE SERVICE, SMOKE DETECTORS
	12-0242	01/25/2012	08/09/2012	5,000		REPLACE PLUMBING FIXTURES & MINOR REPAIRS
	12-0325	01/30/2012	08/09/2012	18,000		INSTALL 2 DUCTLESS MINI SPLITS
	11-4710	02/13/2012	08/09/2012	153,000		MISC EXTERIOR SIDING REPAIR AS PER PLANS
	12-0114	01/17/2012	08/09/2012	20,000		INTERIOR WORK ONLY, REPAIRS TO BATHROOM, KITCH, NEW CABINETS, COUNTER TOPS, BATH TILE REPLACEMENT
	12-0114	01/27/2012	08/09/2012	24,500		REVISION: STABILIZE KITCHEN FLOOR FRAMING PER PLANS. INSTALL NEW SUB FLOORING, NEW FINISHED FLOORING, RETILE BATHROOM
	12-0326	01/30/2012	08/09/2012	8,000		INSTALL ONE 2 TON DUCTLESS MINI SPLIT
	12-0243	02/09/2012	08/09/2012	4,800		REVISION PLUMB SEWER &WATER LINES FOR KITCH, BATH, LAUNDRY
	12-0114	02/13/2012	08/09/2012	71,500		REVISION#2, MISC EXTERIOR SIDING REPAIRS
	12-0724	02/28/2012	08/09/2012	40,000		BUILD SWIMMING POOL 16x20
	12-0466	02/17/2012	08/09/2012	5,788		MAINT & PAINT EXISTING VCRIMP ROOF
	12-0467	02/17/2012	08/09/2012	8,795		INSTALL 500sf OF VCRIMP METAL ROOF
	12-0114	03/12/2012	08/09/2012	74,000		REVISION#3 APPLY 3/4 ROOF PLY SHEATHING TO 500sf OF ROOF IN REAR OF BLDG
	11-4710	03/15/2012	08/09/2012	154,800		INSTALL GARAGE DOOR WEST SIDE OF BLDG
1	9701014	04/01/1997	11/01/1997	1,000	Residential	INCREASE FAT TO FLA
2	9901357	04/23/1999	08/13/1999	2,500	Residential	PAINT BUILDING
3	9901302	04/22/1999	08/13/1999	1,300	Residential	REPAIRS
4	0003491	10/20/2000	11/06/2000	700	Residential	ROOFING
5	05-4284	10/03/2005	08/07/2006	1,500	Residential	REPAIR DAMAGED FENCE

# **Parcel Value History**

Certified Roll Values.

### View Taxes for this Parcel.

Roll Year	Total Bldg Value	Total Misc Improvement Value	Total Land Value	Total Just (Market) Value	Total Assessed Value	School Exempt Value	School Taxable Value
2014	267,558	56,244	524,122	847,924	753,632	0	847,924
2013	261,472	4,390	463,177	729,039	685,120	0	729,039
2012	218,579	6,960	396,261	621,800	621,800	0	621,800
2011	221,245	7,040	182,871	411,156	366,162	25,500	345,683
2010	223,910	7,150	130,041	361,101	349,865	25,500	324,365
2009	251,914	7,259	347,697	606,870	432,562	25,500	407,062
2008	231,676	7,389	418,000	657,065	450,418	25,500	424,918
2007	340,413	7,499	689,700	1,037,612	583,239	25,500	557,739
2006	609,345	6,352	397,100	1,012,797	526,863	25,500	501,363
2005	648,657	6,402	313,500	968,559	544,506	25,500	519,006
2004	364,219	6,452	292,600	663,271	395,527	25,500	370,027
2003	390,436	6,562	146,300	543,298	342,957	25,500	317,457
2002	383,502	6,905	146,300	536,707	337,499	25,500	311,999
2001	303,831	6,393	146,300	456,524	302,057	25,500	276,557
2000	297,000	8,451	79,420	384,871	268,749	25,500	243,249
1999	259,626	5,783	79,420	344,829	249,115	25,500	223,615
1998	203,628	4,742	79,420	287,790	223,516	25,500	198,016
1997	157,838	4,451	71,060	233,350	198,936	25,500	173,436
1996	105,889	3,541	71,060	180,490	173,796	25,500	148,296
1995	96,476	3,363	71,060	170,899	167,378	25,500	141,878
1994	86,280	3,156	71,060	160,496	160,496	25,500	134,996
1993	86,419	3,295	71,060	160,774	160,774	25,500	135,274
1992	86,419	3,442	71,060	160,921	160,921	25,500	135,421
1991	86,419	3,563	71,060	161,042	161,042	25,500	135,542
1990	51,730	3,728	58,520	113,978	113,978	25,500	88,478
1989	42,752	3,499	57,475	103,726	103,726	25,500	78,226
1988	37,315	2,937	52,250	92,502	92,502	25,500	67,002
1987	41,001	498	31,141	72,640	72,640	25,500	47,140
1986	35,159	0	30,096	65,255	65,255	25,500	39,755
1985	34,173	0	18,183	52,356	52,356	25,500	26,856
1984	32,129	0	18,183	50,312	50,312	25,500	24,812
1983	32,129	0	18,183	50,312	50,312	25,500	24,812
1982	32,701	0	18,183	50,884	50,884	25,500	25,384

# **Parcel Sales History**

NOTE: Sales do not generally show up in our computer system until about two to three months after the date of sale. If a recent sale does not show up in this list, please allow more time for the sale record to be processed. Thank you for your patience and understanding.

Sale Date	Official Records Book/Page	Price	Instrument	Qualification
10/24/2011	2540 / 639	750,000	WD	.02
5/27/2011	2521 / 1192	100	WD	<u>11</u>
2/1/1969	418 / 812	8,000	00	<u>Q</u>
		-,		

This page has been visited 40,783 times.

Monroe County Property Appraiser Scott P. Russell, CFA P.O. Box 1176 Key West, FL 33041-1176



The Key West Planning Board will hold a public hearing at 6:00 PM on May 21, 2015 at Old City Hall, 510 Greene Street, Key West, Florida, (behind Sloppy Joe's Bar). The purpose of the hearing will be to consider a request for:

Future Land Use Map (FLUM) Amendment – 801-807 Fleming Street (RE # 00005930-000000; AK # 1006157) – A request to amend the comprehensive plan future land use map (FLUM) category from Historic Residential (HR) to Historic Commercial (HC) on property located at 801-807 Fleming Street pursuant to Chapter 90, Article VI, Division 3 of the Land Development Regulations of the Code of Ordinances of the City of Key West, Florida.

The public may examine the application during regular office hours, Monday through Friday between 8:00 AM and 5:00 PM, at the City of Key West Planning Department, located in Habana Plaza at 3140 Flagler Avenue. The application may also be examined online at www.cityofkeywest-fl.gov. Written responses must be submitted before the hearing to the contact person below.

**Contact:** Kevin Bond, Senior Planner; E-mail: kbond@cityofkeywest-fl.gov; Phone: 305-809-3725; Fax 305-809-3978; **Mail:** PO Box 1409, Key West FL 33041-1409

THIS NOTICE CANNOT BE REMOVED FROM THE SITE UNTIL AFTER PLANNING BOARD DETERMINATION.

#### YOU ARE A PROPERTY OWNER WITHIN 300 FEET OF THE SUBJECT PROPERTY

The City of Key West Planning Board will hold a Public Hearing to consider the following request:

**Future Land Use Map (FLUM) Amendment –** A request to amend the comprehensive plan future land use map (FLUM) category from Historic Residential (HR) to Historic Commercial (HC) on property located at 801-807 Fleming Street pursuant to Chapter 90, Article VI, Division 3 of the Land Development Regulations of the Code of Ordinances of the City of Key West, Florida.

Applicant: Trepanier and Associates, Inc. Owner: 801 Fleming Street, LLC

Location: 801-807 Fleming Street (RE # 00005930-000000; AK # 1006157)

Date of Hearing: May 21, 2015 Time of Hearing: 6:00 PM

Location of Hearing: Old City Hall, 510 Greene Street, City Commission Chambers

Interested parties may appear at the public hearing and be heard with respect to the application. Packets can be viewed online, the Friday before the meeting at www.cityofkeywest-fl.gov. Click on City Board & Committee Agendas. A copy of the corresponding application is available from the City of Key West Planning Department located at 3140 Flagler Avenue, Key West, Florida, Monday through Friday between the hours of 8:00 am and 5:00 pm.

Please provide written comments to: Kevin Bond, Senior Planner; E-mail: kbond@cityofkeywest-fl.gov; Phone: 305-809-3725; Fax 305-809-3978; Mail: PO Box 1409, Key West FL 33041-1409

Pursuant to Section 286.0105, Florida Statutes, if a person decides to appeal any decision made by the Planning Commission or the City Commission with respect to any matter considered at such hearing or meeting, one will need a record of the proceedings and for such purpose that person may need to ensure that a verbatim record of the proceedings is made; such record includes the testimony and evidence upon which the appeal is to be based.

**ADA Assistance:** It is the policy of the City of Key West to comply with all requirements of the Americans with Disabilities Act (ADA). Please call the TTY number at 305-809-1000 or the ADA Coordinator at 305-809-3731 at least five business days in advance for sign language interpreters, assistive listening devices, or materials in accessible format.

#### YOU ARE A PROPERTY OWNER WITHIN 300 FEET OF THE SUBJECT PROPERTY

The City of Key West Planning Board will hold a Public Hearing to consider the following request:

**Future Land Use Map (FLUM) Amendment** – A request to amend the comprehensive plan future land use map (FLUM) category from Historic Residential (HR) to Historic Commercial (HC) on property located at 801-807 Fleming Street pursuant to Chapter 90, Article VI, Division 3 of the Land Development Regulations of the Code of Ordinances of the City of Key West, Florida.

Applicant: Trepanier and Associates, Inc. Owner: 801 Fleming Street, LLC Location: 801-807 Fleming Street (RE # 00005930-000000; AK # 1006157)

May 21, 2015

Date of Hearing:

Location of Hearing: Old City Hall, 510 Greene Street, City Commission Chambers

Interested parties may appear at the public hearing and be heard with respect to the application. Packets can be viewed online, the Friday before the meeting at www.cityofkeywest-fl.gov. Click on City Board & Committee Agendas. A copy of the corresponding application is available from the City of Key West Planning Department located at 3140 Flagler Avenue, Key West, Florida, Monday through Friday between the hours of 8:00 am and 5:00 pm.

Time of Hearing:

6:00 PM

Please provide written comments to: Kevin Bond, Senior Planner; E-mail: kbond@cityofkeywest-fl.gov; Phone: 305-809-3725; Fax 305-809-3978; Mail: PO Box 1409, Key West FL 33041-1409

Pursuant to Section 286.0105, Florida Statutes, if a person decides to appeal any decision made by the Planning Commission or the City Commission with respect to any matter considered at such hearing or meeting, one will need a record of the proceedings and for such purpose that person may need to ensure that a verbatim record of the proceedings is made; such record includes the testimony and evidence upon which the appeal is to be based.

**ADA Assistance:** It is the policy of the City of Key West to comply with all requirements of the Americans with Disabilities Act (ADA). Please call the TTY number at 305-809-1000 or the ADA Coordinator at 305-809-3731 at least five business days in advance for sign language interpreters, assistive listening devices, or materials in accessible format.



# 300' Radius Noticing List Generated 05/10/15

NAME	ADDRESS	UNIT	CITY	STATE	ZIP	COUNTRY
1 PHILLIPS LEWIS PHILIPPE SKAIFE		4516 AV N	MONTREAL	QUEBI	H4A 3A1	CANADA
2 FLEMING ANDREW J			CHELSEA		SW10OUN	_
3 STOTT DAVID		26 THE PI	REAST SUSSEX	UK	BN10 8PR	ENGLAND
4 408 WILLIAM ST LLC	C/O MEYERS AND ASSOCIATE (	4540 PGA	PALM BEACH GA	FL	33418-3945	
5 512 WILLIAM STREET LLC	C/O MACFARLANE FERGUSON	EPO BOX 1	tTAMPA	FL	33601-1531	
6 516 WILLIAM STREET LLC	C/O MACFARLANE FERGUSON	EPO BOX 1	tTAMPA	FL	33601-1531	
7 6 LOPEZ LANE LLC		1360 E 9T	CLEVELAND	OH	44114-1717	
8 711 LOVE LANE LLC	C/O MACFARLANE FERGUSON	EPO BOX 1	<b>!TAMPA</b>	FL	33601-1531	
9 718 LOVE LANE LLC	C/O MACFARLANE FERGUSON	EPO BOX 1	<b>!TAMPA</b>	FL	33601-1531	
10 801 FLEMING STREET LLC		520 SOUT	KEY WEST	FL	33040-6895	
11 811 FLEMING STREET LLC	C/O MEYERS AND ASSOCIATE (	4540 PGA	PALM BEACH GA	FL	33418-3945	
12 812 FLEMING STREET SUITE 2 LLC		812 FLEM	IKEY WEST	FL	33040-6904	
13 829 FLEMING STREET LLC		829 FLEM	IKEY WEST	FL	33040-6903	
14 ALEXANDER MARGO N		15 E 26TH	I NEW YORK	NY	10010-1424	
15 AMENDT DAVID		812 FLEM	IKEY WEST	FL	33040-6904	
16 BANKS LYNN P		800 FLEM	IKEY WEST	FL	33040-6949	
17 BASELINE SOLUTIONS LLC		PO BOX 2	<b>EWARREN</b>	VT	05674-0286	
18 BREADY DANIEL L		1717 15TH	HWASHINGTON	DC	20009-3813	
19 BUCKLEY BRADFORD P		419 WILLI	KEY WEST	FL	33040-8607	
20 CARDENAS ROBERT H JR AND DEBORAH S		809 FLEM	IKEY WEST	FL	33040-6903	
21 CONGREGATIONAL CHURCH		527 WILLI	KEY WEST	FL	33040-6876	
22 CSS OF THE KEYS INC		724 EATO	IKEY WEST	FL	33040-6844	
23 DALTON PETER O		1401 KINS	ORANGE PARK	FL	32073	
24 DARBY CHRISTOPHER A. R. AND KIMBERLEY R		PO BOX 8	JACKSON	NH	03846-0808	
25 DICKERMAN SIDNEY		300 E 62N	IINEW YORK	NY	10065-8249	
26 DICKSON STEPHEN M AND JANICE E		1103 N HI	CATLANTA	GA	30306-3435	
27 DICKSTEIN ERIC		19 CYPRE	KEY WEST	FL	33040-6236	
28 DOUGLAS LAWRENCE H AND BARBARA P		74 SCHO	BRISTOL	NH	03222-3264	
29 EBERHARDT DIANE LOUISE FREY REV TR 4/4/1974		10 COLUN	RIVERWOODS	IL	60015-3546	
30 ETHIER JAMES B REV LIV TRUST 09/16/2004		821 WOO	KNOXVILLE	TN	37919-6682	
31 FESSLER RICHARD E		724 FLEM	IKEY WEST	FL	33040	
32 FREEMAN SHIRLEY VAN METER		724 EATO	IKEY WEST	FL	33040-6844	
33 GOSSETT DENNIS H JR AND MARGARET L		PO BOX 1	(CAPON BRIDGE	WV	26711-0166	
34 GRIFFITH RICHARD P AND KERSTIN ELISABETH ROOS		717 FLEM	IKEY WEST	FL	33040-6827	

# 300' Radius Noticing List Generated 05/10/15

NAME	ADDRESS	UNIT	CITY	STATE	ZIP	COUNTRY
35 GROSE WILLIAM R REVOCABLE TRUST 11/21/2013		800 FLEM	IKEY WEST	FL	33040-6942	
36 HATZENBUHLER FERN K		1436 WAT	LAWRENCEVILL	_E GA	30043-5123	
37 HONEYCUTT BRUCE M AND CARMEN F		2410 AND	I RALEIGH	NC	27608	
38 HOULIHAN F ROBERT		95 SELW	/ ROSLINDALE	MA	2131	
39 HOWER DANIEL LAMAR AND MISSY K		12504 167	EVERETT	WA	98208-6518	
40 ICH KEY WEST LLC		387 MEDI	MEDINA	ОН	44256-9674	
41 INSITE KEY WEST (WILLIAMS) LLC		1400 16Th	HOAK BROOK	IL	60523-8854	
42 JONES WHITE STREET LLC		11 CYPRE	KEY WEST	FL	33040-6236	
43 JURKOWSKI JOHN		PO BOX 1	KEY WEST	FL	33041-1397	
44 KEMP PATRICIA ANNE AND JAMES E		PO BOX 1	<b>EDWARDS</b>	CO	81632-0159	
45 KEY WEST LITERARY SEMINAR INC		717 LOVE	KEY WEST	FL	33040-6830	
46 KEY WEST WILLIAM STREET LLC	C/O MASIMORE CHARLES	29 CAYU	SEA RANCH LA	KEFL	33308-2928	
47 KEYS KATIE HOLDINGS LLC		526 ANGE	KEY WEST	FL	33040-7433	
48 LANE LEONARD B JR QUAL PER RES TRUST		510 E NAS	MELBOURNE	FL	32901-1987	
49 LAPPKE CARL E AND ANN E		800 OCEA	PT PLEASANT B	BE NJ	8742	
50 LEONARD LAURANCE A AND KATHRYN		1756 SEV	EANNAPOLIS	MD	21401	
51 LILLY HILL LLC	C/O FOREMAN WILLIAM H	19 LWRID	(LUDLOW	VT	5149	
52 LOUNDY JAMES AND JOANNE		PO BOX 1	SEASIDE HEIGH	HT NJ	08751-0001	
53 MAJOR JUDITH LEE QTIP TRUST 9/22/08		72 VINTA	TRYON	NC	28782	
54 MANLY ROBERT W IV		PO BOX 9	₹KEY WEST	FL	33041-0983	
55 MATHEWS DEVELOPMENT COMPANY INC		3320 W C	SANTA ROSA BI	E/FL	32459-4593	
56 MELNICK EUNICE M		901 NAVE	{LOCUST	NJ	07760-2329	
57 MONROE COUNTY FLORIDA		500 WHIT	EKEY WEST	FL	33040-6581	
58 MONSON WARREN A AND SUSAN M		806 FLEM	IKEY WEST	FL	33040-6904	
59 MOY EDWARD J AND MARIA B		409 WILLI	KEY WEST	FL	33040-6853	
60 MULLINS SHEILA K		1075 DUV	KEY WEST	FL	33040-3188	
61 NORRIS CARTER N REV TR 1/27/2009		11745 SW	MIAMI	FL	33156-4772	
62 NYAH KEY WEST LLC		307 NE 15	MIAMI	FL	33132-2505	
63 NYSTROM FRANCES H REV TR 9/14/2009		3417 RIVI	KEY WEST	FL	33040-4612	
64 OAKLAND PARK 13 LLC		2531 NE 8	FORT LAUDERD	) A FL	33304-3521	
65 P A KEMP LLC		PO BOX 1	<b>EDWARDS</b>	CO	81632	
66 PHILLIPS MARK AND BROOKS		809 FLEM	IKEY WEST	FL	33040-6903	
67 POLATZ JOHN J AND SUSAN E		719 FLEM	IKEY WEST	FL	33040	
68 POPULAR HOUSE INC THE		415 WILLI	KEY WEST	FL	33040-6853	

# 300' Radius Noticing List Generated 05/10/15

NAME	ADDRESS	UNIT	CITY	STATE	ZIP	COUNTRY
69 RICHARDSON ROBERT D		508 MARC	KEY WEST	FL	33040-7134	
70 ROCKWELL PROPERTY INC		818 FLEM	IKEY WEST	FL	33040-6904	
71 ROMO ALBINA C		810 FLEM	IKEY WEST	FL	33040-6904	
72 RUITER MICHAEL H		800 FLEM	IKEY WEST	FL	33040-6949	
73 SANGER KARA E		759 POTT	I VERONA	WI	53593-2258	
74 SHARPE AUDREY R IRREVOCABLE TRUST 6/6/2012	C/O SHARPE ROBERT F JR TRU	J:723 FLEM	IKEY WEST	FL	33040-6827	
75 SOUTHERNMOST CHURCH OF GOD IN CHRIST INC		PO BOX 1	KEY WEST	FL	33041-1452	
76 STAIR FAMILY CHILD EXEMPT TRUST 4/24/2002	C/O STAIR LYNNE D TRUSTEE	1107 KEY	KEY WEST	FL	33040-4086	
77 STEELE LESLIE A		812 FLEM	IKEY WEST	FL	33040-6904	
78 STEVENS JANIS J		1001 18TH	HKEY WEST	FL	33040-4205	
79 TAYLOR ALAN		445 SARA	AURORA	IL	60502-9467	
80 THAYER EDGAR L		5458 S EV	CHICAGO	IL	60615-5962	
81 VIERS ROBERT TIMOTHY AND BEETS MARY JANICE		99351 MC	BIG PINE KEY	FL	33043-6218	
82 VPZ INVESTMENT COMPANY LLC		800 FLEM	IKEY WEST	FL	33040-6949	
83 WALKER STEPHEN ROSS		502 MARC	KEY WEST	FL	33040-7134	
84 WHITNEY BROOKS		809 FLEM	IKEY WEST	FL	33040-6903	
85						
86						
87						
88						
89						