Staff Report

THE CITY OF KEY WEST PLANNING BOARD Staff Report



To: Chair and Planning Board Members

- From: Melissa Paul-Leto, Planner Analyst
- Through: Thaddeus Cohen, Planning Director
- Meeting Date: September 15, 2016
- Agenda Item:Variance 1109 Stump Lane (RE# 00007120-000000; AK# 1007382) –
A request for variances to rear and side setback requirements in order to
reconstruct the roof and renovate an existing accessory structure located
within the Historic High Density Residential (HHDR) Zoning District
pursuant to Sections 122-630(6) (b.) and 122-630(6) (c.) of the Land
Development Regulations of the Code of Ordinances of the City of Key
West, Florida.
- **Request:** A request to variances for the minimum rear and side setback requirements.
- Applicant: Vernon Chevalier
- Property Owners: Vernon Chevalier

Location:1109 Stump Lane (RE# 00007120-000000; AK# 1007382)Zoning:Historic High Density Residential (HHDR) Zoning District



Background:

This subject property is located within the HHDR zoning district. The property consists of a one and two story single family residence with an existing accessory structure located in the rear of the property. The applicant is proposing to reconstruct the roof of the accessory structure as well renovate the structure to use as a guest room. The existing structure is nonconforming with the rear and side setbacks and the proposal to raise the roof expands the 3-D envelope.

Relevant HHDR Zoning District Dimensional Requirements: Code Section 122-630						
Dimensional	Required/	Existing	Proposed	Change / Variance		
Requirement	Requirement Allowed		Fioposed	Required?		
Maximum height						
(Accessory	30 feet	6.75 feet	7.75 feet	Complies		
structure)						
Maximum building	50%	1,510 sf	1,422 sf	Complies		
coverage	1,976 sf	1,510 \$1	1,422 51	Complies		
Maximum	60%	1.620 cf	1 E 21 cf	Complies		
impervious surface	2,371.8 sf	1,639 sf	1,531 sf	Complies		
				Existing		
Minimum	35%	728 sf	728 sf	Non-conformity		
Open Space	1,383.55 sf	720 51	728 ST	No change		
				Complies		
				No change /		
Minimum lot size	4,000 SF	3,953 SF	3,953 SF	Existing		
Willing of Size				Non-conformity		
				Complies		
Minimum front						
setback (Accessory	5 feet	24 feet	24 feet	Complies		
structure to rear of	5 1661	24 1001		complies		
house)						
Minimum side						
setback (Accessory	5 feet	1 foot	1 foot	Variance Required		
structure to	Jieet	11000	11000	-4 feet		
property line)						
Minimum side						
setback (accessory	5 feet	37 feet	37 feet	Complies		
structure to	51661	57 1661	57 1661	Complies		
property line)						
Minimum rear				Variance Required		
setback (Accessory	5 feet	1 foot	1 foot	-4 feet		
structure)						

<u>Process</u>: Planning Board: Local Appeal Period: DEO Review Period:

September 15, 2016 30 days Up to 45 days

Analysis – Evaluation for Compliance With The Land Development Regulations:

The standards for considering variances are set forth in Section 90-395(a) of the City of Key West (the "City") Land Development Regulations ("LDRs"). Before any variance may be granted, the Planning Board must find all of the following:

(1) Existence of special conditions or circumstances. That special conditions and circumstances exist which are peculiar to the land, structure or building involved and which are not applicable to other land, structures or buildings in the same zoning district.

The land, structure and building on the subject property does not have special conditions or circumstances involved that any other property located within the HHDR Zoning District possesses.

(2) Conditions not created by applicant. That the special conditions and circumstances do not result from the action or negligence of the applicant.

Currently, the accessory structure is non-conforming to the rear and side setback requirements. The applicant is proposing to reconstruct the roof and renovate the existing accessory structure. The reconstruction of the roof raises the height of the structure by one foot thus expanding the 3-d envelope of the existing non-conformity.

(3) Special privileges not conferred. That granting the variance requested will not confer upon the applicant any special privileges denied by the land development regulations to other lands, buildings or structures in the same zoning district.

Granting the requested variance would confer special privileges upon the Applicant that are denied by the LDRs to other lands, buildings and structures in the HHDR Zoning District.

(4) Hardship conditions exist. That literal interpretation of the provisions of the land development regulations would deprive the applicant of rights commonly enjoyed by other properties in this same zoning district under the terms of this ordinance and would work unnecessary and undue hardship on the applicant.

The accessory structure is currently being used as storage space. The applicant may continue that use and renovate the structure without the need of a variance. However, the applicant has chosen to raise the height of the existing structure so it may be used as a guest room. Thus triggering the need for the variance request.

- (5) Only minimum variance granted. That the variance granted is the minimum variance that will make possible the reasonable use of the land, building, or structure. The variance requested is not the minimum required that will make possible the reasonable use of the building / structure. However, it is the minimum necessary to accommodate the request.
- (6) Not injurious to the public welfare. That the granting of the variance will be in harmony with the general intent and purpose of the land development regulations and that such variance will not be injurious to the area involved or otherwise detrimental to the public interest or welfare.

The granting of the requested variance would not be injurious to the area involved and otherwise detrimental to the public interest.

(7) Existing nonconforming uses of other property not the basis for approval. No nonconforming use of neighboring lands, structures, or buildings in the same district, and no permitted use of lands, structures or buildings in other districts shall be considered grounds for the issuance of a variance.

The Applicant has not used existing nonconforming uses of other property in the HHDR Zoning District or permitted uses of property in other zoning districts as the grounds for approval of the requested variances.

Concurrency Facilities and Other Utilities or Service (Code Section 108-233):

It does not appear that the requested variances would trigger any public facility capacity issues.

<u>Pursuant to Code Section 90-395(b)</u>, the Planning Board shall make factual findings regarding the following:

(1) That the standards established by Code Section 90-395 have been met by the applicant for a variance.

The standards for the granting of variances established by Code Section 90-395 have not all been met by the Applicant.

(2) That the applicant has demonstrated a "good neighbor policy" by contacting or attempting to contact all noticed property owners who have objected to the variance application, and by addressing the objections expressed by these neighbors. The Planning Department has not received any public comment both for and against the requested variance.

Recommendation:

Based on the above analysis of the standards for considering variances established by the Comprehensive Plan and the Land Development Regulations, the Planning Department recommends the requested variances be **DENIED**.

Application



Application For Variance

City of Key West, Florida • Planning Department 3140 Flagler Avenue • Key West, Florida 33040-4602 • 305-809-3720 • www.keywestcity.com

Application Fee: \$1,150.00 / After-the-Fact: \$2,150.00

(includes \$100.00 advertising/noticing fee and \$50.00 fire review fee)

Please complete this application and attach all required documents. This will help staff process your request quickly and obtain necessary information without delay. If you have any questions, please call 305-809-3720.

PROPERTY DESCRIPTION: Site Address:	LANE		
Zoning District:	×	Real Es	state (RE) #:
Property located within the Historic Di	istrict?	No	
APPLICANT: Downer	□ Authorized Represent <i>A J R</i> . <i>/KELLY RYA</i>	ative N	
Mailing			Address:
City: 160 BOWNE ROAD K	ATLANTIC HIGHLANDS	State:/.J.	07716p
Home/Mobile Phone:	.9638 Office:	Fax:	
Email: WIGWAMER 35@	fol. com		
PROPERTY OWNER: (if different than Name:	,		
Mailing			Address:
City:		State:	Zip:
Home/Mobile Phone:	Office:	Fax:	
Description of Proposed Construction, <u>LODF · ON <u>AEAL</u> EXIS</u>		CONSTRUCTION OF EXL	
List and describe the specific variance(LECONSTRUCTION OF NOOF	s) being requested: ON EXISTING STING	TURE.	
Are there any easements, deed restriction for the second s			
		REC	EIVE



City of Key West • Application for Variance

Carry A

Will any work be within the dripline (canopy) of any tree on or off the property? If yes, provide date of landscape approval, and attach a copy of such approval.

🗆 Yes	No
□ Yes	No.

Is this variance request for habitable space pursuant to Section 122-1078?

Please fill out the relevant Site Data in the table below. For Building Coverage, Impervious Surface, Open Space and F.A.R. provide square footages and percentages.

RequirementZoningFlood ZoneSize of SiteHeightFront SetbackSide SetbackSide SetbackStreet Side SetbackStreet Side SetbackBuilding CoverageImpervious SurfaceParkingHandicap ParkingBicycle ParkingOpen Space/ LandscapingNumber and type of unitsConsumption Area or		Site D	ata Table		
Flood ZoneSize of SiteHeightFront SetbackSide SetbackSide SetbackStreet Side SetbackRear SetbackF.A.RBuilding CoverageImpervious SurfaceParkingHandicap ParkingBicycle ParkingOpen Space/ LandscapingNumber and type of unitsConsumption Area or			Existing	Proposed	Variance Request
Size of SiteHeightFront SetbackSide SetbackSide SetbackSide SetbackStreet Side SetbackRear SetbackRear SetbackBuilding CoverageImpervious SurfaceParkingHandicap ParkingBicycle ParkingOpen Space/ LandscapingNumber and type of unitsConsumption Area or	Zoning				
HeightImage: Consumption Area orHeightImage: Consumption Area orFront SetbackImage: Consumption Area orFront SetbackImage: Consumption Area orFront SetbackImage: Consumption Area orHeightImage: Consumption Area orHei	Flood Zone				
Front SetbackImage: Consumption Area orSide SetbackImage: Consumption Area orStreet Side SetbackImage: Consumption Area or	Size of Site				
Side SetbackImage: SetbackStreet Side SetbackImage: SetbackRear SetbackImage: SetbackF.A.RImage: SetbackBuilding CoverageImage: SetbackImpervious SurfaceImage: SetbackParkingImage: SetbackHandicap ParkingImage: SetbackBicycle ParkingImage: SetbackDopen Space/ LandscapingImage: SetbackNumber and type of unitsImage: SetbackConsumption Area orImage: Setback	Height				
Side SetbackImage: SetbackStreet Side SetbackImage: SetbackRear SetbackImage: SetbackF.A.RImage: SetbackBuilding CoverageImage: SetbackImpervious SurfaceImage: SetbackParkingImage: SetbackHandicap ParkingImage: SetbackBicycle ParkingImage: SetbackOpen Space/ LandscapingImage: SetbackNumber and type of unitsImage: SetbackConsumption Area orImage: Setback	Front Setback				
Street Side SetbackImage: SetbackRear SetbackImage: SetbackF.A.RImage: SetbackBuilding CoverageImage: SetbackImpervious SurfaceImage: SetbackParkingImage: SetbackHandicap ParkingImage: SetbackBicycle ParkingImage: SetbackOpen Space/ LandscapingImage: SetbackNumber and type of unitsImage: SetbackConsumption Area orImage: Setback	Side Setback				
Rear SetbackImage: Consumption Area orImage: Consumption Area orRear SetbackImage: Consumption Area orImage: Consumption Area or	Side Setback				
F.A.RImage: Consumption Area orImage: Consumption Area orImage: Consumption Area orF.A.RImage: Consumption Area orImage: Consumption Area orImage: Consumption Area orF.A.RImage: Consumption Area orImage: Consumption Area orImage: Consumption Area orF.A.RImage: Consumption Area orImage: Consumption Area orImage: Consumption Area or	Street Side Setback				
Building CoverageImpervious SurfaceImpervious SurfaceImpervious SurfaceImpervious SurfaceImpervious SurfaceParkingImpervious SurfaceImpervious SurfaceHandicap ParkingImpervious SurfaceImpervious SurfaceBicycle ParkingImpervious SurfaceImpervious SurfaceBicycle ParkingImpervious SurfaceImpervious SurfaceOpen Space/ LandscapingImpervious SurfaceImpervious SurfaceNumber and type of unitsImpervious SurfaceImpervious SurfaceConsumption Area orImpervious SurfaceImpervious Surface	Rear Setback				
Impervious SurfaceImpervious SurfaceParkingImpervious SurfaceParkingImpervious SurfaceHandicap ParkingImpervious SurfaceBicycle ParkingImpervious SurfaceOpen Space/ LandscapingImpervious SurfaceNumber and type of unitsImpervious SurfaceConsumption Area orImpervious Surface	F.A.R				
Parking	Building Coverage				
Handicap ParkingImage: Consumption Area orHandicap ParkingImage: Consumption Area orHandicap ParkingImage: Consumption Area or	Impervious Surface				
Bicycle Parking					
Open Space/ Landscaping	Handicap Parking				
Number and type of units Consumption Area or					
Consumption Area or					
Consumption Area or Number of seats					
Number of seats	Consumption Area or				
SEG EXISTING SURVEY	Number of seats				

OF REAR EXISTING BULLOING

This application is reviewed pursuant to Section 90-391 through 90-397 of the City of Key West Land Development Regulations (LDRs). The City's LDRs can be found in the Code of Ordinances online at http://www.municode.com/Library/FL/Key_West under Subpart B.

*Please note, variances are reviewed as quasi-judicial hearings, and it is improper for the owner or applicant to speak to a Planning Board member or City Commissioner about the hearing.

City of Key West • Application for Variance

1

Standards for Considering Variances

Before any variance may be granted, the Planning Board and/or Board of Adjustment must find all of the following requirements are met:

1. Existence of special conditions or circumstances. That special conditions and circumstances exist which are peculiar to the land, structure or building involved and which are not applicable to other land, structures or buildings in the same zoning district.

EXISTING BUICDING HAD A PROBLEMATIC FLAT ROOF WITH VERY LITTLE HEAD CLEARANCE INTERIOR OF STRUCTURE RAISED ROOF HEIGHT AND ADDED APITCHED ROOF. (SEE DRAWINGS + PHOTOGRAPHS)

- 2. Conditions not created by applicant. That the special conditions and circumstances do not result from the action or negligence of the applicant.
- 3. Special privileges not conferred. That granting the variance(s) requested will not confer upon the applicant any special privileges denied by the land development regulations to other lands, buildings or structures in the same zoning district.

4. Hardship conditions exist. That literal interpretation of the provisions of the land development regulations would deprive the applicant of rights commonly enjoyed by other properties in this same zoning district under the terms of this ordinance and would work unnecessary and undue hardship on the applicant.

5. Only minimum variance(s) granted. That the variance(s) granted is/are the minimum variance(s) that will make possible the reasonable use of the land, building or structure.

City of Key West • Application for Variance

6. Not injurious to the public welfare. That granting of the variance(s) will be in harmony with the general intent and purpose of the land development regulations and that such variances will not be injurious to the area involved or otherwise detrimental to the public interest or welfare.

7. Existing nonconforming uses of other property shall not be considered as the basis for approval. That no other nonconforming use of neighboring lands, structures, or buildings in the same district, and that no other permitted use of lands, structures or buildings in other districts shall be considered grounds for the issuance of a variance.

The Planning Board and/or Board of Adjustment shall make factual findings regarding the following:

- That the standards established in Section 90-395 have been met by the applicant for a variance.
- That the applicant has demonstrated a "good neighbor policy" by contacting or attempting to contact all noticed property owners who have objected to the variance application, and by addressing the objections expressed by these neighbors. Please describe how you have addressed the "good neighbor policy."

REQUIRED SUBMITTALS: All of the following must be submitted in order to have a complete application. Please submit one paper copy and one electronic copy of all materials.

- □ Correct application fee. Check may be payable to "City of Key West."
- □ Notarized verification form signed by property owner or the authorized representative.
- □ Notarized authorization form signed by property owner, if applicant is not the owner.
- □ Copy of recorded warranty deed
- □ Property record card
- □ Signed and sealed survey
- □ Site plan (plans MUST be signed and sealed by an Engineer or Architect)
- □ Floor plans
- □ Stormwater management plan

Verification

City of Key West Planning Department



Verification Form (Where Authorized Representative is an individual)

I, <u>VERNONCHEVALER</u>, being duly sworn, depose and say that I am the Authorized Representative of the Owner (as appears on the deed), for the following property identified as the subject matter of this application:

1109-STUMP LANG KEY WEST FL. 33000 Street address of subject property

All of the answers to the above questions, drawings, plans and any other attached data which make up the application, are true and correct to the best of my knowledge and belief. In the event the City or the Planning Department relies on any representation herein which proves to be untrue or incorrect, any action or approval based on said representation shall be subject to revocation.

X Signature Authorizo kentative

Subscribed and sworn to (or affirmed) before me on this

.

Name of Authorized Representativ

He/She is personally known to me or has presented

Loun bme as identification.

the day of Joric by

tery's Signature and Sean

JACQUELINE TARA YANIAK ID # 20641574 or stamped Name of Acknowled OTARY PUBLIC STATE OF NEW JERSEY My Commission Expires August 9, 2019

Commission Number, if any

Deed

11:17AM Doc# 2040222 08/04/2015 MONROE COUNTY AMY HEAV Records of AMY HEAVILIN

08/04/2015 11:17AM DEED DOC STAMP CL: Krys \$8,276.80

Doc# 2040222 Bk# 2754 Pa# 781

Prepared by and return to: Gregory S. Oropeza, Esq. Attorney at Law Smith | Oropeza | Hawks 138-142 Simonton Street Key West, FL 33040 305-296-7227 File Number: 2015-193 Will Call No .:

\$1,182,323.00

Parcel Identification No. 00007120-000000

[Space Above This Line For Recording Data]

Warranty Deed (STATUTORY FORM - SECTION 689.02, F.S.)

This Indenture made this 31st day of July, 2015 between Leonard Gartner, a single man whose post office address is 106 Sea Lane, Delray Beach, FL 33483 of the County of Palm Beach, State of Florida, grantor*, and Vernon Chevalier and Kelly Ryan, as joint tenants with rights of survivorship whose post office address is 1109 Stump Lane, Key West, FL 33040 of the County of Monroe, State of Florida, grantee*,

Witnesseth that said grantor, for and in consideration of the sum of TEN AND NO/100 DOLLARS (\$10.00) and other good and valuable considerations to said grantor in hand paid by said grantee, the receipt whereof is hereby acknowledged, has granted, bargained, and sold to the said grantee, and grantee's heirs and assigns forever, the following described land, situate, lying and being in Monroe County, Florida, to-wit:

Part of Lot 5 of Subdivision of Lot 4 in Square 44 on the Island of Key West, a diagram of which is duly recorded in Book "K" Monroe County, Records, Pages 68-69, said lot commencing 100 feet from the Northwest corner of an alley 26 feet wide and distant 126 feet from the corner of Frances and Southard Streets and running thence along said alley Northeast 25 feet; thence at right angles Northwest 50 feet, thence at right angles Northeast 25 feet; thence at right angles Northwest 50 feet; thence at right angles Southwest 50 feet, thence at right angles Southeast 100 feet to the Place of Beginning.

AND ALSO:

2 ... - State

> A parcel of land on the Island of Key West and known as a part of Lot 4, Square 44 according to William A. Whitehead's Map delineated in February A.D. 1829; said parcel being further described by metes and bounds as follows: Commencing at the intersection of the NW' ly right of way line of Southard Street with the NE' ly right of way line of Frances Street and running thence in a NW' ly direction along the NE' ly right of way line of the said Frances Street for a distance of 126 feet to the NW' ly right of way line of Stump Lane; thence NE' ly and along the NW' ly right of way line of the said Stump Lane for a distance of 100 feet to the Point of Beginning; thence NW' ly and at right angles for a distance of 54.0 feet; thence SW' ly and at right angles for a distance of 1.97 feet to an existing chain link fence, thence SE' ly with a deflection angle of 89 Degrees 17' 02" to the left and along said fence for a distance of 54. 0 feet to the NW' ly right of way line of the said Stump Lane; thence NE' ly and along the said Stump Lane for a distance of 2.65 feet back to the Point of Beginning.

AND ALSO:

A parcel of land on the Island of Key West and known as a part of Lot 4, Square 44. according to William A. Whitehead's Map delineated in February A.D. 1829, said parcel being further described by metes and bounds as follows: Commencing at the intersection of the NW' ly right of way line of Southard Street with the NE' ly right of way line of Frances Street and running thence in a NW' ly direction along the NE' ly right of way line of the said Frances Street for a distance of 126 feet to the NW' ly right of way line of Stump Lane; thence NE' ly and along the NW' ly right of way line of the

DoubleTimes

Doc# 2040222 Bk# 2754 Pg# 782

said Stump Lane for a distance of 100 feet; thence NW' ly and at right angles for a distance of 54.0 feet to the Point of Beginning; thence continue NW' ly along the prolongation of the previously described course for a distance of 46.0 feet, thence SW' ly and at right angles for a distance of 1.4 feet to an existing chain link fence; thence SE' ly with a deflection angle of 89 Degrees 17' 02" to the left and along said fence for a distance of 46.0 feet; thence NE' ly with a deflection angle of 90 Degrees 42' 58" to the left for a distance of 1. 97 feet back to the Point of Beginning.

and said grantor does hereby fully warrant the title to said land, and will defend the same against lawful claims of all persons whomsoever.

* "Grantor" and "Grantee" are used for singular or plural, as context requires.

In Witness Whereof, grantor has hereunto set grantor's hand and seal the day and year first above written.

Signed, sealed and delivered in our presence:

Name: Witness Name:

(Seal) Leonard Gartner

State of New York County of Westchester

The foregoing instrument was acknowledged before me this 31st day of July, 2015 by Leonard Gartner, who [] is personally known or [X] has produced a driver's license as identification.

Printed Name:

STATE OF FLORIDA COUNTY OF MONROE


This Copy is a True Copy of the

[Notary Seal]

lersa l Notary Public oresa k

8-11-2016

THERESA ROSEN My Commission Expires: Notary Public State of New York Lic. # 01R06191233 Comm. Exp. 8-11-201



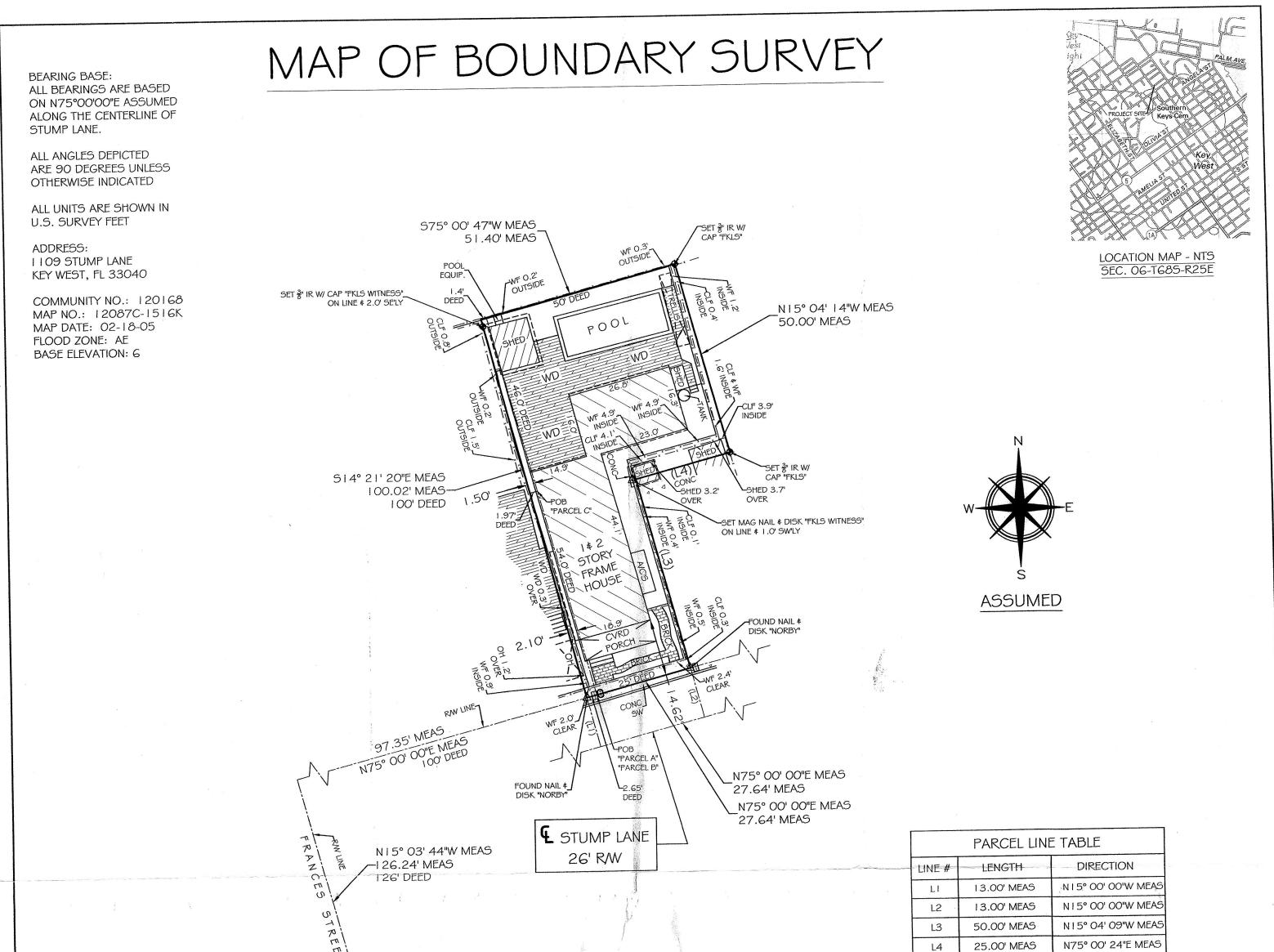
Original on File in this Office. Witness my hand and Official Seal. This A.D., 20 16 AMY HEAVILIN renti Con Jerk Ch



MONROE COUNTY OFFICIAL RECORDS

DoubleTime®

Survey



25.00' MEAS

N75° 00' 24"E MEAS

LEGAL DESCRIPTION -

T

SOUTHARD STREET

Part of Lot 5 of Subdivision of Lot 4 in Square 44 on the Island of Key West, a diagram of which is duly recorded in Book "K" Monroe County, Records, Page 68-69, said Lot Commencing 100 feet from the Northwest corner of an alley 26 feet wide and distant 126 feet from the corner of Frances and Southard Streets and running thence along said alley Northeast 25 feet; thence at right angles Northwest 50 feet; thence at right angles Northwest 50 feet; thence at right angles Southwest 50 feet, thence at right angles Southeast 100 feet to the Place of Beginning.

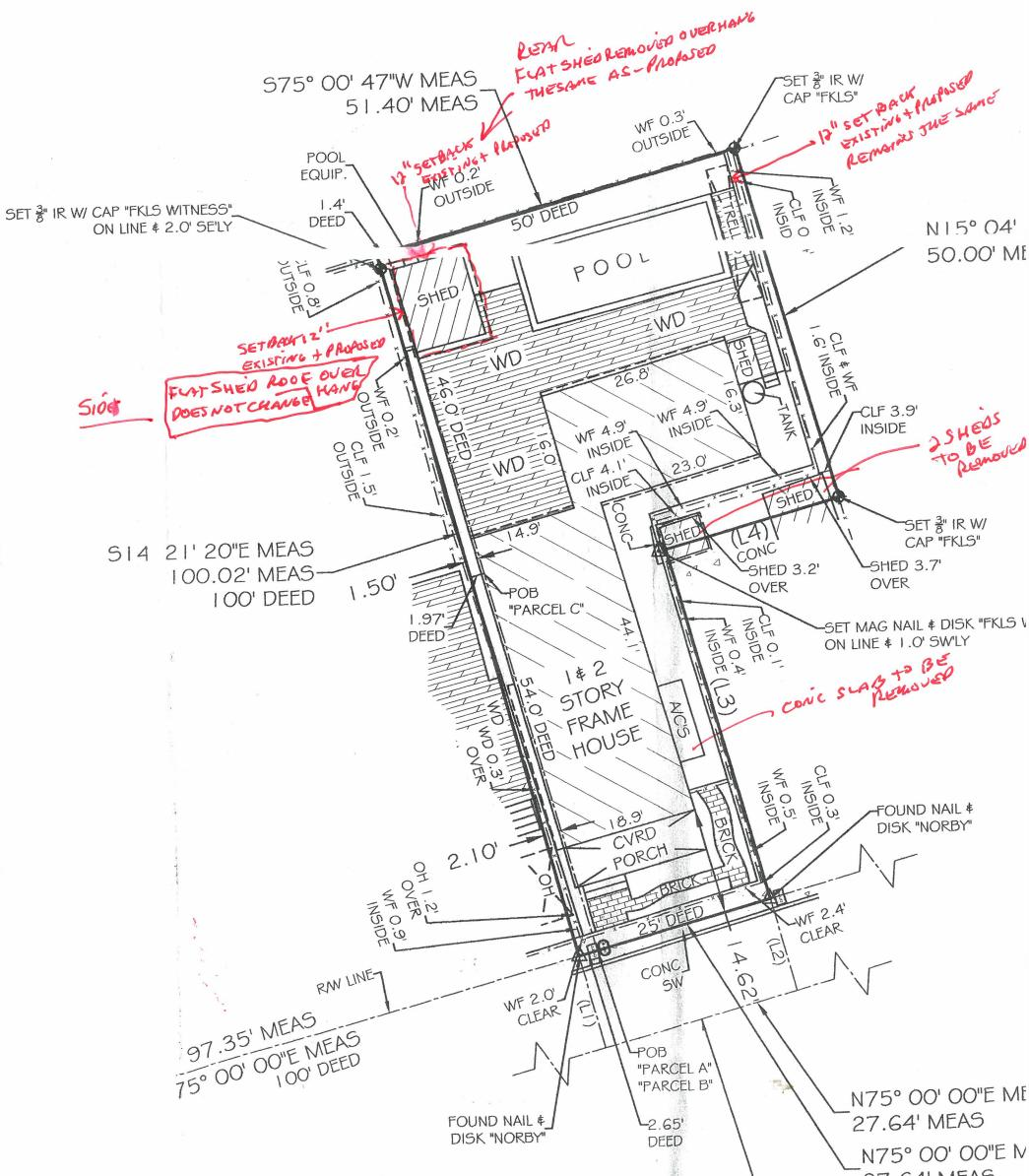
A parcel of land on the Island of Key West and known as a part of Lot 4, Square 44 according to William A. Whitehead's Map delineated in February A.D. 1829, said parcel being further described by metes and bounds as follows: Commencing at the intersection of the NWly right of way line of Southard Street with the NE'ly right of way line of Frances Street and running thence in a NWly direction along the NE'ly right of way line of the said Frances Street for a distance of 126 feet to the NWly right of way line of Stump Lane; thence NE'ly and along the NWly right of way line of the said Stump Lane for a distance of 100 feet to the Point of Beginning; thence NWly and at right angles for a distance of 54.0 feet; thence SWly and at right angles for a distance of 1.97 feet to an existing chain link fence; thence SE'ly with a deflection angle of 89° 17'02" to the left and along said fence for a distance of 54.0 feet to the NW'ly right of way line of the said Stump Lane; thence NE'ly and along the said Stump Lane for a distance of 2.65 feet back to the Point of Beginning.

PARCEL C: (AND ALSO)

A parcel of land on the Island of Key West and known as a part of Lot 4, Square 44 according to William A. Whitehead's Map delineated in February A.D. 1829, said parcel being further described by metes and bounds as follows: Commencing at the intersection of the NWly right of way line of Southard Street with the NE'ly right of way line of Frances Street and running thence in a NWly direction along the NE'ly right of way line of the said Frances Street for a distance of 126 feet to the NWly right of way line of Stump Lane; thence NE'ly and along the NWly right of way line of the said Stump Lane for a distance of 100 feet; thence NWly and at right angles for a distance of 54.0 feet to the Point of Beginning; thence continue NWly along the prolongation of the previously described course for a distance of 46.0 feet; thence SWIy and at right angles for a distance of 1.4 feet to an existing chain link fence; thence SE'ly with a deflection angle of 89°17'02" to the left and along said fence for a distance of 46.0 feet; thence NE'ly with a deflection angle of 90°42'58" to the left for a distance of 1.97 feet back to the Point of Beginning.

	NOTE: FOUNDATIONS BENEATH THE SURFACE ARE NOT SHOWN. MEASURED DIMENSION PLATTED OR DESCRIBED DIMENSIONS UNLESS INDICATED OTHERWISE.	NS EQUAL	
CERTIFIED TO - Vernon Chevalier and Kelly Ryan; Smith Oropeza Hawks, P.L.; First American Title Insurance Company;	THE FOLLOWING IS A LIST OF ABBREVIATIONS THAT MAY BE FOUND ON THIS SHELT.BFP = BACK-FLOW PREVENTERGUY = GUY WREPOC = POINT OF COMMBO = BLOW OUTHB = HOSE BIBPOC = POINT OF REVERSBO = BLOW OUTHB = HOSE BIBPRC = POINT OF REVERSC = C = CONCRETE CURB & GUTTERIF = IRON PIPEPRM = PERMANENT RETC = C CONCRETE BLOCKL = ARC LENGTHR = IRON PIPEC = C CHAININK FENCEMB = MAILBOXPT = POINT OF TANGENTC = C CHAININK FENCEMB = MAILBOXSSC 0 = SANITARY 5EWC = C CONCRETE MOUMENTMEAS = MEASUREDSSC 0 = SANITARY 5EWC = C CONCRETE FOWER POLEMH = MEAN HIGH WATER LINETDM = TEMPORARY BENCVRD = COVEREDNGVD = NATIONAL GEODETICVERTICAL DATUM (1929)DELTA = CENTRAL ANGLEVERTICAL DATUM (1929)TY = TYTICALDELSE = DRAINAGE EASEMENTNTS = NOT TO SCALEUR = UNREADABLEDELSE = DEGE OF FAVEMENTPC = POINT OF COMPOUND CURVEW = WOOD DECKFH = FINSHED FLOOR ELEVATIONPM = PARKING METERWF = WOOD DECKFH = FINCE INSIDEPC = PERMANENT CONTROL POINTWF = WOOD DECKFH = FROLE INSIDEPCP = PERMANENT CONTROL POINTWF = WOOD DECKFH = FROLE INSIDEPC = PERMANENT CONTROL POINTWF = WOOD POWER PFN = FOURDPD = POINT OF COMPOUND CURVEWF = WOOD POWER PFN = FOURD MEDENPD = POINT OF COMPOUND CURVEWF = WOOD POWER PFN = ENCE INSIDEPC = PERMANENT CONTROL POINTWF = WOOD POWER PFN = FOURD MEDNEPD = POINT OF BEGINNINGWF	E CURVE RENCE ER CLEAN-OUT CHMARK	1"=20'
NOTE: LEGAL DESCRIPTIONS HAVE BEEN FURNISHED BY THE CLIENT OR HIS/HER REPRESENTATIVE, PUBLIC RECO DESCRIPTIONS NOR HAVE ADJOINING PROPERTIES BEEN RESEARCHED TO DETERMINE OVERLAPS OR HIATUS. A PROHIBITED WITHOUT WRITTEN CONSENT OF THE SIGNING PARTY. THE BOLD LINE SHOWN HEREON REPRESENT FOR THIS SURVEY, THE APPARENT MEAN HIGH WATER LINE IS SHOWN FOR REFERENCE ONLY.	PI = POINT OF INTERSECTION WRACK LINE = LINE OF FOL = FENCE ON LINE PI = POINT OF INTERSECTION WW = WATER VALVE	ESE CONCRETE POWER POLE	0 10 20 40
3CALE: I "=20' FIELD WORK 07/29/2015 DATE 07/29/2015 REVISION XX/XX/XXXX DATE XX/XX/XXXX	RT II FLORIDA STATUTES.		3,952.38 SQFT±
SHEET I OF I DRAWN BY: MPB CHECKED BY: SIGNED INVOICE NO.: ERIC A. ISAAC9, DM #6783, PROFESSIONAL SURVEYOR AND MAPPER	NOT VALID WITHOUT THE SIGNATURE AND THE RAISED SEAL OF A FLORIDA SURVEYOR AND MAPPER SL DF A FLORIDA SL DF A F		

Site Plan



L STUMP LANE

26' R/W

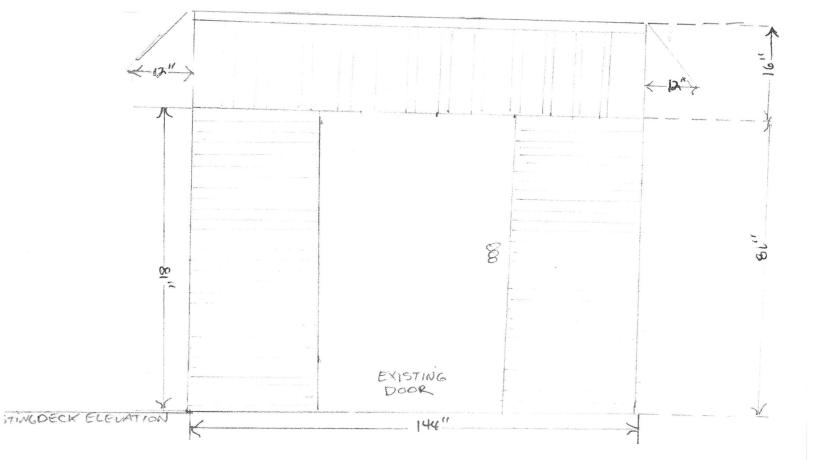
27.64' MEAS

NI 5° 03' 44"W MEAS -126.24' MEAS

0552

AUG. 30-2016 FLOOR PLAN 1109 STUMP ANE REAR BLOG. EXISTING FOOT PRINT OF BLOG. REMAINS THESAN NOT TO SCALE REAR K 12 . HALFWALL S'HIGH TPILET POOL 12' SIDE HALF WALL 5 5' 1:164 48" DOUBLE HUNG. WINDOW SINK EXISTING DOOR WAS EXISTING RE ALLED WINDOW WAS REPLACED WITH NEW DOOR NOTE ; TOILET WAS IN EXISTING BLOG AS WELL A SINK - JUST CHA GED LOCATION

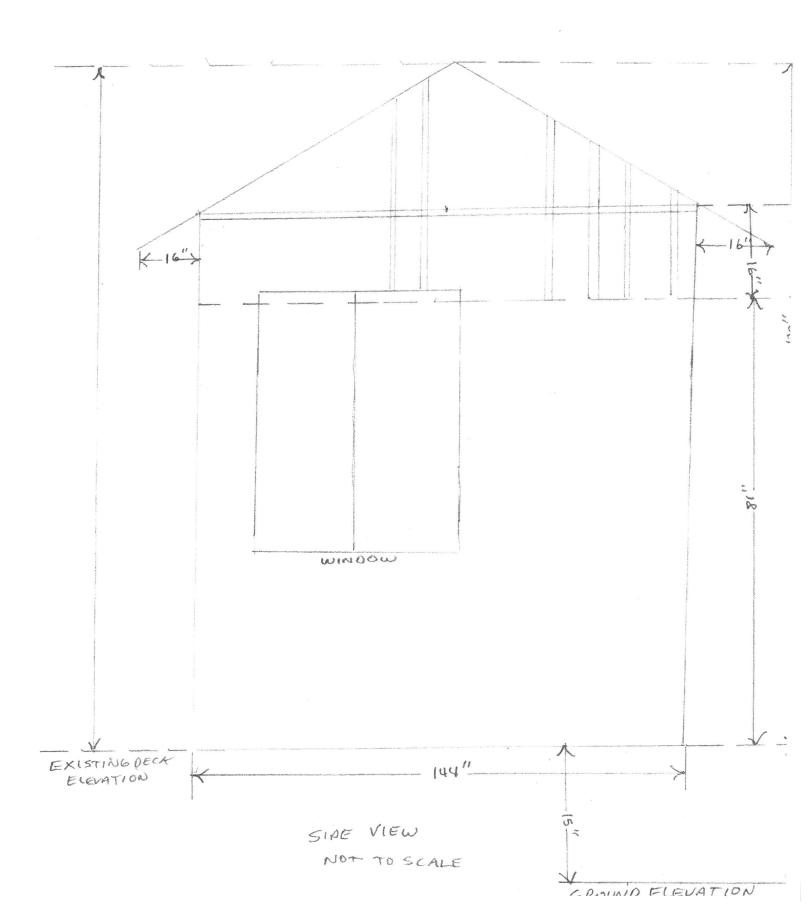
REALEXISTING BULLONG FRONT VIEW.




FRONT VIEW


NOT TO SCALE


OVERALL SIZE OF, EXISTING BLOG 12 × 12 AS DEPICTED ON SITE SURVEY 1109 STUMP LANE REAL EXISTING BUILDING SIDE VIEW




Site Photos









Property Appraiser



Scott P. Russell, CFA Property Appraiser Monroe County, Florida

Key West (305) 292-3420 Marathon (305) 289-2550 Plantation Key (305) 852-7130

The offices of the Property Appraiser will be closed up [58, September 5th for Labor Day. Requires Adobe Flash 10.3 or higher

Property Record Card -Maps are now launching the new map application version.

Alternate Key: 1007382 Parcel ID: 00007120-000000

Ownership Details

Mailing Address: CHEVALIER VERNON 1109 STUMP LN KEY WEST, FL 33040-7148 All Owners: CHEVALIER VERNON, RYAN KELLY R/S

Property Details

 PC Code:
 01 - SINGLE FAMILY

 Millage Group:
 10KW

 Affordable Housing:
 No

 Section-Township:
 06-68-25

 Range:
 1109 STUMP LN KEY WEST

 Location:
 1109 STUMP LN KEY WEST

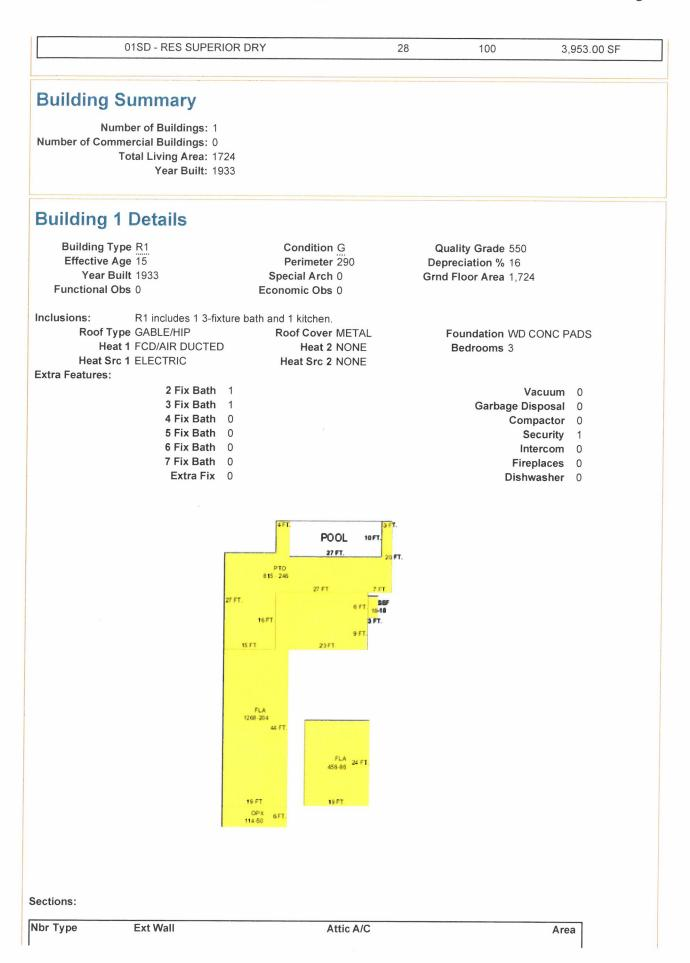
 Legal
 KW PT LOT 4 SQR 44 PP-520 OR438-270 OR924-1061 OR1163-1926/1928F/J OR1180-1673 OR1210-1265

 Description:
 OR1210-1266 OR1210-1362/63 OR1327-37/38 OR1327-39/40 OR1327-41/43 OR1688-2299/2300 OR2469-1664/31F/J OR2504-476/78 OR2754-781/82



Exemptions

Exemption			Amount
38 - HOMESTEAD R/S		25,000.00	
44 - ADDL HOMESTEAD)		25,000.00
Land Details			
Land Use Code	Frontage	Depth	Land Area



			# Stories	Year Built			Basement %	Finished Basement %	
1	OPX		1	1933			0.00	0.00	114
2	FLA	12:ABOVE AVERAGE WOOD	1	1933	N	Y	0.00	0.00	1,268
3	FLA	12:ABOVE AVERAGE WOOD	1	1933	N	Y	0.00	0.00	456
4	SBF	12:ABOVE AVERAGE WOOD	1	2002	N	N	0.00	0.00	18
5	PTO		1	2000			0.00	0.00	815

Misc Improvement Details

Nbr	Туре	# Units	Length	Width	Year Built	Roll Year	Grade	Life
1	PO4:RES POOL	270 SF	27	10	1983	1984	4	50
2	UB2:UTILITY BLDG	100 SF	10	10	1984	1985	4	50
3	FN2:FENCES	1,632 SF	272	6	1994	1995	2	30
5	PT2:BRICK PATIO	45 SF	15	3	1994	1995	2	50
6	PT2:BRICK PATIO	29 SF	19	2	1994	1995	2	50
7	PT2:BRICK PATIO	16 SF	4	4	1994	1995	2	50
8	FN2:FENCES	112 SF	28	4	2001	2002	2	30

Appraiser Notes

2003-05-02 - ASKING \$525,000.

Building Permits

Bldg	Number	Date Issued	Date Completed	Amount	Description	Notes
	05-1339	05/05/2005	08/16/2006	2,300	Residential	SAND AND REFINISH FLOORING
	04-1774	06/04/2004	10/27/2004	2,350	Residential	INTERIOR DOORS
	06-2449	04/20/2006	08/16/2006	2,200	Residential	REPLACE ROTTEN SIDING, REBUILD WINDOW SASHES
	B940620	02/01/1994	12/01/1994	1,500	Residential	REMODEL BEDROOM & CLOSET
	B943708	11/01/1994	09/01/1995	15,000	Residential	INTERIOR REMODELING
1	9704268	01/22/1998	01/01/1999	1,485	Residential	ALARM SYSTEM
1	9800011	06/24/1998	01/01/1999	300,000	Residential	6 NEW FIX & REPLACE EXIST
1	9800011	06/26/1998	01/01/1999	300,000	Residential	AC
	9803115	10/07/1998	11/24/1999	1,500	Residential	ELECTRICAL
1	0101515	04/06/2001	12/19/2001	700	Residential	ROOF REPAIRS
1	0101498	04/10/2001	12/19/2001	4,500	Residential	REPLACE DECK
	02-0741	04/02/2002	12/09/2002	1,755	Residential	ROOFING
	02-1544	06/13/2002	12/09/2002	8,800	Residential	RENOVATION
	02-1864	07/11/2002	12/09/2002	2,573	Residential	REPAIR ROOF
	02-2599	09/27/2002	12/09/2002	2,400	Residential	NEW PICKET FENCE

Parcel Value History

Certified Roll Values.

View Taxes for this Parcel.

Roll Year	Total Bldg Value	Total Misc Improvement Value	Total Land Value	Total Just (Market) Value	Total Assessed Value	School Exempt Value	School Taxabl Value
2016	235,403	18,428	921,186	1,175,017	1,175,017	25,000	1,150,017
2015	232,431	15,607	538,116	786,154	769,070	0	786,154
2014	236,422	14,303	448,430	699,155	699,155	0	699,155
2013	239,140	14,893	512,152	766,185	766,185	0	766,185
2012	244,575	15,657	276,865	537,097	537,097	25,000	512,097
2011	241,857	16,475	268,192	526,524	526,524	25,000	501,524
2010	262,748	17,374	337,279	617,401	617,401	25,000	592,401
2009	295,080	18,138	512,665	825,883	753,465	25,000	728,465
2008	271,139	18,957	554,749	844,845	752,712	25,000	727,712
2007	438,438	16,384	698,425	1,153,247	730,788	25,000	705,788
2006	316,792	17,027	379,145	712,964	712,964	25,000	687,964
2005	448,290	17,721	299,325	765,336	765,336	25,000	740,336
2004	255,737	18,358	279,370	553,465	553,465	0	553,465
2003	301,557	19,001	139,685	460,243	460,243	0	460,243
2002	228,938	26,883	139,685	395,506	395,506	0	395,506
2001	217,312	23,954	139,685	380,951	380,951	0	380,951
2000	165,554	22,009	75,829	263,392	263,392	0	263,392
1999	155,685	21,657	75,829	253,171	253,171	0	253,171
1998	131,515	18,896	75,829	226,240	226,240	0	226,240
1997	120,851	17,867	67,847	206,565	206,565	0	206,565
1996	95,970	14,658	67,847	178,475	178,475	0	178,475
1995	92,416	11,587	67,847	171,850	171,850	0	171,850
1994	78,198	10,093	64,396	152,686	152,686	0	152,686
1993	78,198	10,139	64,396	152,733	152,733	0	152,733
1992	78,198	10,420	64,396	153,014	153,014	0	153,014
1991	78,198	10,668	64,396	153,262	153,262	25,000	128,262
1990	71,958	10,947	50,191	133,096	133,096	25,000	108,096
1989	65,416	10,178	49,244	124,838	124,838	25,000	99,838
1988	26,517	8,991	41,668	77,176	77,176	25,000	52,176
1987	26,199	9,185	28,221	63,605	63,605	25,000	38,605
1986	26,348	9,421	27,274	63,043	63,043	25,000	38,043
1985	25,558	5,541	15,263	46,362	46,362	25,000	21,362
1984	23,828	0	15,263	39,091	39,091	0	39,091
1983	23,828	0	15,263	39,091	39,091	0	39,091
1982	24,307	0	13,875	38,182	38,182	0	38,182

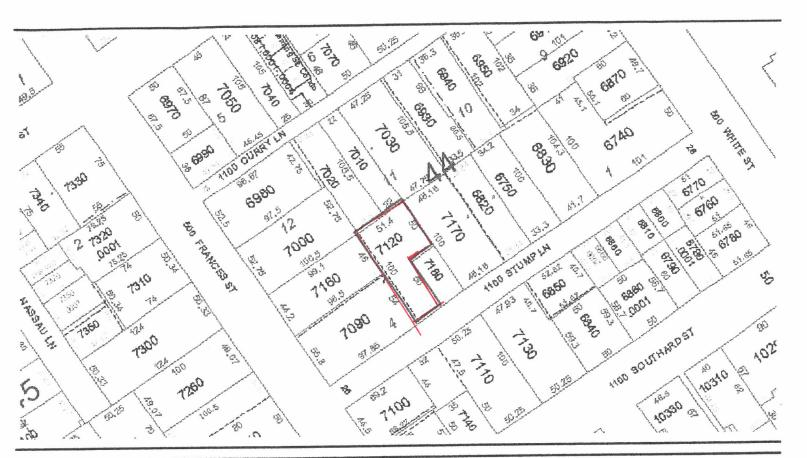
Parcel Sales History

NOTE: Sales do not generally show up in our computer system until about two to three months after the date of sale. If a recent sale does not show up in this list, please allow more time for the sale record to be processed. Thank you for your patience and understanding.

Sale Date	Official Records Book/Page	Price	Instrument	Qualification
7/31/2015	2754 / 781	1,182,400	WD	37
2/7/2011	2504 / 476	0	QC	11
4/4/2001	1688 / 2299	465,000	WD	Q
10/1/1994	1327 / 0041	210,000	WD	Q
4/1/1992	1210 / 1362	165,000	WD	U
8/1/1991	1180 / 1673	20,000	WD	H
10/1/1984	924 / 1061	60,000	WD	Q
2/1/1969	438 / 270	10,300	00	Q

This page has been visited 460 times.

Monroe County Property Appraiser Scott P. Russell, CFA P.O. Box 1176 Key West, FL 33041-1176



Printed:May 04, 2016

Monroe County, Florida MCPA GIS Portal

· di

DISCLABLER: The Monroe County Property Appraiser's office maintains data on property within the County solely for the purpose of fulfilling its responsibility to secure a just valuation for ad valorem tax purposes of all property within the County. The Monroe County Property Appraiser's office cannot guarantee its accuracy for any other purpose. Likewise, data provided regarding one tax year may not be applicable in prior or subsequent years. By requesting such data, you hereby understand and agree that the data is intended for ad valorem tax purposes only and should not be relied on for any other purpose.

As an employee of the Monroe County Property Appraiser's Office, I hereby certify that this is a true and correct copy of a record of the Property Appraiser's Office.

The undersigned makes no representation regarding the information or the accuracy of the information contained therein, but only represents a copy of a public record of this office.

MONROE COUNTY PROPERTY APPRAISER'S OFFICE

5/4/16

Danise D. Henriquez Monroe County Tax Collector P.O Box 1129, Key West, FL 33041-1129

Transaction #	12102195
Cashier:	
Paid By: CHEVALIER VERN	
and the second second product where shows around 10,000 10000 1	man more thank white white the state of the later of the article of the rest of the
Posted Date:	03/29/2016 09:13AM
Received Via:	In Person
Num. Items:	1
Total Tendered:	\$8,151.03
Receipt #:	107-15-00000001
Batch:	661201
Drawer:	107
Status:	Complete

almaan Llaady og Ne van de hende kenter wat weer de beste	Balance:	ala na manana kana kana kana kana kana kan	and an	\$0.00
Check	Acc#XXXX0 Chk#140			\$8,151.03
Payment	Details			Paid
Laure classe allow total stars and stars		1999 1999 1999 1999 1999 1999 1999 199	\$8,151.03	\$8,151.03
	Bill Yr: 2015 Regular Due: 03/31/2016	10-12-10 10-10-10-00-000 0000 0000 0000		
Real Estate	Acc# 1007382	03/29/2016	\$8,151.03	\$8,151.03
Item	Details	Effective Date	Due	Paid
Receipt	ne en servet han van de skande de de skande de skan Er 15. en skande de s	Cfiantico	Suc	Paid

2015 REAL ESTATE NOTICE OF AD VALOREM TAXES AND NON-AD VALOREM ASSESSMENTS

DANISE D. HENRIQUEZ, C.F.C. TAX COLLECTOR MONROE COUNTY

2015 REAL ESTATE REMINDER NOTICE OF AD VALOREM TAXES AND NON-AD VALOREM ASSESSMENTS **ALTERNATE KEY NUMBER** ESCROW CD MILLAGE CODE 1007382 10KW

6 - 4186

R

RETURN WITH PAYMENT

CHEVALIER VERNON RYAN KELLY R/S 1109 STUMP LN KEY WEST FL 33040-7148

0000712000000066825 1109 STUMP LN KEY WEST
KW PT LOT 4 SQR 44 PP-520 OR438-
270 OR924-1061 OR1163-1926/1928F
/J OR1180-1673 OR1210-1265 OR121
0-1266 OR1210-1362/63 OR1327-37/
See Additional Legal on Tax Roll
-

TAXING AUTHORITY		AD VALO MILLAGE RATE ASS	ESSED VALUE EXEMPT	ION AMOUNT TA	XABLE VALUE	TAXES LEVIED
SCHOOL STATE LAN SCHOOL LOCAL BO/ GENERAL REVENUE F&F LAW ENFORCE HEALTH CLINIC FLORIDA KEYS MOS CITY OF KEY WEST SO FL WATER MANA OKEECHOBEE BASIN EVERGLADES CONST	ARD FUND JAIL JUDICIAL SQUITO CONTROL AGEMENT DIST	1.8020 1.7480 .7810 2.1403 .0540 .5019 2.5908 .1459 .1586 .0506	786,154 786,154 769,070 769,070 769,070 769,070 769,070 769,070 769,070 769,070		786,154 786,154 769,070 769,070 769,070 769,070 769,070 769,070 769,070 769,070	1,416.65 1,374.20 600.64 1,646.04 41.53 386.00 1,992.51 112.21 121.97 38.91
	TOTAL MILLAGE	9.9731	AD VA	LOREM TAXES		\$7,730.66
	and the second se	NON-AD VALOR	EM ASSESSMENTS			and the second
KEY WEST STORMWA			RATE			AMOUNT 98.65 321.72
KEY WEST STORMWA	ASTE	DNLY ONE AMOU	NT IN YELLOW SH	ADED AREA		98.65
LEVYING AUTHORITY KEY WEST STORMWA KEY WEST SOLID W	ASTE	DNLY ONE AMOU				98.65
KEY WEST STORMWA KEY WEST SOLID W	ASTE	DNLY ONE AMOU \$8,15	NT IN YELLOW SHA			98.65 321.72
KEY WEST STORMWA KEY WEST SOLID W	ASTE PAY C		NT IN YELLOW SHA		importar S M	98.65 321.72 \$420.37 erse side for
KEY WEST STORMWA KEY WEST SOLID W COMBINED TAXES	ASTE PAY C AND ASSESSMENTS MARCH 31, 2016 8, 151.03 QUEZ, C.F.C.	\$8,15 PAYMENT IN CERTIFIED FUNDS 2015 RE/	NT IN YELLOW SHA NON-AD VALOREM A 1.03 APRIL 30, 2016 8,395.56 AL ESTATE REMINDER	PARCEL I: ADVERTISE	importar S M ED	98.65 321.72 \$420.37 erse side for nt information. AY 31, 2016 8,397.26
KEY WEST STORMWA KEY WEST SOLID W COMBINED TAXES IF PAID BY PLEASE PAY DANISE D. HENRI	ASTE PAY C AND ASSESSMENTS MARCH 31, 2016 8, 151.03 IQUEZ, C.F.C.	\$8,15 PAYMENT IN CERTIFIED FUNDS 2015 REA NOTICE	NON-AD VALOREM A 1.03 APRIL 30, 2016 8,395.56	PARCEL I: ADVERTISE	importar S M ED	98.65 321.72 \$420.37 erse side for nt information. AY 31, 2016 8,397.26
KEY WEST STORMWA KEY WEST SOLID W COMBINED TAXES IF PAID BY PLEASE PAY OANISE D. HENRI	ASTE PAY C AND ASSESSMENTS MARCH 31, 2016 8, 151.03 IQUEZ, C.F.C.	\$8,15 PAYMENT IN CERTIFIED FUNDS 2015 REA NOTICE ESCROW CD	NON-AD VALOREM A NON-AD VALOREM A 1.03 APRIL 30, 2016 8,395.56 AL ESTATE REMINDER OF AD VALOREM TAXI	PARCEL I: ADVERTISE	importar S M ED	98.65 321.72 \$420.37 erse side for nt information. AY 31, 2016 8,397.26

IF PAID BY	MARCH 31, 2016	PAYMENT IN	APRIL 30, 2016	PARCEL IS	MAY 31, 2016
PLEASE PAY	8,151.03	CERTIFIED FUNDS	8, 395, 56	ADVERTISED	
			0,350.00	ADVERIBED	8,397.26