

### Staff Report for Item 6

То:	Chairman Bryan Green and Historic Architectural Review Commission Members
From:	Kelly Perkins HARC Assistant Planner
Meeting Date:	March 28, 2017
Applicant:	Bender & Associates
Application Number:	H17-03-0006
Address:	#1109 Fleming Street

### **Description of Work:**

Demolition of rear and side porches at main house. Demolition of two-story front porch on accessory structure. Partial demolition of roof on accessory structure.

### Site Facts:

#1109 Fleming Street is listed as a contributing resource and was constructed c.1889 according to the survey. The site has a historic eyebrow house and a rear two-story guesthouse. The rear of the property has a side facing Stickney Lane. The lot has two flood zones: the front of the property is in AE-6 and the rear is in AE-7.

This property came to HARC in May 2015 for the demolition of two structures in the rear -a carport and a shed. The Commission also approved renovations to the eyebrow house and a new guesthouse in July 2015 and again in December 2015.

### **Ordinance Cited in Review:**

Sec. 102-217 (2): Demolition of non-historic or non-contributing buildings.

Sec. 102-218 (b): Criteria for demolitions.

### **Staff Analysis**

This Certificate of Appropriateness proposes the demolition of a rear and side porch attached the rear of a contributing house, but those elements are not historic. The guesthouse, which has already been approved for demolition under an earlier application, is not historic. The rear walls of the addition behind the main eyebrow house have already been approved for demolition.

Staff believes the demolition will not result in the following items:

- (1) The demolition will not diminish the overall historic character of a district or neighborhood;
- (2) Nor will it destroy the historic relationship between buildings or structures and open space.
- (3) This demolition will not affect the front building façade.
- (4) Staff does not believe elements that are proposed to be demolished will qualify as contributing as set forth in Sec. 1021-62(3).

Therefore, this application can be considered for demolition. As these elements are not historic, only one reading is required for demolition.

# APPLICATION

# COMBINATION APPLICATION: FLOODPLAIN, CONSTRUCTION AND HARC \$50.00 APPLICATION FEE NON-REFUNDABLE

CITY OT	Key West	HARC PERMIT	10000 0 Le	100.000	MIT NUMBER	INITIAL & DATE
3140 FLAG	FLORIDA 33040	FLOODPLAIN F				REVISION #
Phone: 305	.809.3956	FLOOD ZONE	PANEL #	ELEV. L. FL.	SUBSTANTIAL	IMPROVEMENT
www.cityofl	keywest-fl.gov	-			YES	NO%
ADDRESS OF PROPOSED PROJECT:	1109 Flemin	g Street				# OF UNITS 1
RE # OR ALTERNATE KEY:	1005207					
NAME ON DEED:	Paul Murzy	n		PHONE NUMB	ER 317-4	96-3732
OWNER'S MAILING ADDRESS:	1109 Flemin	ng Street		EMAIL pm	urzyn@ho	otmail.com
	Key West,	FL 33040		1		
CONTRACTOR COMPANY NAME:				PHONE NUMB	ER	
CONTRACTOR'S CONTACT PERSON:				EMAIL		
ARCHITECT / ENGINEER'S NAME:	Bender & As	sociates		PHONE NUMB	ER 305-2	296-1347
ARCHITECT / ENGINEER'S ADDRESS:	410 Angela	410 Angela Street EMAIL				
	Kev West, F	Key West, FL 33040 hburkee@benderarchitects.com				
CONTRACT PRICE FOR PROJECT OR ES	STIMATED TOTAL FOR	MAT'L., LABOR 8	PROFIT:	ENT TO MISLEAD A	PUBLIC SERVAN	NT IN THE
CONTRACT PRICE FOR PROJECT OR ES FLORIDA STATUTE 837.06: WHOEVER KNOWINGL PERFORMANCE OF HIS OR HER OFFICIAL DUTY S PROJECT TYPE: X ONE OR TWO FAM CHANGE OF USE /	STIMATED TOTAL FOR Y MAKES A FALSE STATEME SHALL BE GUILTY OF A MISD MILYMULTI-FAMI OCCUPANCY XX_AD	MAT'L., LABOR 8 ENT IN WRITING AND EMEANOR OF THE S LYCOMME DDITION SIG	ROFIT:	ENT TO MISLEAD A EE PUNISHABLE PE R WITHIN FLOO	PUBLIC SERVAM ER SECTION 775. EMODEL DD ZONE	NT IN THE
CONTRACT PRICE FOR PROJECT OR ES FLORIDA STATUTE 837.06: WHOEVER KNOWINGL PERFORMANCE OF HIS OR HER OFFICIAL DUTY S PROJECT TYPE: X ONE OR TWO FAM CHANGE OF USE / X DEMOLITION DETAILED PROJECT DESCRIPTION INCL	STIMATED TOTAL FOR Y MAKES A FALSE STATEME SHALL BE GUILTY OF A MISD MILY MULTI-FAMI OCCUPANCY X AD SITE WORK X INTI LUDING QUANTITIES, S	MAT'L., LABOR 8 ENT IN WRITING AND EMEANOR OF THE S LYCOMME DITION SIG ERIOR _X EXT QUARE FOOTAG	RCIAL BNAGE ERIOR E ETC.,	ENT TO MISLEAD A EE PUNISHABLE PE NEW R WITHIN FLOO AFTER-THE-F	PUBLIC SERVAN ER SECTION 775. EMODEL DD ZONE FACT	NT IN THE 082 OR 775.083.
CONTRACT PRICE FOR PROJECT OR ES FLORIDA STATUTE 837.06: WHOEVER KNOWINGL PERFORMANCE OF HIS OR HER OFFICIAL DUTY S PROJECT TYPE: X ONE OR TWO FAM CHANGE OF USE / X DEMOLITION DETAILED PROJECT DESCRIPTION INCL Interior remodel of two of kitchen to Main House	STIMATED TOTAL FOR Y MAKES A FALSE STATEME SHALL BE GUILTY OF A MISD MILYMULTI-FAMI OCCUPANCY X AD SITE WORK X INTI UDING QUANTITIES, S OSTRUCTURES, Se, addition (	MAT'L., LABOR 8 ENT IN WRITING AND EMEANOR OF THE S LYCOMME DITIONSIG ERIOR _X EXT QUARE FOOTAG (1) Main of porch a	PROFIT: WITH THE INTE ECOND DEGRE RCIAL GNAGE ERIOR E ETC., HOUSE at Main	ENT TO MISLEAD A EE PUNISHABLE PE _NEW R _ WITHIN FLOO _ AFTER-THE-F & (1) Gu House a	PUBLIC SERVAM ER SECTION 775. EMODEL DD ZONE FACT	NT IN THE 082 OR 775.083.
CONTRACT PRICE FOR PROJECT OR ES FLORIDA STATUTE 837.06: WHOEVER KNOWINGL PERFORMANCE OF HIS OR HER OFFICIAL DUTY S PROJECT TYPE: X ONE OR TWO FAM CHANGE OF USE / X DEMOLITION DETAILED PROJECT DESCRIPTION INCL Interior remodel of two of kitchen to Main House	STIMATED TOTAL FOR Y MAKES A FALSE STATEME SHALL BE GUILTY OF A MISD MILYMULTI-FAMI OCCUPANCY X AD SITE WORK X INTI UDING QUANTITIES, S OSTRUCTURES, Se, addition (	MAT'L., LABOR 8 ENT IN WRITING AND EMEANOR OF THE S LYCOMME DITIONSIG ERIOR _X EXT QUARE FOOTAG (1) Main of porch a	PROFIT: WITH THE INTE ECOND DEGRE RCIAL GNAGE ERIOR E ETC., HOUSE at Main	ENT TO MISLEAD A EE PUNISHABLE PE _NEW R _ WITHIN FLOO _ AFTER-THE-F & (1) Gu House a	PUBLIC SERVAM ER SECTION 775. EMODEL DD ZONE FACT	NT IN THE 082 OR 775.083.
CONTRACT PRICE FOR PROJECT OR ES FLORIDA STATUTE 837.06: WHOEVER KNOWINGL PERFORMANCE OF HIS OR HER OFFICIAL DUTY S PROJECT TYPE: X ONE OR TWO FAM CHANGE OF USE / X DEMOLITION DETAILED PROJECT DESCRIPTION INCL Interior remodel of two of kitchen to Main Hous It Guest House. Removal IVE OBTAINED ALL NECESSARY APPROVALS FRO	STIMATED TOTAL FOR Y MAKES A FALSE STATEME SHALL BE GUILTY OF A MISD MILYMULTI-FAMI OCCUPANCY X AD SITE WORK X INTI JUDING QUANTITIES, S S structures, se, addition of of existing	MAT'L., LABOR 8 ENT IN WRITING AND EMEANOR OF THE S LYCOMME DITIONSIG ERIOR _X EXT QUARE FOOTAG (1) Main of porch a non-histo GENCIES AND OTHE	PROFIT: WITH THE INTE ECOND DEGRE RCIAL BNAGE ERIOR E ETC., HOUSE at Main Dric po	ENT TO MISLEAD A EE PUNISHABLE PE NEWR WITHIN FLOO AFTER-THE-F & (1) Gu House a rches.	PUBLIC SERVAN ER SECTION 775. EMODEL DD ZONE FACT est Hous nd addit	NT IN THE 082 OR 775.083. Se. Addition
CONTRACT PRICE FOR PROJECT OR ES FLORIDA STATUTE 837.06: WHOEVER KNOWINGL PERFORMANCE OF HIS OR HER OFFICIAL DUTY S PROJECT TYPE: X ONE OR TWO FAM CHANGE OF USE / X DEMOLITION DETAILED PROJECT DESCRIPTION INCL Interior remodel of two of kitchen to Main House It Guest House. Removal ITVE OBTAINED ALL NECESSARY APPROVALS FROM OWNER PRINT NAME:	STIMATED TOTAL FOR Y MAKES A FALSE STATEME SHALL BE GUILTY OF A MISD MILYMULTI-FAMI OCCUPANCY X AD SITE WORK X INTI JUDING QUANTITIES, S S structures, se, addition of of existing	MAT'L., LABOR 8 ENT IN WRITING AND EMEANOR OF THE S LYCOMME DITIONSIG ERIOR X EXT QUARE FOOTAG (1) Main of porch a non-histo GENCIES AND OTHE QUALIFIER	PROFIT: WITH THE INTE ECOND DEGRE RCIAL BNAGE ERIOR E ETC., HOUSE at Main Dric po R PARTIES AS	ENT TO MISLEAD A EE PUNISHABLE PE NEWR WITHIN FLOO AFTER-THE-F & (1) Gu House a rches.	PUBLIC SERVAN ER SECTION 775. EMODEL DD ZONE FACT est Hous nd addit	NT IN THE 082 OR 775.083. Se. Addition
CONTRACT PRICE FOR PROJECT OR ES FLORIDA STATUTE 837.06: WHOEVER KNOWINGL PERFORMANCE OF HIS OR HER OFFICIAL DUTY S PROJECT TYPE: X_ONE OR TWO FAM CHANGE OF USE / XCHANGE OF USE / XC	STIMATED TOTAL FOR Y MAKES A FALSE STATEME SHALL BE GUILTY OF A MISD MILYMULTI-FAMI OCCUPANCY X AD SITE WORK X INTI JUDING QUANTITIES, S S structures, se, addition of of existing	MAT'L., LABOR 8 ENT IN WRITING AND EMEANOR OF THE S LYCOMME DITIONSIG ERIOR X EXT QUARE FOOTAG (1) Main of porch a non-histo GENCIES AND OTHE QUALIFIER QUALIFIER	PROFIT: WITH THE INTE ECOND DEGRE RCIAL BNAGE ERIOR E ETC., HOUSE at Main Dric po R PARTIES AS PRINT NAME:	ENT TO MISLEAD A E PUNISHABLE PE NEWR WITHIN FLOO AFTER-THE-F & (1) Gu House a rches.	PUBLIC SERVAN ER SECTION 775. EMODEL DD ZONE FACT est Hous nd addit	NT IN THE 082 OR 775.083. Se. Addition
	STIMATED TOTAL FOR Y MAKES A FALSE STATEME SHALL BE GUILTY OF A MISD MILYMULTI-FAMI OCCUPANCY X AD X AD X AD X INTI .UDING QUANTITIES, S OX INTI .UDING QUANTITIES, S 	MAT'L., LABOR 8 ENT IN WRITING AND EMEANOR OF THE S LYCOMME DITIONSIG ERIOR _X EXT QUARE FOOTAG (1) Main of porch a non-histo GENCIES AND OTHE QUALIFIER QUALIFIER Notary Signa	A PROFIT: WITH THE INTE ECOND DEGRE RCIAL BNAGE ERIOR E ETC., HOUSE at Main Dric po R PARTIES AS PRINT NAME: SIGNATURE: ature as to qualifi	ENT TO MISLEAD A E PUNISHABLE PE _NEW R _ WITHIN FLOO _ AFTER-THE-F & (1) Gu House a rches. APPLICABLE TO C	PUBLIC SERVAN ER SECTION 775. EMODEL DD ZONE FACT est Hous nd addit	NT IN THE 082 OR 775.083. Se. Addition
CONTRACT PRICE FOR PROJECT OR ES FLORIDA STATUTE 837.06: WHOEVER KNOWINGL PERFORMANCE OF HIS OR HER OFFICIAL DUTY S PROJECT TYPE: X_ONE OR TWO FAM CHANGE OF USE / XCHANGE OF USE / DETAILED PROJECT DESCRIPTION INCL CITETIOT remodel of two of kitchen to Main House It Guest House. Removal IVE OBTAINED ALL NECESSARY APPROVALS FRO OWNER PRINT NAME: OWNER SIGNATURE: Notary Signature as to owner: STATE OF FLORIDA; COUNTY OF MONROE, SWOFF	STIMATED TOTAL FOR Y MAKES A FALSE STATEME SHALL BE GUILTY OF A MISD MILYMULTI-FAMI OCCUPANCY X AD X AD X AD X INTI .UDING QUANTITIES, S OX INTI .UDING QUANTITIES, S 	MAT'L., LABOR 8 ENT IN WRITING AND EMEANOR OF THE S LYCOMME DITIONSIG ERIOR _X EXT QUARE FOOTAG (1) Main of porch a non-histo GENCIES AND OTHE QUALIFIER QUALIFIER Notary Signa	A PROFIT: WITH THE INTE ECOND DEGRE RCIAL BNAGE ERIOR E ETC., HOUSE at Main Dric po R PARTIES AS PRINT NAME: SIGNATURE: ature as to qualification of the second clorida; COUN	ENT TO MISLEAD A EE PUNISHABLE PE NEWR WITHIN FLOO AFTER-THE-F & (1) Gu House a rches. APPLICABLE TO C ier: 	PUBLIC SERVAN ER SECTION 775. EMODEL DD ZONE FACT est Hous nd addit OMPLETE THE D SWORN TO AND	NT IN THE 082 OR 775.083. Se. Additic cion of pos ESCRIBED PROJECT: SCRIBED BEFORE ME

\$100.00 3101905 \$100.00

PT

Trans pumber: VM VISA/MASTERC

Trans date: 2/28/17 Time: 9:06:53

\* BUILDING PERMITS-HEW

1.00

### PART B: SUPPLEMENTARY PROJECT DETAILS TO AVOID DELAYS / CALL-BACKS

PROPERTY STRUCTURES AFFECTED BY PROJECT: X MAIN STRUCTURE X ACCESSORY STRUCTURE SITE ACCESSORY STRUCTURES: \_\_\_\_ GARAGE / CARPORT \_\_\_ DECK \_\_\_ FENCE \_\_\_ OUTBUILDING / SHED FENCE STRUCTURES: 4 FT. 6 FT. SOLID 6 FT. / TOP 2 FT. 50% OPEN INGROUND \_\_\_\_\_ABOVE GROUND \_\_\_\_\_SPA / HOT TUB \_\_\_\_\_PRIVATE \_\_\_\_PUBLIC POOLS: PUBLIC POOLS REQUIRE BD. OF HEALTH LICENSE APPLICATION AT TIME OF CITY APPLICATION. PUBLIC POOLS REQUIRE BD. OF HEALTH LICENSE PRIOR TO RECEIVING THE CITY CERTIFICATE OF OCCUPANCY. ROOFING: X NEW ROOF-OVER TEAR-OFF X REPAIR AWNING X 5 V METAL \_\_\_\_ASPLT. SHGLS. \_\_X METAL SHGLS. \_\_\_ BLT. UP TPO OTHER FLORIDA ACCESSIBILITY CODE: 20% OF PROJECT FUNDS INVESTED IN ACCESSIBILITY FEATURES. SIGNAGE: \_\_\_\_\_ # OF SINGLE FACE \_\_\_\_\_ # OF DOUBLE FACE \_\_\_\_ REPLACE SKIN ONLY \_\_\_\_ BOULEVARD ZONE PROJECTING AWNING HANGING WINDOW POLE WALL SQ. FT. OF EACH SIGN FACE:

SUBCONTRACTORS / SPECIALTY CONTRACTORS SUPPLEMENTARY INFORMATION:

MECHANICAL: \_\_\_\_DUCTWORK \_\_\_COMMERCIAL EXH. HOOD \_\_\_\_INTAKE / EXH. FANS \_\_\_\_LPG TANKS A / C: \_\_\_COMPLETE SYSTEM \_\_\_AIR HANDLER \_\_\_CONDENSER \_\_\_\_MINI-SPLIT ELECTRICAL: \_\_\_LIGHTING \_\_\_RECEPTACLES \_\_\_HOOK-UP EQUIPMENT \_\_\_LOW VOLTAGE SERVICE: \_\_\_OVERHEAD \_\_\_UNDERGROUND \_\_\_1 PHASE \_\_\_\_3 PHASE \_\_\_\_\_AMPS PLUMBING: \_\_\_ONE SEWER LATERAL PER BLDG. \_\_\_INGROUND GREASE INTCPTRS. \_\_\_LPG TANKS RESTROOMS: \_\_\_\_MEN'S \_\_\_UNISEX \_\_\_ACCESSIBLE

### PART C: HARC APPLICATION FOR A CERTIFICATE OF APPROPRIATENESS

APPLICATION FEES: PAINTING SINGLE FAMILY: \$10 STAFF APPROVAL: \$50 COMMISSION REVIEW \$100 PLEASE ATTACH APPROPRIATE VARIANCES / RESOLUTIONS FROM HARC, PLANNING BOARD OR TREE COMMISSION. ATTENTION: NO BUILDING PERMITS WILL BE ISSUED PRIOR TO HARC APPROVAL.

PLEASE SEND ELECTRONIC SUBMISSIONS TO: harc@cityofkeywest-fl.gov

INDICATE TYPE OF CERTIFICATE. OF APPROPRIATENESS: X GENERAL X DEMOLITION SIGN X PAINTING OTHER

ADDITIONAL INFORMATION:

ARCHITECTURAL FEATURES TO BE ALTERED:	ORIGINAL MATERIAL:	PROPOSED MATERIAL:
See attached plans.		
1. The second	a literature and the	

DEMOLITION: PLEASE FILL OUT THE HARC APPENDIX FOR PROPOSED DEMOLITION.

DEMOLITION OF HISTORIC STRUCTURES IS NOT ENCOURAGED BY THE HISTORIC ARCHITECTURAL REVIEW COMMISSION.

SIGNAGE: (SEE PART B) \_\_\_\_ BUSINESS SIGN \_\_\_ BRAND SIGN \_\_\_ OTHER: \_\_\_

**BUSINESS LICENSE #** 

IF FACADE MOUNTED, SQ. FT. OF FACADE

SIGN SPECIFICATIONS		
SIGN COPY:	PROPOSED MATERIALS:	SIGNS WITH ILLUMINATION:
		TYPE OF LTG.:
		LTG. LINEAL FTG.:
MAX. HGT. OF FONTS:		COLOR AND TOTAL LUMENS:
IF LISING LIGHT FIXTURES PLEASE INDICATE HOW MANY:	INCLUDE SPEC. SHEET WITH LOO	CATIONS AND COLORS.

OT APPROVED	ARC STAFF OR COMMISSION REVIEW	TABLED FOR ADD'L. INFO.
	HARC MEETING DATE:	HARC MEETING DATE:
D DATE.		
	D DATE:	HARC MEETING DATE:

### PART D: STATE OF FLORIDA OFFICIAL NOTIFICATIONS AND WARNINGS

FLORIDA STATUTE 713.135: WARNING TO OWNER: YOUR FAILURE TO RECORD A 'NOTICE OF COMMENCEMENT' MAY RESULT IN YOUR PAYING TWICE FOR IMPROVEMENTS TO YOUR PROPERTY. A NOTICE OF COMMENCEMENT MUST BE RECORDED WITH THE COUNTY RECORDER AND A COPY POSTED ON THE JOB SITE BEFORE THE FIRST INSPECTION. IF YOU INTEND TO OBTAIN FINANCING CONSULT WITH YOUR LENDER OR AN ATTORNEY BEFORE RECORDING A NOTICE.

FLORIDA STATUTE 469: ABESTOS ABATEMENT. AS OWNER / CONTRACTOR / AGENT OF RECORD FOR THE CONSTRUCTION APPLIED FOR IN THIS APPLICATION. I AGREE THAT I WILL COMPLY WITH THE PROVISIONS F. S. 469.003 AND TO NOTIFY THE FLORIDA D. E. P. OF MY INTENT TO DEMOLISH / REMOVE ASBESTOS. IN ADDITION TO THE REQUIREMENTS OF THIS PERMIT APPLICATION, THERE MAY BE DEED RESTRICTIONS AND / OR ADDITIONAL RESTRICTIONS APPLICABLE TO THIS

PROPERTY THAT MAY BE FOUND IN THE PUBLIC RECORDS OF MONROE COUNTY AND THERE MAY BE ADDITIONAL PERMITS REQUIRED FROM OTHER GOVERNMENT ENTITIES SUCH AS AQUADUCT ATHORITY, FLORIDA DEP OR OTHER STATE AGENCIES; ARMY CORPS OF ENGINEERS OR OTHER FEDERAL AGENCIES.

FEDERAL LAW REQUIRES LEAD PAINT ABATEMENT PER THE STANDARDS OF THE USDEP ON STRUCTURES BUILT PRIOR TO 1978.

OFFICIAL USE ONLY BY PLANS EXAMINER OR CHIEF BUILDING OFFICIAL:			CBO OR PL. EXAM, APPROVAL:	
HARC FEES:	BLDG. FEES:	FIRE MARSHAL FEE:	IMPACT FEES:	
/				DATE:

### **CITY OF KEY WEST** CERTIFICATE OF APPROPRIATENESS APENDIX FOR DEMOLITIONS APPLICATION NUMBER H- - - -



This document applies only to those properties located within the City of Key West Historic Zoning Districts, properties outside the historic zoning districts which are listed as contributing in the Historic Architectural Survey and or properties listed in the National Register of Historic Places.

Applications must meet or exceed the requirements outlined by the Secretary of the Interior's Standards for Rehabilitation and Guidelines for Rehabilitation and the Key West's Historic Architectural Guidelines. Once submitted, the application shall be reviewed by staff for completeness and scheduled for presentation to the Historic Architectural Review Commission for the next available meeting, unless the demolition request is for a bona fide Code Compliance case, in which case staff may review and approve the demolition request. The applicant must be present at this meeting. Any person that makes changes to an approved Certificate of Appropriateness must submit a new application with such modifications.

The filing of this application does not ensure approval as submitted. Applications that do not possess the required submittals or documentation will be considered incomplete and will not be reviewed for approval.

### **CRITERIA FOR DEMOLITIONS**

Before any Certificate of Appropriateness may be issued for a demolition request, the Historic Architectural Review Commission must find that the following requirements are met (please review and comment on each criterion that applies);

- (1) If the subject of the application is a contributing or historic building or structure, then it should not be demolished unless its condition is irrevocably compromised by extreme deterioration or it does not meet any of the following criteria:
  - (a) The existing condition of the building or structure is irrevocably compromised by extreme deterioration.

The porches indicated to be demolished are non-historic

and non-contributing.

### OR THAT THE BUILDING OR STRUCTURE;

(a) Embodies no distinctive characteristics of a type, period, or method of construction of aesthetic or historic significance in the city and is not a significant and distinguishable building entity whose components may lack individual distinction.

The porches indicated to be demolished are non-historic

and non-contributing.

(b) Is not specifically associated with events that have made a significant contribution to local, state, or national history. The porches indicated to be demolished are non-historic

and non-contributing.

- (c) Has no significant character, interest, or value as part of the development, heritage, or cultural characteristics of the city, state or nation, and is not associated with the life of a person significant in the past. The porches indicated to be demolished are non-historic and non-contributing.
- (d) Is not the site of a historic event with a significant effect upon society.

The porches indicated to be demolished are non-historic and non-contributing.

(e) Does not exemplify the cultural, political, economic, social, or historic heritage of the city.

```
The porches indicated to be demolished are non-historic and non-contributing.
```

(f) Does not portray the environment in an era of history characterized by a distinctive architectural style.

The porches indicated to be demolished are non-historic and non-contributing.

(g) If a part of or related to a square, park, or other distinctive area, nevertheless should not be developed or preserved according to a plan based on the area's historic, cultural, natural, or architectural motif.

```
The porches indicated to be demolished are non-historic and non-contributing.
```

(h) Does not have a unique location or singular physical characteristic which represents an established and familiar visual feature of its neighborhood or of the city, and does not exemplify the best remaining architectural type in a neighborhood.

```
The porches indicated to be demolished are non-historic and non-contributing.
```

(i) Has not yielded, and is not likely to yield, information important in history.

```
The porches indicated to be demolished are non-historic and non-contributing.
```

### CITY OF KEY WEST CERTIFICATE OF APPROPRIATENESS APENDIX FOR DEMOLITIONS APPLICATION NUMBER H-\_\_\_\_\_



(2) For a contributing historic or noncontributing building or structure, a complete construction plan for the site is approved by the Historic Architectural Review Commission.

(a) A complete construction plan for the site is included in this application

Х	Yes	Number of pages and date on plans	14 pages, 2.27.17	
		Reason		

The following criteria will also be reviewed by the Historic Architectural Review Commission for proposed demolitions. The Commission shall not issue a Certificate of Appropriateness that would result in the following conditions (please review and comment on each criterion that applies);

(1) Removing buildings or structures that are important in defining the overall historic character of a district or neighborhood so that the character is diminished.

The porches indicated to be demolished are non-historic

and non-contributing.

(2) Removing historic buildings or structures and thus destroying the historic relationship between buildings or structures and open space; and

The porches indicated to be demolished are non-historic

and non-contributing.

AND

(3) Removing an historic building or structure in a complex; or removing a building facade; or removing a significant later addition that is important in defining the historic character of a site or the surrounding district or neighborhood.

The porches indicated to be demolished are non-historic

and non-contributing.

(4) Removing buildings or structures that would otherwise qualify as contributing.

The porches indicated to be demolished are non-historic

and non-contributing.

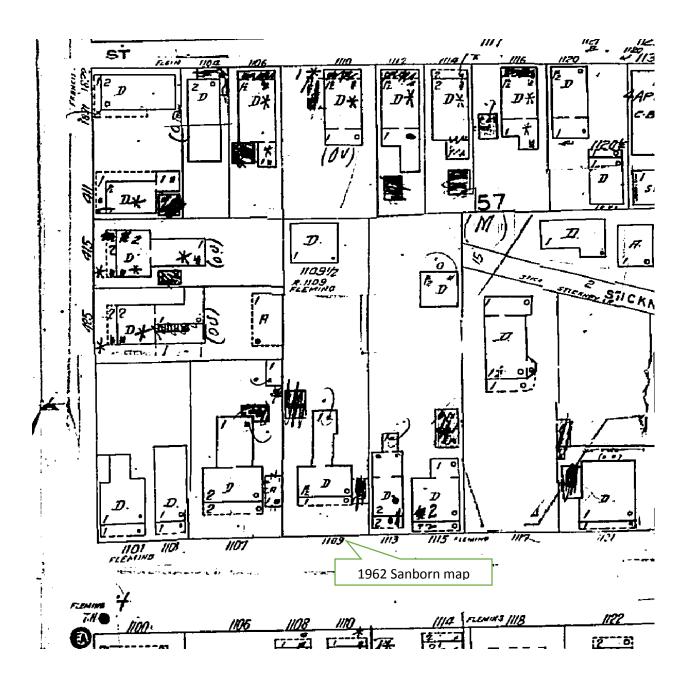
3 Page-HARC DEMO

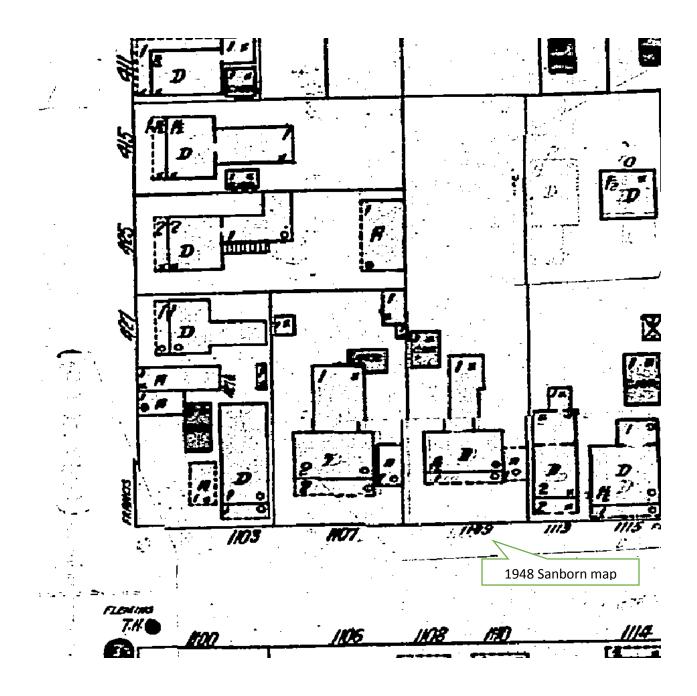
Nothing in this application is intended to alter the authority of the Building Official to condemn for demolition dangerous buildings, as provided in Section 102-218 of the Land Development Regulations and Chapter 14 of the Code of Ordinances.

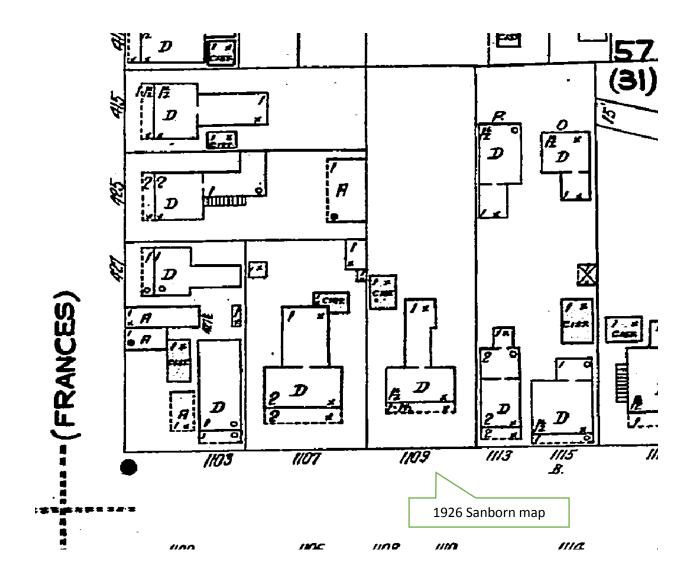
I hereby certify I am the owner of record and that the work shall conform to all applicable laws of this jurisdiction. By receiving a Certificate of Appropriateness, I realize that this project will require a Building Permit, approval **PRIOR** to proceeding with the work outlined above and that there will be a final inspection required under this application. I also understand that any changes to an approved Certificate of Appropriateness must be submitted for review.

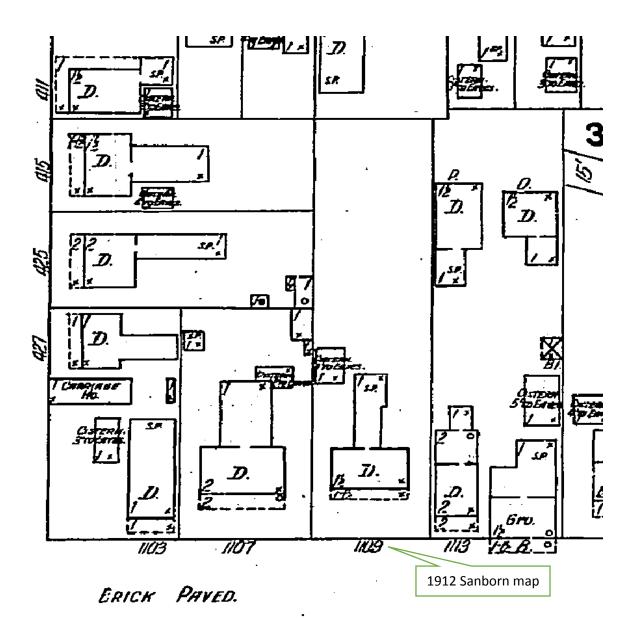
ROPERTY OWNER'S SIGNATURE:	OFFICE USE ONLY
1	BUILDING DESCRIPTION:
	tyle Listed in the NRHP Year
Reviewed by Staff on Notice of hearing posted First reading meeting date Second Reading meeting date TWO YEAR EXPIRATION DATE	Staff Comments

# SANBORN MAPS









# PROJECT PHOTOS







# Front of 1109 Fleming



Front of 1109 Fleming



View of rear of house from Stickney Lane



Rear of 1109 Fleming



Rear of 1109 Fleming







Front of existing guesthouse.



Front of existing guesthouse.



Side of existing guesthouse from Stickney Lane.



# Side of existing guesthouse.



Front porch of existing guesthouse.



## Neighboring Structures at Corner of Fleming and White



# Neighboring Structures on Fleming



## Neighboring Structures on Fleming



Neighboring Structures on Fleming



# View of Stickney Lane



# Neighboring Structure on Fleming Street

### SURVEY

### MAP OF BOUNDARY SURVEY

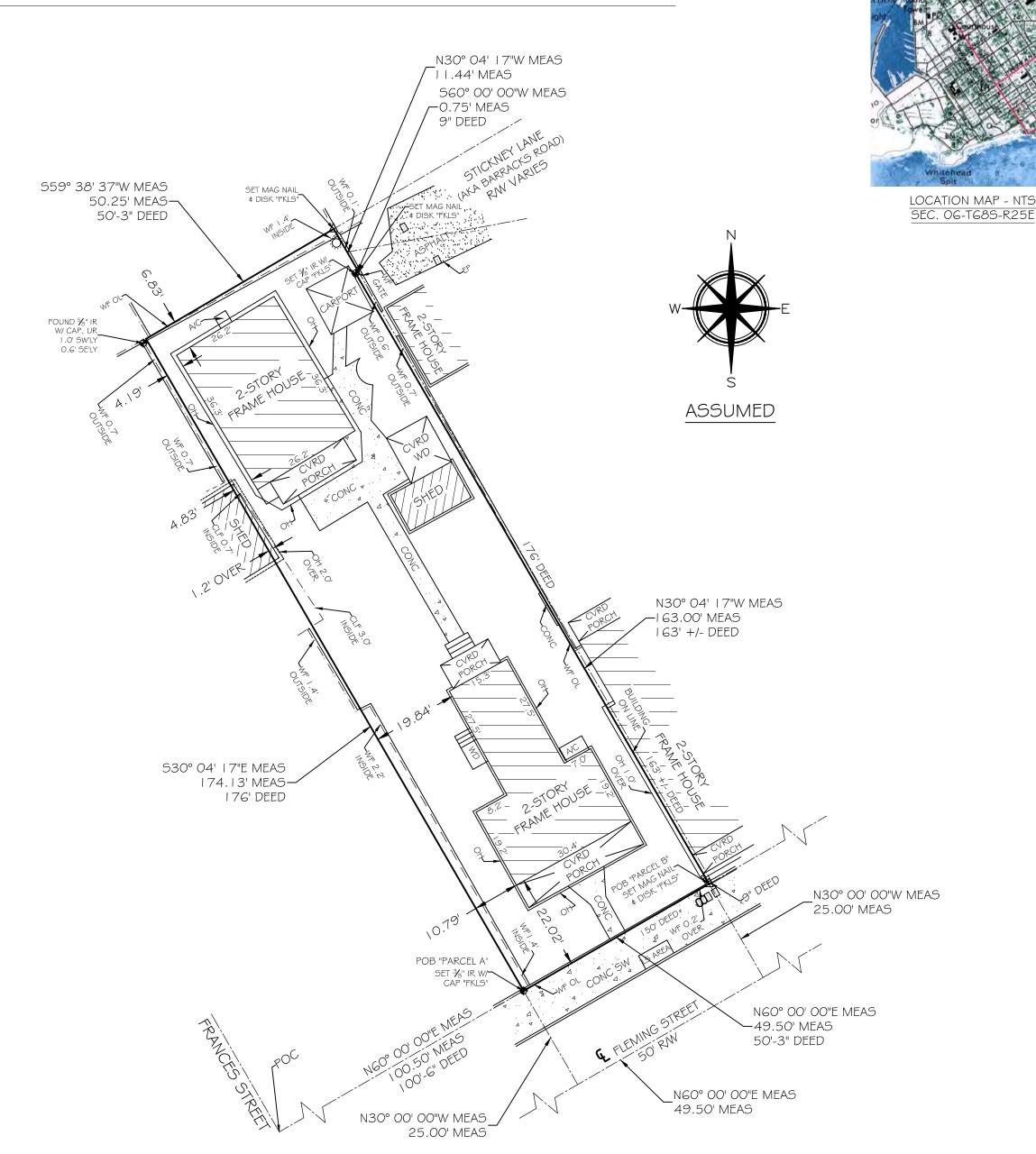
BEARING BASE: ALL BEARINGS ARE BASED ON NGO°OO'OO''E ASSUMED ALONG THE CENTERLINE OF FLEMING STREET.

ALL ANGLES DEPICTED ARE 90 DEGREES UNLESS OTHERWISE INDICATED

ALL UNITS ARE SHOWN IN U.S. SURVEY FEET

ADDRESS: I I 09 FLEMING STREET KEY WEST, FL 33040

COMMUNITY NO.: 120168 MAP NO.: 12087C-1516K MAP DATE: 02-18-05 FLOOD ZONE: AE BASE ELEVATION: 6 \$ 7



### LEGAL DESCRIPTION -

PARCEL A:

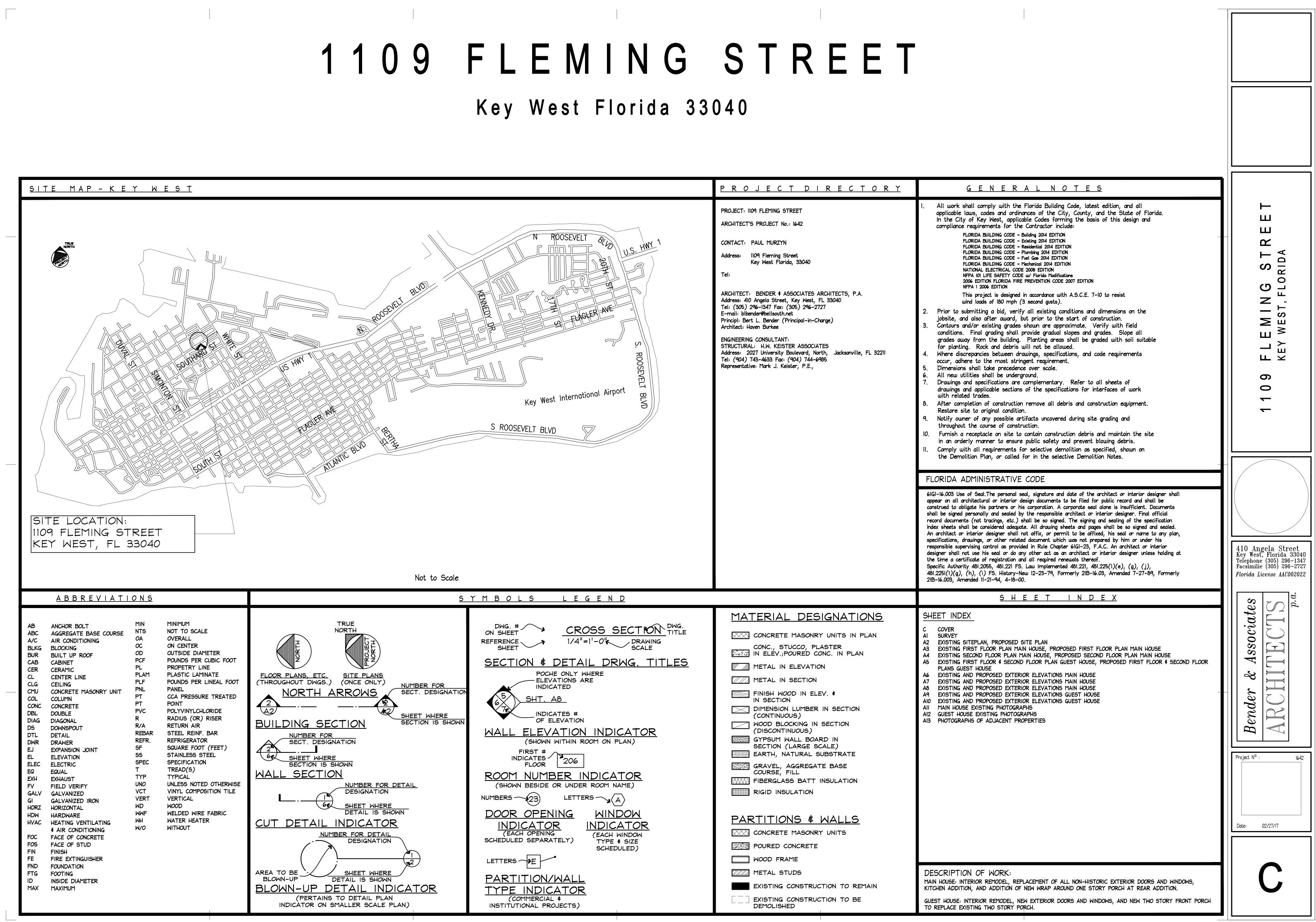
In the State of Florida, County of Monroe and City of Key West, and known and designated on the map of said City delineated by W.A. Whitehead in February, 1829, as Part of Lot Four of Square Thirty-one: COMMENCING at a point on Fleming Street one hundred feet and six inches from the corner of Francis and Fleming Street and running thence along said Fleming Street in a N.E. direction fifty feet and three inches; thence at right angles in a N.W. direction one hundred and seventy-six feet; thence at right angles in a S.W. direction fifty feet and three inches; thence at right angles in a N.W. direction one hundred and seventy-six feet back to the place of beginning.

### PARCEL B: (LESS AND EXCEPT)

On the Island of Key West, and known on William A. Whitehead's map of said Island delineated in February, A.D. 1829 as a part of Lot Four (4) in Square Thirty-one (31); COMMENCING at a point distant from the corner of Fleming and Frances Streets 150 feet and running thence in a Northeasterly direction on Fleming Street Nine (9) inches; thence at right angles in a Northwesterly direction one hundred sixty-three (163) feet more or less; thence at right angles in a Westerly direction nine (9) inches more or less; thence at right angles in a Southeasterly direction parallel with Frances Street one hundred sixty-three (163) feet more or less to the point of beginning.



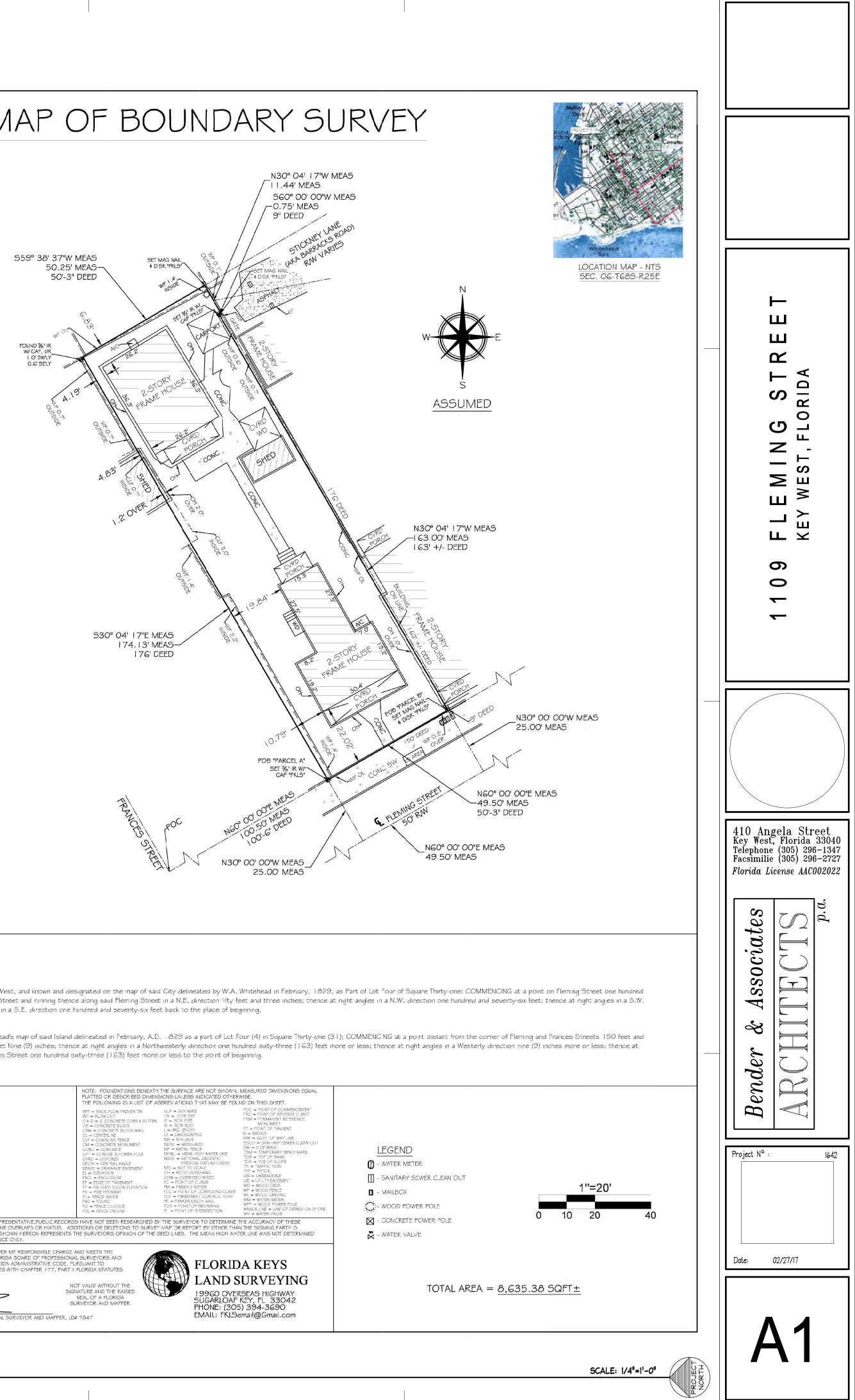
## **REVISED DESIGN**

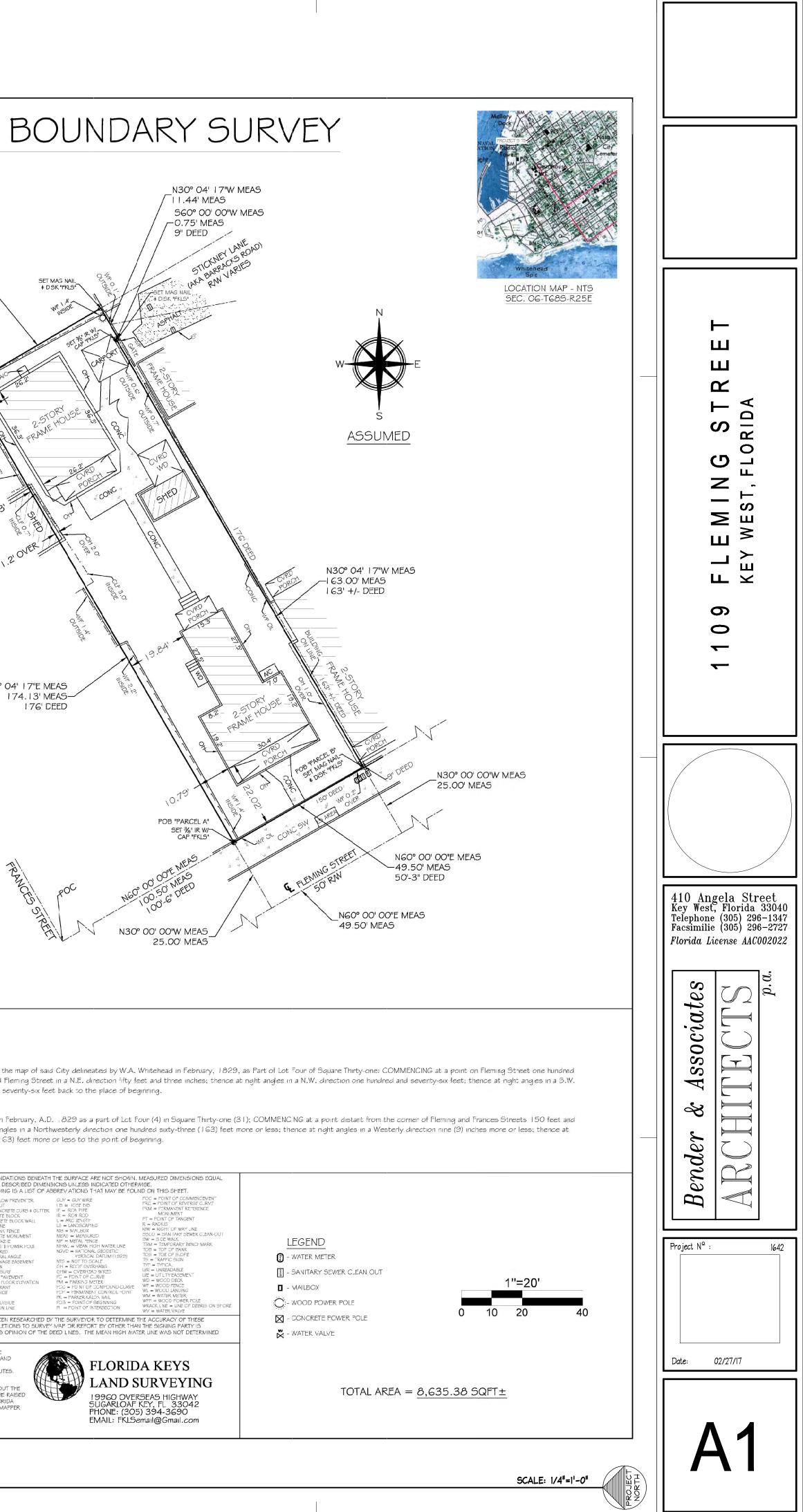


\_\_\_\_\_ \_\_\_\_\_ \_\_\_\_\_

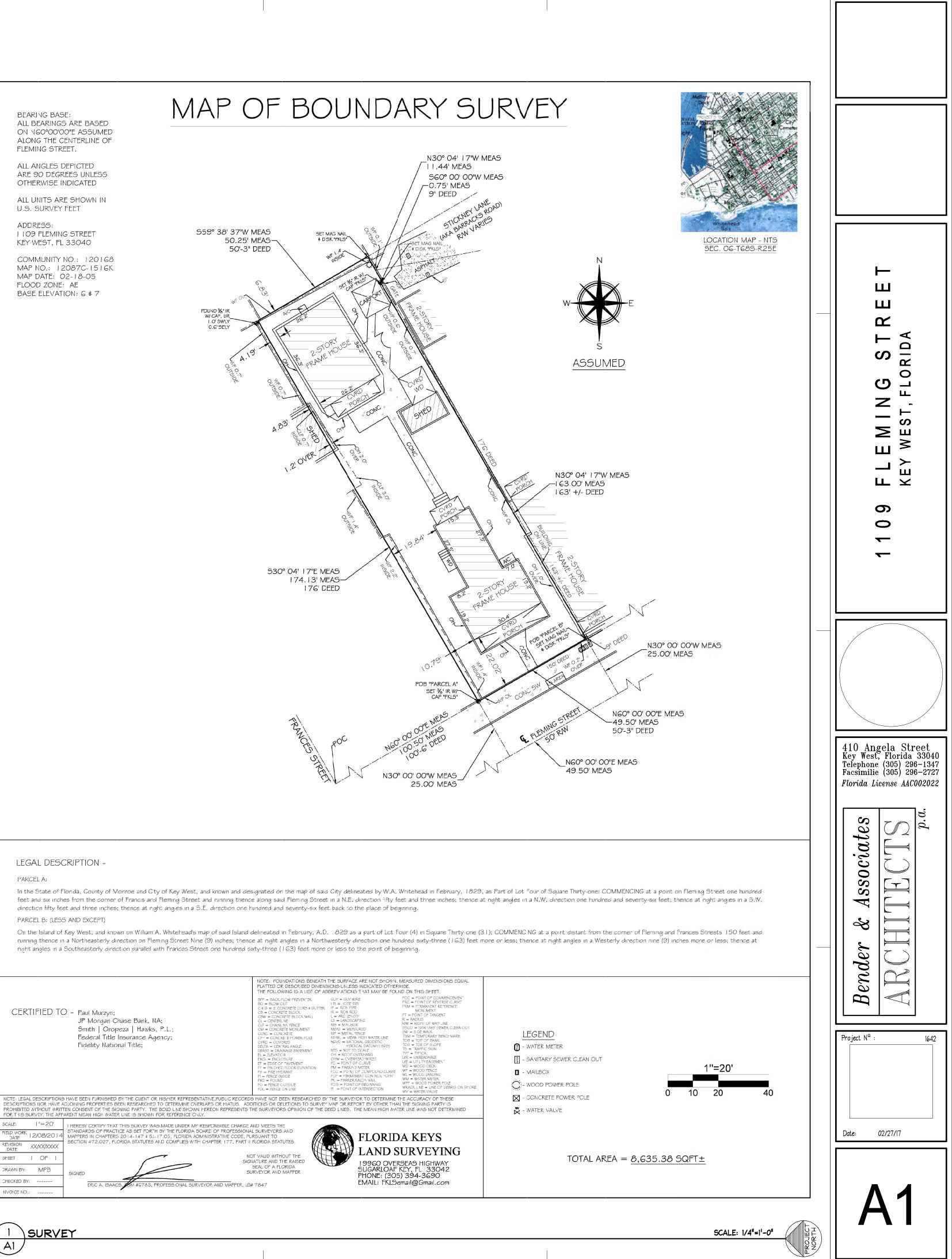


MAP DATE: 02-18-05 FLOOD ZONE: AE BASE ELEVATION: 6 ¢ 7



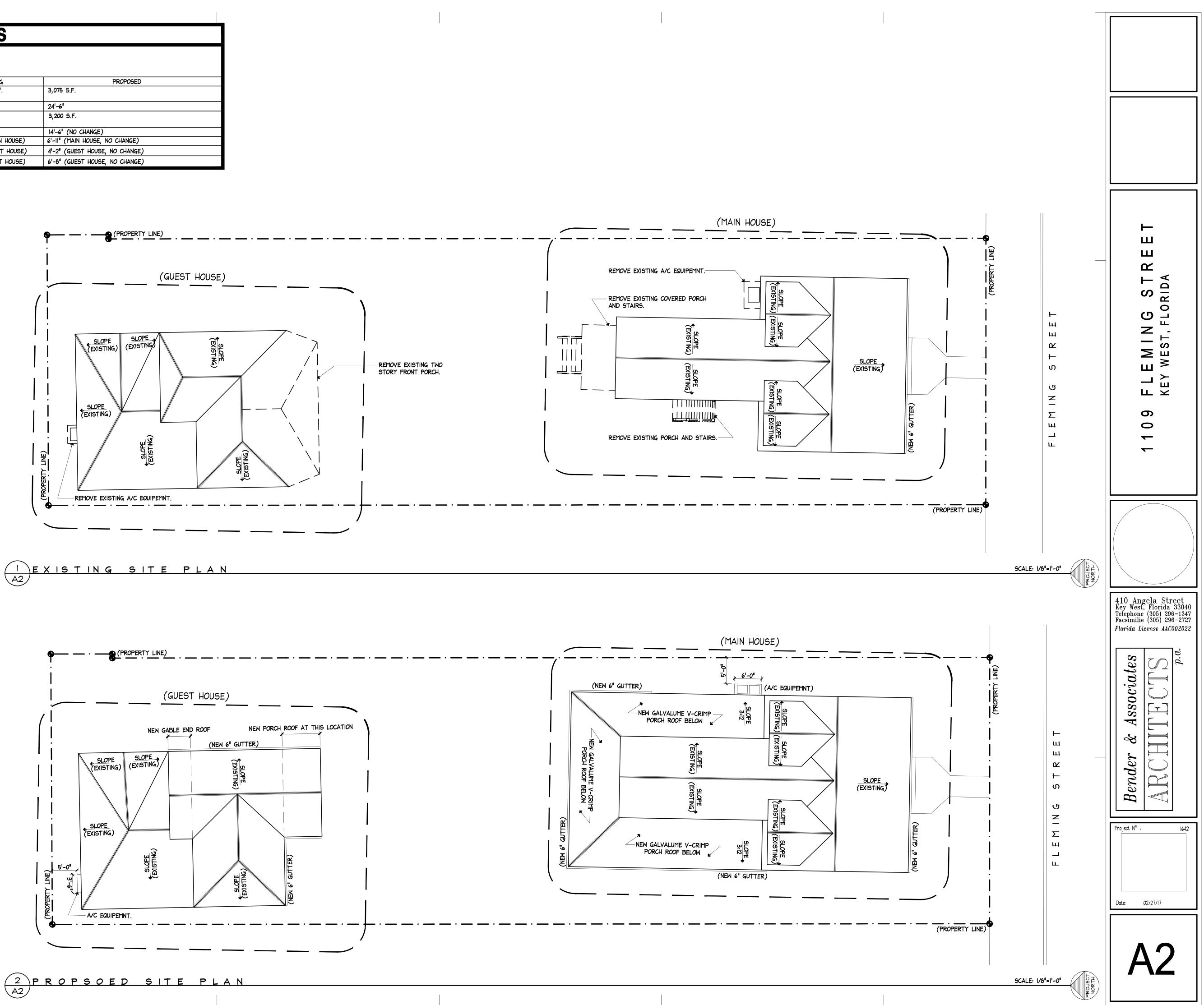


Smith | Oropeza | Hawks, P.L.; Federal Title Insurance Agency;

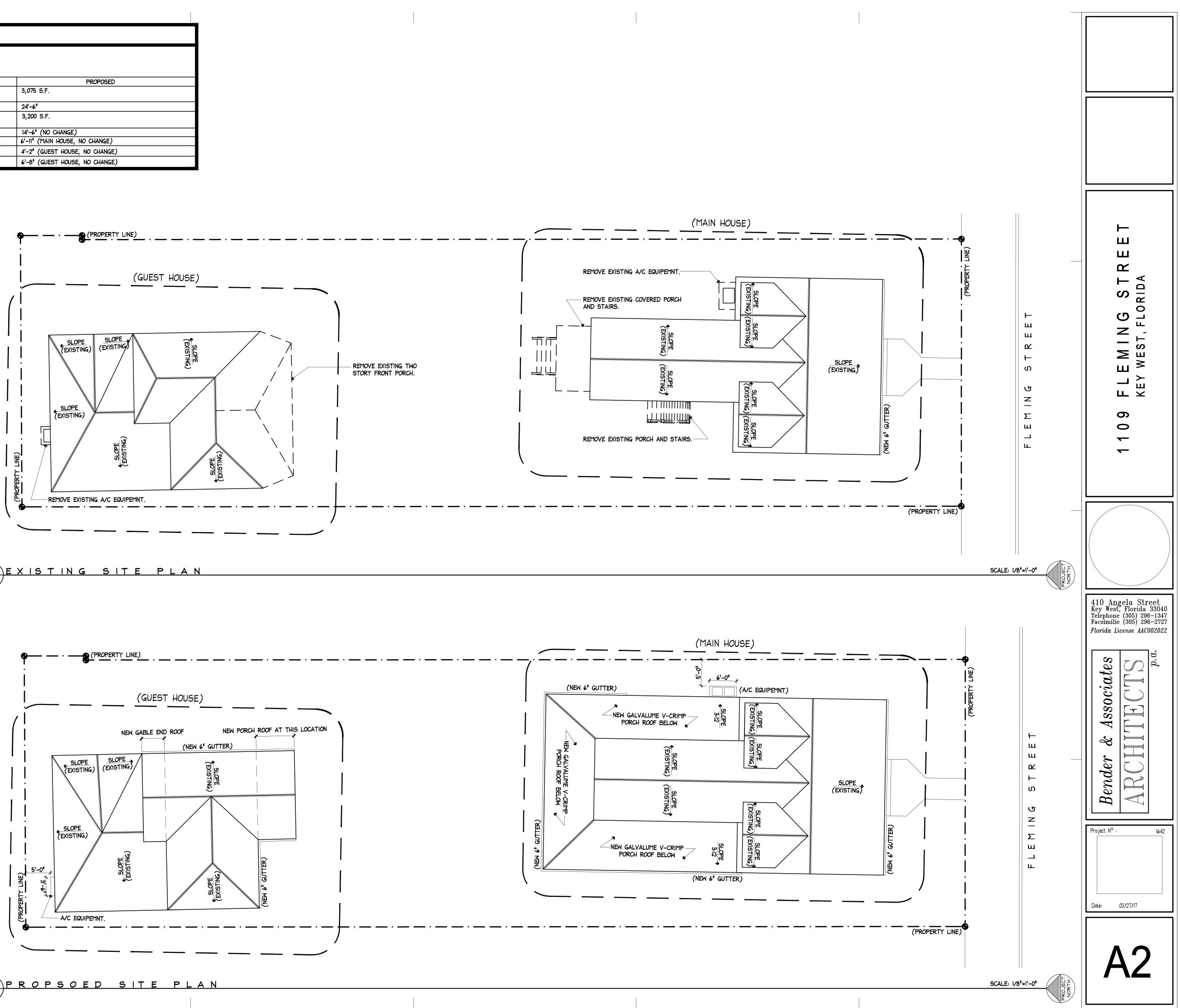




PROJEC	T STATI	STICS	
FEMA FLOOD ZONE	ZONE 'AE6 & AE7'		
ZONING DESIGNATION	HMDR		
LOT SIZE	8,850 S.F.		
OCCUPANCY	SINGLE FAMILY		
	REQUIRED	EXISTING	PROPOSED
BUILDING COVERAGE 8,850 S.F. X 40%	3,540 S.F. MAX.	2,316 S.F.	3,075 S.F.
BUILDING HEIGHT	30'-0" MAX.	24'-6"	24'-6"
IMPERVIOUS SURFACE 8,850 S.F. X 60%	5,310 S.F. MAX.	2,712 S.F.	3,200 S.F.
FRONT SETBACK (STREET)	10'-0" MIN.	14'-6"	14'-6" (NO CHANGE)
SIDE SETBACK (EAST)	5'-0" MIN.	6'-11" (MAIN HOUSE)	6'-11" (MAIN HOUSE, NO CHANGE)
SIDE SETBACK (WEST)	5'-0" MIN.	4'-2" (GUEST HOUSE)	4'-2" (GUEST HOUSE, NO CHANGE)
REAR SETBACK	15'-0" MIN.	6'-8" (GUEST HOUSE)	6'-8" (GUEST HOUSE, NO CHANGE)

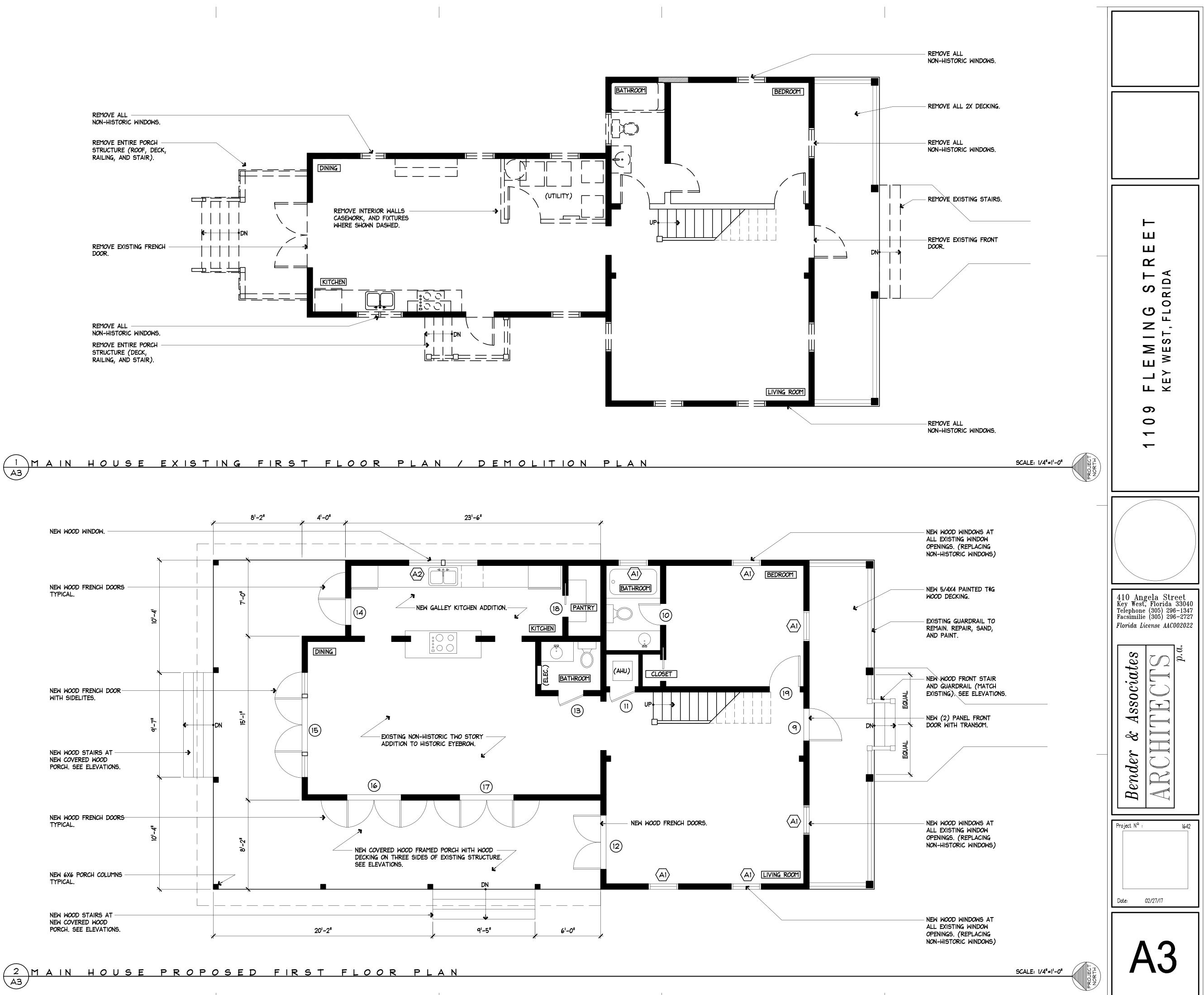












NEW WOOD FRENCH DOORS	
TYPICAL.	10'-4'
NEW WOOD FRENCH DOOR	d₁-J <sub>II</sub>
NEW WOOD STAIRS AT NEW COVERED WOOD PORCH. SEE ELEVATIONS.	
NEW WOOD FRENCH DOORS TYPICAL.	10 <sup>-</sup> -4
NEW 6X6 PORCH COLUMNS —— TYPICAL.	
NEW WOOD STAIRS AT NEW COVERED WOOD PORCH. SEE ELEVATIONS.	

\_\_\_\_\_

REMOVE ENTIRE PORCH STRUCTURE (ROOF, DECK, RAILING, AND STAIR).

REMOVE ALL -NON-HISTORIC WINDOWS.

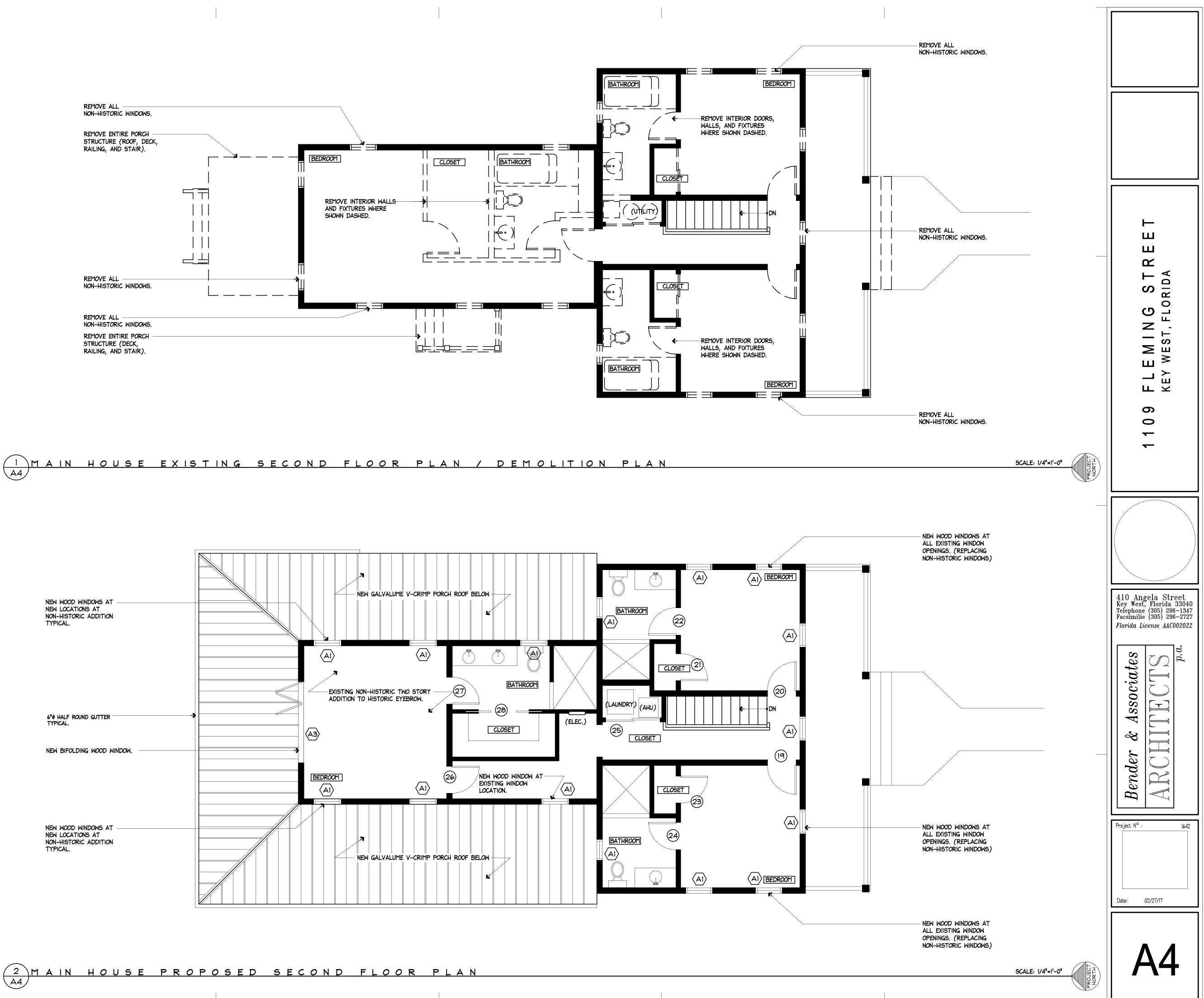
REMOVE ALL NON-HISTORIC WINDOWS. REMOVE ENTIRE PORCH STRUCTURE (DECK, RAILING, AND STAIR).

NEW WOOD WINDOWS AT NEW LOCATIONS AT NON-HISTORIC ADDITION TYPICAL.

6"¢ HALF ROUND GUTTER <sup>-</sup> TYPICAL.

NEW BIFOLDING WOOD WINDOW.

NEW WOOD WINDOWS AT NEW LOCATIONS AT NON-HISTORIC ADDITION TYPICAL.

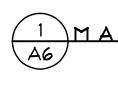




REMOVE ALL NON-HISTORIC WINDOWS.

REMOVE ALL NON-HISTORIC WINDOWS.

REMOVE FRENCH DOORS. -



GENERAL ELEVATION NOTES 1. REPLACE V-CRIMP ROOFING AT HISTORIC EYEBROW WITH METAL SHINGLES AS SHOWN ON ELEVATIONS.

2. EXISTING SIDING IS TO BE SANDED AND PREPARED FOR NEW PAINT (WHITE). FILL ALL HOLES AND CRACKS. REPAIR / REPLACE SIDING WHERE REQUIRED WITH NEW SIDING TO MATCH EXISTING.

3. ALL FASCIA, CORNER TRIM, AND BASE TRIM IS TO BE PAINTED WHITE.

4. ALL SHUTTERS ARE TO BE PAINTED DARK GREEN.

5. ALL SIDING IS TO BE PAINTED WHITE.

6. ALL EXISTING WINDOWS ARE NON-HISTORIC AND NON-IMPACT RATED. ALL WINDOWS ARE TO BE REPLACED WITH IMPACT RATED WOOD WINDOWS.

7. ALL NEW WINDOWS AND DOORS ARE TO BE PAINTED WHITE.

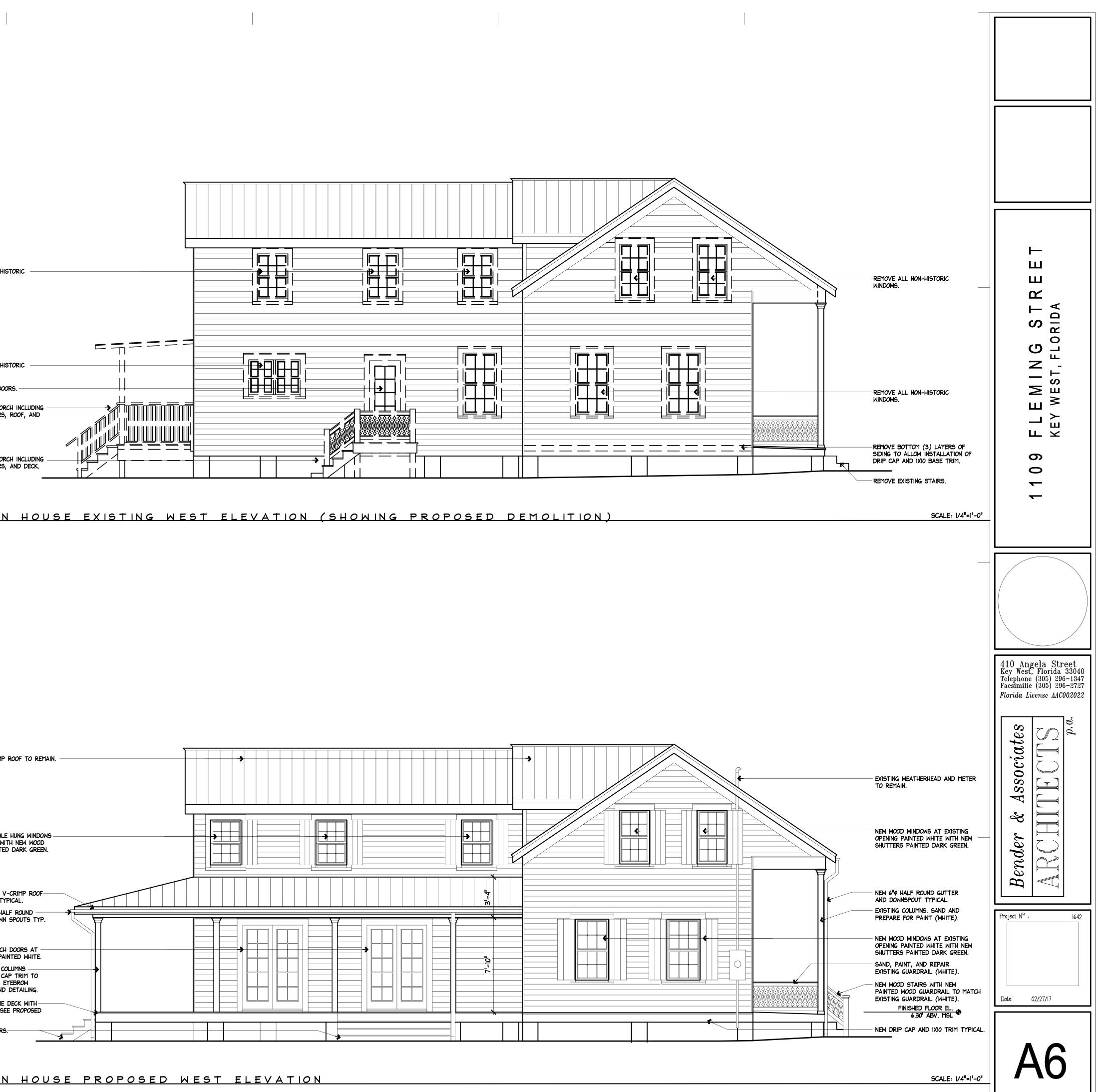
8. ALL WINDOWS ARE TO BE 6 OVER 6 AND ALL GLAZED DOORS ARE TO BE 10 LITE.

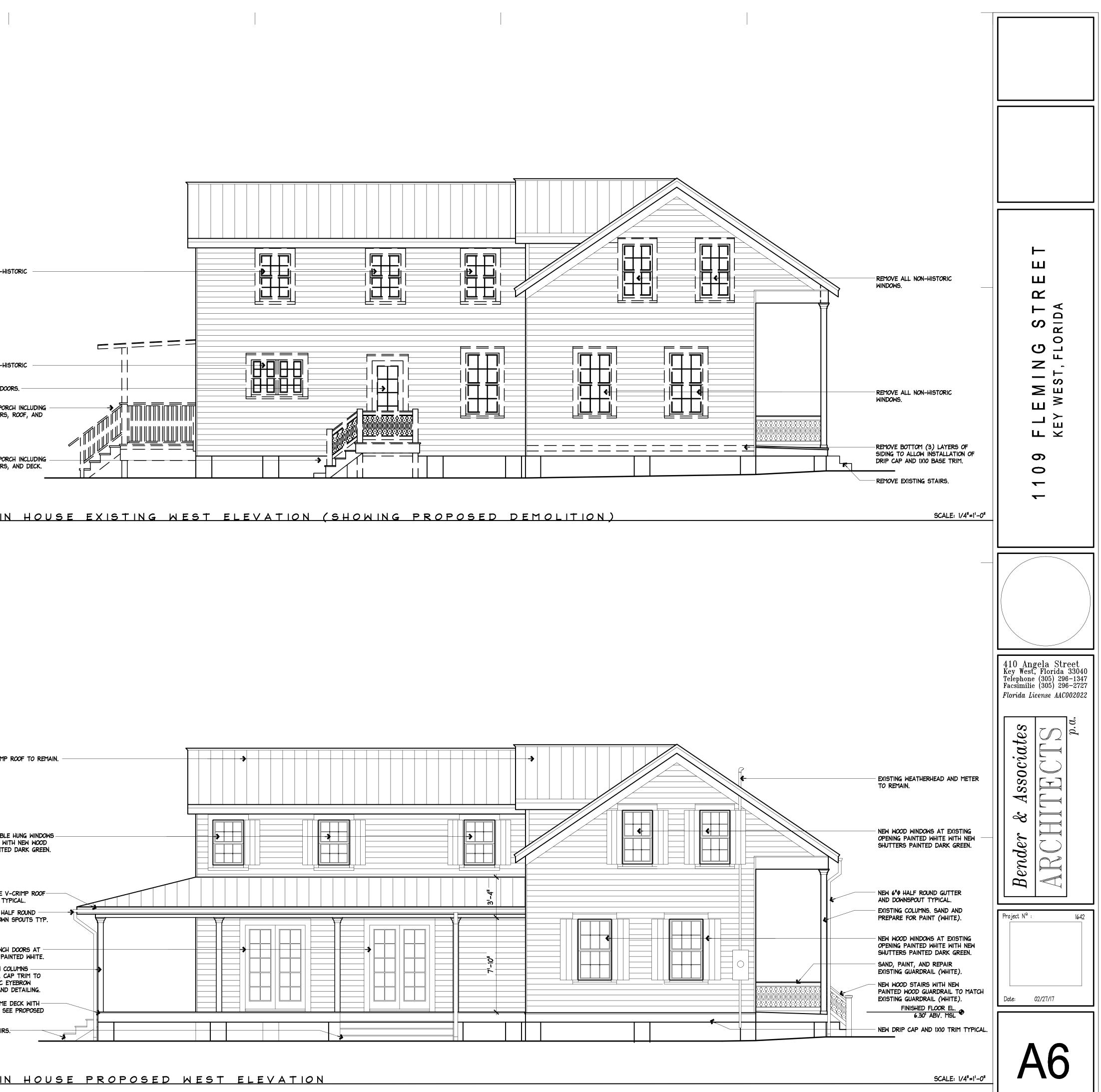
6"¢ GALVALUME HALF ROUND -

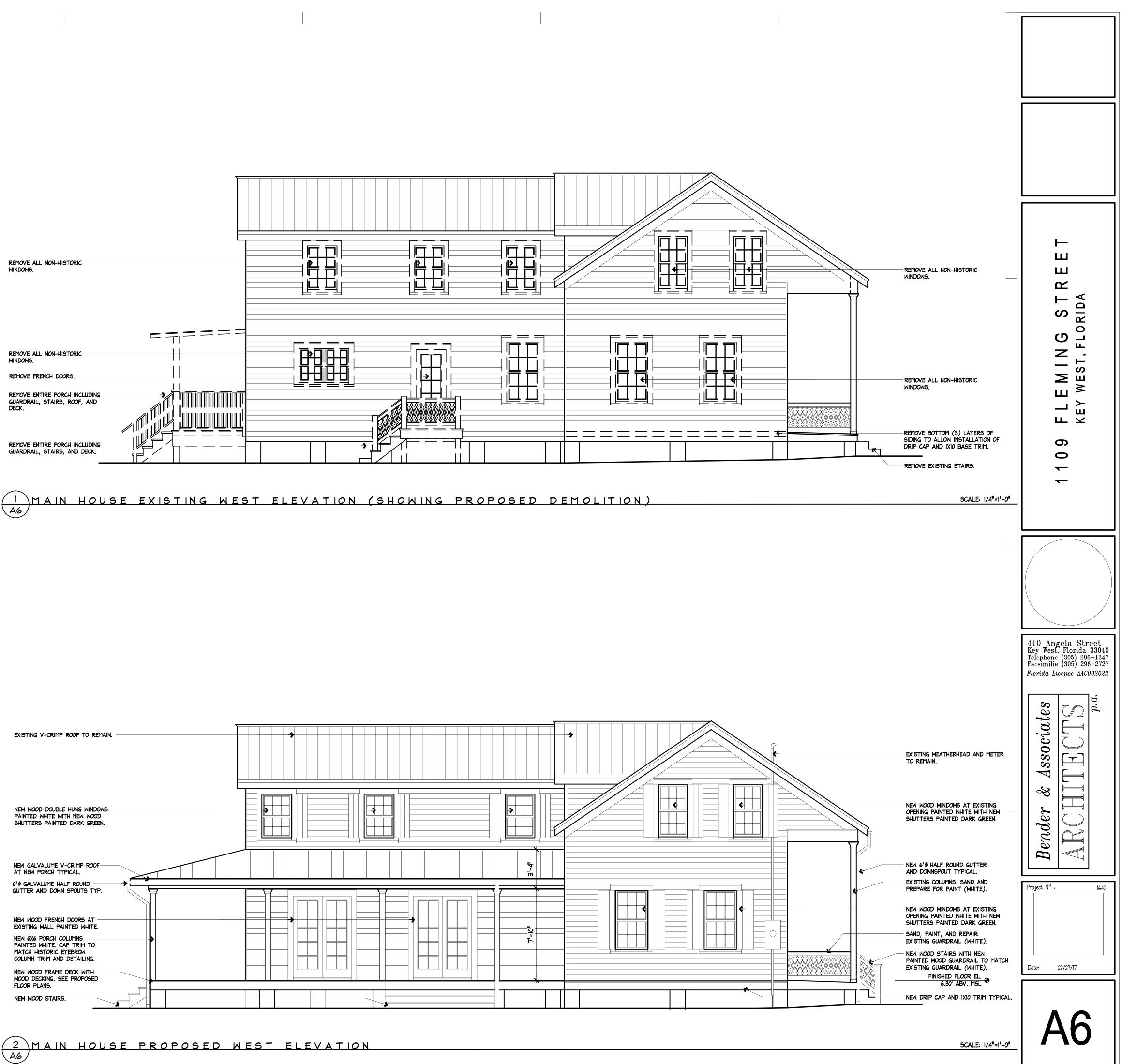
NEW 6X6 PORCH COLUMNS -MATCH HISTORIC EYEBROW COLUMN TRIM AND DETAILING. FLOOR PLANS.

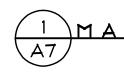
NEW WOOD STAIRS.-

\_\_\_\_\_









GENERAL ELEVATION NOTES 1. REPLACE V-CRIMP ROOFING AT HISTORIC EYEBROW WITH METAL SHINGLES AS SHOWN ON

2. EXISTING SIDING IS TO BE SANDED AND PREPARED FOR NEW PAINT (WHITE). FILL ALL HOLES AND CRACKS. REPAIR / REPLACE SIDING WHERE REQUIRED WITH NEW SIDING TO

ELEVATIONS.

MATCH EXISTING.

3. ALL FASCIA, CORNER TRIM, AND BASE TRIM IS TO BE PAINTED WHITE.

4. ALL SHUTTERS ARE TO BE PAINTED DARK GREEN.

5. ALL SIDING IS TO BE PAINTED WHITE.

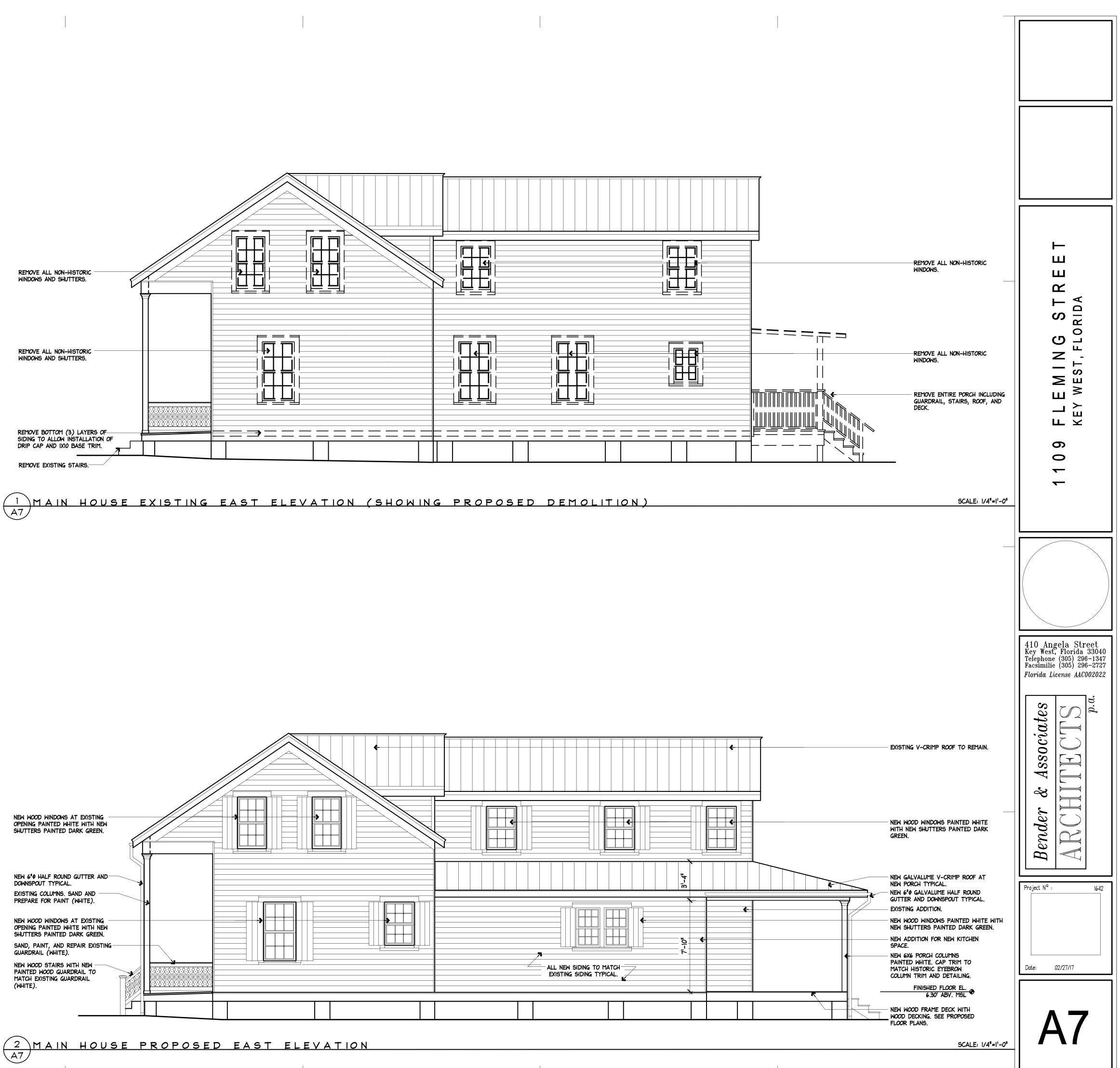
6. ALL EXISTING WINDOWS ARE NON-HISTORIC AND NON-IMPACT RATED. ALL WINDOWS ARE TO BE REPLACED WITH IMPACT RATED WOOD WINDOWS.

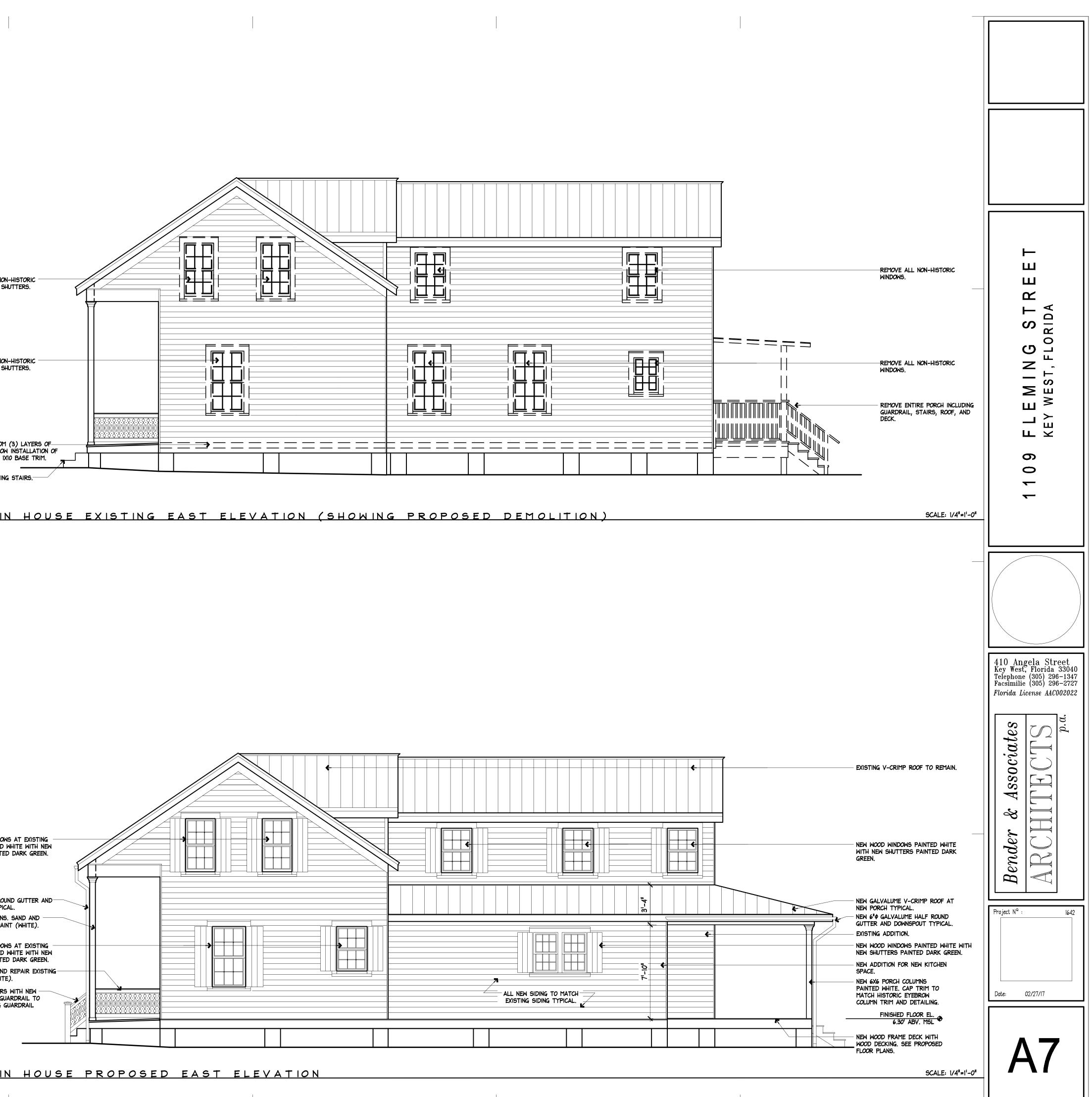
7. ALL NEW WINDOWS AND DOORS ARE TO BE PAINTED WHITE.

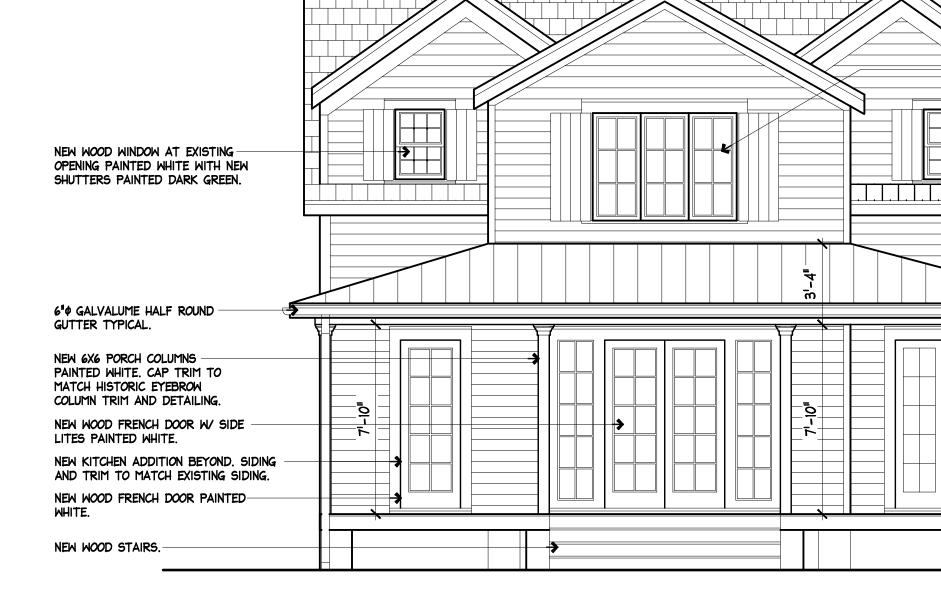
8. ALL WINDOWS ARE TO BE 6 OVER 6 AND ALL GLAZED DOORS ARE TO BE 10 LITE.

DOWNSPOUT TYPICAL.

MATCH EXISTING GUARDRAIL (WHITE).







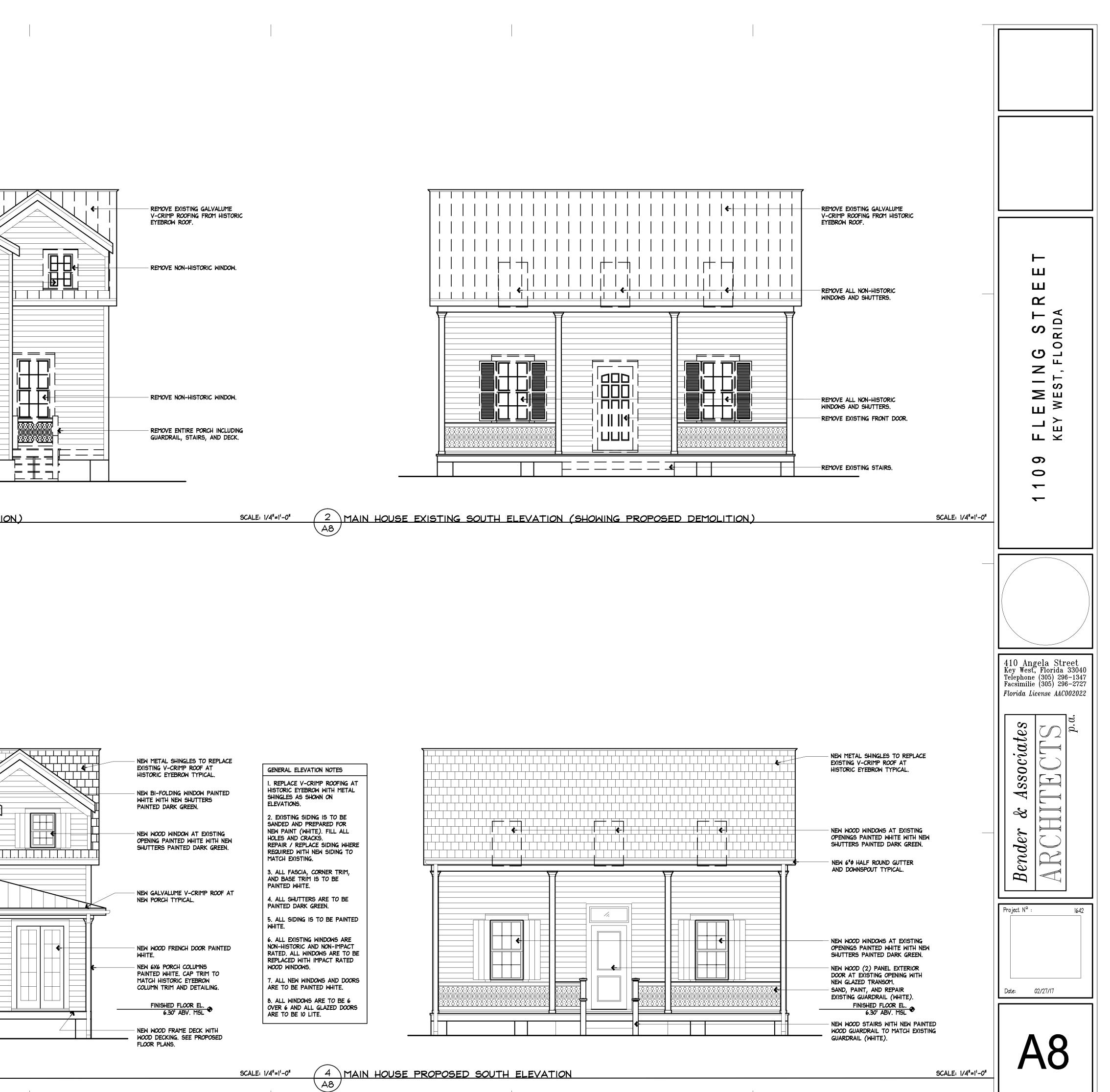


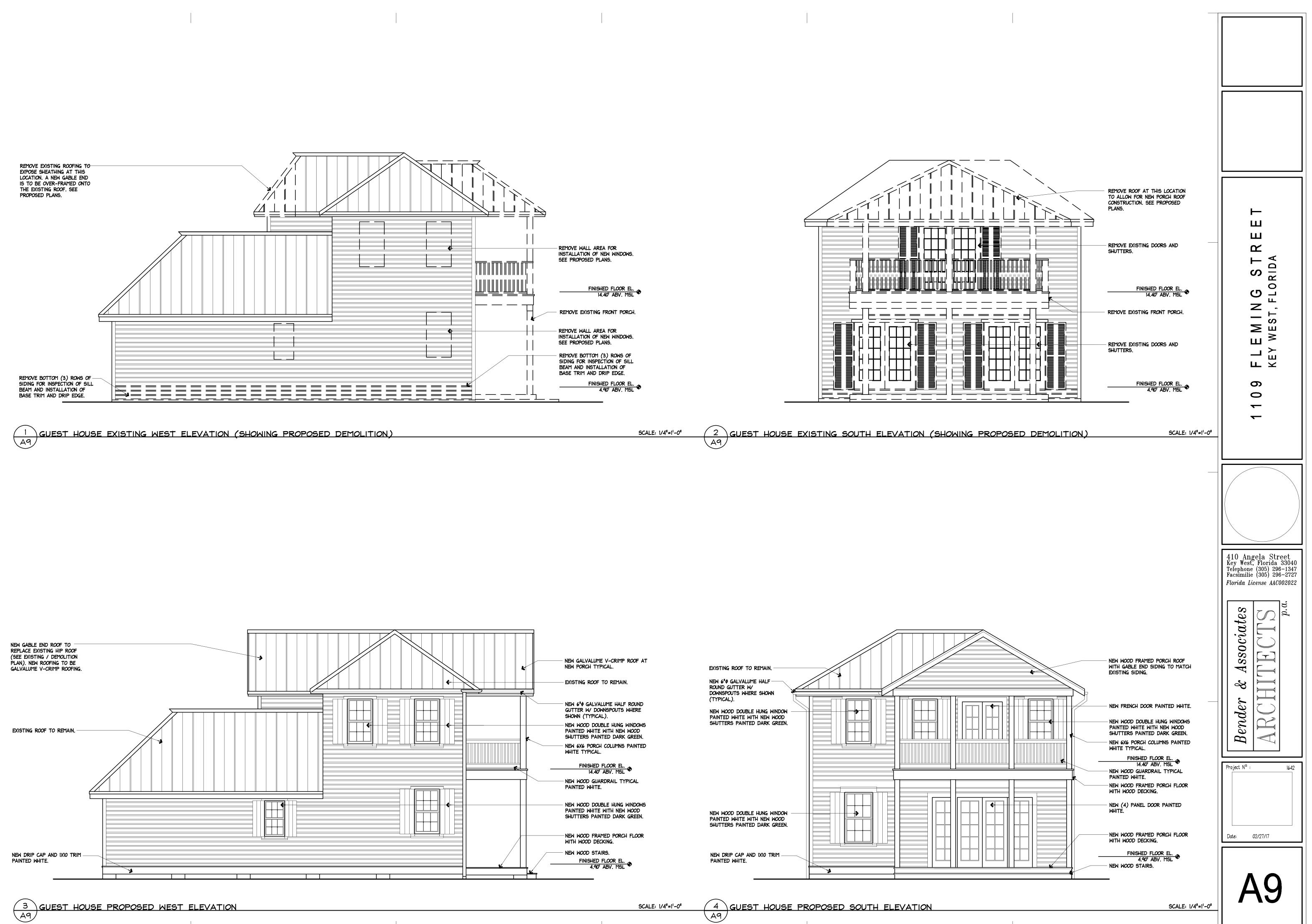


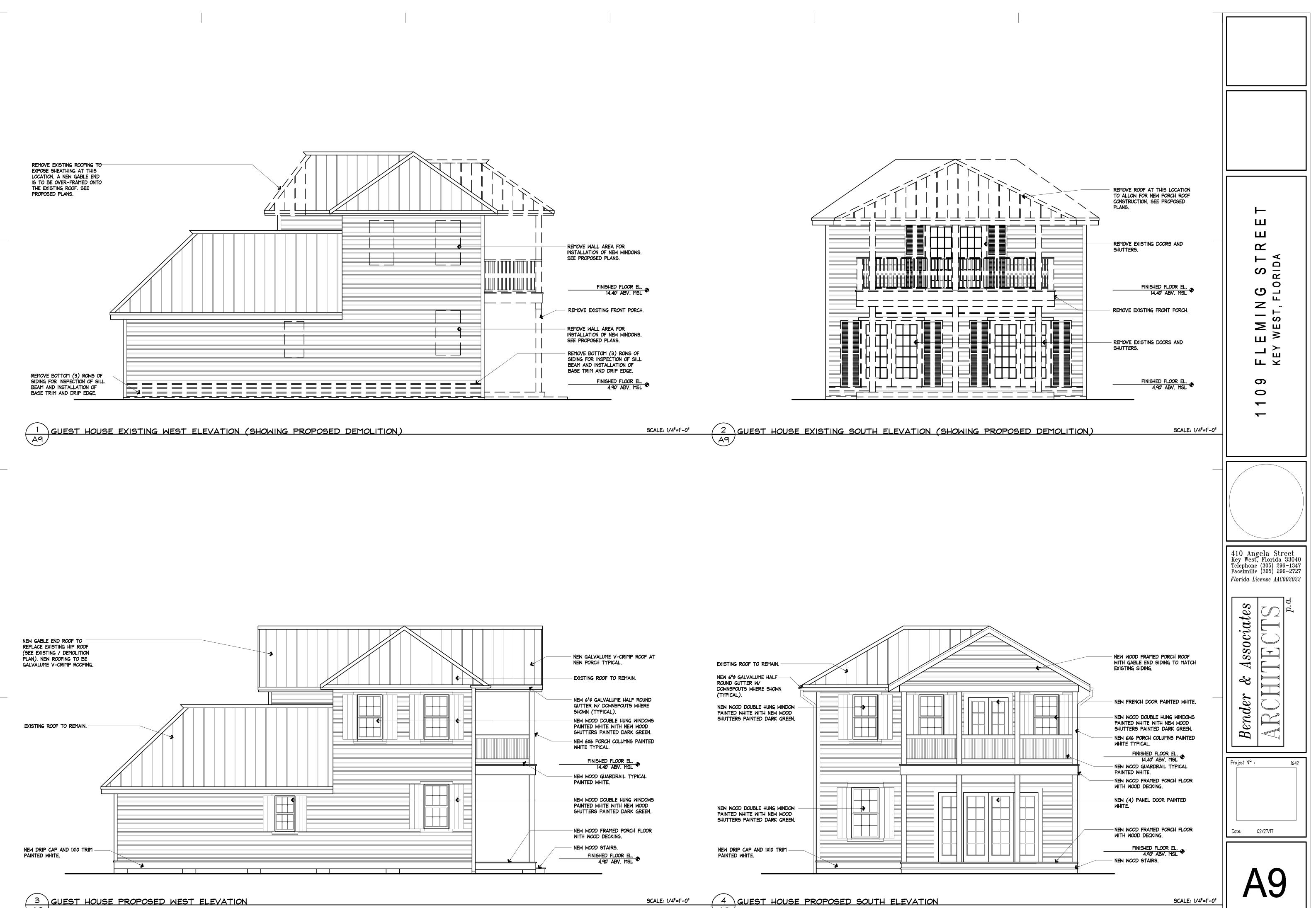
\_\_\_\_\_

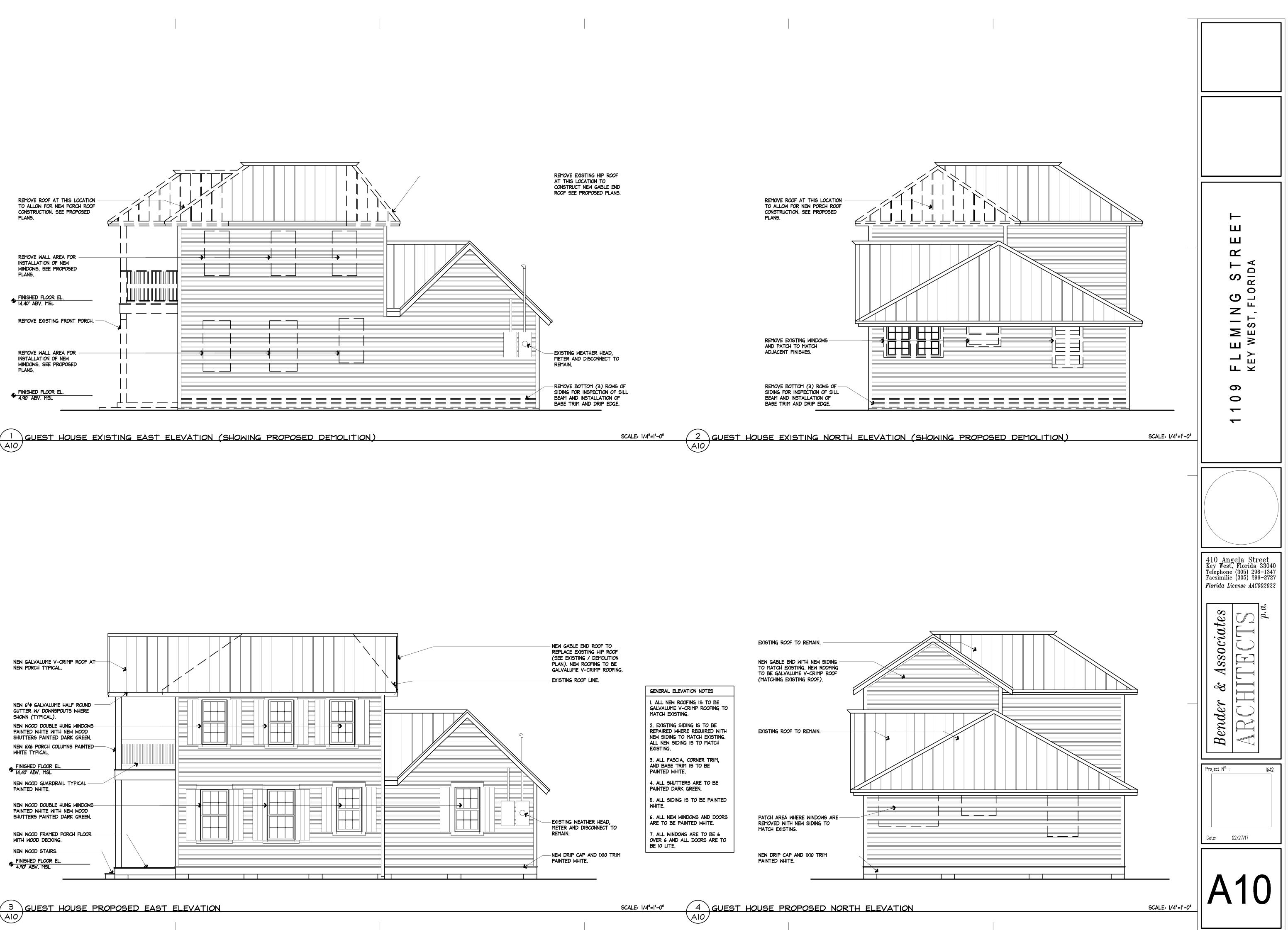


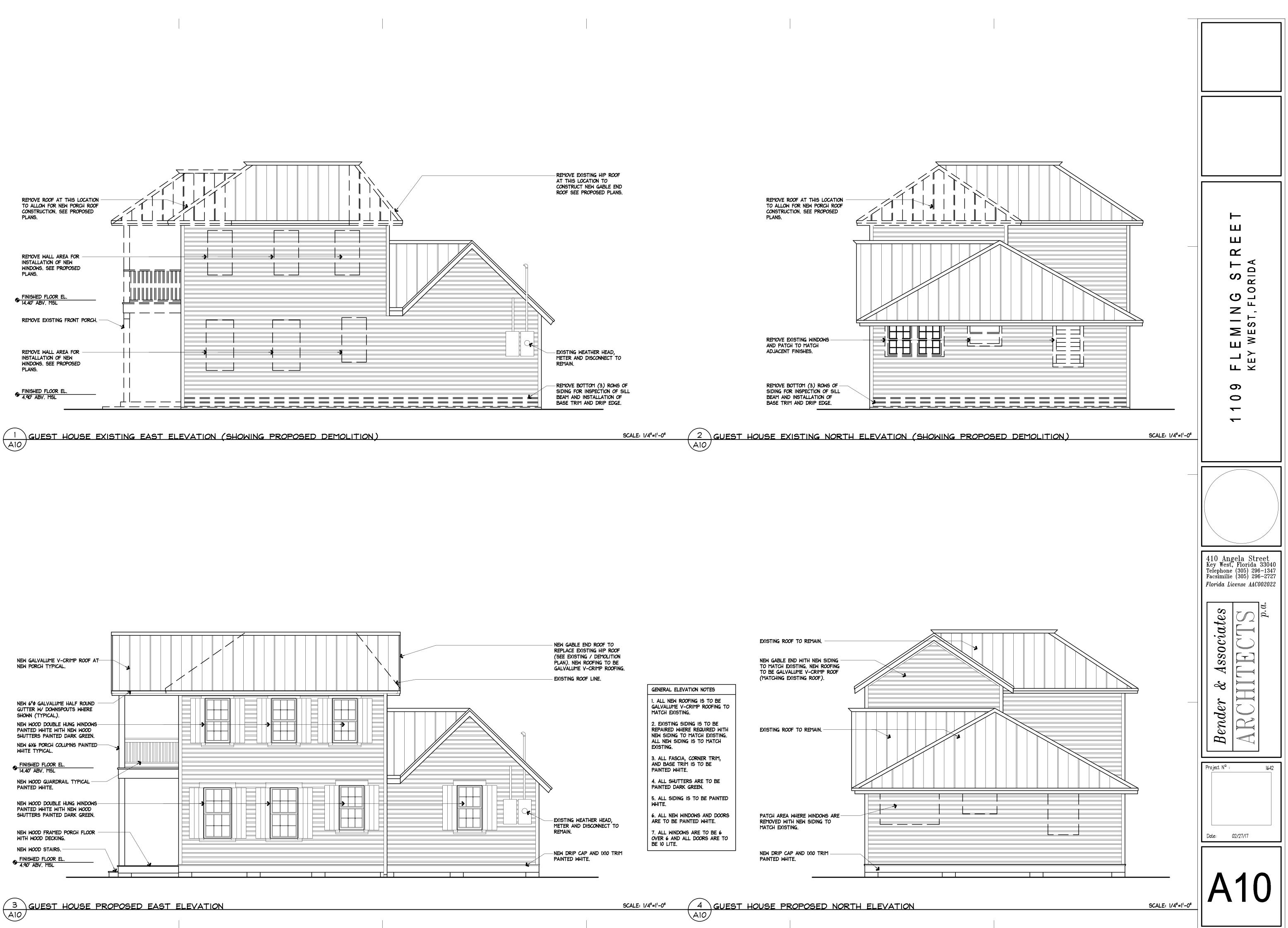


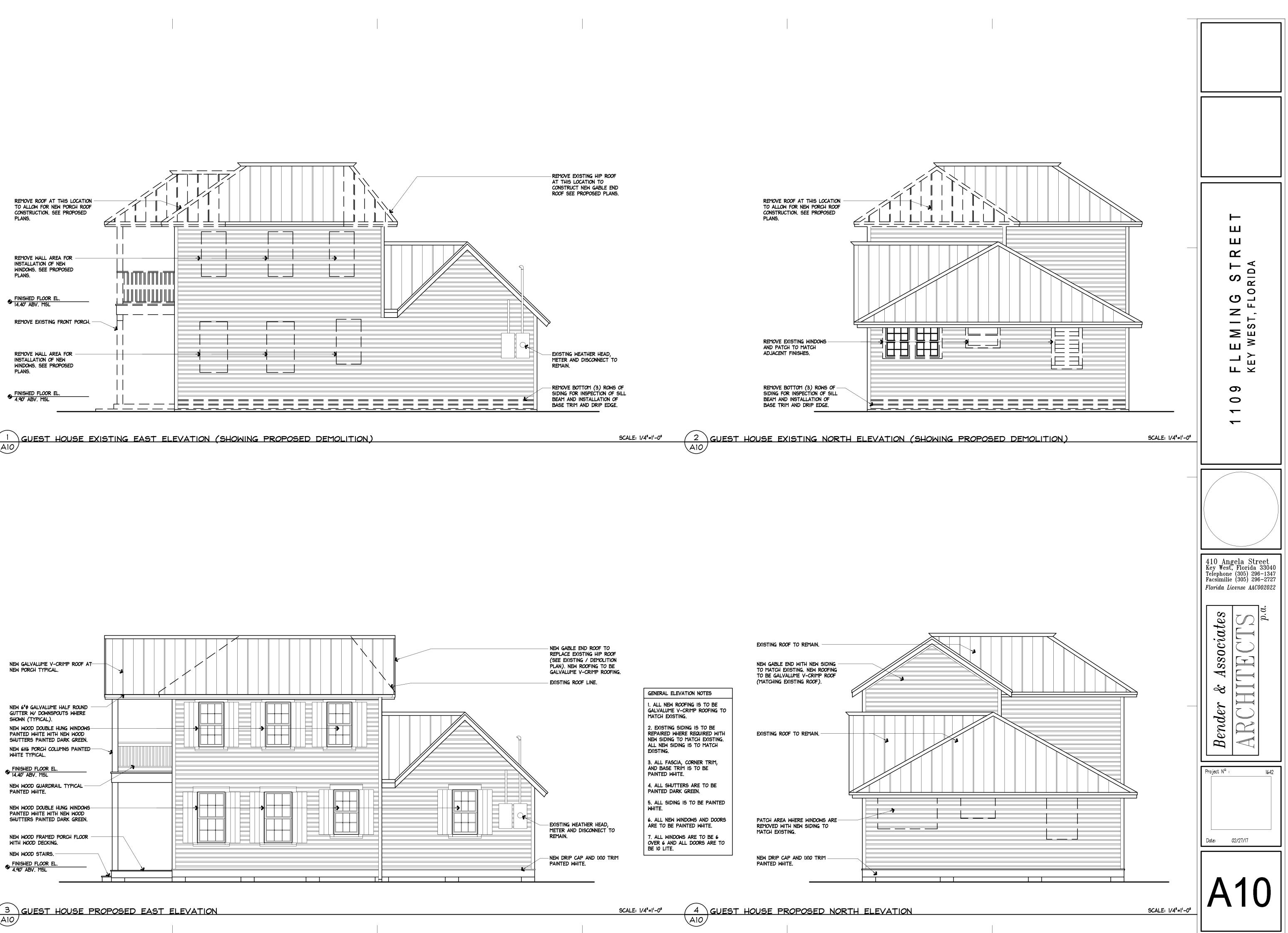


















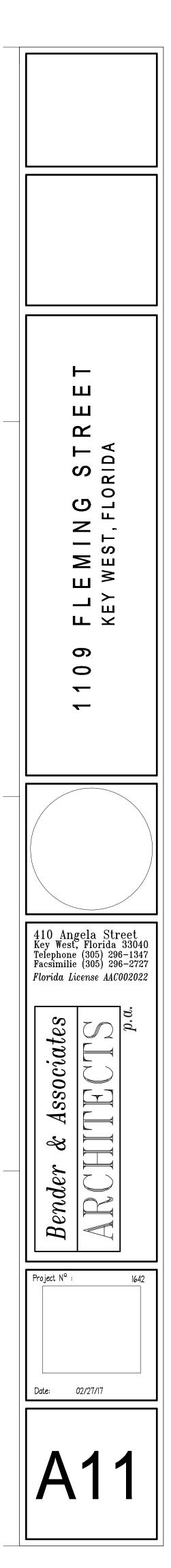
\_\_\_\_\_














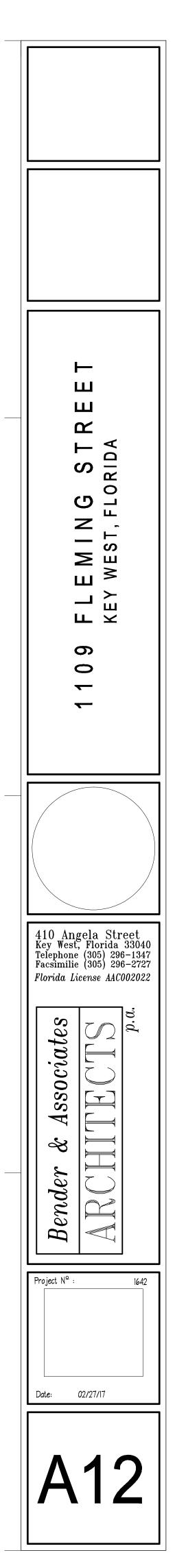



3 GUEST HOUSE EAST ELEVATION A12

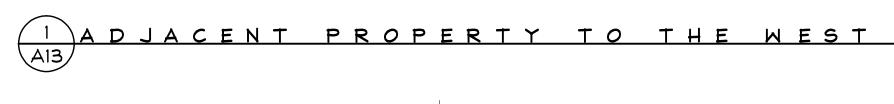





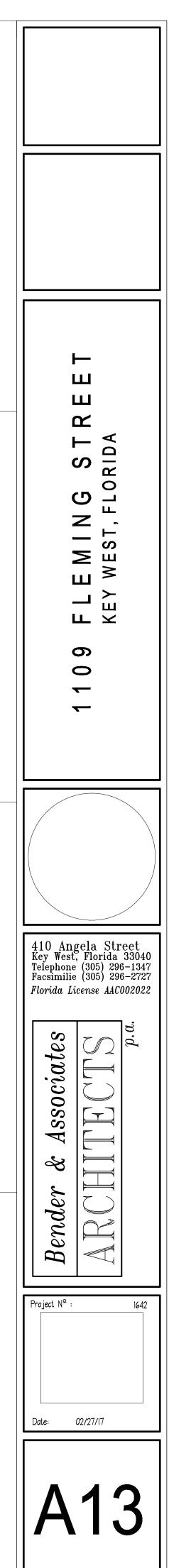




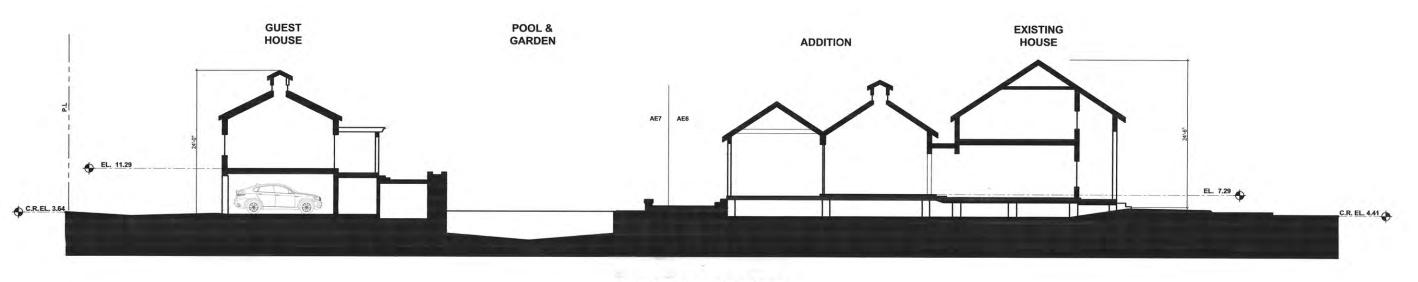




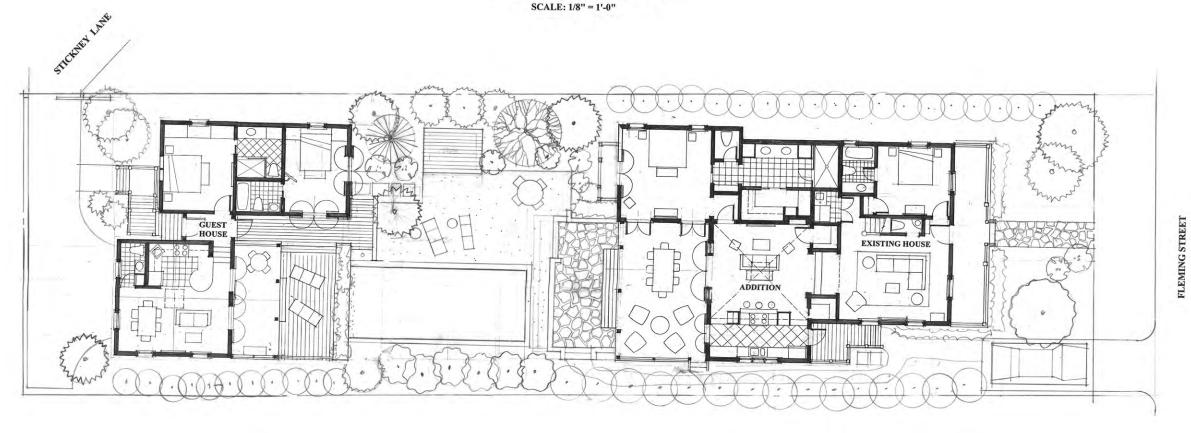




## PREVIOUSLY APPROVED DESIGN BASED ON OLD GUIDELINES FOR NEW CONSTRUCTION



SITE SECTION SCALE: 1/8" = 1'-0"



SCALE: 1/8" = 1'-0"

MICHAEL MILLER . ARCHITECT

517 DUVAL STREET KEY WEST, FLORIDA (305) 294 - 7687 mllrarch@bellsouth.net

### MURZYN RESIDENCE ADDITIONS AND ALTERATIONS

1109 FLEMING STREET KEY WEST, FLORIDA

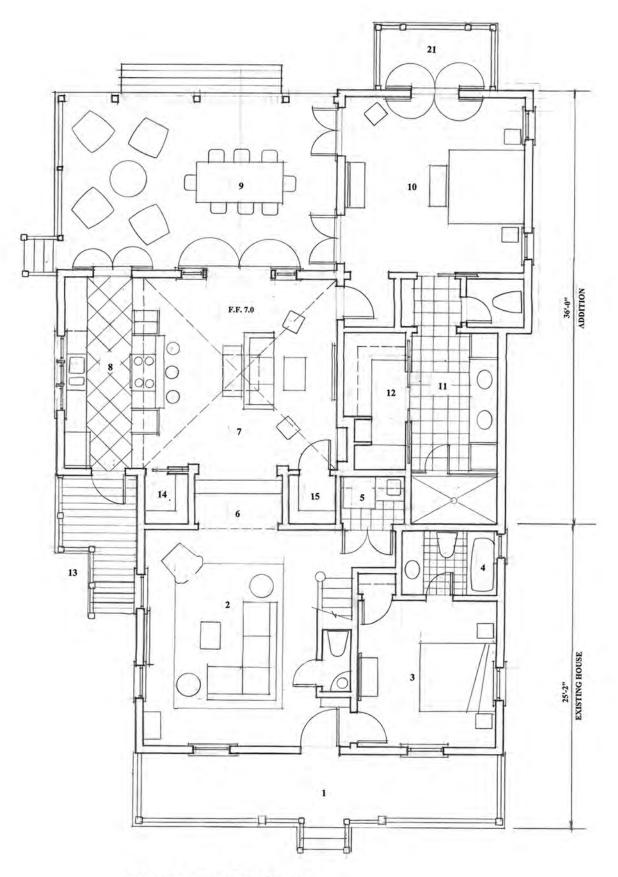
DATE: NOVEMBER 23, 2015 SCALE: AS NOTED DRAWN BY: MM

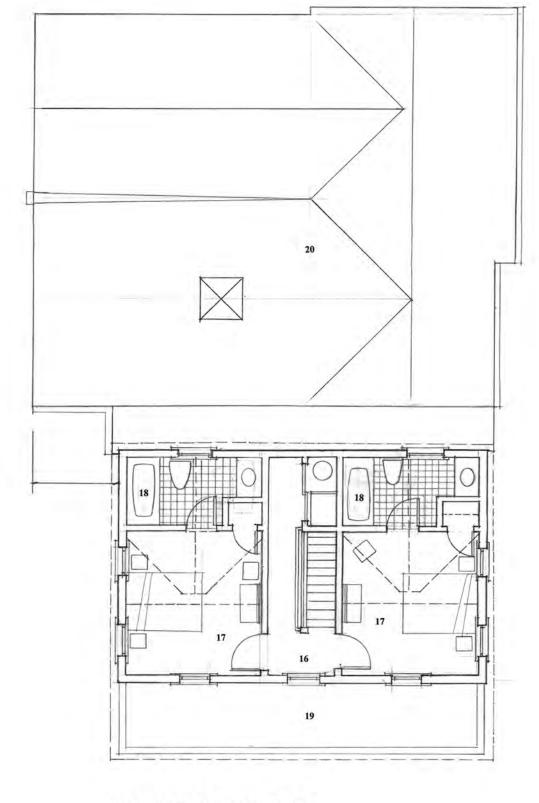
PROJECT NO: 1504

NORTH

SITE PLAN AND SITE SECTION







SECOND FLOOR PLAN SCALE: 1/4" = 1'-0"

FIRST FLOOR PLAN SCALE: 1/4" = 1'-0"

- 1 ENTRANCE PORCH
- 2 LIVING ROOM
- 3 BEDROOM
- 4 BATHROOM
- 5 LAUNDRY
- 6 VESTIBULE TO ADDITION
- 7 FAMILY ROOM
- 8 KITCHEN
- 9 COVERED PORCH
- 10 MASTER BEDROOM
- 11 MASTER BATH
- 12 CLOSET
- 13 SERVICE DECK
- 14 PANTRY
- 15 CLOSET
- 16 STAIR HALL
- 17 BEDROOM
- 18 BATHROOM
- 19 FRONT PORCH BELOW
- 20 ADDITION OVER ROOF
- 21 BALCONY



517 DUVAL STREET KEY WEST, FLORIDA (305) 294 - 7687 mllrarch@bellsouth.net

### MURZYN RESIDENCE ADDITIONS AND ALTERATIONS

1109 FLEMING STREET KEY WEST, FLORIDA

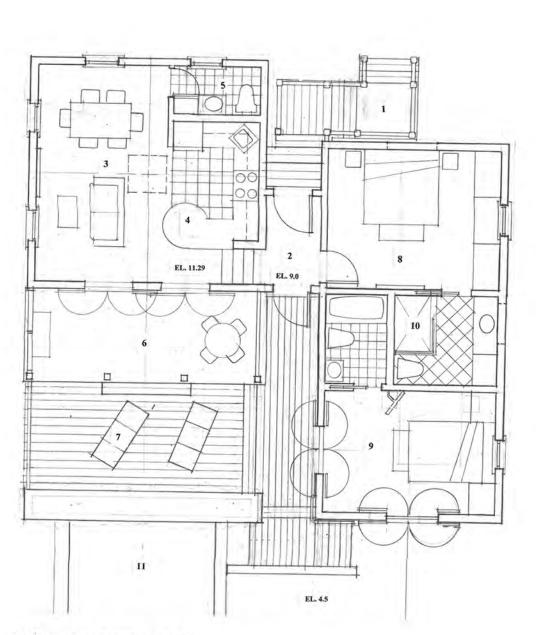
DATE: NOVEMBER 23, 2015

SCALE: AS NOTED

DRAWN BY: MM

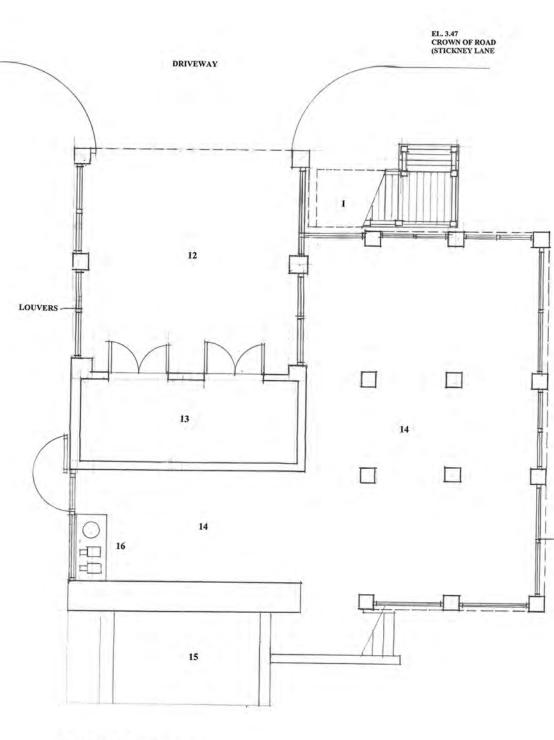
PROJECT NO: 1504

### MAIN HOUSE FLOOR PLANS



FIRST FLOOR PLAN SCALE: 1/4" = 1'-0"

GROUND LEVEL SCALE: 1/4" = 1'-0"



- 1 ENTRANCE STAIR
- 2 FOYER
- 3 LIVING/DINING
- 4 KITCHEN
- 5 HALF-BATH
- 6 PORCH
- 7 SUNNING DECK
- 8 BEDROOM
- 9 LOCK-OUT BEDROOM
- 10 BATHROOM
- 11 POOL BELOW
- 12 CARPORT
- 13 STORAGE
- 14 UNDER HOUSE
- 15 POOL
- 16 POOL EQUIPMENT

### - LATTICE (TYP)

### MICHAEL MILLER . ARCHITECT

517 DUVAL STREET KEY WEST, FLORIDA (305) 294 - 7687 milirarch@bellsouth.net

### MURZYN RESIDENCE ADDITIONS AND ALTERATIONS

1109 FLEMING STREET KEY WEST, FLORIDA



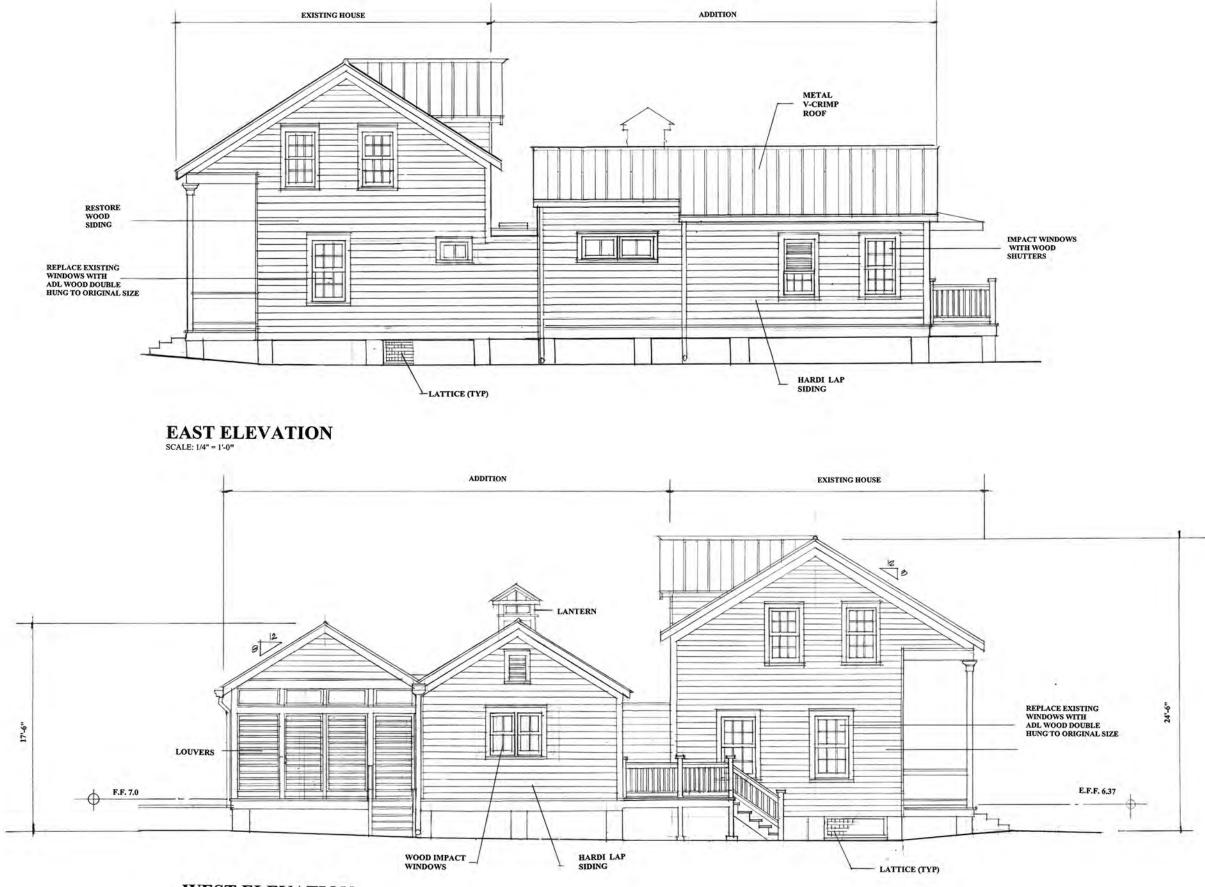
SCALE: AS NOTED

DRAWN BY: MM

PROJECT NO: 1504

### GUEST HOUSE FLOOR PLANS

3



WEST ELEVATION

SCALE: 1/4" = 1'-0"

### MICHAEL MILLER . ARCHITECT

517 DUVAL STREET KEY WEST, FLORIDA (305) 294 - 7687 milrarch@bellsouth.net

### MURZYN RESIDENCE ADDITIONS AND ALTERATIONS

1109 FLEMING STREET KEY WEST, FLORIDA

DATE: NOVEMBER 23, 2015

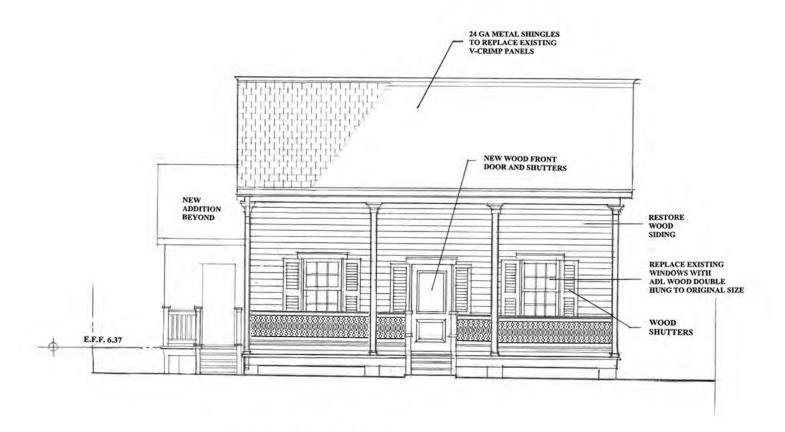
SCALE: AS NOTED

DRAWN BY: MM

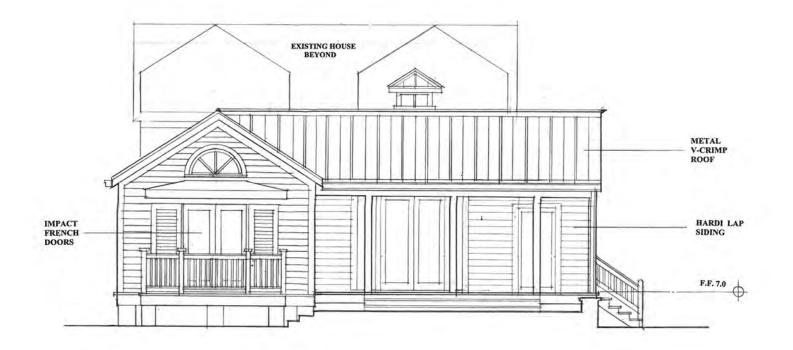
PROJECT NO: 1504

MAIN HOUSE EAST AND WEST **ELEVATIONS** 





SOUTH ELEVATION SCALE: 1/4" = 1'-0"



NORTH ELEVATION SCALE: 1/4" = 1'-0"



### MAIN HOUSE NORTH AND SOUTH ELEVATIONS

MICHAEL MILLER . ARCHITECT

517 DUVAL STREET KEY WEST, FLORIDA (305) 294 - 7687 milirarch@bellsouth.net

MURZYN RESIDENCE

1109 FLEMING STREET KEY WEST, FLORIDA

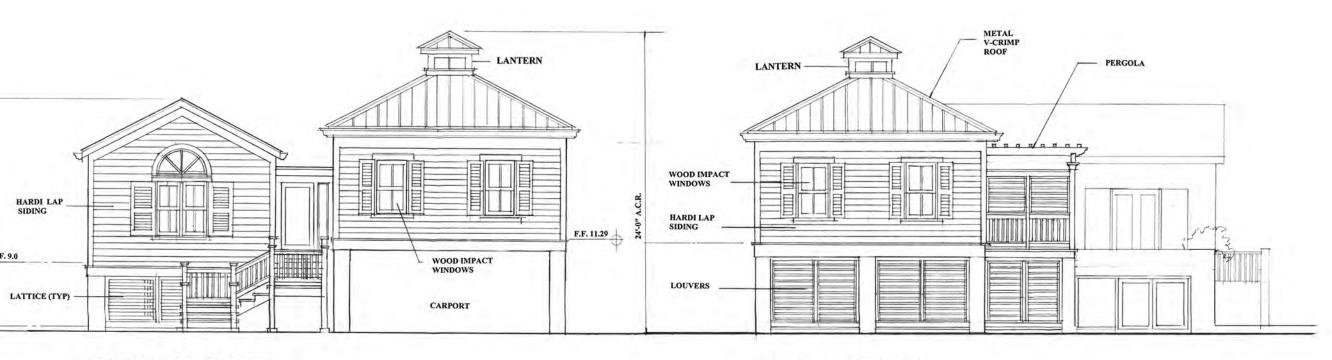
ADDITIONS AND ALTERATIONS

PROJECT NO: 1504

DRAWN BY: MM

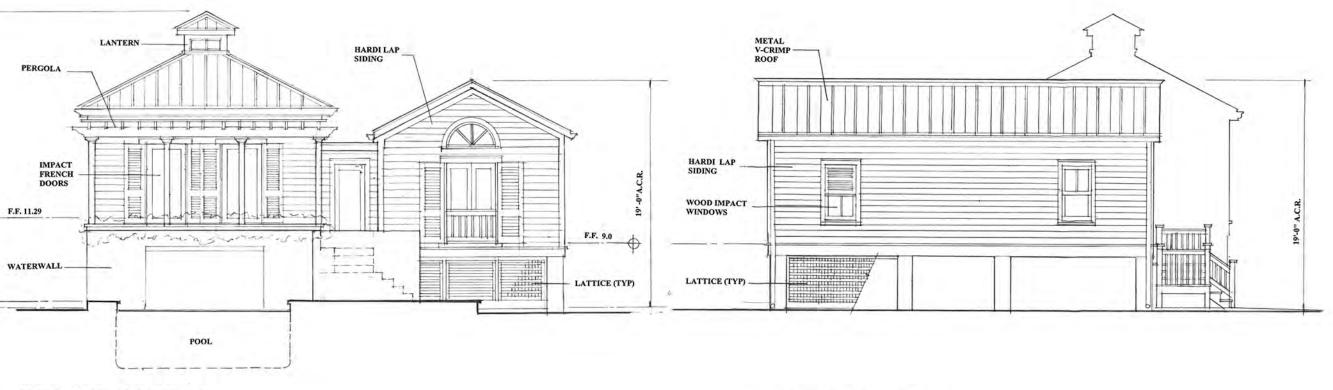
SCALE: AS NOTED

DATE: NOVEMBER 23, 2015



NORTH ELEVATION SCALE: 1/4" = 1'-0"

WEST ELEVATION SCALE: 1/4" = 1'-0"



SOUTH ELEVATION SCALE: 1/4" = 1'-0"

EAST ELEVATION SCALE: 1/4" = 1'-0"



517 DUVAL STREET KEY WEST, FLORIDA (305) 294 - 7687 milrarch@beilsouth.net

### MURZYN RESIDENCE ADDITIONS AND ALTERATIONS

1109 FLEMING STREET KEY WEST, FLORIDA

DATE: NOVEMBER 23, 2015

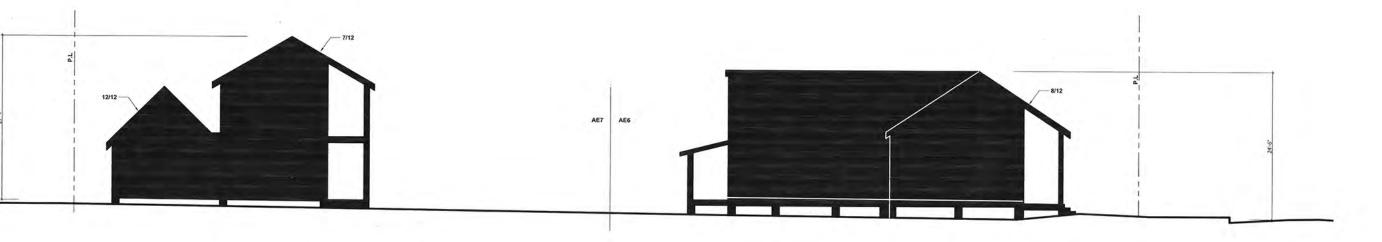
SCALE: AS NOTED

DRAWN BY: MM

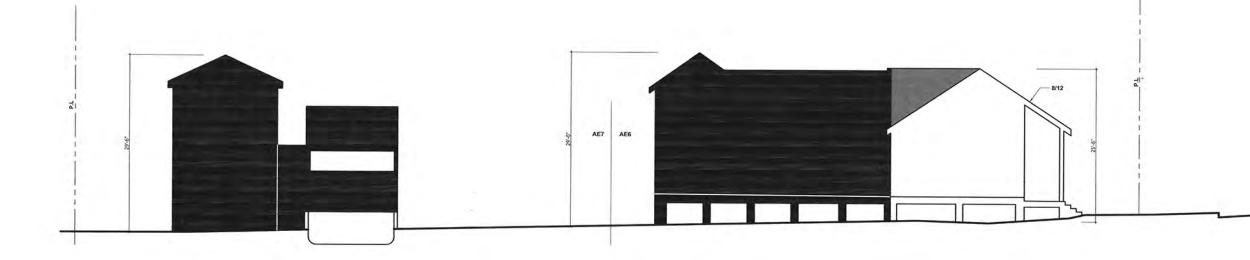
PROJECT NO: 1504

GUEST HOUSE ELEVATIONS

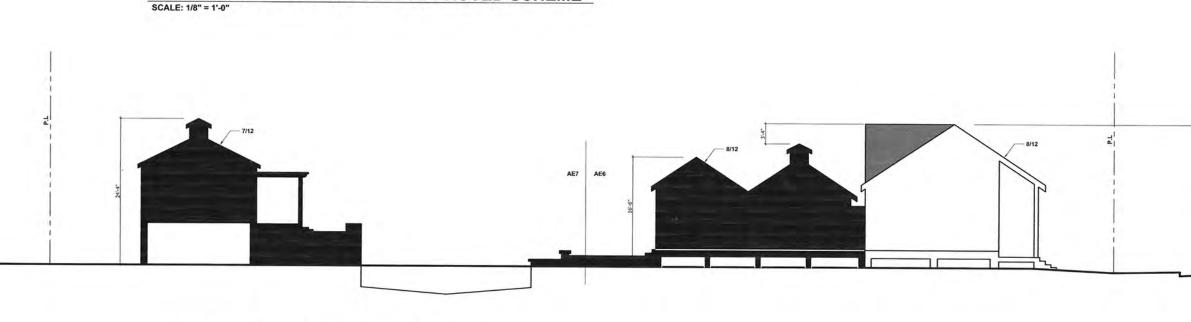




SCALE & MASS - EXISTING STRUCTURES SCALE: 1/8" = 1'-0"



SCALE & MASS - PREVIOUSLY APPROVED SCHEME





### MICHAEL MILLER ARCHITECTS

517 DUVAL STREET KEY WEST, FLORIDA (305) 294-7687

### MURZYN RESIDENCE

1109 FLEMING STREET, KEY WEST, FLORIDA

DATE:

SCALE: AS NOTED

DRAWN BY: SE

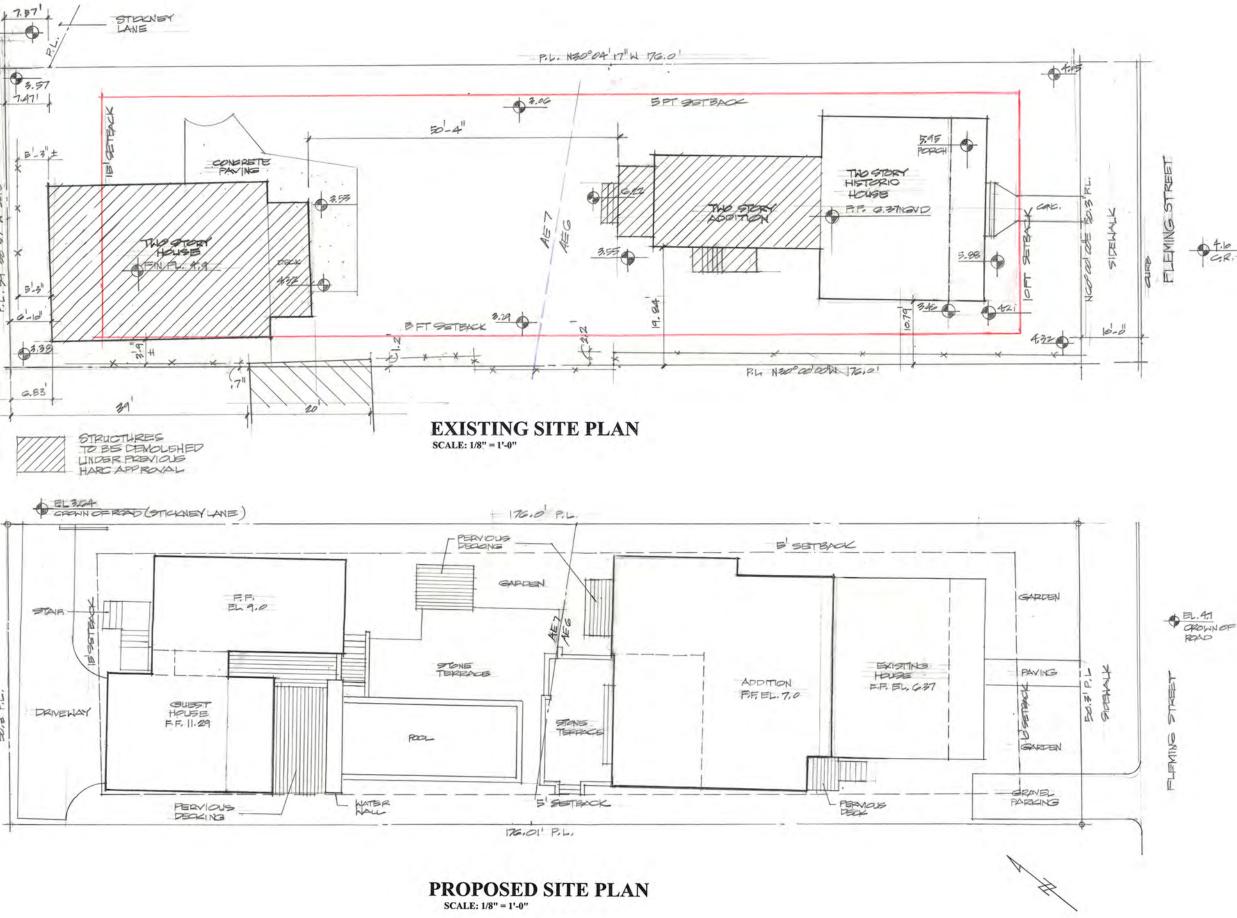
CHECKED BY: MM

PROJECT NO: XXXXX

### SCHEME & MASS STUDY



Copyright © 2015 Michael Miller Architecture Inc. The design or any part of it and/ or the drawings on this sheet may not be used without written permission of Michael Miller, Architect.



### PLANNING DATA

PLANNING ZONE	HMDR
FEMA ZONE	AEGAND AE7
HEIGHT	
ALLOWED:	30 FT
EXISTING:	24.5 FT
PROPOSED:	24.5 FT
LOT SIZE	8,852.8
LOT COVERAGE	
ALLOWED:	40%/3,540.8 SF
EXISTING :	2,316 SF
PROPOSED:	3,325.7 SF
IMPERVIOUS COVER	RAGE
ALLOWED:	60%/5,311.7 SF
EXISTING:	2,712 SF
PROPOSED:	5,272 SF
SETBACKS	
ALLOWED	
FRONT:	10 FT
SIDE:	5 FT
REAR:	15 FT
PROPOSED	
FRONT:	10 FT
SIDE:	5 FT
REAR:	15 FT

10	_
:R	10
	K



517 DUVAL STREET KEY WEST, FLORIDA (305) 294 - 7687

### MURZYN RESIDENCE ADDITIONS AND ALTERATIONS

1109 FLEMING STREET KEY WEST, FLORIDA

DATE: NOVEMBER 23, 2015		
SCALE: AS NOTED	•	
DRAWN BY: MM		
PROJECT NO: 1504		



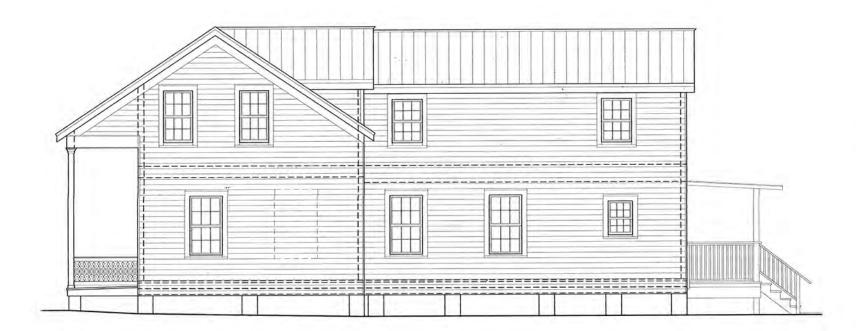


Copyright © 2015 Michael Miller Arch



SOUTH ELEVATION SCALE: 1/4" = 1'-0" WEST ELEVATION SCALE: 1/4" = 1'-0"





EAST ELEVATION SCALE: 1/4" = 1'-0"

NORTH ELEVATION SCALE: 1/4" = 1'-0"

### MICHAEL MILLER . ARCHITECT

517 DUVAL STREET KEY WEST, FLORIDA (305) 294 - 7687 milirarch@bellsouth.net

### MURZYN RESIDENCE ADDITIONS AND ALTERATIONS

1109 FLEMING STREET KEY WEST, FLORIDA

DATE: NOVEMBER 23, 2015

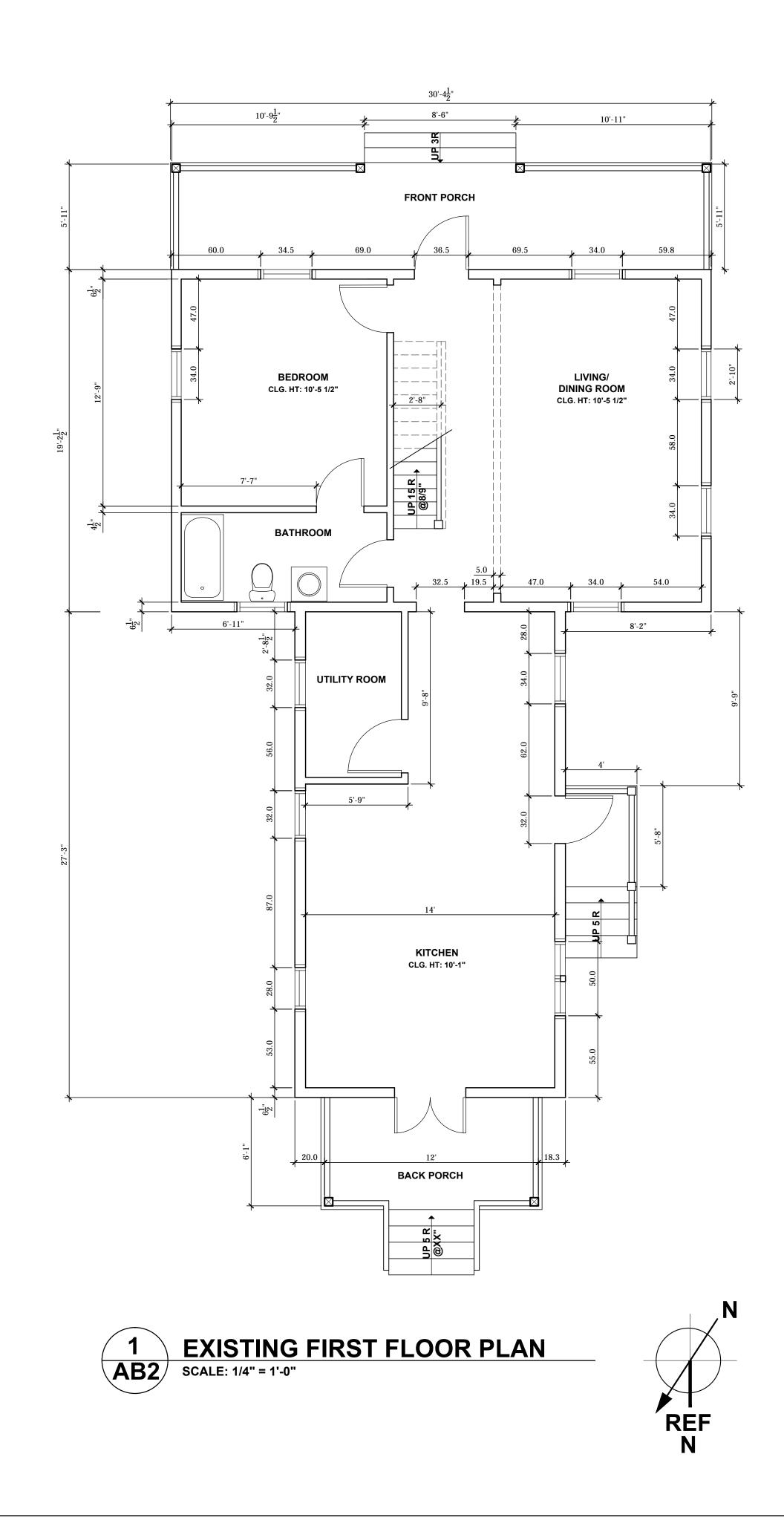
SCALE: AS NOTED

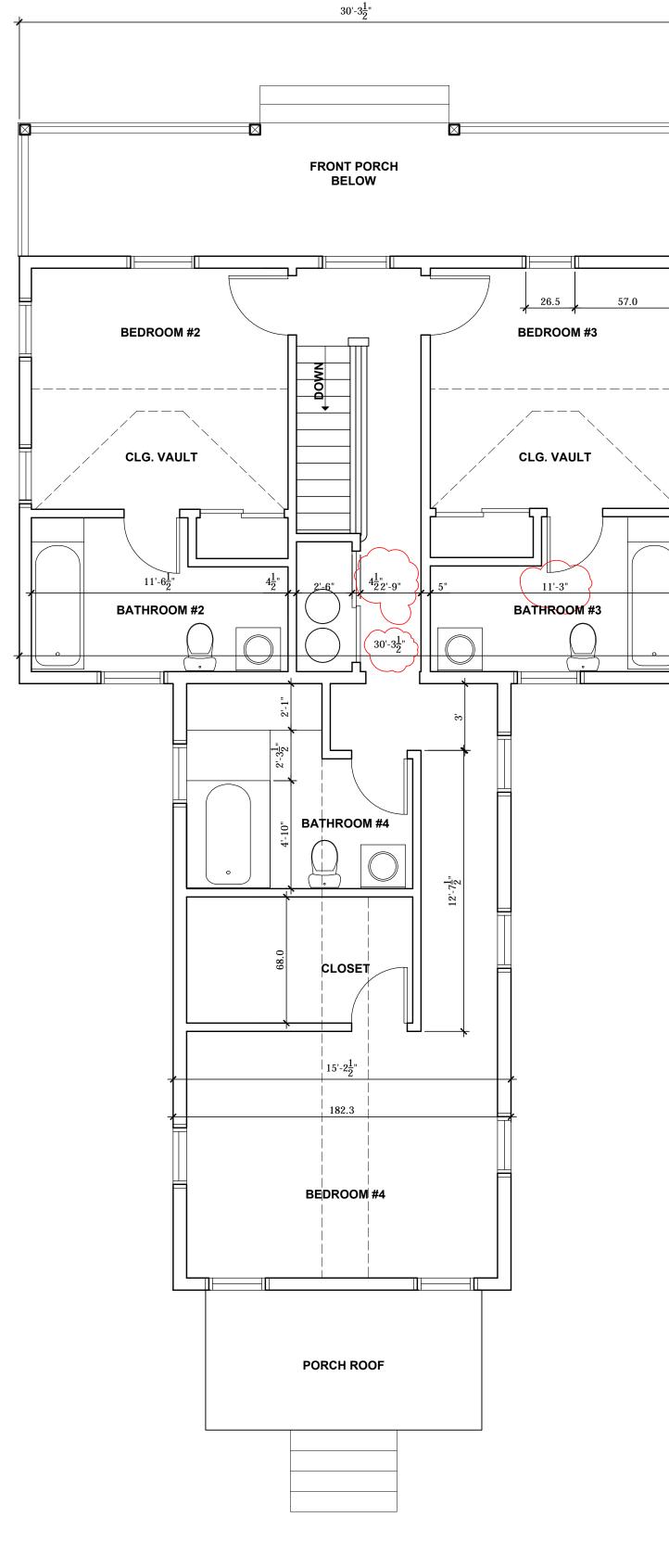
DRAWN BY: MM

PROJECT NO: 1504

### EXISTING HOUSE ELEVATIONS









### SHEET NOTES:

1. Drawings and specifications are to be used together. Contractors and workers shall consult both when questions concerning the letter and/or intent of the design arise.

2. No changes to the drawings or to the design may be made without the written approval of the architect and Owner's representative.

3. All work shall be done in accordance with all applicable local, state, and national building and life safety codes. The contractor and all Subcontractors shall be familiar with these codes and shall build accordingly.

4. When a conflict or ambiguity exists between a Contractor's understanding of a code and the drawings and specifications, it is the Contractor's responsability to cease work on the item in question and notify the owner's representative in a manner that will allow a timely resolution. Work undertaken as instructed by the building inspector without the Architect's or Owner's representative's permission will be removed at the Contractor's expense.

5. When a conflict or ambiguity exists between the drawings or within the specifications, or if the contractor cannot find information he needs on the drawings or in the specifications it is the responsibility of the Contractor cease work on the item in question and notify the Owner's representative in a manner that will allow timely resolution.

6. In general, Interior dimensions are taken from the face of stud or furring strip. Nominal dimensions are noted for standard lumber sizes but actual sizes are given where lumber is to be milled to a non-standard dimension. Exterior dimension lines are taken from face of concrete (e.g. not from the face of the stucco finish).

7. Drawings shell not be scaled. Where errors or inconsistencies exist regarding dimensions on the drawings, the Contractor shall notify the Owner's representative for a resolution before proceeding.

8. "V.I.F." means "Verify in Field" and it is the Contractor's responsability to measure or otherwise confirm a site condition that cannot be accurately determined before construction begins, and to notify the Owner's representative if it differs from what is on the drawings before proceeding with the affected work.

9. The Drawings, Specifications, and other documents prepared by the Architect, are instruments of the Architect's service, belong to the City and are Copyright 2015 by Michael Miller, Architects INC ARC10013216.

10. The site and floor plans are laid out according to the survey provided by the Owner, The Contractor shall verify any inconsistencies between the drawings and field conditions before proceeding with the affected work.

CONFORMS TO FLORIDA BUILDING CODE 2010 ASCE 7-10: CATEGORY C WIND LOADING

### MICHAEL MILLER ARCHITECTS

517 DUVAL STREET KEY WEST, FLORIDA (305) 294-7687

### MURZYN RESIDENCE RENOVATIONS

1109 FLEMING STREET, KEY WEST, FLORIDA

DATE: NOVEMBER 23, 2015

SCALE: AS NOTED

DRAWN BY: SE

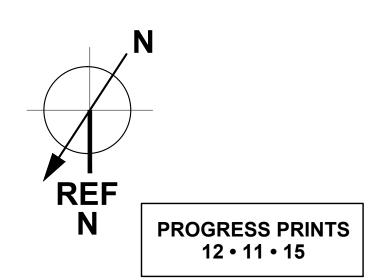
CHECKED BY: MM

PROJECT NO: 1504

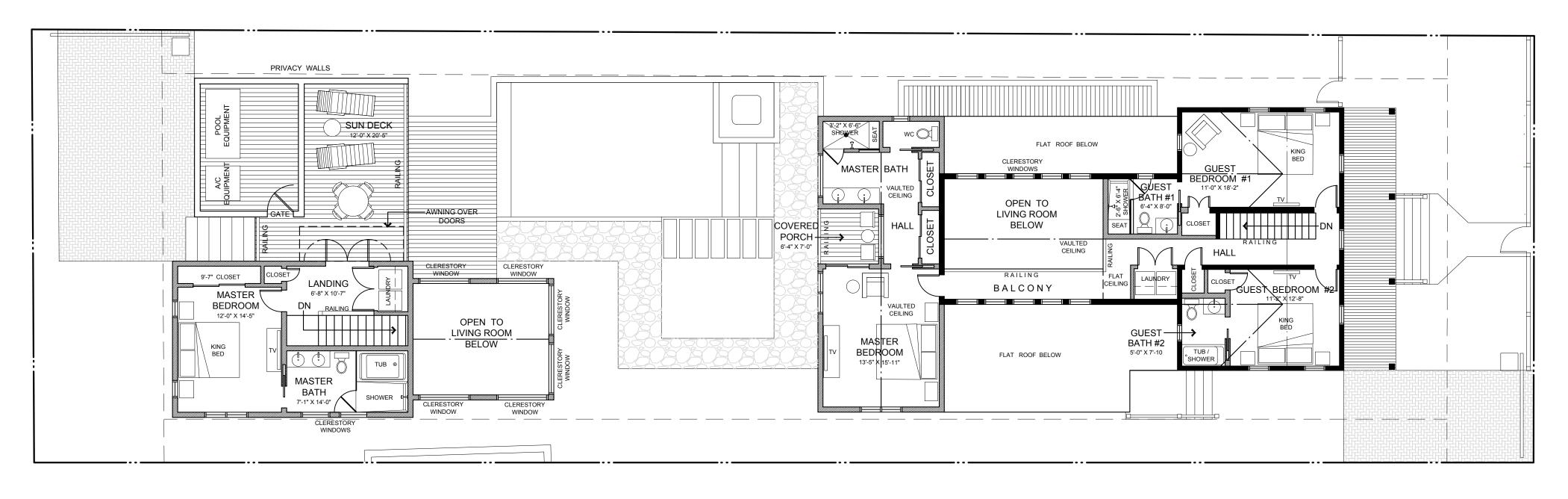
### EXISTING MAIN HOUSE FLOOR PLANS

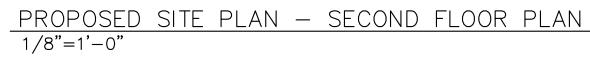


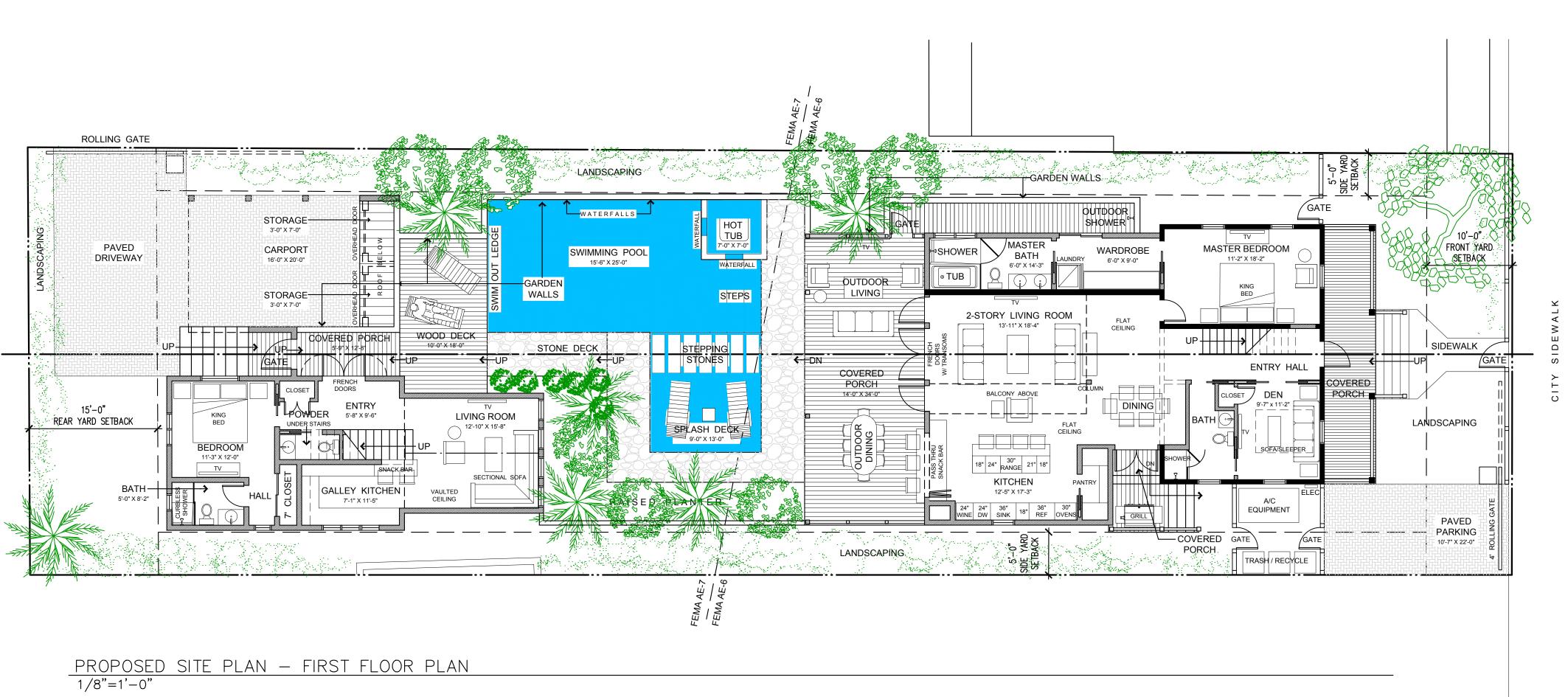
Copyright © 2015 Michael Miller Architecture Inc. The design or any part of it and/ or the drawings on this sheet may not be used without written permission of Michael Miller, Architect.



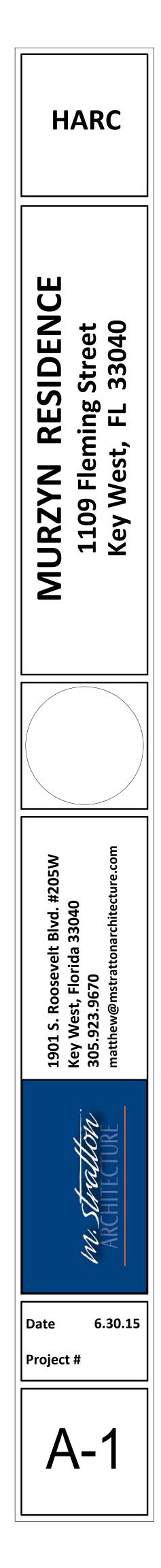
# PREVIOUSLY APPROVED DESIGN

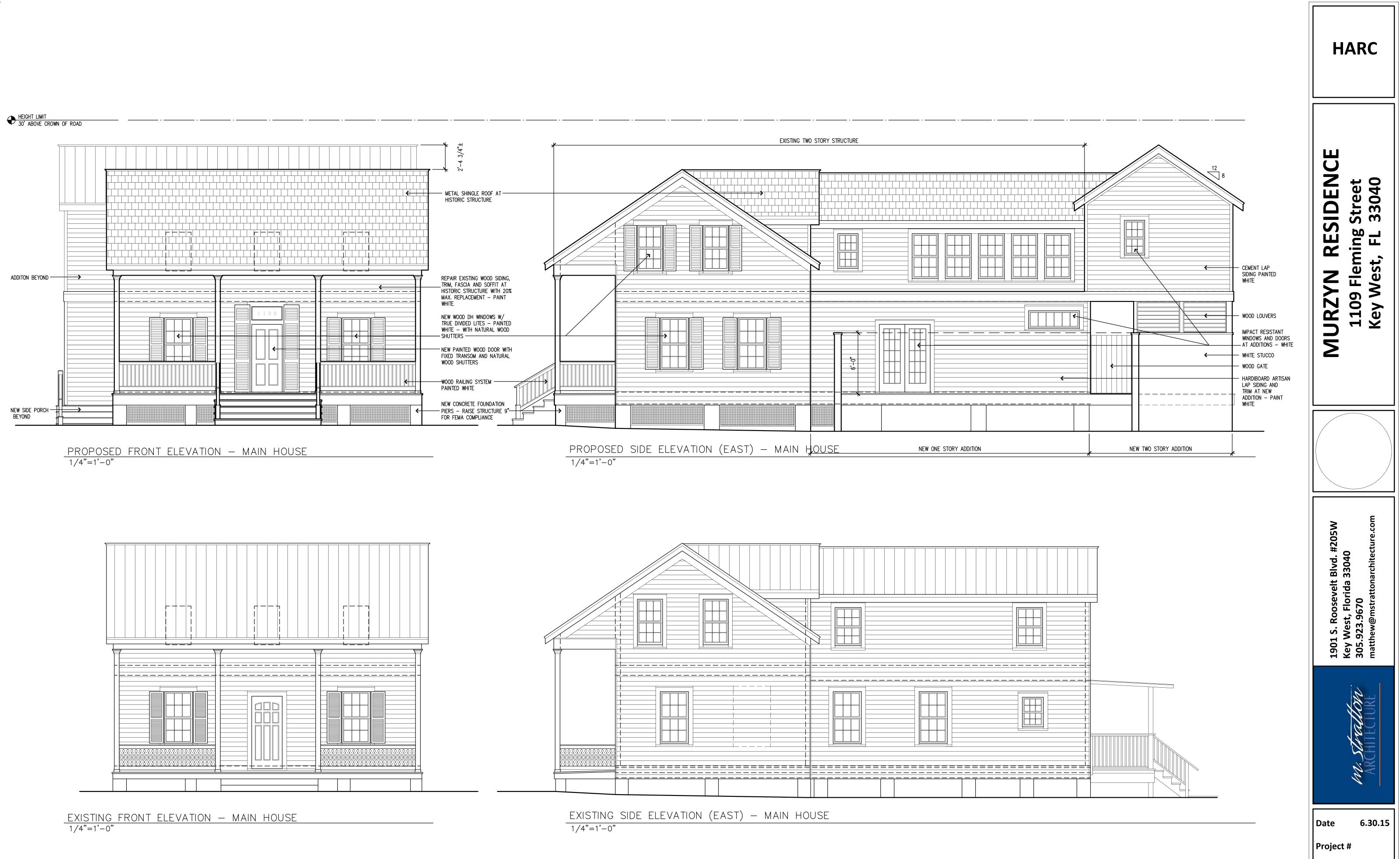






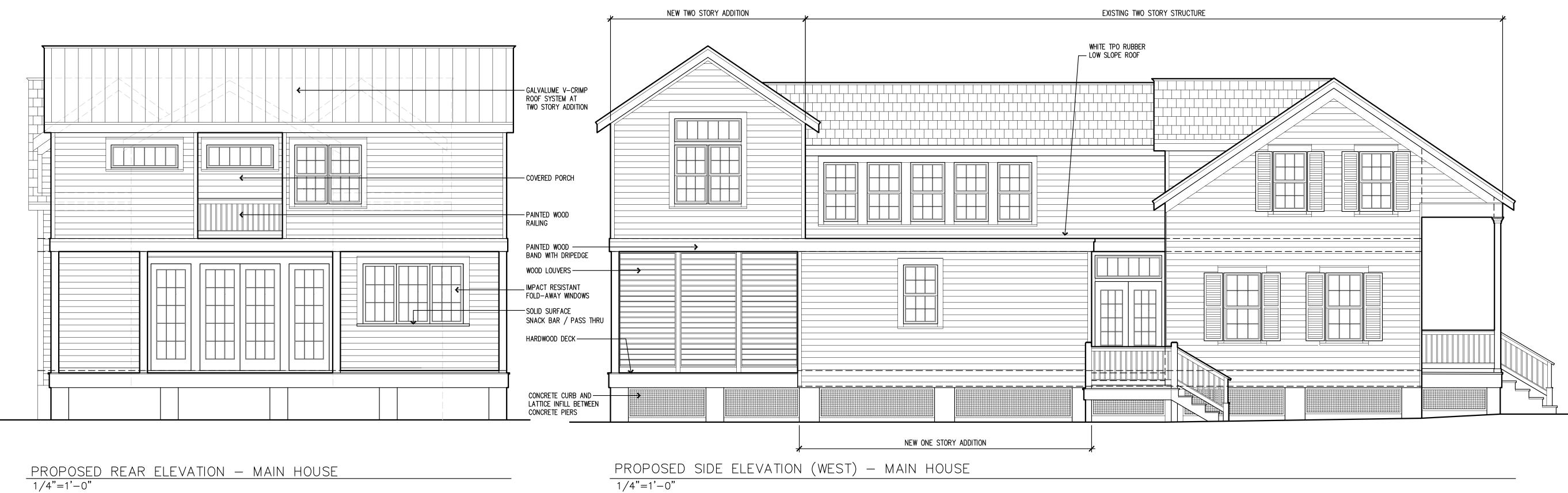








A-2



### PROPOSED REAR ELEVATION - MAIN HOUSE

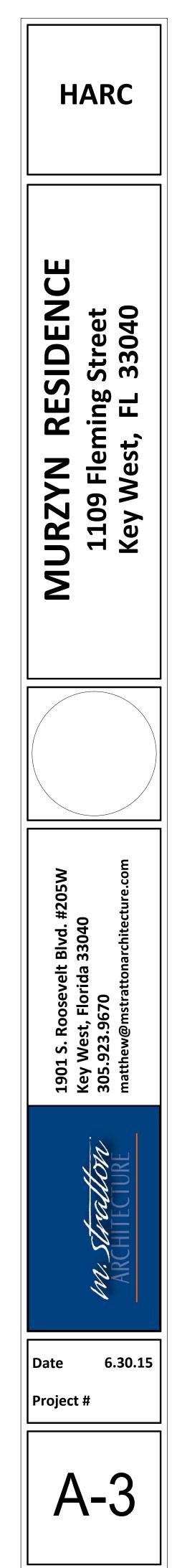


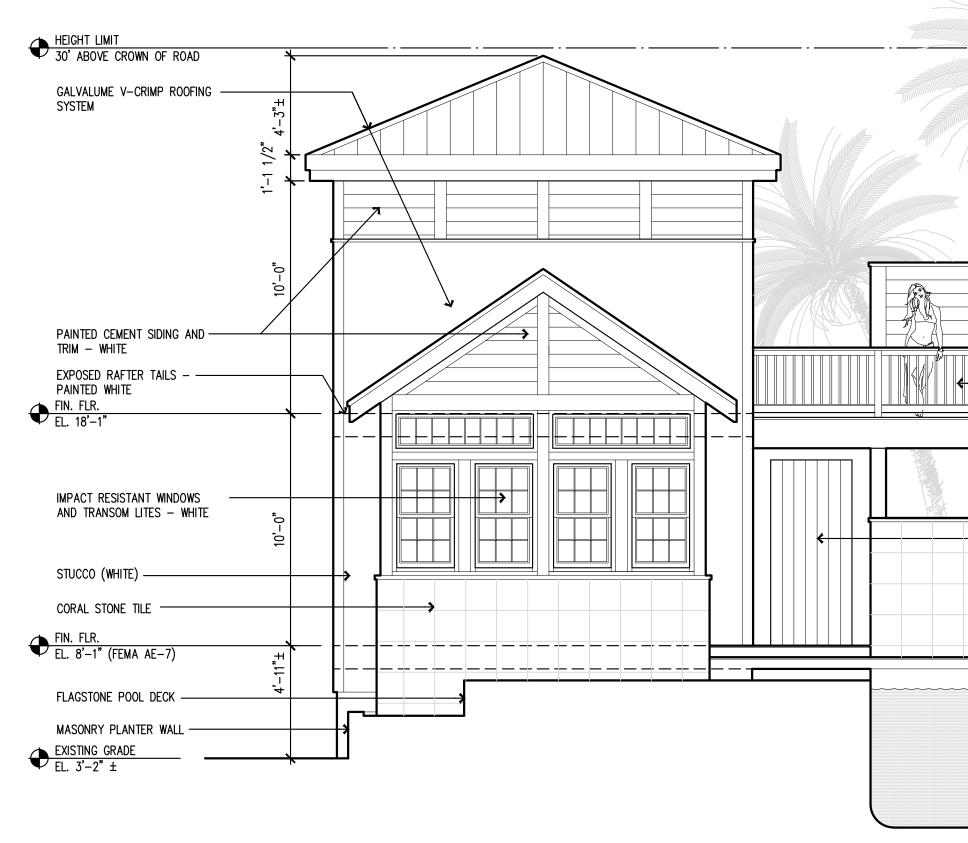
### EXISTING REAR ELEVATION - MAIN HOUSE



EXISTING SIDE ELEVATION (WEST) - MAIN HOUSE

1/4"=1'-0"





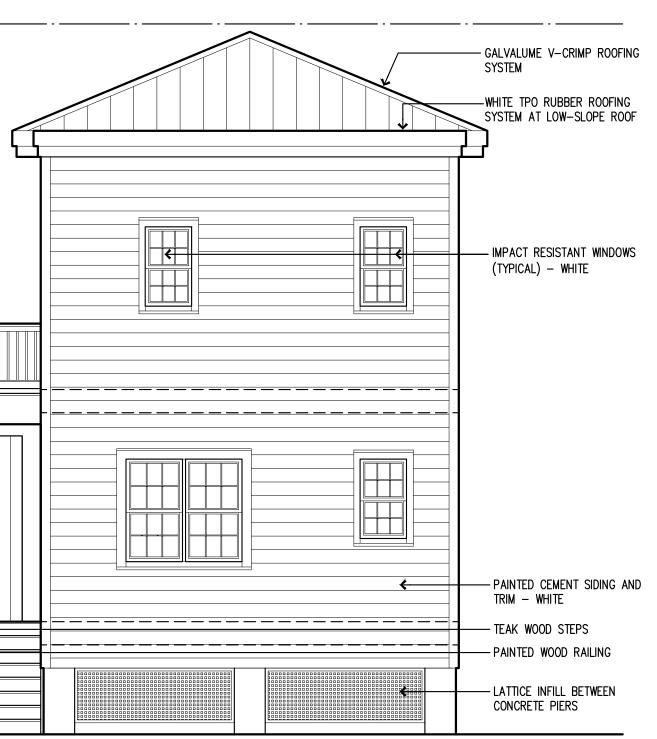
FRONT ELEVATION - GUEST HOUSE 1/4"=1'-0"

*	
	<pre></pre>

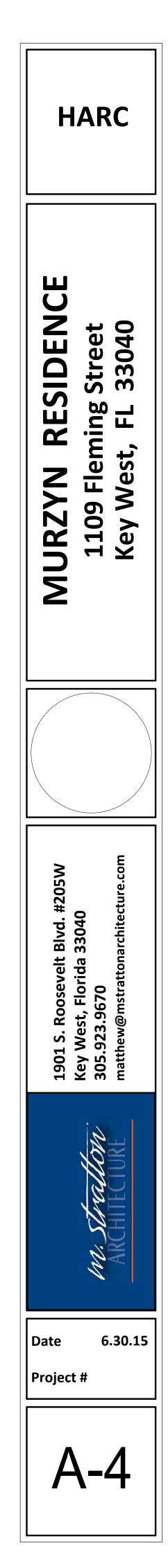
PAINTED WOOD CAP	*			
PRIVACY WALLS		6'-8"		→ → □ □ □ □ □ □ □ □ □ □ □ □ □ □ □ □ □ □
PAINTED WOOD RAILING AT				
GALVALUME V-CRIMP METAL ROOF SYSTEM- OVER STORAGE AT BACK OF CARPORT		1,		
OPEN TO CARPORT BEYOND		3'-0"		
OPEN TO POOL AREA BEYOND	-++	™,		
	21'-4"±	4		
		++	+	
POOL WATERFALL WALL		10'-4"		
FLUSH OVERHEAD ALUMINUM DOORS (WHITE) AT STORAGE		-	_	
SWIMMING POOL				

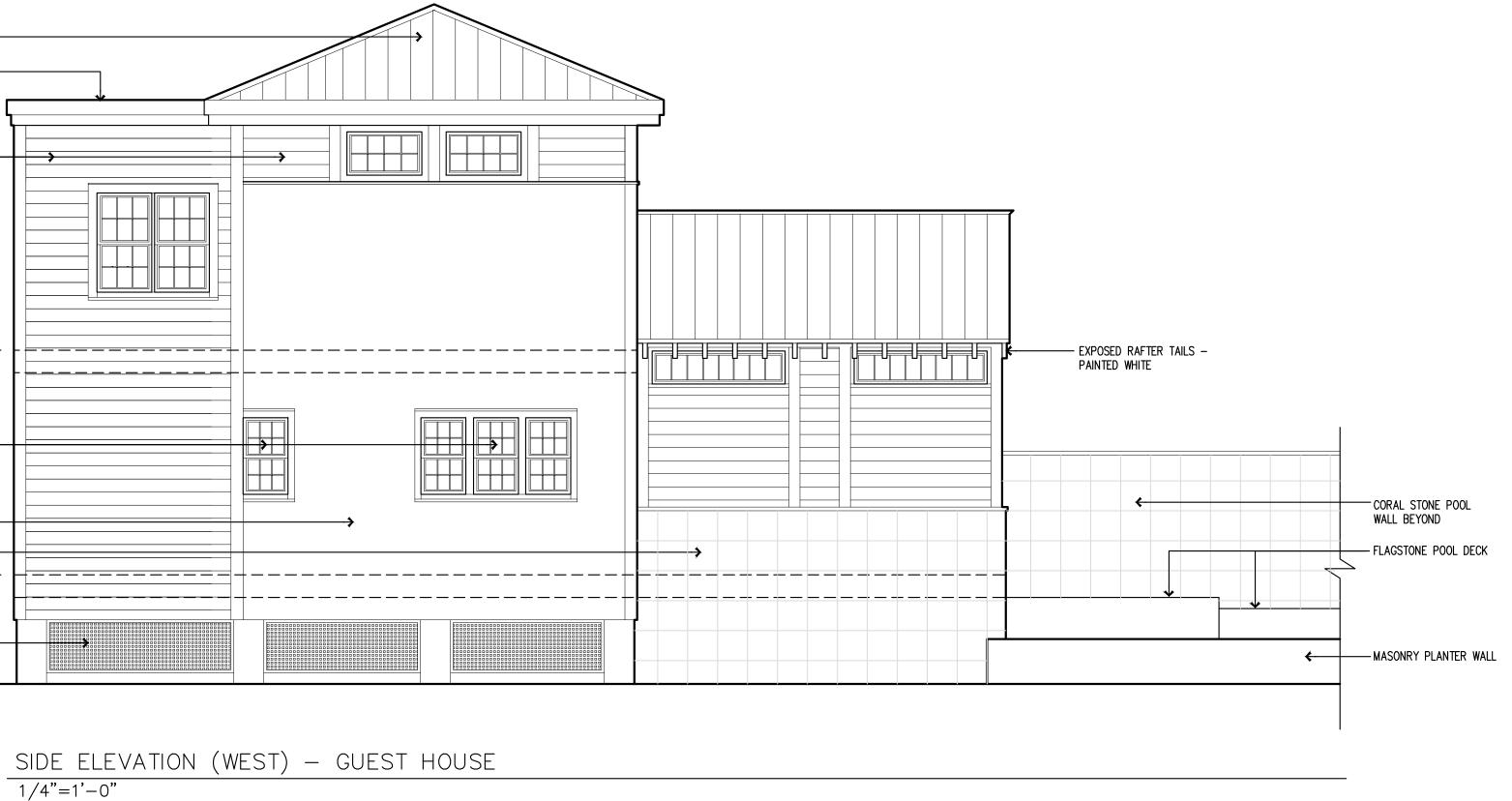
REAR ELEVATION - GUEST HOUSE

SITE DATA TABLE - 1109 FLEMING STREET			
	CODE REQUIREMENT	EXISTING	PROPOSED
ZONING	HMDR		
FLOOD ZONE	AE-6 AND AE-7		
SIZE OF SITE	8,587 SF		
HEIGHT	30'	25' ±	30'
FRONT SETBACK	10'	16'±	UNCHANGED
SIDE SETBACK (EAST)	5'	8'-5" ±	5'-0"
SIDE SETBACK (WEST)	5'	10'-7" ±	5'-0"
REAR SETBACK	15'	6'-5" ±	15'
BUILDING COVERAGE	40% = 3,435 SF	2,694 SF (31.4%)	3,365 SF (39.2%)
IMPERVIOUS SURFACE	60% = 5,152 SF	2,409 SF (28.8%)	5,124 SF (59.7%)
OPEN SPACE	35% = 3,005 SF	4,939 SF (57.5%)	3,463 SF (40.0%)



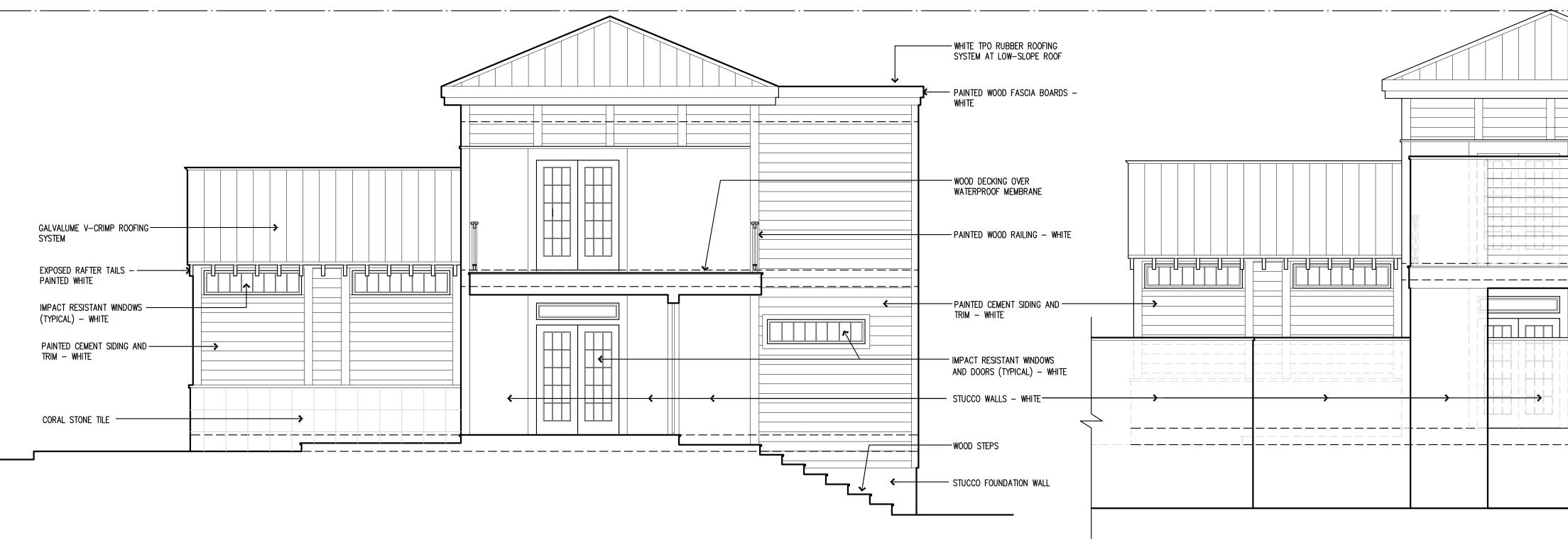
BUILDING COVERAGE 40% ALLOWED 8,587 X 40% = 3,435 SF EXISTING STRUCTURE TO REMAIN = 1,168 SF PROPOSED ADDITION = 985 SF PROPOSED GUEST COTTAGE + CARPORT = 1,212 SF TOTAL BUILDING COVERAGE PROPOSED = 3,365 SF (39.2%) IMPERVIOUS SURFACE RATIO 60% ALLOWED 8,587 X 60% = 5,152 SF BUILDING COVERAGE = 3,365 SF POOL AND DECK = 961 SF A/C PAD = 28 SF DRIVEWAY (FRONT) = 212 SF DRIVEWAY (FRONT) = 212 SF DRIVEWAY (REAR) = 453 SF FRONT SIDEWALK = 105 SF TOTAL PROPOSED IMPERVIOUS SURFACE = 5,124 SF (59.7%)








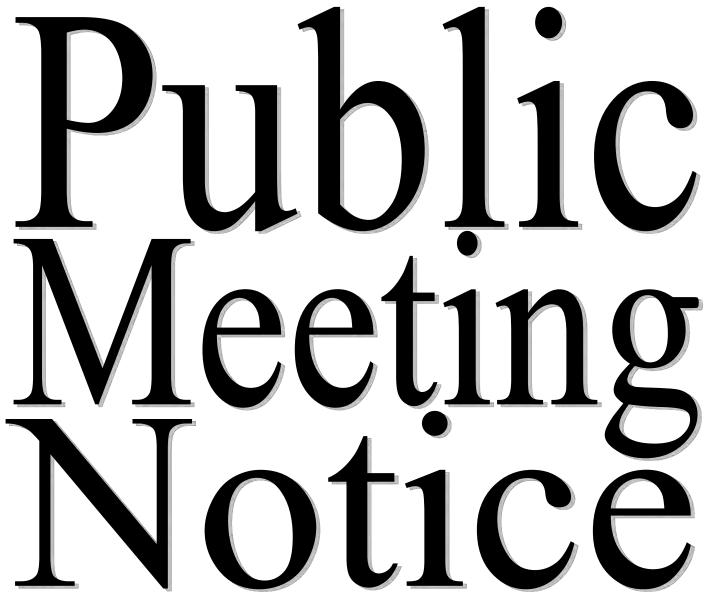




SIDE ELEVATION (EAST) – GUEST HOUSE 1/4"=1'-0"



### NOTICING



The Historic Architectural Review Commission will hold a public hearing <u>at 5:30 p.m., March 28, 2017 at Key</u> <u>West City Hall, 1300 White Street</u>, Key West, Florida. The purpose of the hearing will be to consider a request for:

RENOVATIONS TO EXISTING EYEBROW HOUSE. NEW ONE-STORY SIDE ADDITION AND NEW SIDE AND REAR COVERED PORCHES TO MAIN HOUSE. NEW TWO-STORY FRONT PORCH FOR EXISTING ACCESSORY STRUCTURE AND CHANGES TO ROOF TO CREATE GABLE ENDS. DEMOLITION OF REAR AND SIDE PORCHES AT MAIN HOUSE. DEMOLITION OF TWO-STORY FRONT PORCH ON ACCESSORY STRUCTURE. PARTIAL DEMOLITION OF ROOF ON ACCESSORY STRUCTURE.

### FOR- #1109 FLEMING STREET

**Applicant – Bender and Associates** 

Application #H17-03-0006

If you wish to see the application or have any questions, you may visit the Planning Department during regular office hours at 1300 White Street, call 305-809-3975 or visit our website at <u>www.cityofkeywest-fl.gov</u>.

### THIS NOTICE CAN NOT BE REMOVED FROM THE SITE UNTIL HARC FINAL DETERMINATION

ADA ASSISTANCE: It is the policy of the City of Key West to comply with all requirements of the Americans with Disabilities Act (ADA). Please call the TTY number at 800-955-8771 or 800-955-8770 (Voice) or the ADA Coordinator at 305-809-3731 at least five business days in advance for sign language interpreters, assistive listening devices, or materials in accessible format.

### HARC POSTING AFFIDAVIT

### STATE OF FLORIDA: COUNTY OF MONROE:

BEFORE ME, the undersigned authority, personally appeared

<u>Albiona</u> <u>Ballia</u>, who, first being duly sworn, on oath, depose and says that the following statements are true and correct to the best of his/her knowledge and belief:

1. That a legal notice for Public Notice of Hearing of the Historic Architectural Review Commission (HARC) was placed on the following address: <u>1109 Fleming Street, key West, Fl 33040</u> on the <u>21</u> day of <u>March</u>, 20<u>17</u>.

This legal notice(s) contained an area of at least 8.5"x11".

The property was posted to notice a public hearing before the Key West Historic Architectural Review Commission to be held on <u>March</u> 28, 20\_17\_.

The legal notice(s) is/are clearly visible from the public street adjacent to the property.

The Certificate of Appropriateness number for this legal notice is  $\frac{117-03-0006}{1000}$ 

2. A photograph of that legal notice posted in the property is attached hereto.

Signed N	lame of Affiant:
Date:	121/2017
Address	Angela St
City:	Key West 15
State, Zi	p: FL 33040

The forgoing	instrument was acknowledged before me on this $21^{57}$	day of
March	, 20_17	

By (Print name of Affiant)	Albiona Balling	who is
personally known to me or has produced		as
identification and who did take a	an oath.	

NOTARY PUBLIC Sign Name: Dam

Print Name:

Notary Public - State of Florida (seal) My Commission Expires:





# PROPERTY APPRAISER INFORMATION



### Summary

Parcel ID	00005020-000000
Account #	1005207
Millage Group	10KW
Location	1109 FLEMING ST , KEY WEST
Address	
Legal	KW PT LOT 4 SQR 31 V-191 CO JUDGES DOCKET 79-113 AND 79-114 AND 79-115
Description	OR788-1216D/C OR788-1241D/C OR791-1432L/E OR815-1846 OR1151-1801D/C
	OR1624-1837/39 OR2696-472/73C/T OR2717-1772/73
	(Note: Not to be used on legal documents)
Neighborhood	6108
Property Class	MULTI FAMILY LESS THAN 10 UNITS (0800)
Subdivision	
Sec/Twp/Rng	31/67/25
Affordable	No
Housing	



### Owner

MURZYN PAUL
16213 CHERRY TREE RD
NOBLESVILLE IN 46062-9431

### Valuation

	2016	2015	2014	2013
+ Market Improvement Value	\$409,534	\$405,835	\$611,122	\$621,122
+ Market Misc Value	\$1,807	\$2,602	\$760	\$760
+ Market Land Value	\$830,265	\$571,014	\$359,597	\$334,509
= Just Market Value	\$1,241,606	\$979,451	\$971,479	\$956,391
= Total Assessed Value	\$1,077,396	\$979,451	\$641,501	\$583,183
- School Exempt Value	\$0	\$0	\$O	\$0
= School Taxable Value	\$1,241,606	\$979,451	\$971,479	\$956,391

### Land

Land Use	Number of Units	Unit Type	Frontage	Depth
MULTI RES DRY (080D)	8,722.00	Square Foot	50	170

### Buildings

munigs							
Building ID	4890			Exterior Walls	ABOVE AVERAGE WOOD		
Style	2 STORY ON GRADE			Year Built	2007		
Building Type				Foundation			
Gross Sq Ft	1593						
Finished Sq Ft	1365			Roof Coverage	2		
Stories	2 Floor			Flooring Type			
Condition	GOOD			Heating Type			
Perimeter	214			Bedrooms	2		
Functional Obs	0				Full Bathrooms	2	
Economic Obs	os O				Half Bathrooms	0	
Depreciation %	8			Grade	550		
Interior Walls				Number of Fire Pl	0		
Code De	escription	Sketch Area	Finished Area	Perimeter			
FLA FL	OOR LIV AREA	1,365	1,365	0			
OPF OF	PRCH FIN LL	228	0	0			
TOTAL		1,593	1,365	0			

Building ID Style	303 2 STORY ON GRADE	Exterior Walls Year Built	ABOVE AVERAGE WOOD 1925
Building Type		Foundation	WD CONC PADS
Gross Sq Ft	2324	Roof Type	GABLE/HIP
Finished Sq Ft	2042	Roof Coverage	METAL
Stories	2 Floor	Flooring Type	CONC S/B GRND
Condition	GOOD	Heating Type	NONE with 0% NONE
Perimeter	316	Bedrooms	4
Functional Obs	0	Full Bathrooms	4
Economic Obs	0	Half Bathrooms	0
Depreciation %	35	Grade	550
Interior Walls	WALL BD/WD WAL	Number of Fire Pl	0

Code	Description	Sketch Area	<b>Finished Area</b>	Perimeter
FLD	3 SIDED SECT	432	432	0
FLA	FLOOR LIV AREA	1,610	1,610	0
OPU	OP PR UNFIN LL	24	0	0
OPF	OP PRCH FIN LL	258	0	0
TOTAL		2,324	2,042	0

### Yard Items

Description	Year Built	Roll Year	Quantity	Units	Grade
FENCES	1983	1984	1	200 SF	2
PATIO	1979	1980	1	359 SF	2

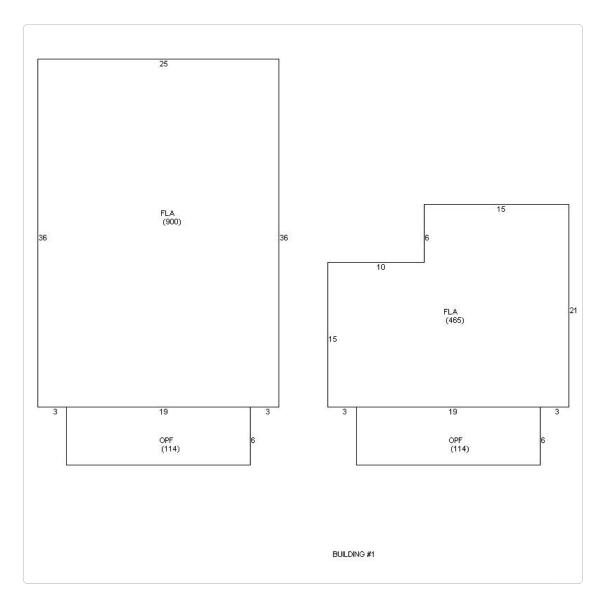
### Sales

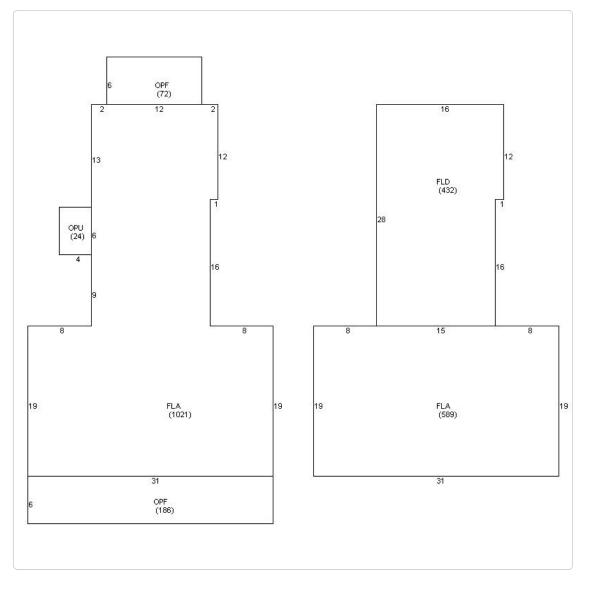
Sale Date	Sale Price	Instrument	Instrument Number	Deed Book	Deed Page	Sale Qualification	Vacant or Improved
12/16/2014	\$1,300,600	Warranty Deed		2717	1772	12 - Unqualified	Improved
7/28/2014	\$100	Certificate of Title		2696	472	12 - Unqualified	Improved
3/24/2000	\$500,000	Warranty Deed		1624	1837	Q - Qualified	Improved

### Permits

Notes 🗢	Permit Type 🗢	Amount 🖨	Date Completed	Date Issued	Number \$
DEMOLITION OF POOL HOUSE AND CARPORT. DEMOLITION OF NON HISTORIC STRUCTURES.		\$3,000	2/11/2016	6/12/2015	15-2330
ADDITION BACK OF HOUSE		\$71,425	11/25/2003	10/6/2003	03-0345
REPAIR/REPLACE KITCHEN/BA		\$8,000	10/9/2001	4/26/2000	00-1007

### Sketches (click to enlarge)





### Photos



No data available for the following modules: Commercial Buildings, Mobile Home Buildings, Exemptions.

The Monroe County Property Appraiser's office maintains data on property within the County solely for the purpose of fulfilling its responsibility to secure a just valuation for ad valorem tax purposes of all property within the County. The Monroe County Property Appraiser's office cannot guarantee its accuracy for any other purpose. Likewise, data provided regarding one tax year may not be applicable in prior or subsequent years. By requesting such data, you hereby understand and agree that the

Last Data Upload: 3/24/2017 1:39:34 AM

