

Historic Architectural Review Commission Staff Report for Item 7

То:	Chairman Bryan Green and Historic Architectural Review Commission Members
From:	Enid Torregrosa, MSHP Historic Preservation Planner
Meeting Date:	October 24, 2017
Applicant:	Bender and Associates, Architects
Application Number:	H17-03-0031
Address:	#803 Emma Street

Description of Work:

Partial demolition of south side and front wall of addition. Second Reading.

Site Facts:

The building in question is a contributing resource and individually listed in the National Register of Historic Places (NRHP) in May 30, 2012. The American Legion Post 168, built in 1952, is a two-story reinforced concrete structure, rectangular, with a cbs addition attached to its south side. The addition was built around 1960. On 2012, the Chief Building Official declared the building unsafe and since then, the building has undergone stabilizations and required repairs. HARC has jurisdiction in all interior work done on buildings individually listed in the NRHP.

Previously, the Commission approved plans for the stabilization of the building and some rehabilitation for bathrooms, office, mezzanine, stage, and floors. In August 22 the Commission approved plans for renovations to the interior and exterior of the building and first reading for the demolition of side and partial demolition of front walls of an addition.

Ordinance Cited on Review:

• Section 102-217 (3), demolition for contributing and historic structures

of the Land Development Regulations for the partial demolition of side and front wall.

Staff Analysis

This report is for the second reading for a request of a partial demolition of side and front concrete walls on an addition that is historic but that is obscuring character-defining features of the historic VFW building. The proposal will liberate the side yard in order to accommodate a much-needed ADA access to the building. The plan includes a reconstruction of the new wall, matching existing in materials, but set back five feet from the side property line. In this specific case, due to the size of the footprint of the building, which almost covers the lot, the design is the most appropriate solution to comply with federal regulations.

It is staff's opinion that the review of the request for the proposed demolition should be based by the demolition criteria of Chapter 102 Section 218 of the LDR's. The criteria state the following;

(a) The historic architectural review commission shall issue a certificate of appropriateness for an application for demolition:

(1) If the subject of the application is a contributing or historic building or structure, then it should not be demolished unless its condition is irrevocably compromised by extreme deterioration or it does not meet any of the criteria of section 102-125(1) through (9).

The walls in question are not irrevocable compromised by extreme deterioration.

The following is the criteria of section 102-125:

1 Embodies no distinctive characteristics of a type, period, or method of construction of aesthetic or historic significance in the city and is not a significant and distinguishable building entity whose components may lack individual distinction;

Staff opines that the walls have no distinctive characteristics of a type or method of construction. The walls are not part of the original fabric and do not possess any architectural features.

2 Is not specifically associated with events that have made a significant contribution to local, state, or national history;

It is staff opinion that in the main structure significant events have happened in the site that have contributed to local, state, and national history. Nevertheless, those events are associated with the original building-the Hall, from which the side wall is not an integral part of. 3 Has no significant character, interest, or value as part of the development, heritage, or cultural characteristics of the city, state or nation, and is not associated with the life of a person significant in the past;

The wall in question has no significant value as part of a development, heritage, or cultural record of the city.

4 Is not the site of a historic event with a significant effect upon society;

The site is associated to significant events in the history of our city; still, the wall in question is not an intrinsic portion of the original fabric.

5 Does not exemplify the cultural, political, economic, social, or historic heritage of the city;

The wall in question is not an example of any social, cultural, or historic heritage of the city.

6 Does not portray the environment in an era of history characterized by a distinctive architectural style;

The wall in question is not an example of a distinctive architectural style.

7 If a part of or related to a square, park, or other distinctive area, nevertheless should not be developed or preserved according to a plan based on the area's historic, cultural, natural, or architectural motif;

The wall in question is not part of a park, square or distinctive area in the city.

8 Does not have a unique location or singular physical characteristic which represents an established and familiar visual feature of its neighborhood or of the city, and does not exemplify the best remaining architectural type in a neighborhood; and

The wall in question does not exemplify a remaining architectural type in its neighborhood and does not possess any significant visual features.

9 Has not yielded, and is not likely to yield, information important in history.

The wall in question does not yield information in history.

In conclusion, it is staff's opinion that the Commission can consider the request for demolition proposed in the plans as they comply with the criteria for demolition stated under the Land Development Regulations. If approved this will be the last required reading.

APPLICATION

City O	f Key West 17 -003 = 00 3	BUILDING PERMIT NUMBER
A AND	ITE STREET FLOODPLAIN PERMIT	REVISION #
In the second seco	r, FLORIDA 33040	
A CALL STORE AND A CALL	5.809.3956 FLOOD ZONE PANEL#	ELEV. L. FL. SUBSTANTIAL IMPROVEMENT YES NO %
ADDRESS OF PROPOSED PROJECT:	803 Emma Street	# OF UNITS 1
RE # OR ALTERNATE KEY:	Parcel ID 00014650-000000	
AME ON DEED:	Trustees American Legion NBR 168	PHONE NUMBER 770-401-7932
OWNER'S MAILING ADDRESS:	803 Emma Street	EMAIL glenwoodl@bellsouth.net
	Key West, FL 33040	giornioungoonoourninou
CONTRACTOR COMPANY NAME:	TO BE DETERMINED	PHONE NUMBER T.B.D.
CONTRACTOR'S CONTACT PERSON:	T.B.D.	EMAIL T.B.D.
RCHITECT / ENGINEER'S NAME:	Bender & Associates / David Salay	PHONE NUMBER 305-296-1347
RCHITECT / ENGINEER'S ADDRESS:	410 Angela Street	EMAIL dsalay@benderarchitects.com
	Key West 33040	
LORIDA STATUTE 837.06: WHOEVER KNOWING ERFORMANCE OF HIS OR HER OFFICIAL DUTY	SHALL BE GUILTY OF A MISDEMEANOR OF THE SECOND DEGR	ENT TO MISLEAD A PUBLIC SERVANT IN THE EE PUNISHABLE PER SECTION 775.082 OR 775.083.
ROJECT TYPE: OF	SHALL BE GUILTY OF A MISDEMEANOR OF THE SECOND DEGR MILY MULTI-FAMILYCOMMERCIAL / OCCUPANCYADDITIONSIGNAGE SITE WORKINTERIOR EXTERIOR	EE PUNISHABLE PER SECTION 775.082 OR 775.083.
ROJECT TYPE: OF		EE PUNISHABLE PER SECTION 775.082 OR 775.083.
ERFORMANCE OF HIS OR HER OFFICIAL DUTY ROJECT TYPE: ONE OR TWO FA CHANGE OF USE C DEMOLITION ETAILED PROJECT DESCRIPTION INC	SHALL BE GUILTY OF A MISDEMEANOR OF THE SECOND DEGR MILY MULTI-FAMILYCOMMERCIAL / OCCUPANCYADDITIONSIGNAGE SITE WORKINTERIOR EXTERIOR	EE PUNISHABLE PER SECTION 775.082 OR 775.083. NEW REMODEL WITHIN FLOOD ZONE AE-6 AFTER-THE-FACT Interior renovations to historic 1952 American Legion Building, Including
ERFORMANCE OF HIS OR HER OFFICIAL DUTY ROJECT TYPE: ONE OR TWO FA CHANGE OF USE DEMOLITION ETAILED PROJECT DESCRIPTION INC aw electrical, mechanical, plumbing, life safety and At	SHALL BE GUILTY OF A MISDEMEANOR OF THE SECOND DEGR MILY MULTI-FAMILY COMMERCIAL / OCCUPANCY ADDITION SIGNAGE SITE WORK INTERIOR FOOTAGE ETC.,	EE PUNISHABLE PER SECTION 775.082 OR 775.083. NEW REMODEL WITHIN FLOOD ZONE AE-6 AFTER-THE-FACT Interior renovations to historic 1952 American Legion Building, including g circa 1960 CBS addition to provide life safety access to building.
ERFORMANCE OF HIS OR HER OFFICIAL DUTY ROJECT TYPE: ONE OR TWO FA CHANGE OF USE DEMOLITION ETAILED PROJECT DESCRIPTION INC aw electrical, mechanical, plumbing, life safety and At ponstruct new CBS side wall. Restore exterior, including	SHALL BE GUILTY OF A MISDEMEANOR OF THE SECOND DEGR MILY MULTI-FAMILY COMMERCIAL / OCCUPANCY ADDITION SIGNAGE SITE WORK INTERIOR EXTERIOR CLUDING QUANTITIES, SQUARE FOOTAGE ETC., DA upgrades. New doors & windows to match historic. Remove 4' of existing windows, doors, glass block to match historic. Replace existing kitchen and	EE PUNISHABLE PER SECTION 775.082 OR 775.083.
ERFORMANCE OF HIS OR HER OFFICIAL DUTY ROJECT TYPE: ONE OR TWO FA CHANGE OF USE DEMOLITION ETAILED PROJECT DESCRIPTION INC aw electrical, mechanical, plumbing, life safety and At ponstruct new CBS side wall. Restore exterior, including	SHALL BE GUILTY OF A MISDEMEANOR OF THE SECOND DEGR MILY MULTI-FAMILY COMMERCIAL / OCCUPANCY ADDITION SIGNAGE SITE WORK INTERIOR ESTERIOR CLUDING QUANTITIES, SQUARE FOOTAGE ETC., A upgrades. New doors & windows to match historic. Remove 4' of existin	EE PUNISHABLE PER SECTION 775.082 OR 775.083.
ERFORMANCE OF HIS OR HER OFFICIAL DUTY ROJECT TYPE: ONE OR TWO FA CHANGE OF USE DEMOLITION ETAILED PROJECT DESCRIPTION INC we electrical, mechanical, plumbing, life safety and At onstruct new CBS side wall. Restore exterior, including VE OBTAINED ALL NECESSARY APPROVALS F	SHALL BE GUILTY OF A MISDEMEANOR OF THE SECOND DEGR MILY MULTI-FAMILY COMMERCIAL / OCCUPANCY ADDITION SIGNAGE SITE WORK INTERIOR EXTERIOR CLUDING QUANTITIES, SQUARE FOOTAGE ETC., A upgrades. New doors & windows to match historic. Remove 4' of existing windows, doors, glass block to match historic. Replace existing kitchen and ROM ASSOCIATIONS, GOV'T AGENCIES AND OTHER PARTIES AS	EE PUNISHABLE PER SECTION 775.082 OR 775.083.
ERFORMANCE OF HIS OR HER OFFICIAL DUTY ROJECT TYPE: ONE OR TWO FA CHANGE OF USE DEMOLITION ETAILED PROJECT DESCRIPTION INC aw electrical, mechanical, plumbing, life safety and At onstruct new CBS side wall. Restore exterior, including VE OBTAINED ALL NECESSARY APPROVALS F WNER PRINT NAME:	SHALL BE GUILTY OF A MISDEMEANOR OF THE SECOND DEGR MILY MULTI-FAMILY COMMERCIAL / OCCUPANCY ADDITION SIGNAGE SITE WORK INTERIOR EXTERIOR CLUDING QUANTITIES, SQUARE FOOTAGE ETC., DA upgrades. New doors & windows to match historic. Remove 4' of existing windows, doors, glass block to match historic. Replace existing kitchen and ROM ASSOCIATIONS, GOV'T AGENCIES AND OTHER PARTIES AS QUALIFIER PRINT NAME:	EE PUNISHABLE PER SECTION 775.082 OR 775.083.
ERFORMANCE OF HIS OR HER OFFICIAL DUTY ROJECT TYPE: ONE OR TWO FA CHANGE OF USE DEMOLITION ETAILED PROJECT DESCRIPTION INC ew electrical, mechanical, plumbing, life safety and At onstruct new CBS side wall. Restore exterior, including WE OBTAINED ALL NECESSARY APPROVALS F WINER PRINT NAME: WINER SIGNATURE: WINER SIGNATURE:	SHALL BE GUILTY OF A MISDEMEANOR OF THE SECOND DEGR MILY MULTI-FAMILY COMMERCIAL / OCCUPANCY ADDITION SIGNAGE SITE WORK INTERIOR EXTERIOR SITE WORK INTERIOR EXTERIOR CLUDING QUANTITIES, SQUARE FOOTAGE ETC., DA upgrades. New doors & windows to match historic. Remove 4' of existing windows, doors, glass block to match historic. Replace existing kitchen and ROM ASSOCIATIONS, GOV'T AGENCIES AND OTHER PARTIES AS QUALIFIER PRINT NAME: QUALIFIER SIGNATURE: Notary Signature as to quality NOTAND SCRIBED BEFORE ME STATE OF FLORIDA; COU THIS DAY	EE PUNISHABLE PER SECTION 775.082 OR 775.083.
ERFORMANCE OF HIS OR HER OFFICIAL DUTY ROJECT TYPE: ONE OR TWO FA CHANGE OF USE CHANGE OF USE DEMOLITION ETAILED PROJECT DESCRIPTION INC ew electrical, mechanical, plumbing, life safety and At onstruct new CBS side wall. Restore exterior, including WE OBTAINED ALL NECESSARY APPROVALS F WINER PRINT NAME: WINER SIGNATURE: WINER SIGNATURE: WIN	SHALL BE GUILTY OF A MISDEMEANOR OF THE SECOND DEGR MILY MULTI-FAMILY COMMERCIAL / OCCUPANCY ADDITION SIGNAGE SITE WORK INTERIOR ESIGNAGE CLUDING QUANTITIES, SQUARE FOOTAGE ETC., DA upgrades. New doors & windows to match historic. Remove 4' of existing twindows, doors, glass block to match historic. Replace existing kitchen and ROM ASSOCIATIONS, GOV'T AGENCIES AND OTHER PARTIES AS QUALIFIER PRINT NAME: QUALIFIER SIGNATURE: Notary Signature as to qualities Notary Sign	EE PUNISHABLE PER SECTION 775.082 OR 775.083.

Trans date: 7/11/17 Time: B:00:28

PART B: SUPPLEMENTARY PROJECT DETAILS TO AVOID DELAYS / CALL-BACKS

Carteria and Carteria		
FENCE STRUCTURES: 4 FT. POOLS: INGROUND ABO PUBLIC POOLS REQUIRE BD. OF HEALTH L PUBLIC POOLS REQUIRE BD. OF HEALTH L ROOFING: NEW ROOF- 5 V METAL	GARAGE / CARPORT DECK FEN 6 FT. SOLID 6 FT. / TOP 2 FT. 50° VE GROUND SPA / HOT TUB P ICENSE APPLICATION AT TIME OF CITY APPLICATION ICENSE PRIOR TO RECEIVING THE CITY CERTIFIC OVER TEAR-OFF REPAIR ASPLT. SHGLS. METAL SHGLS. 20% OF PROJECT FUNDS INVESTED IN CE # OF DOUBLE FACE REPIL PROJECTING AWNING	RIVATE PUBLIC TION. CATE OF OCCUPANCY. AWNING BLT, UP TPO OTHER ACCESSIBILITY FEATURES.
		DENSER MINI-SPLIT IUIPMENT LOW VOLTAGE 3 PHASE AMPS GREASE INTCPTRS. LPG TANKS
PART C: HARC APPLICA APPLICATION FEES: PAINTING SINGLE FAMIL PLEASE ATTACH APPROPRIATE VARIANCES / RE ATTENTION: NO BUILDING PERMITS WILL BE ISS	SOLUTIONS FROM HARC, PLANNING BO	COMMISSION REVIEW \$100
PLEASE SEND ELECTRONIC SUBMISSIONS TO: 1 INDICATE TYPE OF CERTIFICATE. OF APPROPRIA ADDITIONAL INFORMATION:		
PROJECT SPECIFICATIONS: PLEASE PROVIDE PL ARCHITECTURAL FEATURES TO BE ALTERED:	HOTOS OF EXISTING CONDITIONS, PLAN	IS, PRODUCT SAMPLES, TECHNICAL DATA
Windows	Metal louvered	Metal louvered

 Doors
 Painted metal
 Painted metal

 Side wall of CBS addition
 Painted stucco
 Painted stucco

DEMOLITION: PLEASE FILL OUT THE HARC APPENDIX FOR PROPOSED DEMOLITION.

DEMOLITION OF HISTORIC STRUCTURES IS NOT ENCOURAGED BY THE HISTORIC ARCHITECTURAL REVIEW COMMISSION.

SIGNAGE: (SEE PART B) BUSINESS SIGN BRAND SIGN OTHER:

BUSINESS LICENSE #

IF FAÇADE MOUNTED, SQ. FT. OF FAÇADE

	SIGN SPECIFICATIONS	
SIGN COPY:	PROPOSED MATERIALS:	SIGNS WITH ILLUMINATION:
		TYPE OF LTG.:
		LTG. LINEAL FTG.:
MAX. HGT. OF FONTS:		COLOR AND TOTAL LUMENS:
IF USING LIGHT FIXTURES PLEASE INDICATE H	DW MANY: INCLUDE SPEC. SHEET WITH LO	CATIONS AND COLORS.
	HARC STAFF OR COMMISSION REVIEW D DEFERRED FOR FUTURE CONSIDER	

and the second second				
STAFF REVIEW COMMENTS:	Building is	listed	individual	by in the NRHP.
Guideli				, ramps 5015 1.2,9710
50 158 G	infuntor spaces is	sciety a	ook requiremon	Fn.
		1 1	1	
HARC PLANNER SIGNATURE AND	DATE:	H	IARC CHAIRPERSON SIGNATU	IRE AND DATE:

PART D: STATE OF FLORIDA OFFICIAL NOTIFICATIONS AND WARNINGS

FLORIDA STATUTE 713.135: WARNING TO OWNER: YOUR FAILURE TO RECORD A 'NOTICE OF COMMENCEMENT' MAY RESULT IN YOUR PAYING TWICE FOR IMPROVEMENTS TO YOUR PROPERTY. A NOTICE OF COMMENCEMENT MUST BE RECORDED WITH THE COUNTY RECORDER AND A COPY POSTED ON THE JOB SITE BEFORE THE FIRST INSPECTION. IF YOU INTEND TO OBTAIN FINANCING CONSULT WITH YOUR LENDER OR AN ATTORNEY BEFORE RECORDING A NOTICE.

FLORIDA STATUTE 469: ABESTOS ABATEMENT. AS OWNER / CONTRACTOR / AGENT OF RECORD FOR THE CONSTRUCTION APPLIED FOR IN THIS APPLICATION, I AGREE THAT I WILL COMPLY WITH THE PROVISIONS F. S. 469.003 AND TO NOTIFY THE FLORIDA D. E. P. OF MY INTENT TO DEMOLISH / REMOVE ASBESTOS. IN ADDITION TO THE REQUIREMENTS OF THIS PERMIT APPLICATION, THERE MAY BE DEED RESTRICTIONS AND / OR ADDITIONAL RESTRICTIONS APPLICABLE TO THIS

PROPERTY THAT MAY BE FOUND IN THE PUBLIC RECORDS OF MONROE COUNTY AND THERE MAY BE ADDITIONAL PERMITS REQUIRED FROM OTHER GOVERNMENT ENTITIES SUCH AS AQUADUCT ATHORITY, FLORIDA DEP OR OTHER STATE AGENCIES; ARMY CORPS OF ENGINEERS OR OTHER FEDERAL AGENCIES.

FEDERAL LAW REQUIRES LEAD PAINT ABATEMENT PER THE STANDARDS OF THE USDEP ON STRUCTURES BUILT PRIOR TO 1978.

OFFICIAL USE ONLY BY PLANS EXAMINER OR CHIEF BUILDING OFFICIAL:				CBO OR PL. EXAM. APPROVAL:
HARC FEES:	BLDG. FEES:	FIRE MARSHAL FEE:	IMPACT FEES:	DATE:
			· · · · · · · · · · · · · · · · · · ·	

CITY OF KEY WEST CERTIFICATE OF APPROPRIATENESS APENDIX FOR DEMOLITIONS APPLICATION NUMBER H- - 7-03-003(



This document applies only to those properties located within the City of Key West Historic Zoning Districts, properties outside the historic zoning districts which are listed as contributing in the Historic Architectural Survey and or properties listed in the National Register of Historic Places.

Applications must meet or exceed the requirements outlined by the Secretary of the Interior's Standards for Rehabilitation and Guidelines for Rehabilitation and the Key West's Historic Architectural Guidelines. Once submitted, the application shall be reviewed by staff for completeness and scheduled for presentation to the Historic Architectural Review Commission for the next available meeting, unless the demolition request is for a *bona fide* Code Compliance case, in which case staff may review and approve the demolition request. **The applicant must be present at this meeting**. <u>Any person that makes</u> <u>changes to an approved Certificate of Appropriateness must submit a new application with such modifications</u>.

The filing of this application does not ensure approval as submitted. Applications that do not possess the required submittals or documentation will be considered incomplete and will not be reviewed for approval.

CRITERIA FOR DEMOLITIONS

Before any Certificate of Appropriateness may be issued for a demolition request, the Historic Architectural Review Commission must find that the following requirements are met (please review and comment on each criterion that applies);

- If the subject of the application is a contributing or historic building or structure, then it should not be demolished unless its condition is irrevocably compromised by extreme deterioration or it does not meet any of the following criteria:
 - (a) The existing condition of the building or structure is irrevocably compromised by extreme deterioration.

OR THAT THE BUILDING OR STRUCTURE;

(a) Embodies no distinctive characteristics of a type, period, or method of construction of aesthetic or historic significance in the city and is not a significant and distinguishable building entity whose components may lack individual distinction.

The proposed demolition is taking place on a CBS kitchen addition to the building, which was constructed circa 1960.

(b) Is not specifically associated with events that have made a significant contribution to local, state, or national history.

The kitchen addition is not specifically associated with any important events.

1|Page-HARC DEMO

- (c) Has no significant character, interest, or value as part of the development, heritage, or cultural characteristics of the city, state or nation, and is not associated with the life of a person significant in the past. The addition has no significant character.
- (d) Is not the site of a historic event with a significant effect upon society. The kitchen addition was not the site of a historic event. (e) Does not exemplify the cultural, political, economic, social, or historic heritage of the city. The kitchen addition does not exemplify the heritage of the City. (f) Does not portray the environment in an era of history characterized by a distinctive architectural style. The kitchen addition is not a distinct style. (g) If a part of or related to a square, park, or other distinctive area, nevertheless should not be developed or preserved according to a plan based on the area's historic, cultural, natural, or architectural motif. (h) Does not have a unique location or singular physical characteristic which represents an established and familiar visual feature of its neighborhood or of the city, and does not exemplify the best remaining architectural type in a neighborhood. (i) Has not yielded, and is not likely to yield, information important in history. The kitchen addition is not likely to yield any information important in history.

2

CITY OF KEY WEST CERTIFICATE OF APPROPRIATENESS APENDIX FOR DEMOLITIONS APPLICATION NUMBER H-17-09-003



(2) For a contributing historic or noncontributing building or structure, a complete construction plan for the site is approved by the Historic Architectural Review Commission.

(a) A complete construction plan for the site is included in this application

Yes Number of pages and date on plans 15 pages, dated 7/1/17. No Reason

The following criteria will also be reviewed by the Historic Architectural Review Commission for proposed demolitions. The Commission shall not issue a Certificate of Appropriateness that would result in the following conditions (please review and comment on each criterion that applies);

(1) Removing buildings or structures that are important in defining the overall historic character of a district or neighborhood so that the character is diminished.

The character of the neighborhood will not be diminished by removing a portion of the kitchen addition.

(2) Removing historic buildings or structures and thus destroying the historic relationship between buildings or structures and open space; and

AND

3

(3) Removing an historic building or structure in a complex; or removing a building facade; or removing a significant later addition that is important in defining the historic character of a site or the surrounding district or neighborhood.

The kitchen addition is not important in defining the historic character of the site.

(4) Removing buildings or structures that would otherwise qualify as contributing. The kitchen addition is not contributing.

3 | Page-HARC DEMO

Nothing in this application is intended to alter the authority of the Building Official to condemn for demolition dangerous buildings, as provided in Section 102-218 of the Land Development Regulations and Chapter 14 of the Code of Ordinances.

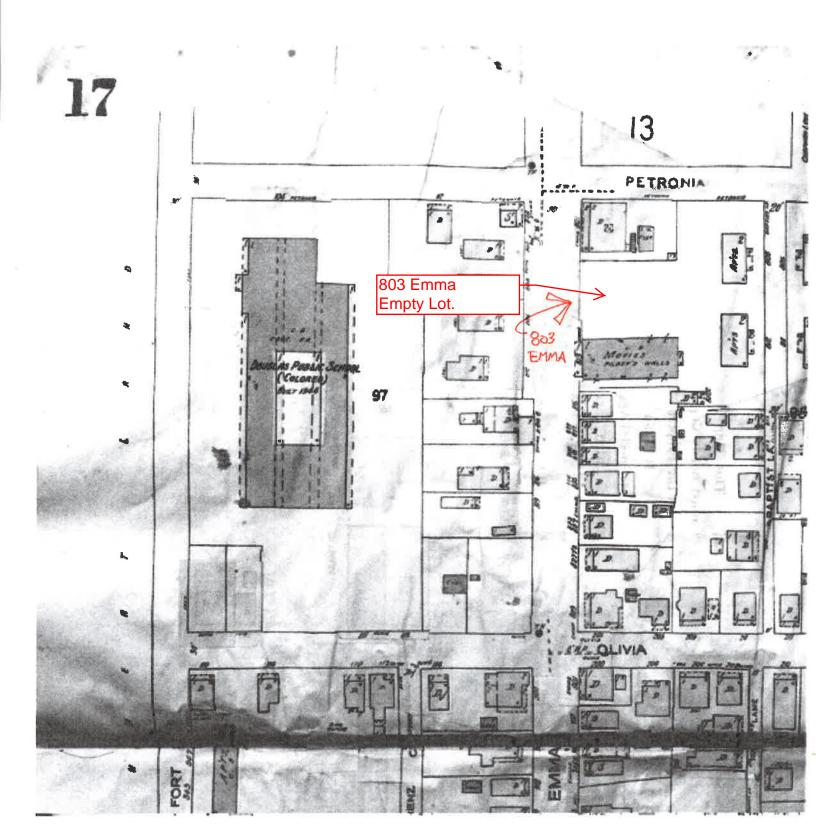
1

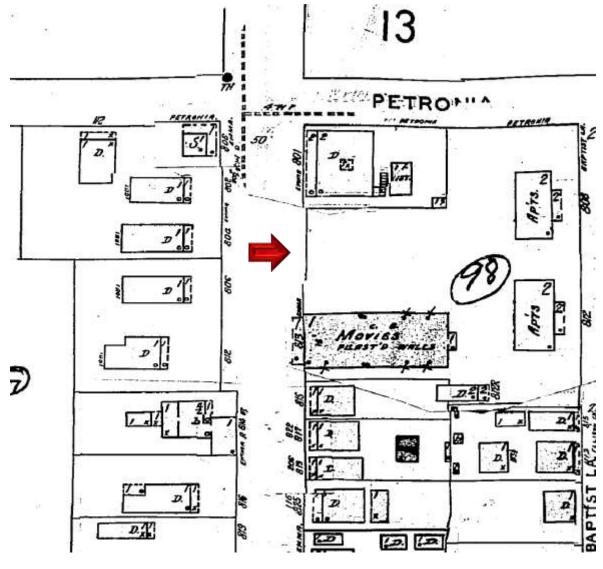
I hereby certify I am the owner of record and that the work shall conform to all applicable laws of this jurisdiction. By receiving a Certificate of Appropriateness, I realize that this project will require a Building Permit, approval **PRIOR** to proceeding with the work outlined above and that there will be a final inspection required under this application. I also understand that any changes to an approved Certificate of Appropriateness must be submitted for review.

PROPERTY OWNER'S SLOPETURE	Glenwood Lopez 7/7/201- DATE AND PRINT NAME: Commander 7/7/201-
	OFFICE USE ONLY JILDING DESCRIPTION:
	le Listed in the NRHP Year
Reviewed by Staff on Notice of hearing posted First reading meeting date Second Reading meeting date TWO YEAR EXPIRATION DATE	Staff Comments

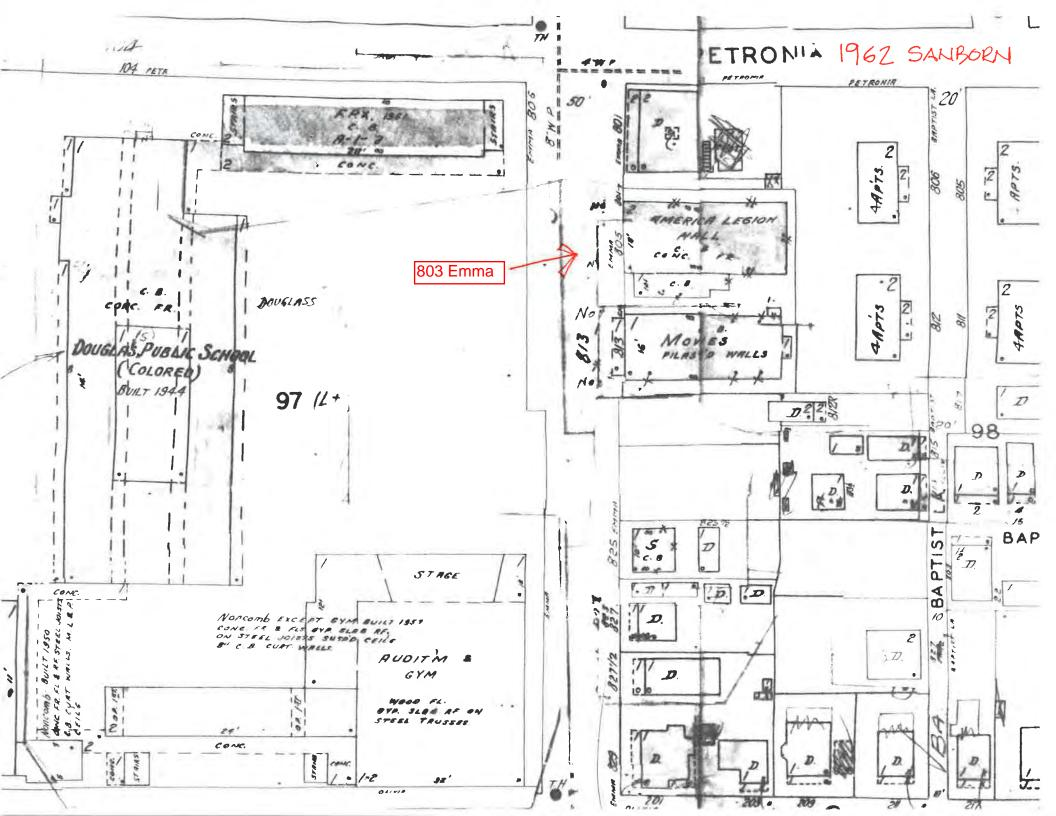
SANBORN MAPS

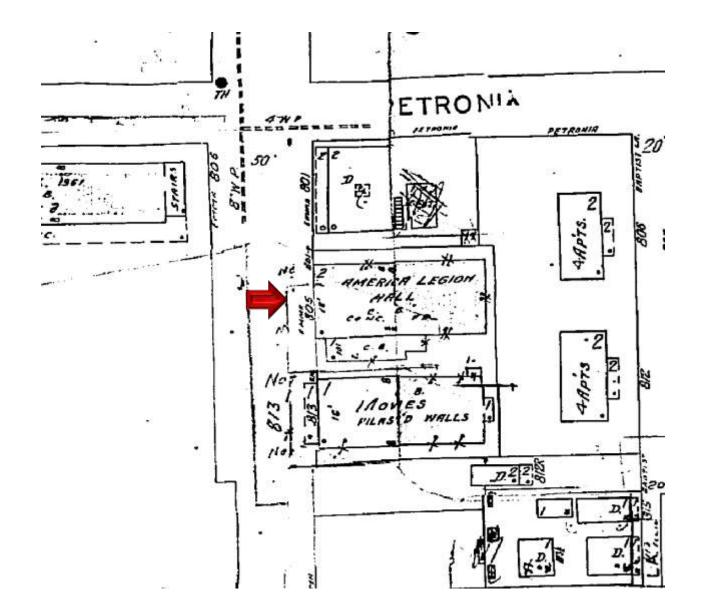
1948 SANBORN





1948 Sanborn Map





1962 Sanborn Map

PROJECT PHOTOS



Interior photograph circa 1960. Monroe County Library



VFW circa 1965. Monroe County Library

EXISTING CONDITIONS PHOTOS

HISTORIC PHOTOS



Front (Emma Street) façade. Addition at right side will be partially removed to provide ADA and emergency egress access to the building. The windows will be replaced with metal impact louvered units matching the historic windows.



Front (Emma Street) façade. The original glass block around the entry doors will be reconstructed. The historic entry door at left will be restored. The windows will be replaced with metal impact louvered units matching the historic windows.



The side (north) façade of the building. All of the windows will be replaced with metal impact louvered units matching the historic windows. Several historic window openings in this facade have been infilled with concrete. The openings will be uncovered and windows matching the historic configuration will be installed.



The rear (east) façade. The windows will be replaced with metal louvered impact units matching the historic windows.



Rear side of addition. This addition was built later, and contains an existing kitchen. Approximately 4 feet of the left side of this addition will be removed to provide ADA and emergency egress access to the building. The windows will be replaced with metal louvered impact units matching the historic windows.



General view of addition at right side of building. This addition was built later, and contains an existing kitchen. Approximately 4 feet of the right side of this addition will be removed to provide ADA and emergency egress access to the building.



General view of interior of building, looking east towards the stage. The historic Cuban tile flooring will be restored. The historic trusses will be sealed. The historic balconies will be repaired, and metal mesh panels will be added behind them to provide guardrail protection required by the FBC. All of the structural

upgrades to the trusses and spalling repair was completed in 2013.



General view of historic stage. The Cuban tile flooring will be restored. Walls will be painted, and the trusses will be cleaned and sealed. The large A/C units at left and right will be removed. This stage has hosted entertainers such as KC and the Sunshine Band and James Brown.



General view of the mezzanine at the south side of the building. The windows will be replaced with metal louvered impact units matching the historic windows. The historic balconies will be repaired, and metal mesh panels will be added behind them to provide guardrail protection required by the FBC. The wood flooring will be repaired and painted.



General interior view of kitchen addition at south side of building. Approximately 4 feet of the left side of this addition will be removed to provide ADA and emergency egress access to the building.



General view of existing bar. The bar will be cleaned, repaired and painted. The Cuban tile flooring will be restored. This bar was constructed in the 1990s, and replaced the historic horseshoe-shaped bar, which can be seen in historic photos. The profile of this bar can still be seen in the floor. The horseshoe bar will be reconstructed at a later date.

HISTORIC PHOTOS



This 1965 photo building shows the original configuration of the building. The glass block trim around the entries will be restored. All of the windows will be replaced with units matching this configuration.



Interior view of building, looking towards stage. this photo was taken circa early 1950s.



The original horseshoe-shaped bar is seen in this photo, date unknown. The bar is topped with broken Cuban tile set in mortar. The bar will be reconstructed when funds allow.



This view of the main hall is taken from the stage, circa early 1960s.



Members of both the VFW Post 6021 and the American Legion Post 168 line up in this photo, taken on the stage. Date unknown.

ADJACENT BUILDINGS

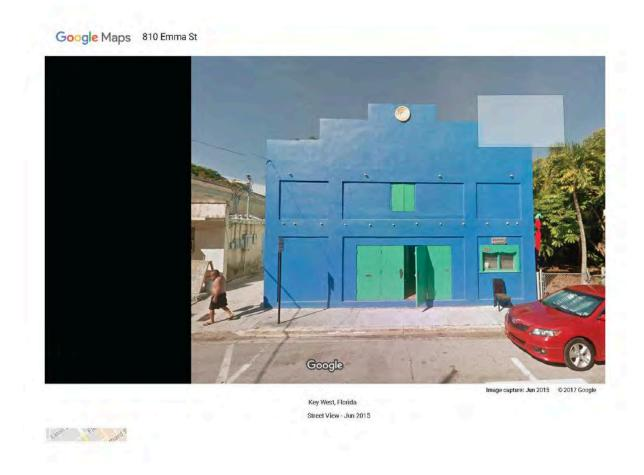
Google Maps 786 Emma St



Street View - Jun 2015

Adjacent building, north side. 801 Emma St.

Entron Fix mards



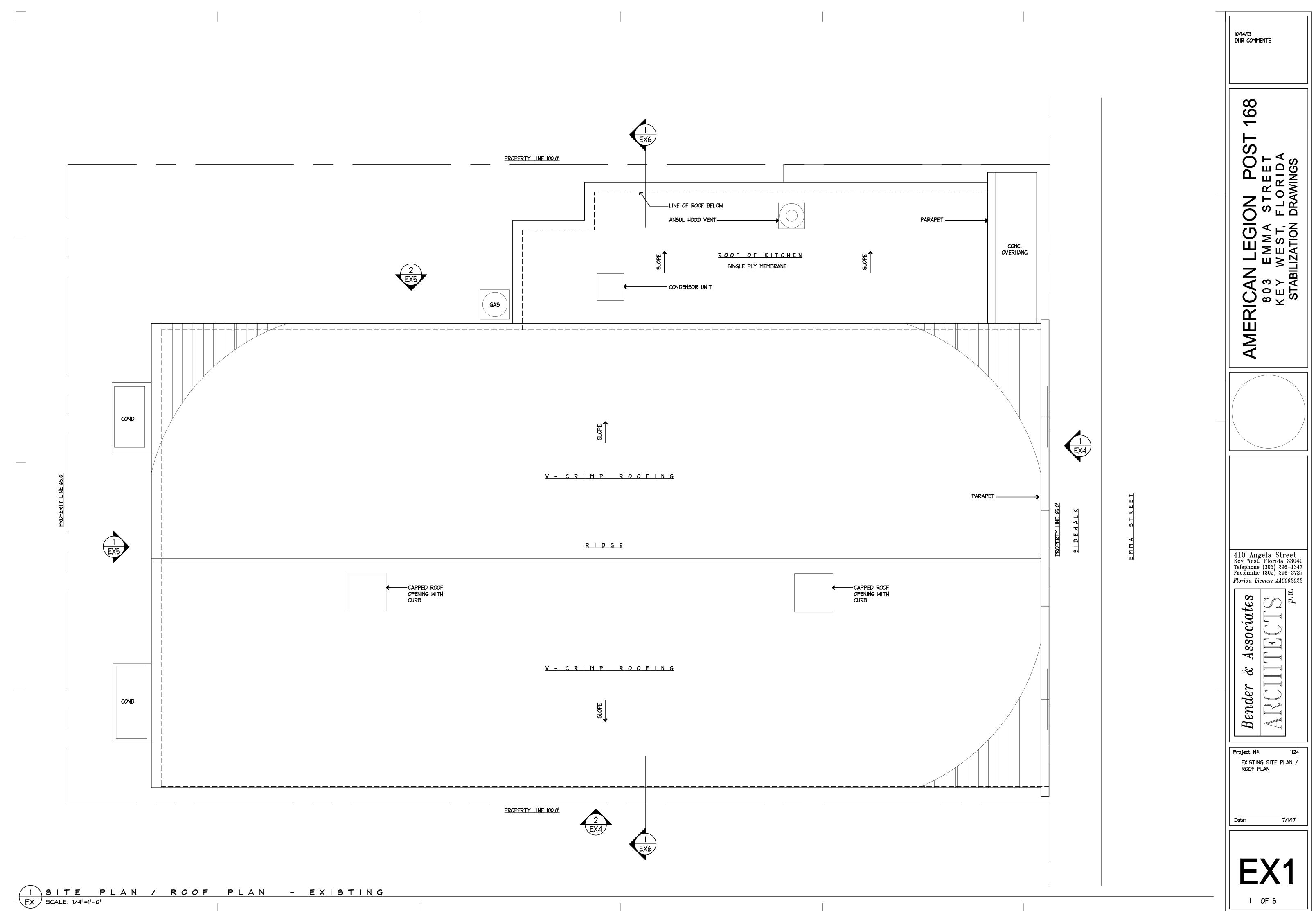
Adjacent building, south side. 810 Emma St.

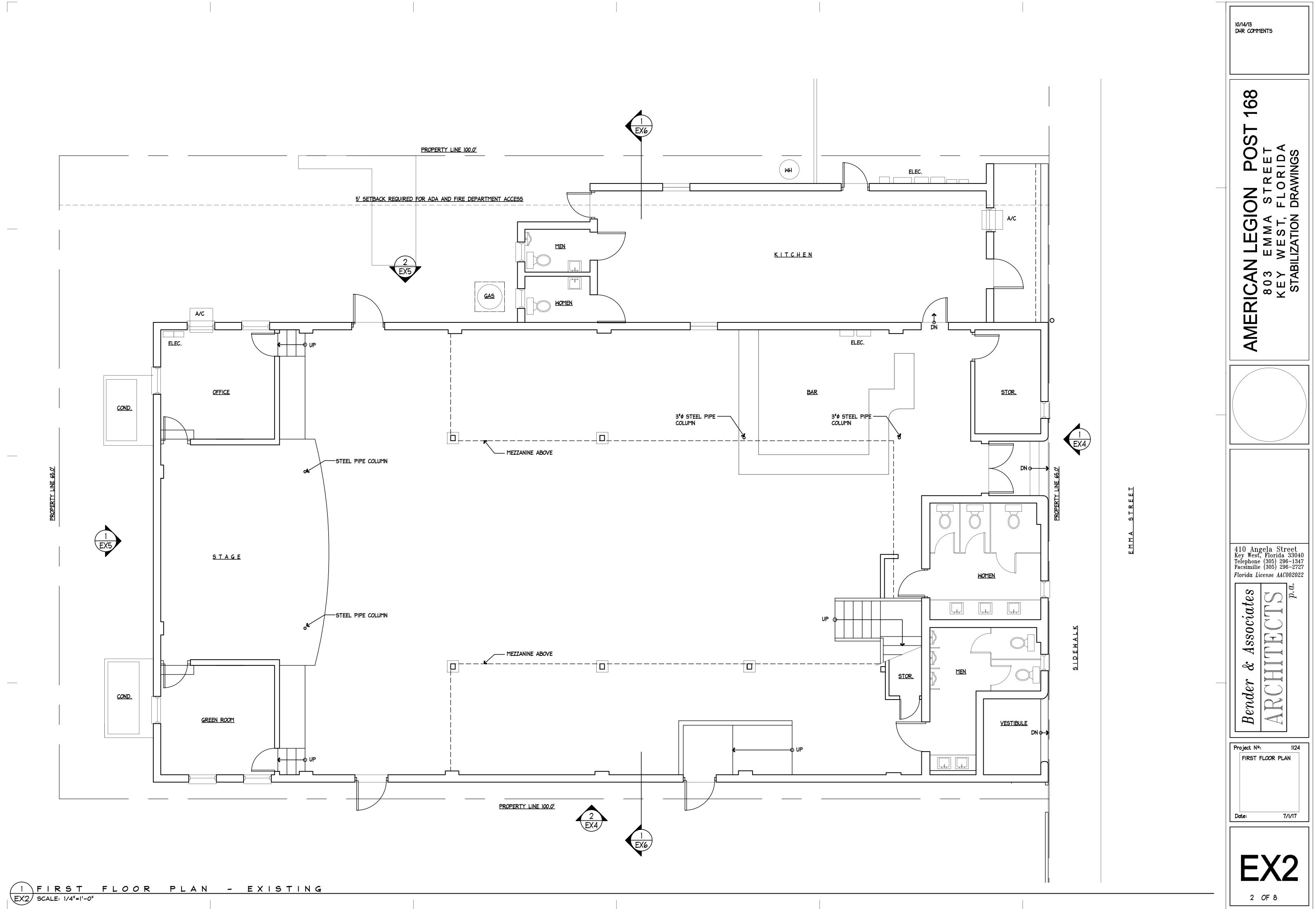


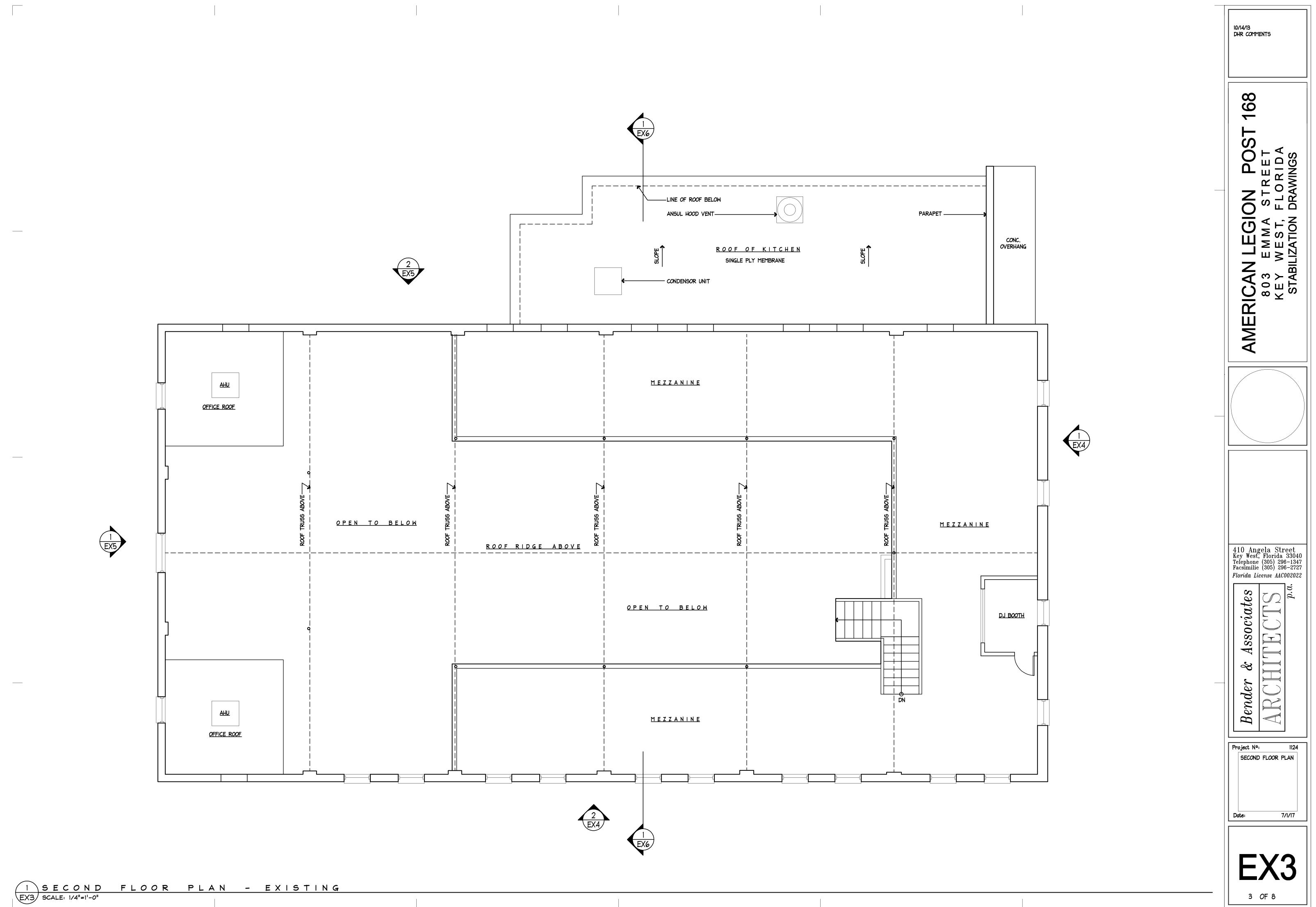


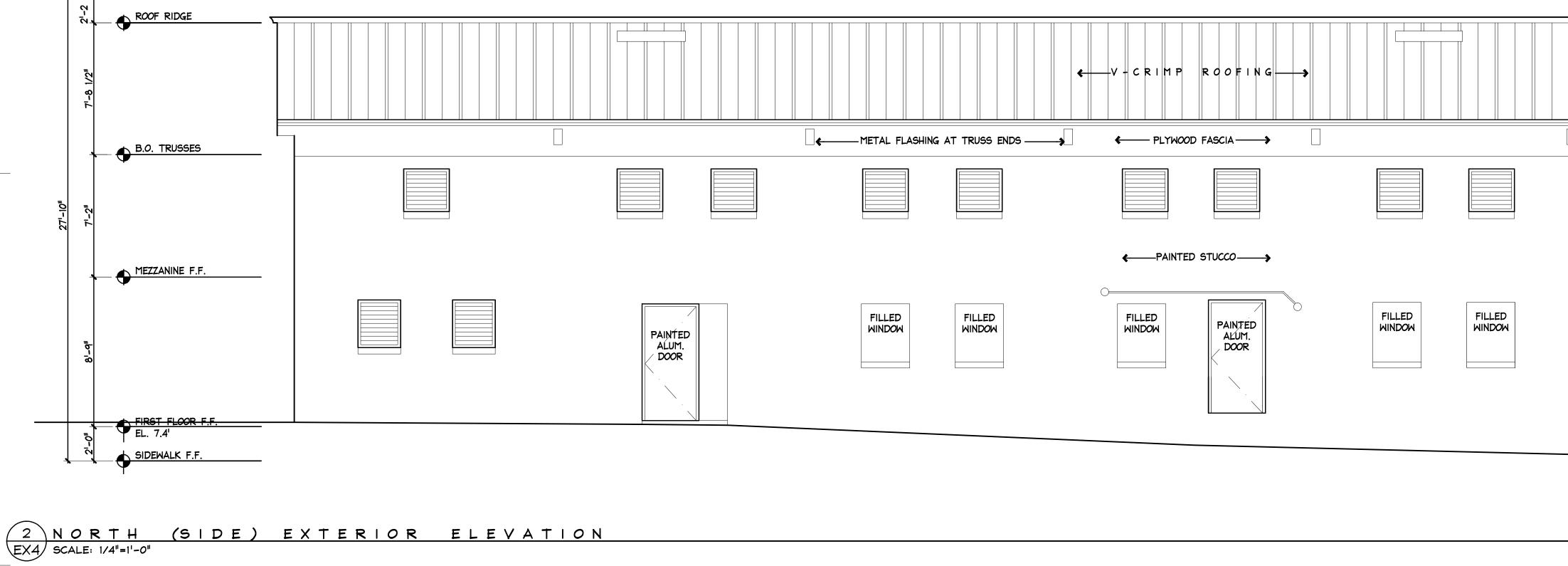


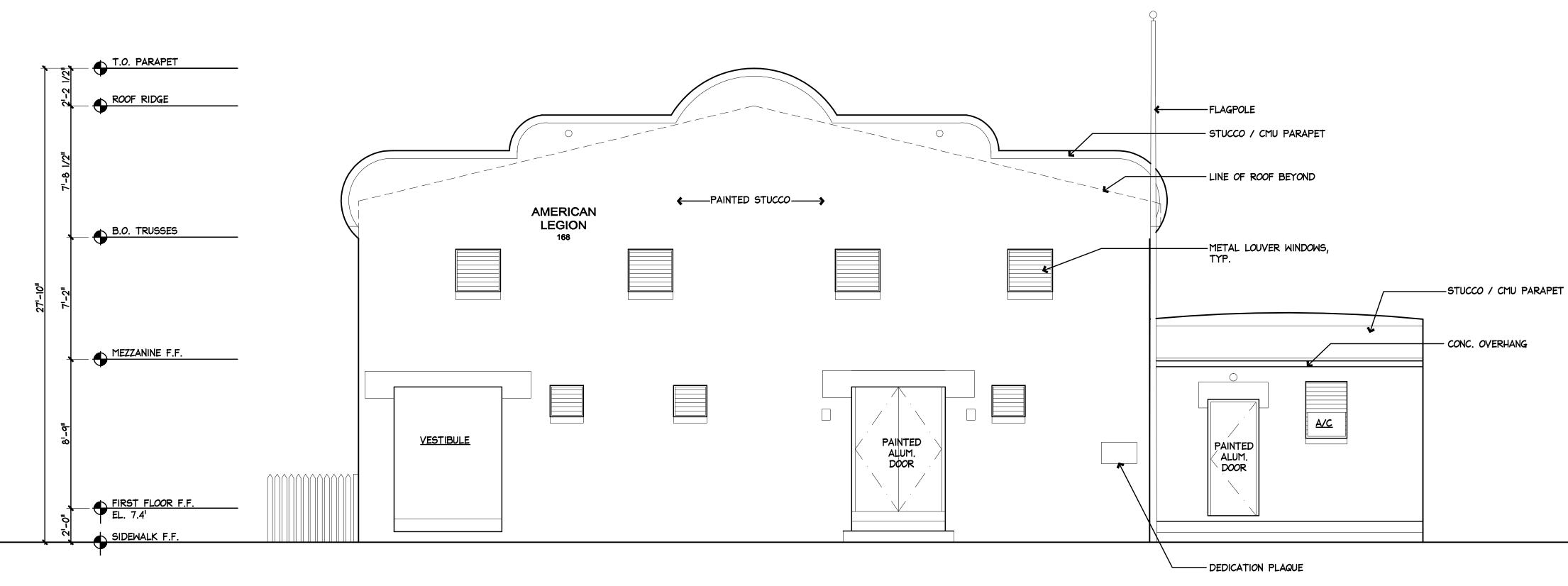
PROPOSED DESIGN





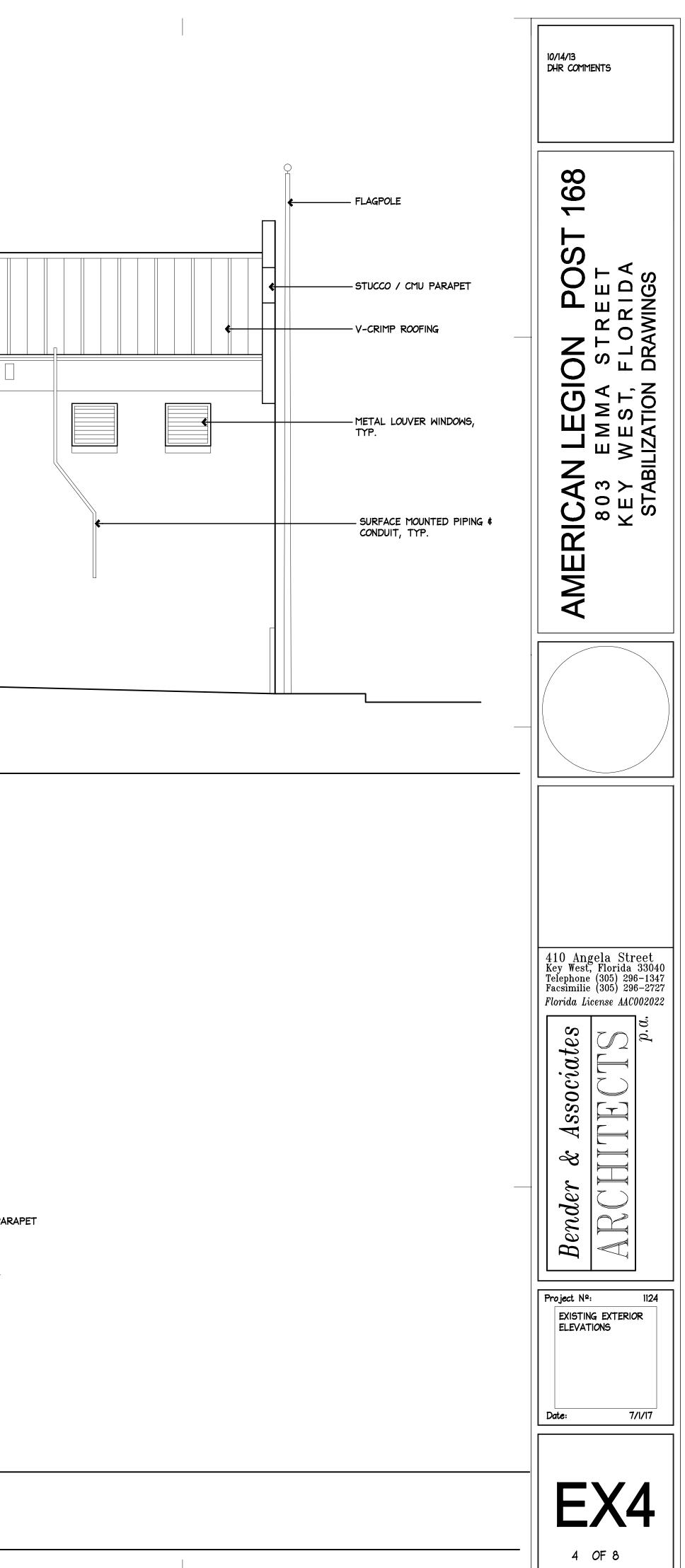


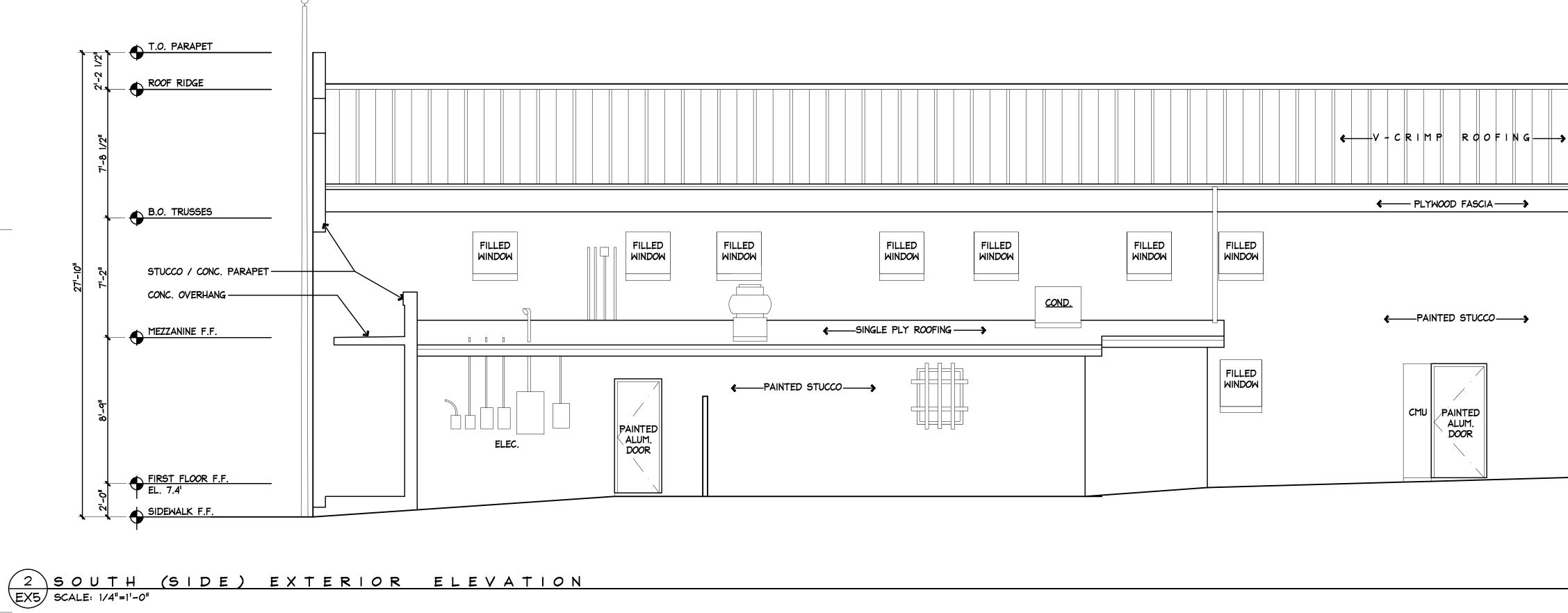


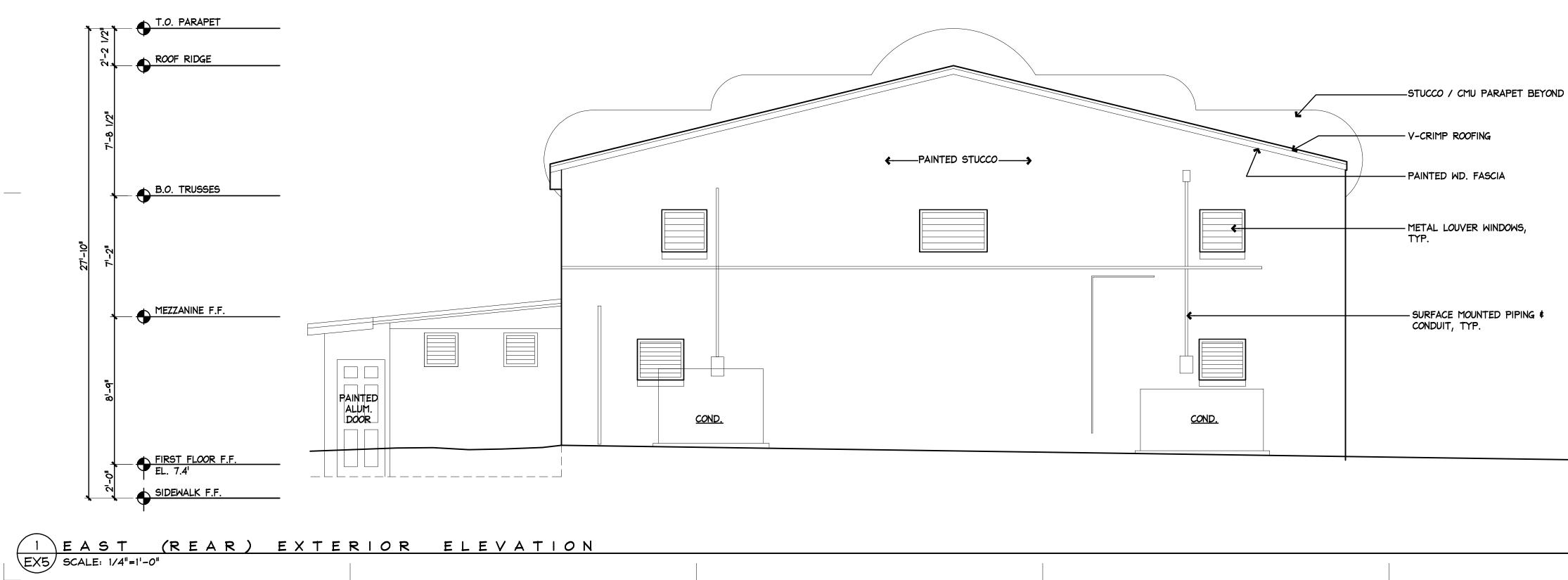


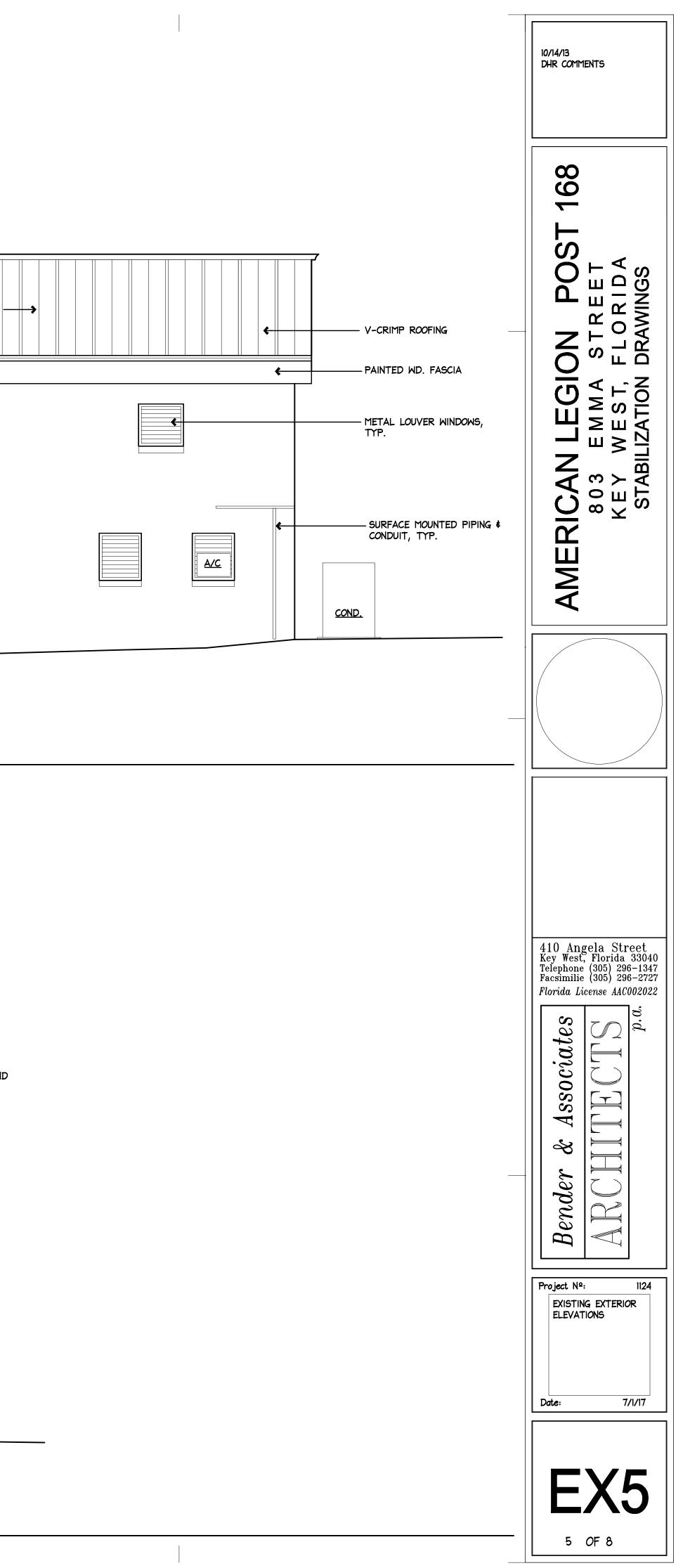
1 WEST (FRONT) EXTERIOR ELEVATION EX4 SCALE: 1/4"=1'-0"

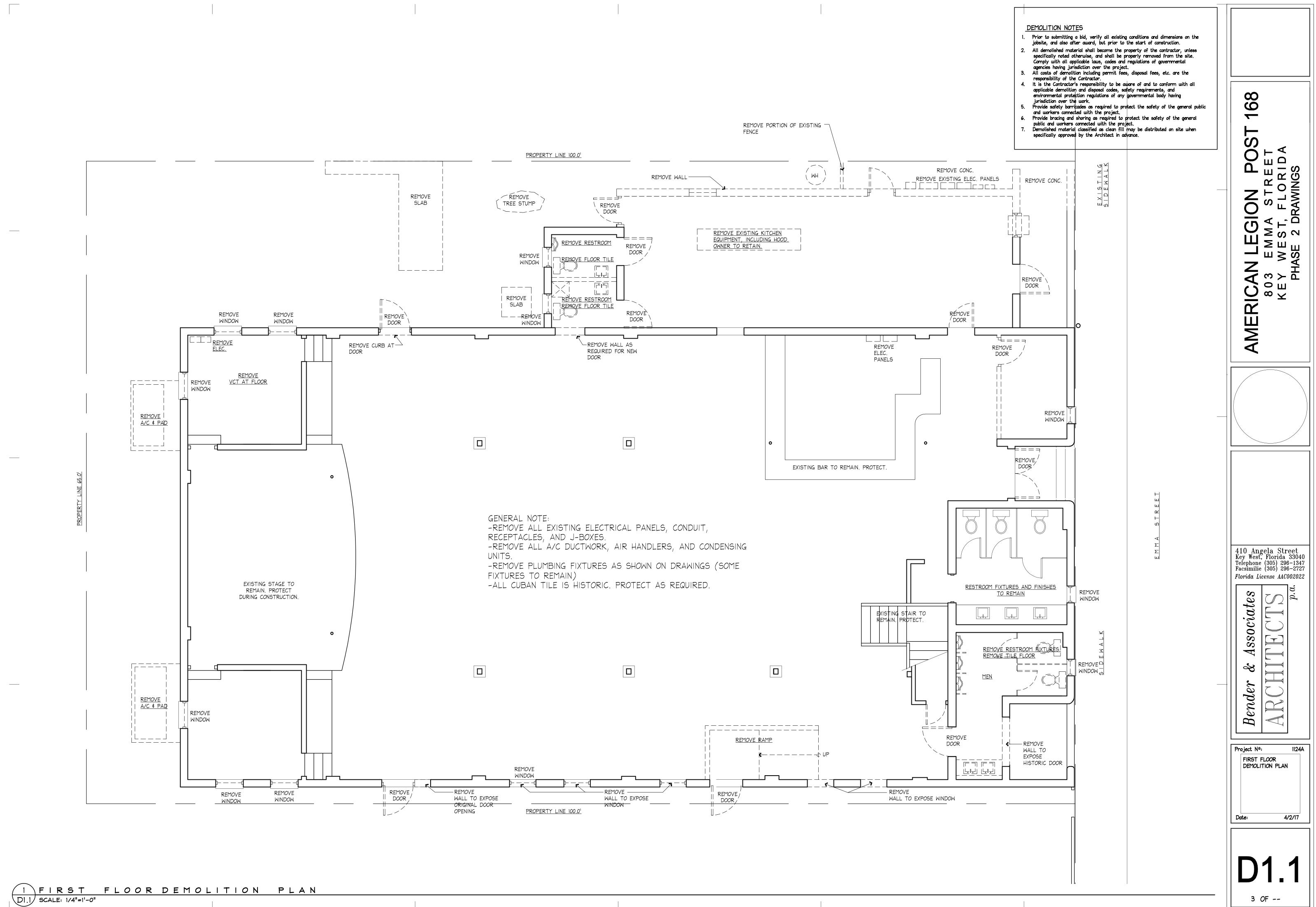
12

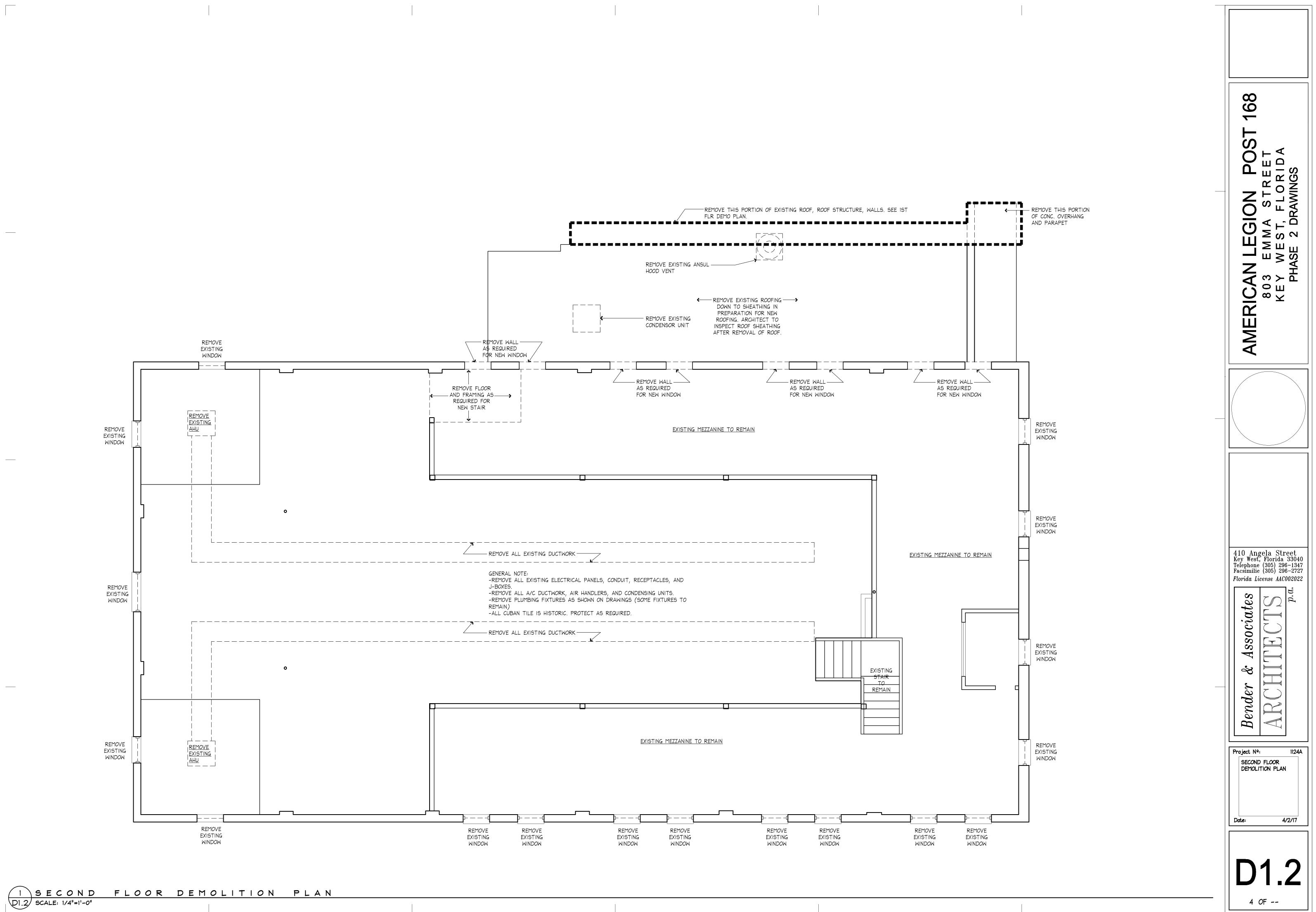


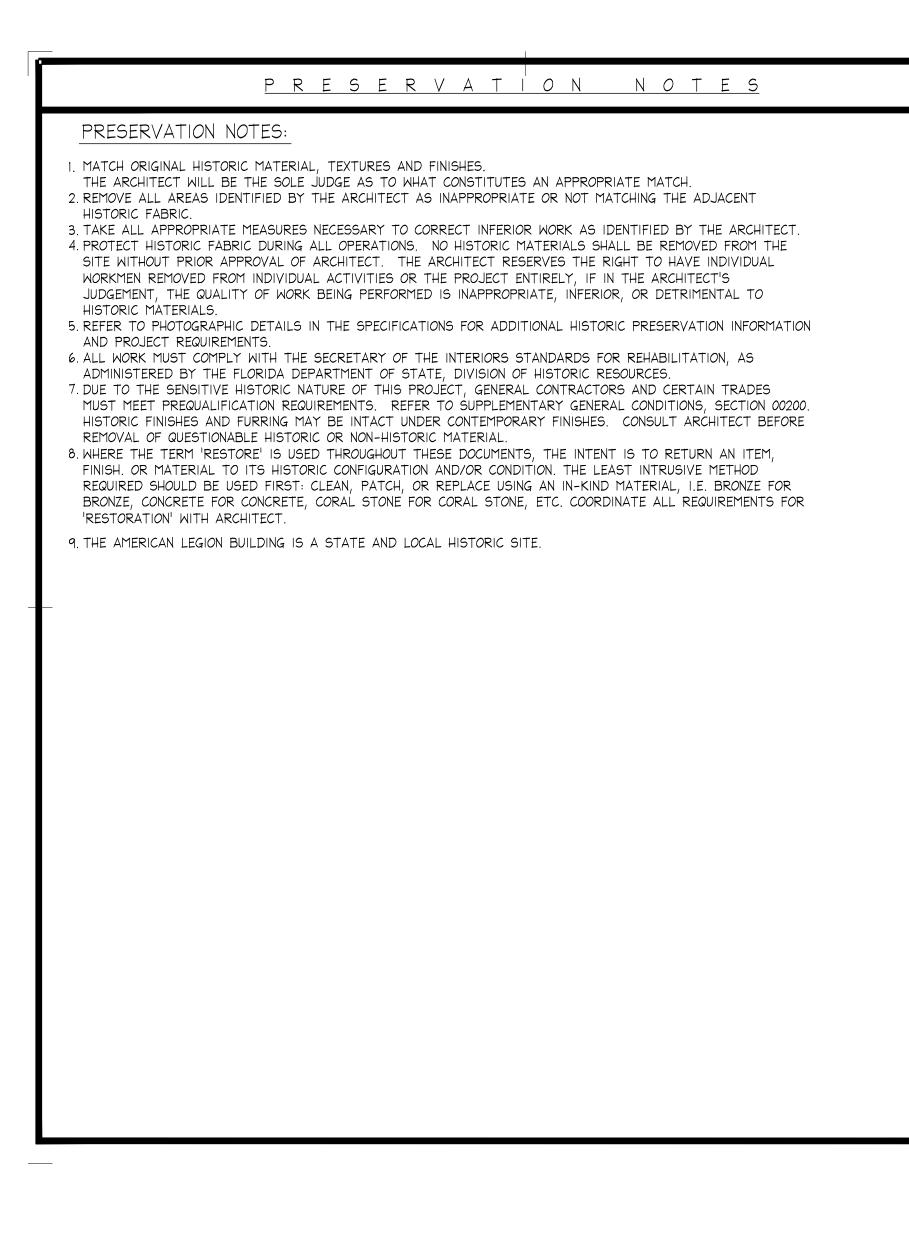












LEGAL DESCRIPTION:	And And All that certain piece or parcel of land in Tract Three (3) on the Island of Key West, which is described in a Diagram of part of the solid Tract Three (3), made by L. Windsor Smith, recorded in Deed Book Te. Page 72. Monroe County, Flarida, Records, known as part of Lats One (1) and Five (50, beginning at a point on Emma Street on Hundred Eight (108) feet in a Southeasterly direction from the course of Fifthern (15) feet thence at right angles in a Northeasterly direction Right angles in a Southeasterly direction One Hundred (100) feet thene at right angles in a Northeasterly direction Right angles in a Southeasterly direction Right angles in a Northeasterly direction Right angles in a Southeasterly direction Right angles in a Northeasterly direction Right angles in a Southeasterly direction Right angles in a Northeasterly direction Right angles in a Northeasterly direction Right angles in a Southeasterly direction Right angles in a Northeasterly direction Right angles in a Southeasterly direction Right angles in a Northeasterly direction Right angles and Right angles in Northeasterly direction Right angles in a Northeasterly dire	And All that certain piece or parcel of land in Tract Three (3) on the Island of Key West, which is described in a Diagram of part of the soid Tract Three (3) on the Island of Key West, which is described in a Diagram of part of the soid Tract Three (3) on the Island of Key West, which is described in a Diagram of part of the soid Tract Three (3) on the Island of Key West, which is described in a Diagram of part of the soid Tract Three (3) on the Island of Key West, which is described in a Diagram of part of the soid Tract Three (3) on the Island of Key West, which is described in a Diagram of part of the soid Tract Three (3) on the Island of Key West, which is described in a Diagram of part of the soid Tract Three (3) on the Island of Key West, which is described in a Diagram of part of the soid Tract Three (3) on the Island of Key West, which is described in a Diagram of part of the soid Tract Three (3) on the Island of Key West, which is described in a Diagram of part of the soid Tract Three (3) on the Island of Key West, which is described in a Diagram of part of the soid Tract Three (3) on the Island of Key West, which is described in a Diagram of part of the soid Tract Three (3) on the Island of Key West, which is described in a Diagram of part of the soid Tract Three (3) on the Island of Key West, which is described in a Diagram of part of the soid Tract Three (3) on the Island of Key West, which is described and the three of the part of the soid Tract Three (3) on the Island of Key West, which is the three of the other of the three of the part of the three of the part of the soid Tract Three (3) on the Island of Key West, which is the three of the three of the part of the three of the part of the three of the part of the soid Tract Three (3) on the Island of Key West, which is the three of the	And And And Ail that certain piece or parcel of land in Tract Three (3) on the Island of Key West, which is described in a Diagram of part of the soid Tract Three (30, made by L. Windows The Provide State (50, beginning at a paint on Emmo Street Cone Hundred Epht (168) feat in a Southeastery direction of Even Southeastery direction Three (15), near Cont, Recreated Epht (168) feat in a Southeastery direction on Emmo Street. Southeastery direction Three (16) feat in Southeastery direction on Emmo Street. Southeastery direction Three (16) feat in Southeastery direction on Emmo Street. Southeastery direction Three (16) feat in Southeastery direction on Emmo Street. Southeastery direction Three (16) feat in Southeastery direction on Emmo Street. Southeastery direction Three (16) feat in Southeastery direction on Emmo Street. Southeastery direction Three (16) feat in Southeastery direction on Emmo Street. Southeastery direction Three (16) feat in Southeastery direction on Emmo Street. Southeastery direction Three (16) feat in Southeastery direction on Emmo Street. Southeastery direction Three (16) feat in Southeastery direction on Emmo Street. Southeastery direction Three (16) feat in Southeastery direction on Emmo Street. Southeastery direction Three (16) feat in Southeastery direction on Emmo Street. Southeastery direction Three (16) feat in Southeastery direction on Emmo Street. Southeastery direction Street Bios Stacco Covies Covies Covie	And All that certain piece or parcel of land in Tract Three (3) on the Island of Key West, which is described in a Diagram of part of the soid Tract Three (3) on the Island of Key West, which is described in a Diagram of part of the soid Tract Three (3), made by L Windsor Smith, recorded in Decombo of the City of Key West. Subtecatery, direction Fifteen (15) feet: there out right angles in a Northeastery direction One Hundred (100) feet: there a tripht angles in a Northeastery direction One Hundred (100) feet: there a tripht angles in a Northeastery direction One Hundred (100) feet: there a tripht angles in a Northeastery direction One Hundred (100) feet: there a tripht angles in a Northeastery direction One Hundred (100) feet: there a tripht angles in a Northeastery direction One Hundred (100) feet: there a tripht angles in a Northeastery direction One Hundred (100) feet: there a tripht angles in a Northeastery direction One Hundred (100) feet: there a tripht angles in a Northeastery direction One Hundred (100) feet: there a tripht angles in a Northeastery direction One Hundred (100) feet: there a tripht angles in a Northeastery direction One Hundred (100) feet: there a tripht angles in a Northeastery direction One Hundred (100) feet: there a tripht angles in a Northeastery direction One Hundred (100) feet: there a tripht angles in a Northeastery direction One Hundred (100) feet: there a tripht angles in a Northeastery direction One Hundred (100) feet: there a tripht angles in A Northeastery direction One Hundred (100) feet: there a tripht angles in A Northeastery Minimum Minimum	And Al the certain piece or parcel of land in Tract Three (3) on the Island of Key West, which is described in 0 Diagram of part of the sold Tract Three (30, made by L Windsor Smith, recorded in Deed Bock TE. Page 72. Wonree Courtly, Florida, Records Excel (30, beginning of a point on Ermon Street One Hundred Explic (108) feet in a Southeastery direction There (13) feet thence at right ongles in a Southeastery direction There (15) feet; thence at right ongles in a Southeastery direction There (16) feet; thence at right ongles in a Southeastery direction There (16) feet; thence at right ongles in a Southeastery direction There (16) feet; thence at right ongles in a Southeastery direction There (16) feet; thence at right ongles in a Southeastery direction There (16) feet; thence at right ongles in a Southeastery direction There (15) feet; thence at right ongles in a Southeastery direction There (15) feet; thence at right ongles in a Southeastery direction There (15) feet; thence at right ongles in a Southeastery direction There (15) feet; thence at right ongles in a Southeastery direction There (15) feet; thence at right ongles in a Southeastery direction There (15) feet; thence at right ongles in a Southeastery direction There (15) feet; thence at right ongles in a Southeastery direction There (15) feet; thence at right ongles in a Southeastery direction There (15) feet; thence at right ongles in a Southeastery direction There (15) feet; thence at right ongles in a Southeastery direction There (15) feet; thence at right ongles in a Southeastery direction There (15) feet; thence at right ongles in a Southeastery direction There (15) feet; thence at right ongles in a Southeastery direction There (15) feet; thence at right ongles in a Southeastery direction There (15) feet; thence at right PLS. No. 1987 Proceeding description There (15) feet; thence at right PLS. No. 1987 There or a NACKA Integet PLS. No. 1987 There or a NACKA Integet PLS. No. 1987 Proceeding description There (15) feet; thence at right PLS						
Southeasterly direction Fifteen (15) feet; thence at right angles in a Northwesterly direction One Hundred (100) feet; thence at right angles in a Northwesterly direction Fifteen (15) feet; thence at right angles in a Southwesterly direction One Hundred (100) feet to the place of beginning on Emma Street. SURVEYOR'S NOTES: Not harrow based on assumed median \$\stress{2}\$ denotes existing elevation Elevations based on N.G.V.D. 1929 Datum Bench Mark No.: Basic Elevation: 14.324 Honumentation: Partly Balcony	Southeasterly direction Fifteen (15) feet; thence at right angles in a Northeasterly direction Dree Hundred (100) feet; thence at right angles in a Northwesterly direction Fifteen (15) feet; thence at right angles in a Southwesterly direction One Hundred (100) feet to the place of beginning on Emma Street. SURVEYOR'S NOTES: North arrow based on assumed median Wonumentation: North arrow based on assumed median	Surverserve direction Fifteen (15) feet; thence at right angles in a Northwesterly direction Fifteen (15) feet; thence at right angles in a Northwesterly direction Fifteen (15) feet; thence at right angles in a Southwesterly direction One Hundred (100) feet to the place of beginning on Emma Street.	Survey of the contrer of Emilia and Petronia Street, and running there only Emilia Street in a southwesteriy direction Fifteen (15) feet; thence at right angles in a Northwesterly direction Fifteen (15) feet; thence at right angles in a Southwesterly direction One Hundred (100) feet to the place of beginning on Emma Street. SURVEYOR'S NOTES: North arrow based on assumed median 9 est 1/2" inco Pipe, PLS. No. 2749 4 Found P.K. Nail, P.LS. No. 1537 Elevations based on ASUL 1929 Datum Bench Mark No: Besic Elevation: B.K. = Not b Scole SURVEY State of Commercial Concrete Block Stucco and the elevation of the onder Mark Street in a street, Key West, FL 33040 P.G.C. = Not of Constituer Field Work performed on: 7/13/16 Certification: 7/13/16 Certification: 7/13/16 Certification: 7/13/16 Certification: 14.32.027, and the American Land Title Association, and that there are no visible encroachments unless shown hereon. BUNDARY SURVEY Inter a monoy will be encroachments unless shown hereon. BUNDARY SURVEY Is true and correct to the best of my knowledge and belief; that it meets the minimum technical standards adopted by the Florido Board of Land Title Association, and that there are no visible encroachments unless shown hereon. BUNDARY SURVEY Serie: 1"=20' Ref., Florid State No. 2001 BUNDARY SURVEY BUNDARY SU	Southeastery direction Fifteen (15) feet; thence at right angles in a Northwesterly direction One Hundred (100) feet; thence at right angles in a Northwesterly direction Fifteen (15) feet; thence at right angles in a Southwesterly direction One Hundred (100) feet to the place of beginning on Emma Street. SURVEYOR'S NOTES: North arrow based on assumed median Surveyor's based on assumed median Surveyor's based on assumed median Surveyor's NOTES: SURVEYOR'S NOTES: North arrow based on assumed median Surveyor's based on assumed median Field Work performed on: 14.324 HEREBY CERTIFY that the dtached BOUNDARY SURVEY I HEREBY CERTIFY that the dtached BOUNDARY SURVEY I HEREBY CERTIFY that the dtached Freeder and correct to the best of my knowledge and belief; that it meets the minimum technical standard's dopted by the Florid Board of Land Surveyors, Chapter 5J=77, Florid a Statute Section 472.027, and the American Land Title Association, and that there are no visible encroachments unless shown hereon. FREDERICK H: HILDEBRANDT Professional Land Surveyor & Mapper No. 2749 Professional Land Surveyor A Mapper No. 2749 Professional Land Surveyor A Mapper No. 2749	Tord the stering of returning on Performa Streets, and running there a long Enhand Street in a southerstery direction Dre Southesstering direction Fitteen (15) feet; thence at right angles in a Northwesterly direction Fitteen (15) feet; thence at right angles in a Southwesterly direction One Hundred (100) feet to the place of beginning on Emma Street. SURVEYOR'S NOTES: Mounmentation: Ø = est 1/2" from Fipe, PLS. No. 2749 Ø = est 1/2" from Fipe, PLS. No. 1537 Bendlems board on MSUND 1530 bitm Ø = order few of the MSUND 1530 bitm Ø = order few of the MSUND 1530 bitm Ø = order few of the MSUND 1530 bitm Ø = order few of the MSUND 1530 bitm Ø = order few of the MSUND 1530 bitm Ø = order few of the MSUND 1530 bitm Ø = order few of the MSUND 1530 bitm Ø = order few of the MSUND 1530 bitm Ø = order few of the MSUND 1530 bitm Ø = order few of the MSUND 1530 bitm Ø = order few of the MSUND 1530 bitm Ø = order few of the MSUND 1530 bitm Ø = order few of the MSUND 1530 bitm Ø = order few of the MSUND 1530 bitm Ø = order few of the MSUND 1530 bitm 1530 bitm 1540 bitm 1550 bi	And All that certain piece or parcel of described in a Diagram of part o	f land in Tract Three (3) on the f the said Tract Three (30, ma	Baptist Lane Baptist Lane Emma Street LOCATION MAP A portion of the City of Key West e Island of Key West, which is de by L. Windsor Smith, recorded		11114/1-1-111 [0 8.7']]]]	shed
	Sty. = Story o/h = Overhead N.T.S. = Not to Scale R/W = Right-of-Way u/g = Underground Elev. = Elevetion fd. = Found F.E. = Finish Floor Elevation B.M. = Bench Mark p. = Plat I.P. = Iron Pipe C.B.S.= Concrete Block Stucco m. = Measured I.B. = Iron Bar P.O.E. = Point of Commence wd. = Wood P.O.E. = Point of Beginning w.m. = Water Meter Bol. = Balcony P.I. = Planter A/C = Air Conditioner Field Work performed on: 7/13/16 CERTIFICATION: EDUNDARY, SUBVEY	Sty. = Story o/h = Overhead U/g = Underground U/g = Underground U/g = Underground Elev. E Elev.	Sty, = Stary 0/h = Overhead u/g = Underground Elev. = Elev. Elev.tion B.M. Bench Mark C.B.S. = Concrete Elev. = Elev.totion B.M. Bench Mark C.B.S. = Concrete Block Stucco covid. = Covered U.B. = Iron Bor P.O.C. = Point of Beginning w.m. = Water Meter Bench Mark C.B.S. = Concrete Block Stucco covid. = Covered C.B.S. = Concrete Block Stucco C	Sty. = Story with a Overhead with a Store and the Store Store and the St	Sky = Stary of h = Overhead NT.S.= Not is Scale R/W = Right-of-Way F.F. = Finish Floor Elevation P. = Elevation P. = Finish Floor Elevation P. = Elevation B. = Bench Mark C.B.S. = Concrete Block Stucco cov'd. = Covered C.B.S. = Concrete Block Stucco cov'd. = Covered C.B.S. = Concrete Block Stucco cov'd. = Covered C.B.S. = Concrete Block Stucco cov'd. = Covered C.C. = Point of Commence wd. = Wood P.O.S. = Point of Beginneg w.m. = Wooth Meter P.B. = Plat Block P.I. = Floride A/C = Air Conditioner Field Work performed on: 7/13/16 <u>CERTIFICATION:</u> I HEREBY CERTIFY that the attached BOUNDARY SURVEY is true and correct to the best of my knowledge and belief; that it meets the minimum technical statute Section 472.027, and the American Land Title Association, and that there are no visible encroachments unless shown hereon. FREDERICK H: HILDEBRANDT Professional Land Surveyor & Mapper No. 2749 Professional Land Surveyor & Mapper No. 2749 Professional Engineer No. 36810 State of Florida	Deed Book "E:, Page 72, Monroe (50, beginning at a point on Emm from the corner of Emma and Pe Southeasterly direction Fifteen (15 Hundred (100) feet; thence at rig right angles in a Southwesterly di Street. SURVEYOR'S NOTES: North arrow based on assumed median & denotes existing elevation Elevations based on N.G.V.D. 1929 Datum Bench Mark No.: Basic Elevation: 14.324	County, Florida, Records, known na Street One Hundred Eight (1 stronia Streets, and running the) feet; thence at right angles in ht angles in a Northwesterly dir rection One Hundred (100) feet Monumentation:) = set 1/2" Iron Pipe, P.L.S. No. 2749	a as part of Lots One (1) and Fiv 108) feet in a Southeasterly direct ince along Emma Street in a n a Northeasterly direction One rection Fifteen (15) feet; thence a	at hma	2 Story Fram Apartments No. 801 F.FL. 8.62	

EXISTING SURVEY A1.0 SCALE: N.T.S.

THE SECRETERY OF INTERIOR STANDARDS FOR REHABILITATION:

(a) The following Standards for Rehabilitation are the criteria used to determine if a rehabilitation project qualifies as a certified rehabilitation. The intent of the Standards is to assist the long-term preservation of a property's significance through the preservation of historic materials and features. The Standards pertain to historic buildings of all materials, construction types, sizes, and occupancy and encompass the exterior and the interior of historic buildings. The Standards also encompass related landscape features and the building's site and environment, as well as attached, adjacent, or related new construction. To be certified, a rehabilitation project must be determined by the Secretary to be consistent with the historic character of the structure(s) and, where applicable, the district in which it is located. (b) The following Standards are to be applied to specific rehabilitation projects in a reasonable manner, taking into

consideration economic and technical feasibility. (The application of these Standards to rehabilitation projects is to be the same as under the previous version so that a project previously acceptable would continue to be acceptable under these Standards.)

(1) A property shall be used for its historic purpose or be placed in a new use that requires minimal change to the defining characteristics of the building and its site and environment.

(2) The historic character of a property shall be retained and preserved. The removal of historic materials or alteration of features and spaces that characterize a property shall be avoided.

(3) Each property shall be recognized as a physical record of its time, place, and use. Changes that create a false sense of historical development, such as adding conjectural features or architectural elements from other buildings, shall not be undertaken.

(4) Most properties change over time; those changes that have acquired historic significance in their own right shall be retained and preserved.

(5) Distinctive features, finishes, and construction techniques or examples of craftsmanship that characterize a historic property shall be preserved.

(6) Deteriorated historic features shall be repaired rather than replaced. Where the severity of deterioration requires replacement of a distinctive feature, the new feature shall match the old in design, color, texture, and other visual qualities and, where possible, materials. Replacement of missing features shall be substantiated by documentary, physical, or pictorial evidence.

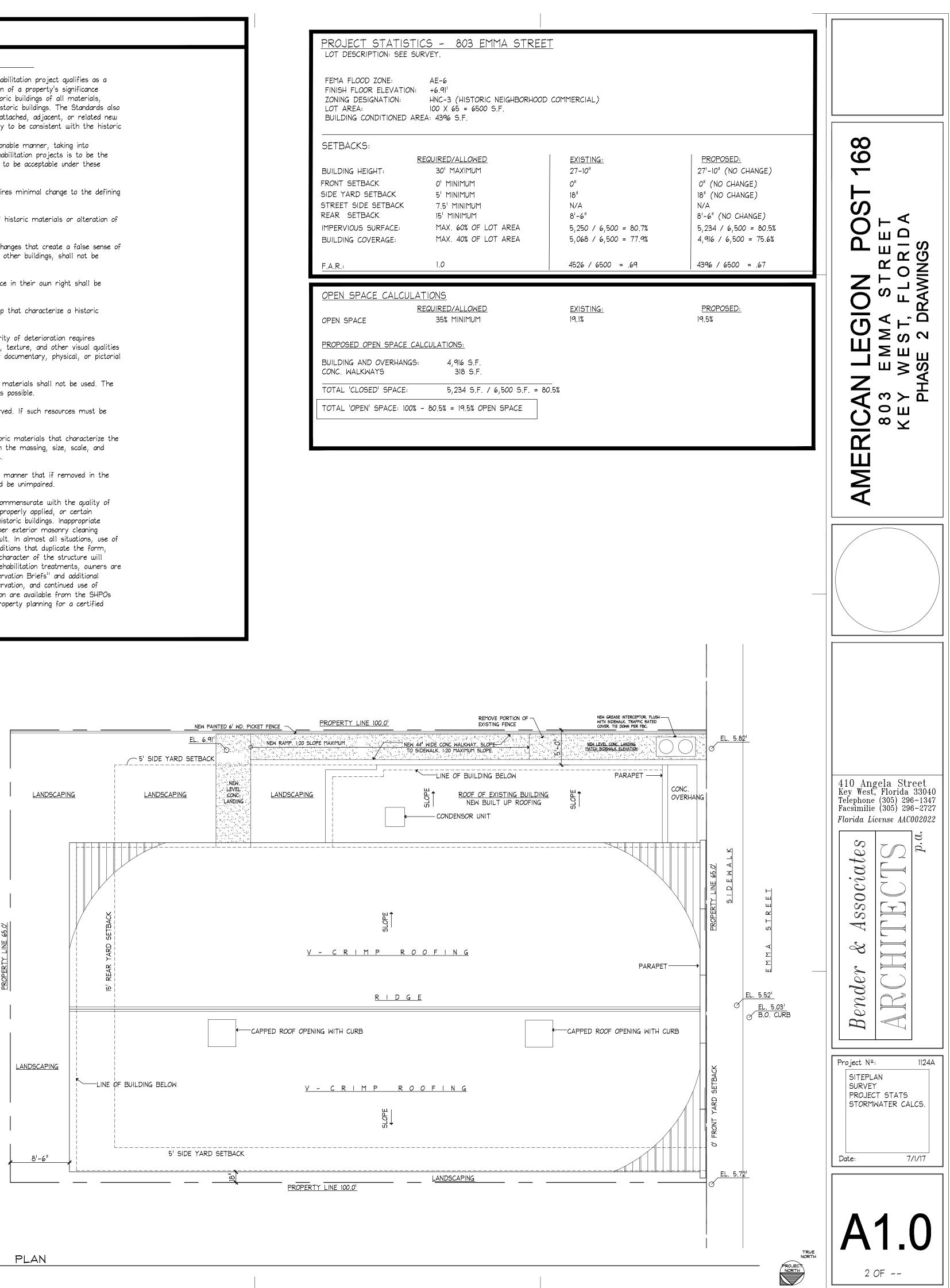
(7) Chemical or physical treatments, such as sandblasting, that cause damage to historic materials shall not be used. The surface cleaning of structures, if appropriate, shall be undertaken using the gentlest means possible.

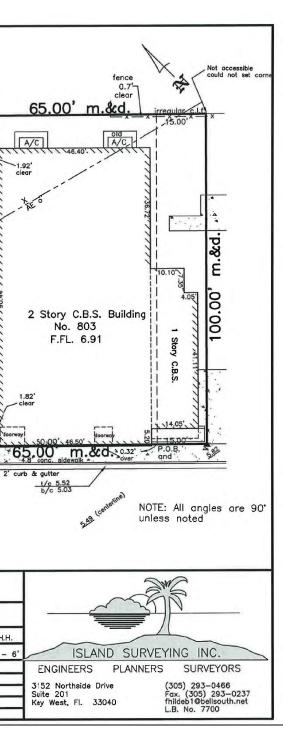
(8) Significant archeological resources affected by a project shall be protected and preserved. If such resources must be disturbed, mitigation measures shall be undertaken.

(9) New additions, exterior alterations, or related new construction shall not destroy historic materials that characterize the property. The new work shall be differentiated from the old and shall be compatible with the massing, size, scale, and architectural features to protect the historic integrity of the property and its environment.

(10) New additions and adjacent or related new construction shall be undertaken in such a manner that if removed in the future, the essential form and integrity of the historic property and its environment would be unimpaired.

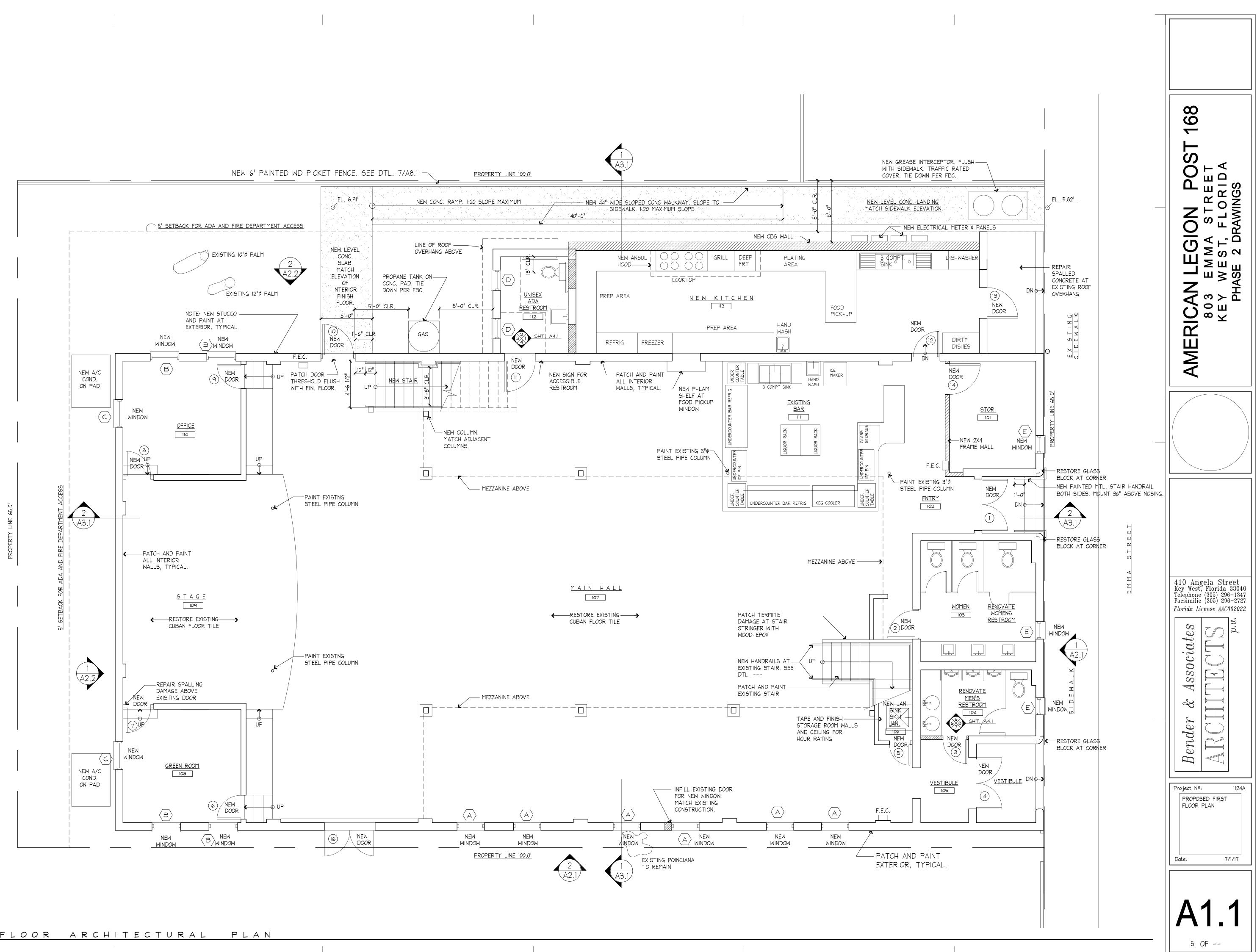
(c) The quality of materials and craftsmanship used in a rehabilitation project must be commensurate with the quality of materials and craftsmanship of the historic building in question. Certain treatments, if improperly applied, or certain materials by their physical properties, may cause or accelerate physical deterioration of historic buildings. Inappropriate physical treatments include, but are not limited to: improper repointing techniques; improper exterior masonry cleaning methods; or improper introduction of insulation where damage to historic fabric would result. In almost all situations, use of these materials and treatments will result in denial of certification. Similarly, exterior additions that duplicate the form, material, and detailing of the structure to the extent that they compromise the historic character of the structure will result in denial of certification. For further information on appropriate and inappropriate rehabilitation treatments, owners are to consult the Guidelines for Rehabilitating Historic Buildings published by the NPS. "Preservation Briefs" and additional technical information to help property owners formulate plans for the rehabilitation, preservation, and continued use of historic properties consistent with the intent of the Secretary's Standards for Rehabilitation are available from the SHPOs and NPS regional offices. Owners are responsible for procuring this material as part of property planning for a certified rehabilitation.

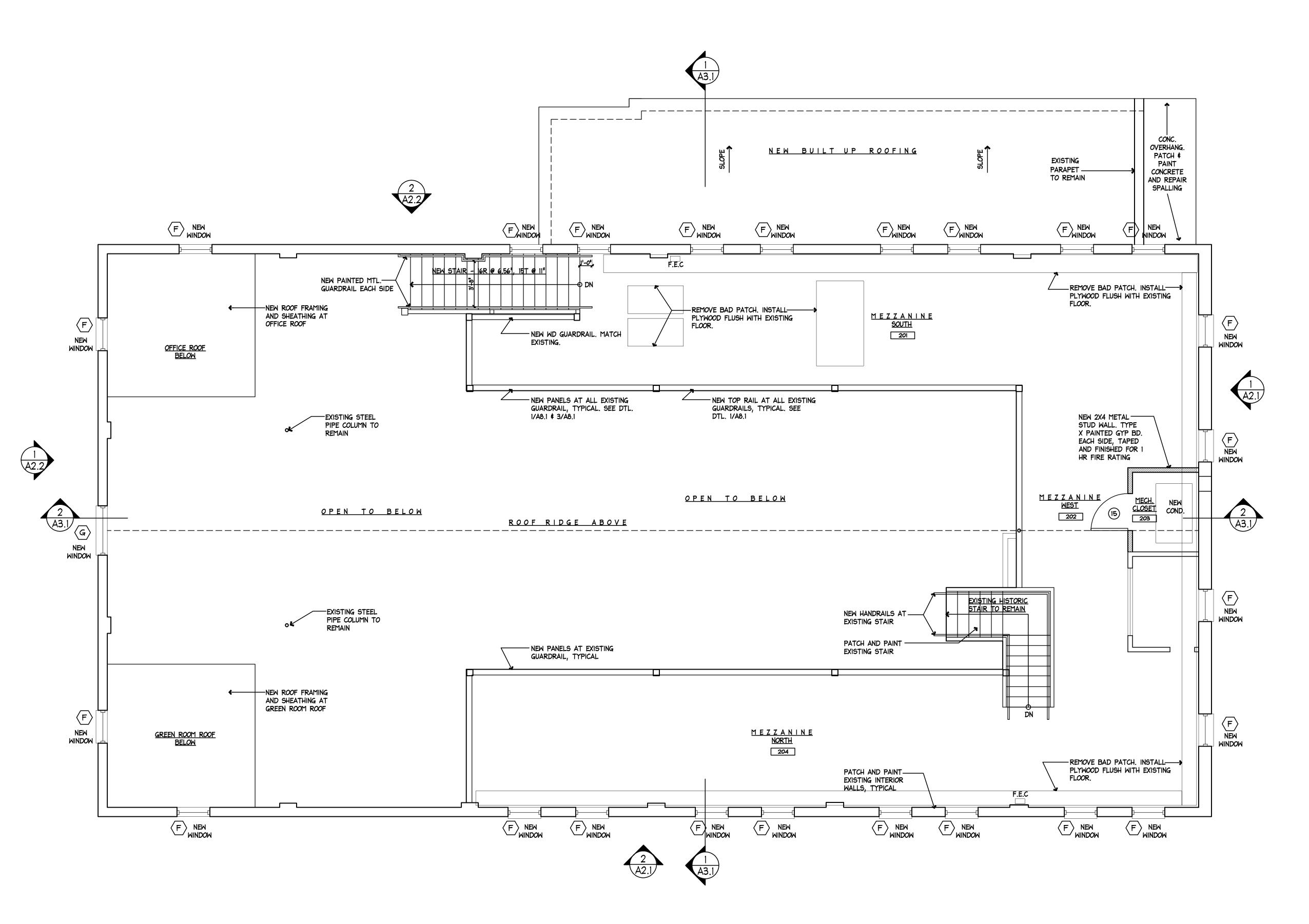


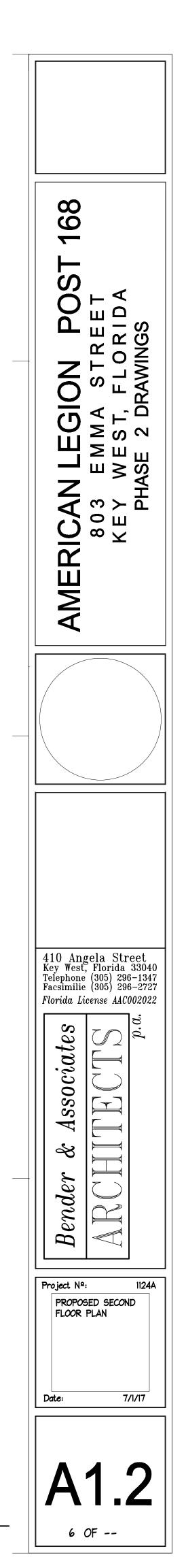


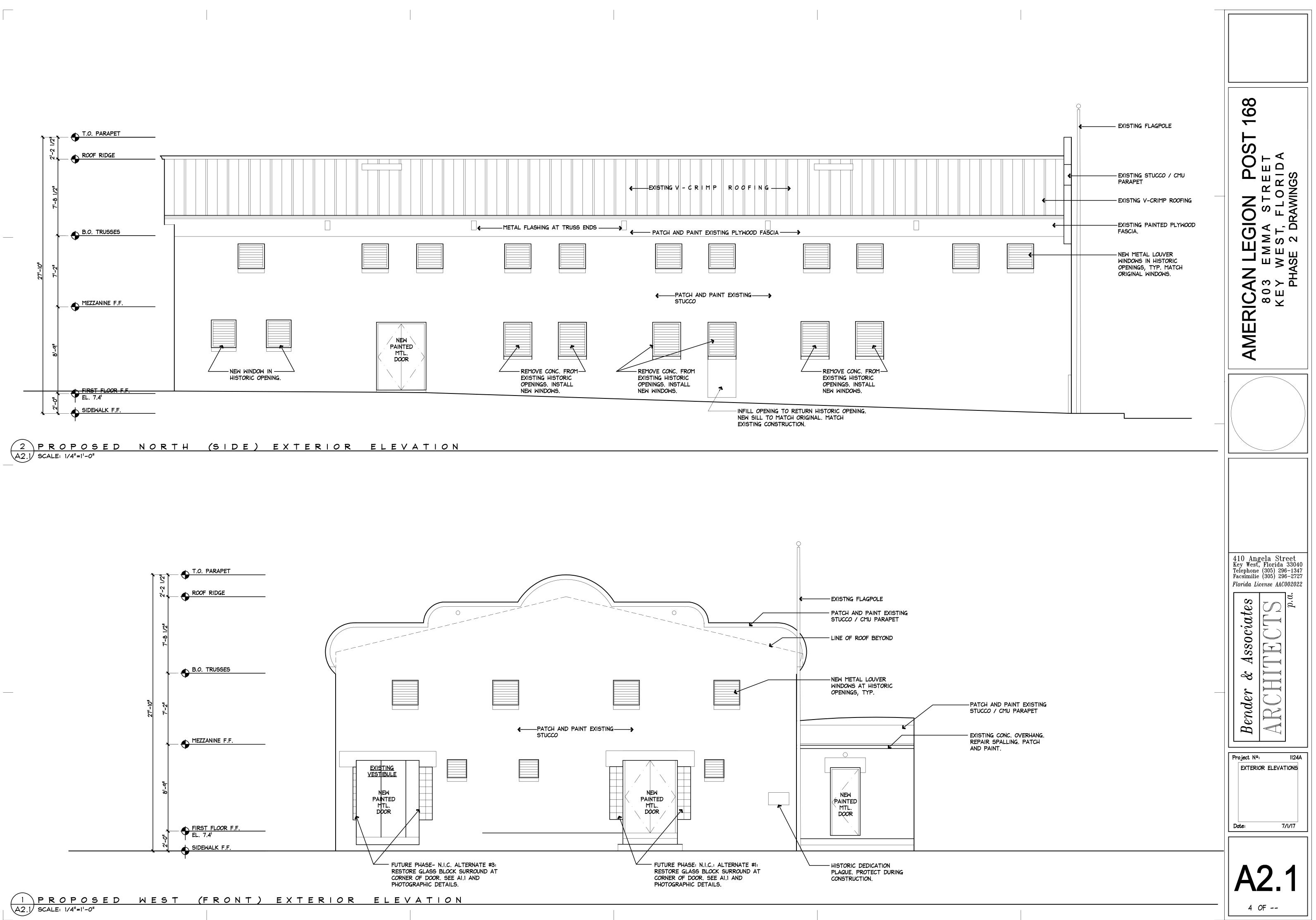
PROPOSED SITE PLAN

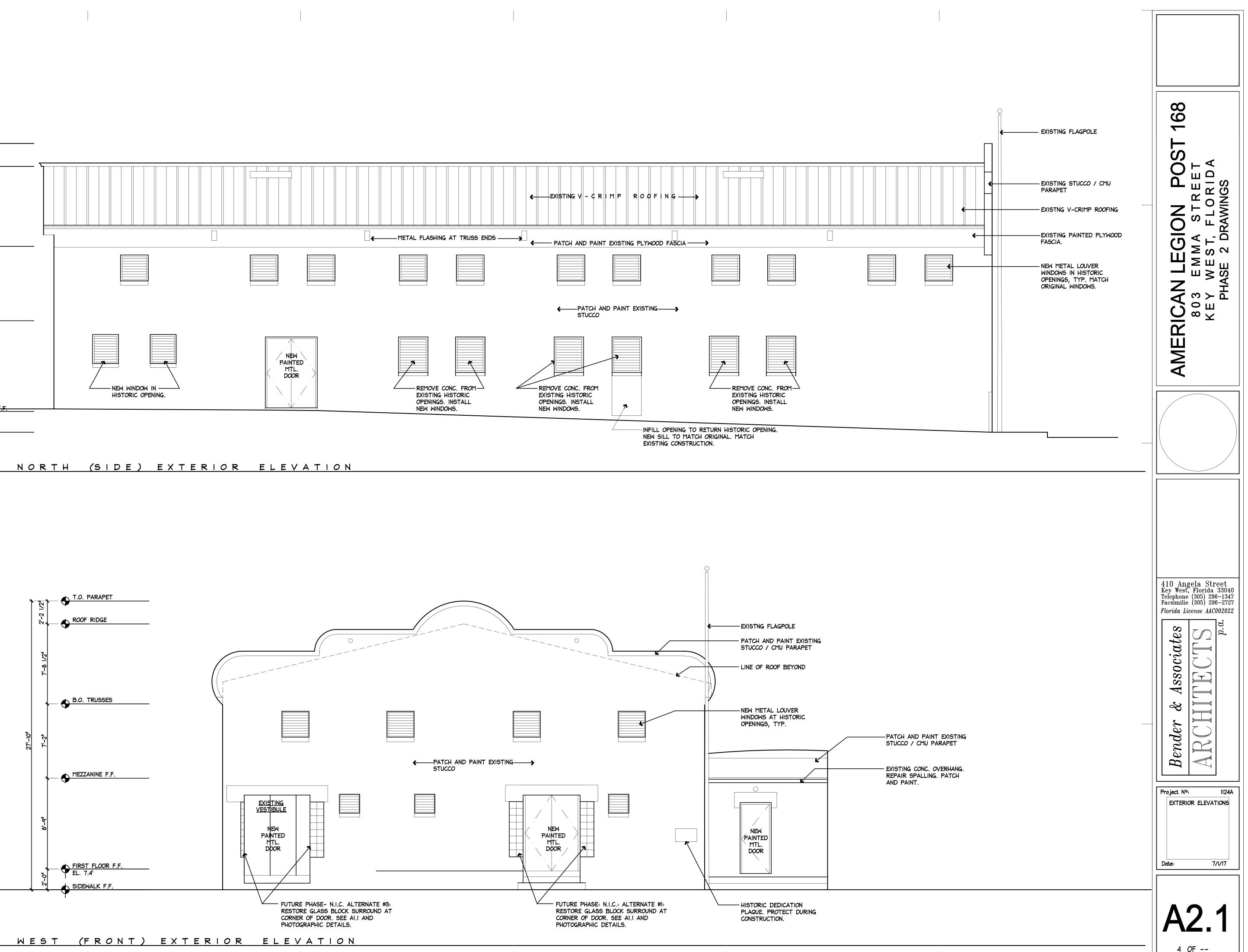
A1.0/ SCALE: 1/8"=1'-0"

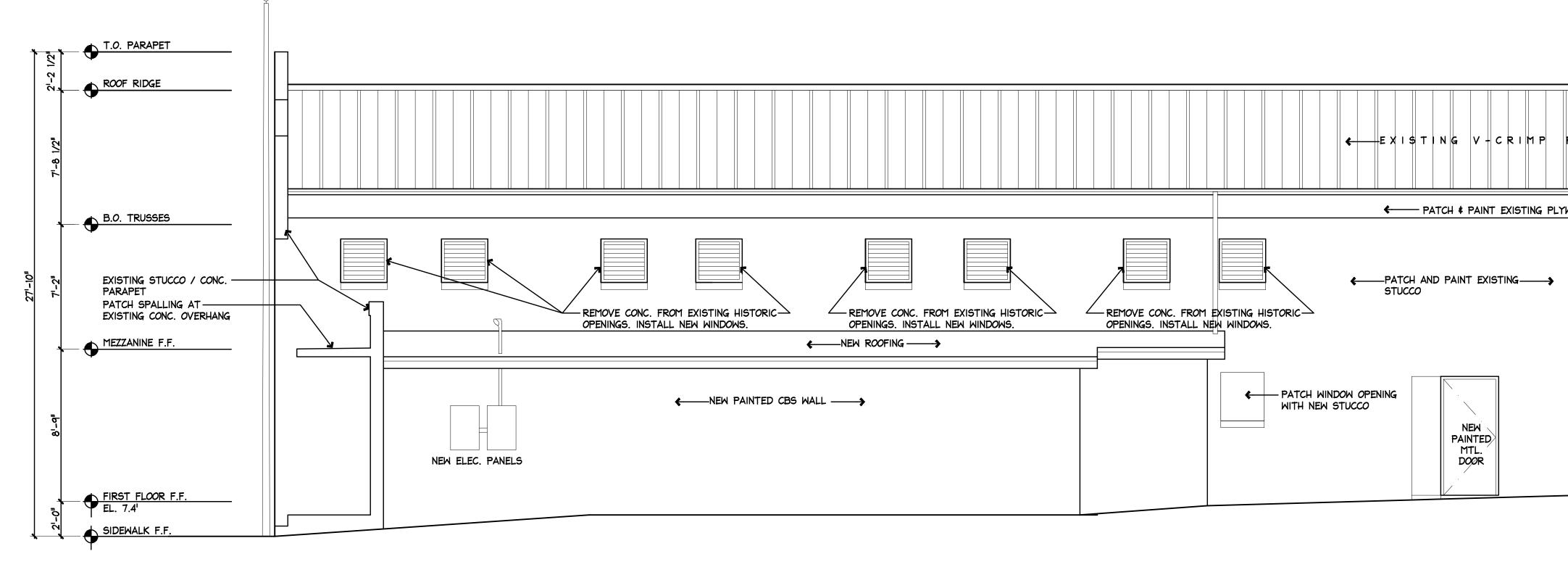




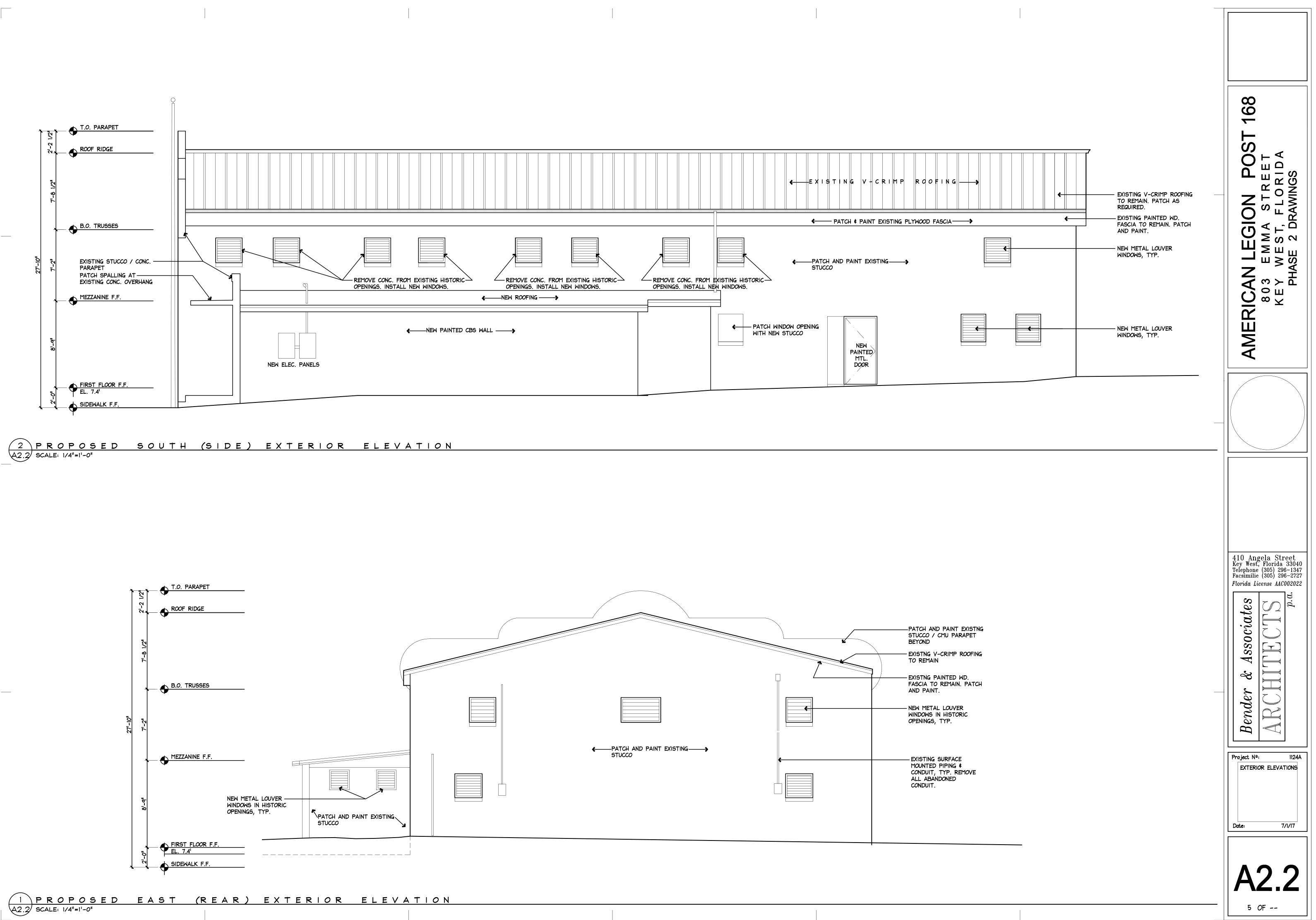


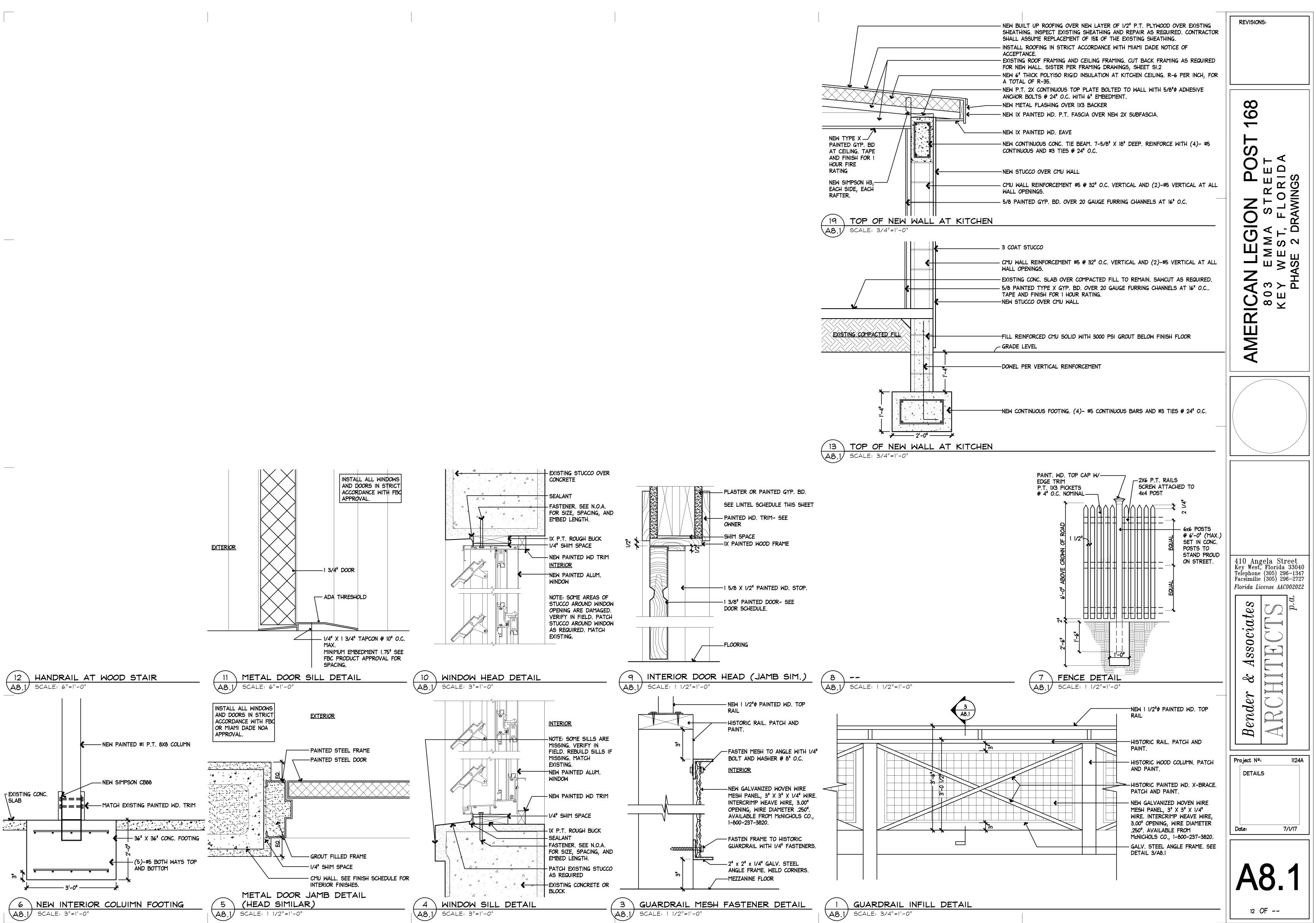


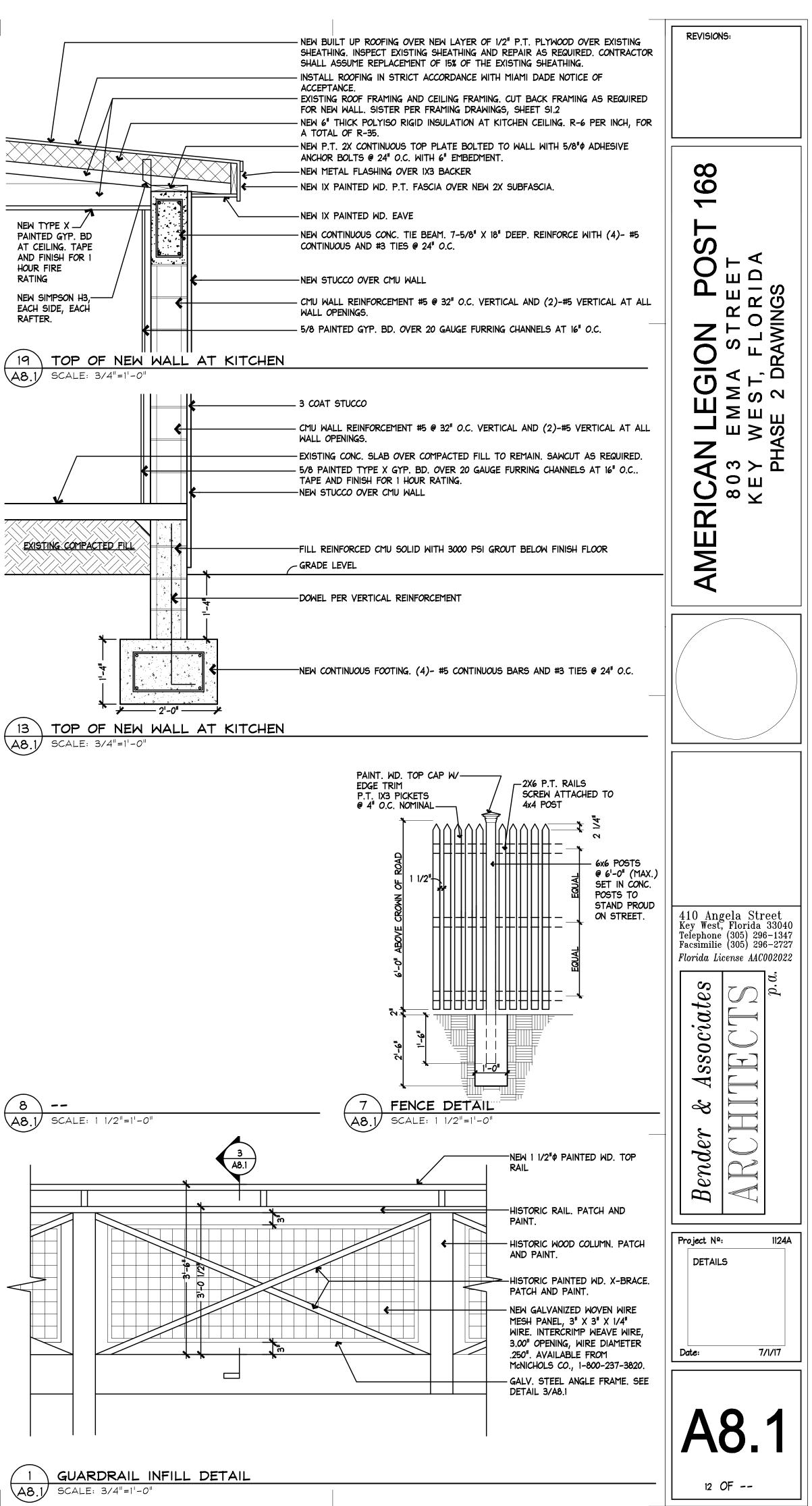












home

products

projects

clients

contact us

SINGLE/DOUBLE HUNG WINDOWS WITH SOLAR CONTROL LOUVERS - SERIES 540

1. GENERAL

Single/Double Hung windows with solar control louvers as shown in the architectural drawings shall be Series 540 as manufactured by SOL-A-TROL Aluminum Products, Miami Fla. and shall meet or exceed AAMA specifications for DH-HC-75. Large missile impact resistant models have Miami-Dade County product approval for a maximum design pressure of +106.7 –210.0 PSF.

2. MATERIAL

Extruded aluminum 6063-T6 (Alloy and Temper)

3. CONSTRUCTION

FRAME: The window frame shall be .078" thick, 5 1/2" deep. SASH: All sash members shall have a minimum thickness of .062" tubular horizontal sections with continuous lift.

4. <u>HARDWARE</u>

LOUVERS: Operators shall be white bronze locking cam handles allowing louvers to remain stationary at any position, automatically locking in closed

NOTICE OF ACCEPTANCE MIAMI

MIAMI-DADE COUNTY



position.

SASH: Balance with take out sash system, which shall hold sash stationary at any position and allow removal from frame without the use of tools. Spring-loaded lock shall lock sash in closed position.

5. WEATHERSTRIPPING

SASH: Double weatherstripping located inside and out of full perimeter using pile with fin.

FRAME: Continuous stainless steel compression type between jamb and louver clip.

LOUVER: Vinyl flap in keyway at the top of each louver and at keyway in sill. (Optional)

6. LOUVERS

Extruded aluminum with an L-shaped structural leg running the full length of the louvers which are 4" deep and have a minimum wall thickness of .062". Optional louvers are of double tubular construction and large missile impact resistant. Clips retaining louvers shall be formed from 5005-H34 aluminum .051" thick and fastened to louvers with pop-rivets or stainless steel screws into pre-punched holes.

7. FINISHES

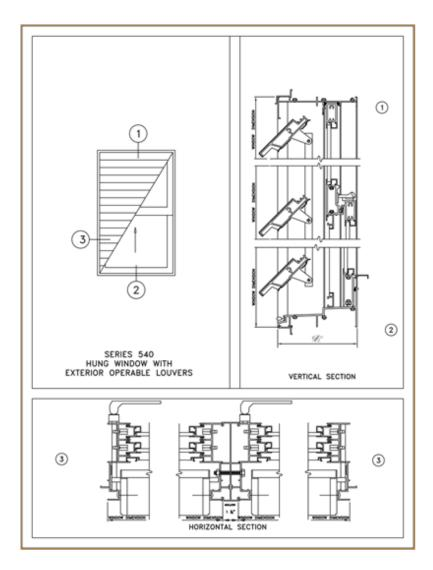
Electro-statically applied baked enamel. Clear Anodized. Bronze Hardcoat. Kynar 500.

8. GLAZING

The glass shall be as specified under Glass and Glazing section with a maximum thickness of $\frac{1}{2}$ ", and held in place with extruded snap-in type glazing bead.

9. SCREENS

Standard screens shall be roll formed aluminum box frame fitted in pockets in frame. Optional screens shall be extruded box frame. Screen frame shall



STANDARD SIZES

# of louvers	Window dimension*	Finished opening	Masonry opening**
5	19 1/2"	(Buck to Buck)	21 1/2"
6	23"	23 1/2"	25"
7	26 1/2"	27"	28 1/2"
8	30"	30 1/2"	32"
9	l	34"	
	33 1/2"		35 1/2"
10	37"	37 1/2"	39"
11	40 1/2"	41"	42 1/2"
12	44"	44 1/2"	46"
13	47 1/2"	48"	49 1/2"
14	51"	51 1/2"	53"
15	54 1/2"	55"	56 1/2"
16	58"	58 1/2"	60"
17	61 1/2"	62"	63 1/2"
18	65"	65 1/2"	67"
19	68 1/2"	69"	70 1/2"
20	72"	72 1/2"	74"
21	75 1/2"	76"	77 1/2"
22	79"	79 1/2"	81"
23	82 1/2"	83"	84 1/2"
24	86"	86 1/2"	88"
25	89 1/2"	90"	91 1/2"
26	93"	93 1/2"	95"
27	96 1/2"	97"	98 1/2"
28	100"	100 1/2"	102"
29	103 1/2"	104"	105 1/2"
30	107"	107 1/2"	109"
31	110 1/2"	111"	112 1/2"
32	114"	114 1/2"	116"
33	117 1/2"	118"	119 1/2"

 * - Height does not include flanges

 ** - When installed with $^{3}\!\!4''$ wood bucks.

Sol-A-Trol Aluminum Products

4101 N.W. 132 Street Miami, FL 33054 Tele. (305) 681-2020 Fax (305) 681-2035 Gulf Coast representative: Flynn Building Specialties P.O. Box 2275 Lafayette, LA 70502 Tele. (318) 234-7594 Fax (318) 235-7261

West Coast representative: **RB2 Associates** 13339 Corte De Chucena San Diego, CA 92128

Tele. (858) 451-2359 Fax (858) 451-9652

Copyright © 2011 Sol-A-Trol. All rights reserved. Developed by <u>Miami Web Design Company</u> www.aws3.com

NOTICING



The Historic Architectural Review Commission will hold a public meeting at <u>5:30 p.m., August 22, 2017 at City</u> Hall, 1300 White Street, Key West, Florida. The purpose of the hearing will be to consider a request for:

EXTERIOR RENOVATIONS INTERIOR AND ТО NRHP. LISTED THE IN GRA DES. NEW SOU THEAST SIDE **SOUTHEAST SIDE** OF DEMOLITION PARTIAL AND FRONT WALL . **#803 EMMA STREET**

Applicant – Bender and Associates Application #17-03-0031 If you wish to see the application or have any questions, you may visit the Planning Department during regular office hours at 1300 White Street, call 305-809-3973 or visit our website at <u>www.cityofkeywest-fl.gov</u>. <u>THIS NOTICE CAN NOT BE REMOVED FROM THE SITE UNTIL HARC FINAL DETERMINATION</u>

ADA ASSISTANCE: It is the policy of the City of Key West to comply with all requirements of the Americans with Disabilities Act (ADA). Please call the TTY number at 800-955-8771 or 800-955-8770 (Voice) or the ADA Coordinator at 305-809-3811 at least five business days in advance for sign language interpreters, assistive listening devices, or materials in accessible format.

HARC POSTING AFFIDAVIT

STATE OF FLORIDA: COUNTY OF MONROE:

BEFORE ME, the undersigned authority, personally appeared _

, who, first being duly sworn, on oath, DAVID SALAY depose and says that the following statements are true and correct to the best of his/her knowledge and belief:

1. That a legal notice for Public Notice of Hearing of the Historic Architectural Review Commission (HARC) was placed on the following address: on the

803 EMMA 4TH day of AUGUST , 20 (7.

This legal notice(s) contained an area of at least 8.5"x11".

The property was posted to notice a public hearing before the Key West Historic Architectural Review Commission to be held on AUGUST ZZ 2017.

The legal notice(s) is/are clearly visible from the public street adjacent to the property.

The Certificate of Appropriateness number for this legal notice is 17 - 03 - 003.

2. A photograph of that legal notice posted in the property is attached hereto.


Signed Nam	e of Affiant:
Date:	/8/14/17
Address:	410 ANGELAST.
City:	key west
State, Zip:	FL 33040

	1 TH	
The forgoing instrument was acknowledged before me o	n this / 🖉 da	y of
AUGUST , 2017.		

By (Print name of Affiant)	54LAY who is
(personally known to me or has produced	as
identification and who did take an oath.	
	- AAAAAAAAAAAAAAAAAAAAAAAAAAAAAAAAAAAA

NOTARY PUBLIC Sign Name: BF

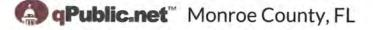
Print Name:







PROPERTY APPRAISER INFORMATION



Summary

Parcel ID	
Account #	
Property ID	
Millage Group	
Location Address	
Legal Description	

 Neighborhood
 320

 Property Class
 CLU

 Subdivision
 Sec/Twp/Rng
 06/

 Affordable Housing
 No

00014650-000000 1015032 1015032 11KW 803 EMMA ST, KEY WEST KW PT LOTS1-5 SQR2 TR3 G52-100-101 G66-440-441 (Note: Not to be used on legal documents) 32060 CLUB (7700) 06/68/25



Owner

TRUSTEES AMERICAN LEGION NBR 168 PO BOX 903 KEY WEST FL 33041

Valuation

	2016	2015	2014	2013
+ Market Improvement Value	\$524,234	\$545,486	\$545,486	\$545,486
+ Market Misc Value	\$0	\$0	\$0	\$0
+ Market Land Value	\$571,480	\$571,480	\$551,070	\$420,956
= Just Market Value	\$1,095,714	\$1,116,966	\$1,096,556	\$966,442
= Total Assessed Value	\$1,095,714	\$1,116,966	\$1,063,086	\$966,442
 School Exempt Value 	(\$1,095,714)	(\$1,116,966)	(\$1,096,556)	(\$966,442)
= School Taxable Value	\$0	\$0	\$0	\$0

Land

Land Use	Number of Units	Unit Type	Frontage	Depth
COMMERCIAL EXEMPT (100E)	6,500.00	Square Foot	65	100

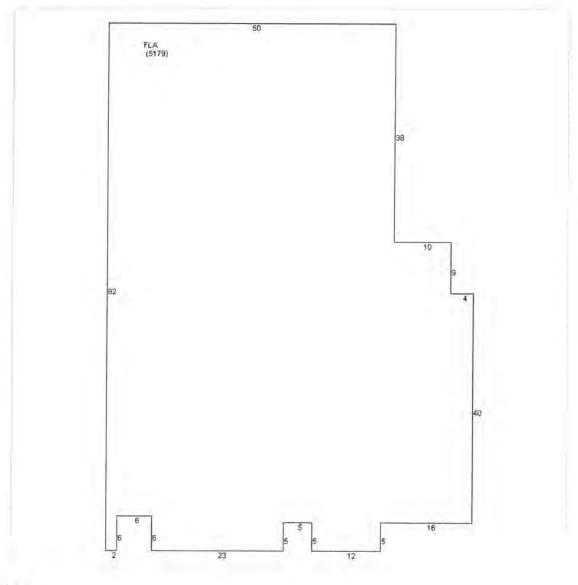
Commercial Buildings

Style	CLUBS/LDG/HALLS-D-/77D
	5.179
	5.179
	0
	1
	C.B.S.
	400 (400)
	400 (400)
	C.B.S.
and the second second second	0.0.0.
	2
	0
	1943
	0
	1994
	AVERAGE
	Style Gross Sq Ft Finished Sq Ft Perimiter Stories Interior Walls Exterior Walls Quality Roof Type Roof Material Exterior Wall1 Exterior Wall2 Foundation Interior Finish Ground Floor Area Floor Cover Full Bathrooms Haff Bathrooms Heating Type Year Built Year Remodeled Effective Year Built Condition

Permits

	Permit Type ‡	Amount \$	Date Completed \$	Date Issued	Number \$	
STRUCTURAL CONCRETE SPALLING REPAIRS TO BEAMS COLUMNS REPL OF INTERIOR COLUMNS ONLY. NO STUCCO OR PAINTING I	Commercial	\$185,000		12/2/2013	13-3946	
HOOK APPLICANCES WITH	Commercial	\$500	7/24/2006	1/24/2006	06-0186	
EL	Commercial	\$1,800	7/1/1997	2/1/1997	9700401	
	Commercial	\$11,000	7/1/1997	11/1/1996	9604339	
REPAIR/REN	Commercial	\$1	7/1/1997	11/1/1996	9604428	
	Commercial	\$36,000	7/1/1997	11/1/1996	9604428	
PAINT I/S, NEW	Commercial	\$1,000	12/1/1995	11/1/1994	B943764	
MAJOR CONCRE	Commercial	\$15,000	12/1/1995	2/1/1994	B940472	
REPAIR EXT C	Commercial	\$15,000	12/1/1995	2/1/1994	B940676	

Sketches (click to enlarge)



Photos



Map



No data available for the following modules: Buildings, Mobile Home Buildings, Yard Items, Exemptions, Sales.

The Monroe County Property Appraiser's office maintains data on property within the County solely for the purpose of fulfilling its responsibility to secure a just valuation for ad valorem tax purposes of all property within the County. The Monroe County Property Appraiser's office cannot guarantee its accuracy for any other purpose. Likewise, data provided regarding one tax year may not be applicable in prior or subsequent years. By requesting such data, you hereby understand and agree that the

Last Data Upload: 8/15/2017 2:34:41 AM



Developed by The Schneider Corporation