

## Historic Architectural Review Commission Staff Report for Item 5

**To:** Chairman Bryan Green and Historic Architectural Review

**Commission Members** 

From: Kelly Perkins, MHP

**HARC** Assistant Planner

**Meeting Date:** December 19, 2017

**Applicant:** William Shepler

**Application Number:** H17-03-0019

**Address:** #715 Chapman Lane

## **Description of Work:**

Demolition of rear sawtooth addition. Demolition of rear wall of sawtooth.

## **Site Facts:**

The one-story house at 715 Chapman Lane is listed as a contributing resource in the survey, and was constructed in 1928 according to the survey, but appears in the 1912 Sanborn map. The building is a frame vernacular structure with a front gable roof. The rear has a sawtooth roof section that appears to be original, as the structure's length never changes on the Sanborn maps. From a site visit, it is obvious that the sawtooth section is very old. It also visible in the historic photograph from c.1965. The house has a mish-mash of windows, but all appear to be very old with the thin muntins and wavy glass.

## **Ordinances Cited in Review:**

Sec. 102-218 (a): Criteria for demolition of a historic or contributing building.

Sec. 102-218 (b): Criteria for demolitions.

## **Staff Analysis**

This Certificate of Appropriateness proposes the partial demolition of the rear wall of a contributing building in order to install sliding doors. Because the demolition request is for a very

small portion of the rear wall, staff does not feel that it meets any of the criteria listed in Sec. 102-218, and therefore can be considered for demolition:

- (1) The wall does not embody distinctive characteristics and are not significant and distinguished entity. Staff feels that their components lack individual distinction.
- (2) The wall is not specifically associated with events that have made a significant contribution to local, state, or national history;
- (3) The wall has no significant character, interest, or value as part of the development, heritage, or cultural characteristics of the city, state or nation, and are not associated with the life of a person significant in the past;
- (4) The wall to be demolished is not the site of a historic event with a significant effect upon society;
- (5) The wall does not exemplify the cultural, political, economic, social, or historic heritage of the city;
- (6) The wall does not portray the environment in an era of history characterized by a distinctive architectural style;
- (7) The wall is not related to a square, park, or other distinctive area.
- (8) The wall does not have a unique location or singular physical characteristic which represents an established and familiar visual feature of its neighborhood or of the city, and does not exemplify the best remaining architectural type in a neighborhood; and
- (9) The wall has not yielded, and are not likely to yield, information important in history.

Since the wall is historic, two readings are required for demolition.

## APPLICATION

## COMBINATION APPLICATION: FLOODPLAIN, CONSTRUCTION AND HARC \$50.00 APPLICATION FEE NON-REFUNDABLE



## City of Key West

3140 FLAGLER AVENUE KEY WEST, FLORIDA 33040 Phone: 305.809.3956

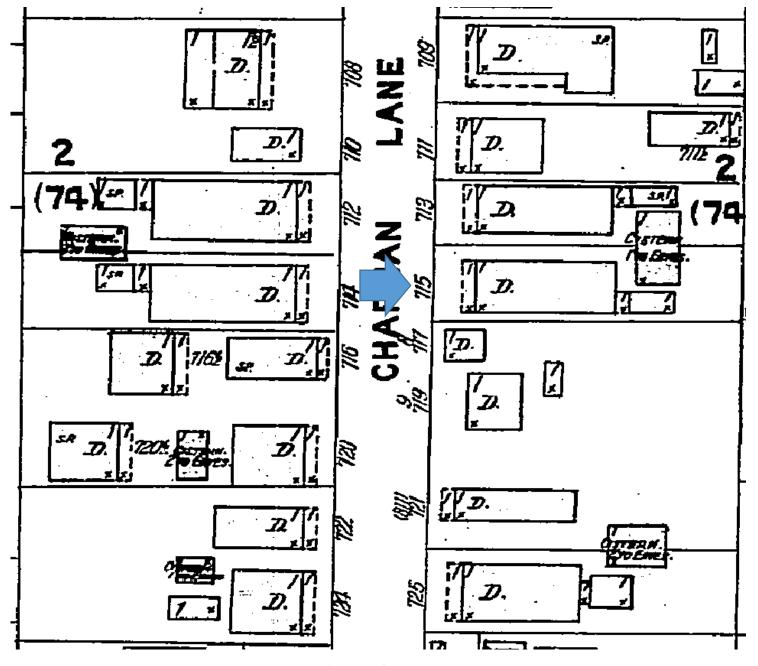
HARC PERMIT	NUMBER 300019	BUILDING PE	RMIT NUMBER	INITIAL & DATE
FLOODPLAIN P	PERMIT			REVISION #
FLOOD ZONE	PANEL#	ELEV. L. FL.	SUBSTANTIAL YES	IMPROVEMENT

LEST		YESNO%
ADDRESS OF PROPOSED PROJECT:	715 Chapman Lane	# OF UNITS 1
RE#OR ALTERNATE KEY:	Parcel ID: 00013540-000000	
NAME ON DEED:	Jonathan Ring	PHONE NUMBER 512-380-1062
OWNER'S MAILING ADDRESS:	715 Chapman Lane	EMAIL ring.jonathan@gmail.com
	Key West, FL 33040	PHONE NUMBER MAY 3 0 2017
CONTRACTOR COMPANY NAME:		PHONE NUMBER
CONTRACTOR'S CONTACT PERSON:		EMAIL
ARCHITECT / ENGINEER'S NAME:	William Shepler Architect	PHONE NUMBER 305- 890-6191
ARCHITECT / ENGINEER'S ADDRESS:	201 Front Street , Suite 203, Key West	will@wshepler.com
	FL 33040	
HARC: PROJECT LOCATED IN HISTORI	C DISTRICT OR IS CONTRIBUTING: X_YESNO (SI	EE PART C FOR HARC APPLICATION.)
CONTRACT PRICE FOR PROJECT OR E	STIMATED TOTAL FOR MAT'L., LABOR & PROFIT:	
	LY MAKES A FALSE STATEMENT IN WRITING AND WITH THE INTENT SHALL BE GUILTY OF A MISDEMEANOR OF THE SECOND DEGREE I	
	OCCUPANCY ADDITION SIGNAGE	WITHIN FLOOD ZONE
DETAILED PROJECT DESCRIPTION INCI	LUDING QUANTITIES, SQUARE FOOTAGE ETC., Reno	
	new to match existing envelope, new conc. w	
	ear , wood siding replacement , and all oth	
BUT ODTAINED ALL NEGEROARY APPROVAGE		
OWNER PRINT NAME:	OM ASSOCIATIONS, GOV'T AGENCIES AND OTHER PARTIES AS APP QUALIFIER PRINT NAME:	PLICABLE TO COMPLETE THE DESCRIBED PROJECT:
OWNER SIGNATURE:	QUALIFIER SIGNATURE:	
Notary Signature as to owner:	Notary Signature as to qualifier:	
STATE OF FLORIDA; COUNTY OF MONROE, SWOF		OF MONROE, SWORN TO AND SCRIBED BEFORE ME
		Oper: KEYWYXC Type: Bp Drawer: 1
Personally known or produced	as identification. Personally known or produced	Date: 5/30/17 50 Receipt ins. 2017 300019 Pras dentification.
		0.100.00

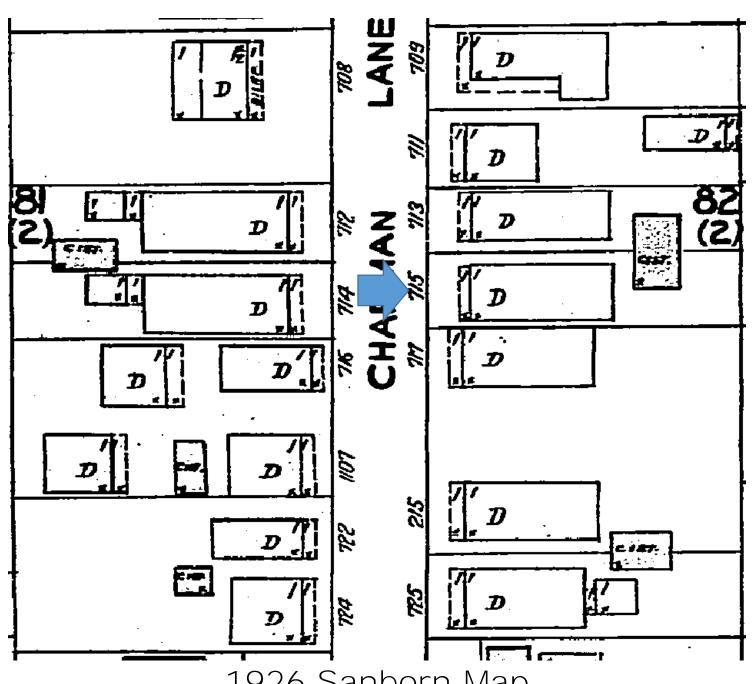
Trans number: 1.00 3105905 CK CHECK 1234 \$100.00 Trans date: 5/30/17 Time: 14:59:38 PART B: SUPPLEMENTARY PROJECT DETAILS TO AVOID DELAYS / CALL-BACKS

PROPERTY STRUCTURES AFFECTED BY PROJ	ECT: MAIN STRUCTURE	ACCESSORY STRUCTURE SITE
ACCESSORY STRUCTURES:	GARAGE / CARPORT DECK	FENCE OUTBUILDING / SHED
FENCE STRUCTURES: 4FT.		2 FT. 50% OPEN
	OVE GROUND SPA / HOT TUE	
PUBLIC POOLS REQUIRE BD. OF HEALTH PUBLIC POOLS REQUIRE BD. OF HEALTH	LICENSE APPLICATION AT TIME OF CITY LICENSE PRIOR TO RECEIVING THE CITY	APPLICATION.
	-OVER TEAR-OFF REP	
✓ 5 V METAL	ASPLT. SHGLS. METAL SHG	GLS. BLT. UP TPO OTHER
FLORIDA ACCESSIBILITY CODE:	20% OF PROJECT FUNDS INVE	STED IN ACCESSIBILITY FEATURES.
SIGNAGE: # OF SINGLE FA		
SQ. FT. OF EACH SIG		NG HANGING WINDOW
SUBCONTRACTORS / SPECIALTY CONTRACTOR		241
		DD INTAKE / EXH. FANS LPG TANKS
	E SYSTEM AIR HANDLER	
		-UP EQUIPMENT LOW VOLTAGE
SERVICE: OVER	HEAD UNDERGROUND 1	PHASE 3 PHASE AMPS
	R LATERAL PER BLDG. INGRO	
	EN'S WOMEN'S UNISEX	
PART C: HARC APPLICATION OF THE PART C:	ATION FOR A CERTIFICA	ATE OF APPROPRIATENESS
		\$50 COMMISSION REVIEW \$100
LEASE ATTACH APPROPRIATE VARIANCES / RE	SOLUTIONS FROM HARC, PLANNI	NG BOARD OR TREE COMMISSION
TTENTION: NO BUILDING PERMITS WILL BE ISS	SUED PRIOR TO HARC APPROVAL	THE BOARD OR TREE GOWNISSION.
LEASE SEND ELECTRONIC SUBMISSIONS TO:		
IDICATE TYPE OF CERTIFICATE. OF APPROPRI	ATENESS: CENERAL COEN	AOLITION DEIGN DEALITING DOTUGE
DDITIONAL INFORMATION:	ATENESS. LIGENERAL LIDER	NOCITIONSIGNPAINTINGOTHER
CD CD . 00 47 CA: 1-00 POOL 0.5-10:	IOTOS OF EVICTINO CONDITIONS	S. Alia
RCHITECTURAL FEATURES TO BE ALTERED:	ORIGINAL MATERIAL:	PROPOSED MATERIAL:
		THE TOTAL MALE TENE
	4	
A SOUTH OF THE STATE OF THE STA		
EMOLITION: DI FASE ELL OUT THE HARD ADDE		
LINGLITION. FLEASE FILE OUT THE HARC APPE		DN.
DEMOLITION OF HISTORIC STRUCTURES IS	NOT ENCOURAGED BY THE HIST	ORIC ARCHITECTURAL REVIEW COMMISSION.
	NOT ENCOURAGED BY THE HIST	ORIC ARCHITECTURAL REVIEW COMMISSION.

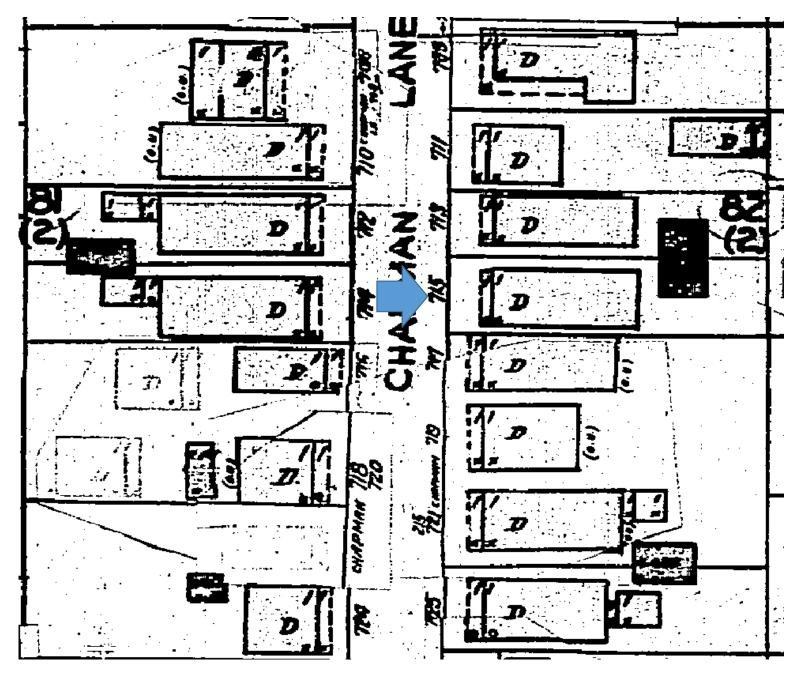
DION CODY.	SIGN SPECIFICATIONS	
SIGN COPY:	PROPOSED MATERIALS:	SIGNS WITH ILLUMINATION:
		TYPE OF LTG.:
		LTG. LINEAL FTG.:
MAX. HGT. OF FONTS:		
		COLOR AND TOTAL LUMENS:
IF USING LIGHT FIXTURES PLEASE INDICATE HOW MA	ANY: INCLUDE SPEC. SHEET WITH LC	OCATIONS AND COLORS.
OFFICIAL USE ONLY:	HARC STAFF OR COMMISSION REVIEW	
APPROVED NOT APPROVED	<del> </del>	
	DEFERRED FOR FUTURE CONSIDER	TABLED FOR ADD'L. INFO.
HARC MEETING DATE:	HARC MEETING DATE:	HARC MEETING DATE:
REASONS OR CONDITIONS:		
STAFF REVIEW COMMENTS:		
IADO DI ANNED DICMATI IDE AND DATE.		
IARC PLANNER SIGNATURE AND DATE:	HARC CHAIRPERSON	I SIGNATURE AND DATE:
PART D: STATE OF FLOI	RIDA OFFICIAL NOTIFICATIO	INS AND WARNINGS
PART D: STATE OF FLOI LORIDA STATUTE 713.135: WARNING TO OWNER: YOU IPROVEMENTS TO YOUR PROPERTY. A NOTICE OF CO	RIDA OFFICIAL NOTIFICATION UR FAILURE TO RECORD A NOTICE OF COMMENOMMENCEMENT MUST BE RECORDED WITH THE	ONS AND WARNINGS ICEMENT' MAY RESULT IN YOUR PAYING TWICE FOR COUNTY RECORDER AND A COPY POSTED ON THE JOB SITE
PART D: STATE OF FLOI LORIDA STATUTE 713.135: WARNING TO OWNER: YOU	RIDA OFFICIAL NOTIFICATION UR FAILURE TO RECORD A NOTICE OF COMMENOMMENCEMENT MUST BE RECORDED WITH THE	ONS AND WARNINGS ICEMENT' MAY RESULT IN YOUR PAYING TWICE FOR COUNTY RECORDER AND A COPY POSTED ON THE JOB SITE
PART D: STATE OF FLOI  LORIDA STATUTE 713.135: WARNING TO OWNER: YOU  MPROVEMENTS TO YOUR PROPERTY. A NOTICE OF CO  EFORE THE FIRST INSPECTION. IF YOU INTEND TO OB  LORIDA STATUTE 469: ABESTOS ABATEMENT. AS OW	RIDA OFFICIAL NOTIFICATION UR FAILURE TO RECORD A "NOTICE OF COMMEN DIMMENCEMENT MUST BE RECORDED WITH THE BYTAIN FINANCING CONSULT WITH YOUR LENDER WINER / CONTRACTOR / AGENT OF RECORD FOR	ONS AND WARNINGS ICEMENT' MAY RESULT IN YOUR PAYING TWICE FOR COUNTY RECORDER AND A COPY POSTED ON THE JOB SITE R OR AN ATTORNEY BEFORE RECORDING A NOTICE. THE CONSTRUCTION APPLIED FOR IN THIS APPLICATION.
PART D: STATE OF FLOI  LORIDA STATUTE 713.135: WARNING TO OWNER: YOU  APPROVEMENTS TO YOUR PROPERTY. A NOTICE OF CO  EFORE THE FIRST INSPECTION. IF YOU INTEND TO OB  LORIDA STATUTE 469: ABESTOS ABATEMENT. AS OW  AGREE THAT I WILL COMPLY WITH THE PROVISIONS F	RIDA OFFICIAL NOTIFICATION UR FAILURE TO RECORD A "NOTICE OF COMMEN OMMENCEMENT MUST BE RECORDED WITH THE BYTAIN FINANCING CONSULT WITH YOUR LENDER ONER / CONTRACTOR / AGENT OF RECORD FOR THE F. S. 469,003 AND TO NOTIFY THE FLORIDA D. E. I	DNS AND WARNINGS ICEMENT' MAY RESULT IN YOUR PAYING TWICE FOR COUNTY RECORDER AND A COPY POSTED ON THE JOB SITE R OR AN ATTORNEY BEFORE RECORDING A NOTICE. THE CONSTRUCTION APPLIED FOR IN THIS APPLICATION, P. OF MY INTENT TO DEMOLISH / REMOVE ASBESTOS.
PART D: STATE OF FLOI  LORIDA STATUTE 713.135: WARNING TO OWNER: YOU  APPROVEMENTS TO YOUR PROPERTY. A NOTICE OF CO  EFORE THE FIRST INSPECTION. IF YOU INTEND TO OB  LORIDA STATUTE 469: ABESTOS ABATEMENT. AS OW  AGREE THAT I WILL COMPLY WITH THE PROVISIONS F	RIDA OFFICIAL NOTIFICATION UR FAILURE TO RECORD A "NOTICE OF COMMEN DIMMENCEMENT MUST BE RECORDED WITH THE BYTAIN FINANCING CONSULT WITH YOUR LENDER WER / CONTRACTOR / AGENT OF RECORD FOR THE F. S. 469.003 AND TO NOTIFY THE FLORIDA D. E. I APPLICATION, THERE MAY BE DEED RESTRICTION	ONS AND WARNINGS ICEMENT' MAY RESULT IN YOUR PAYING TWICE FOR ICCOUNTY RECORDER AND A COPY POSTED ON THE JOB SITE IC OR AN ATTORNEY BEFORE RECORDING A NOTICE. THE CONSTRUCTION APPLIED FOR IN THIS APPLICATION, P. OF MY INTENT TO DEMOLISH / REMOVE ASBESTOS. DAS AND / OR ADDITIONAL RESTRICTIONS APPLICABLE TO THE
PART D: STATE OF FLOI  LORIDA STATUTE 713.135: WARNING TO OWNER: YOU  APPROVEMENTS TO YOUR PROPERTY. A NOTICE OF CO  EFORE THE FIRST INSPECTION. IF YOU INTEND TO OB  LORIDA STATUTE 469: ABESTOS ABATEMENT. AS OW  AGREE THAT I WILL COMPLY WITH THE PROVISIONS F  ADDITION TO THE REQUIREMENTS OF THIS PERMIT A  ROPERTY THAT MAY BE FOUND IN THE PUBLIC RECO	RIDA OFFICIAL NOTIFICATION UR FAILURE TO RECORD A NOTICE OF COMMEN OMMENCEMENT MUST BE RECORDED WITH THE BTAIN FINANCING CONSULT WITH YOUR LENDER (NER / CONTRACTOR / AGENT OF RECORD FOR THE STAIN AND TO NOTIFY THE FLORIDA D. E. IN APPLICATION, THERE MAY BE DEED RESTRICTE RDS OF MONROE COUNTY AND THERE MAY BE	ONS AND WARNINGS ICEMENT' MAY RESULT IN YOUR PAYING TWICE FOR COUNTY RECORDER AND A COPY POSTED ON THE JOB SITE R OR AN ATTORNEY BEFORE RECORDING A NOTICE. THE CONSTRUCTION APPLIED FOR IN THIS APPLICATION, P. OF MY INTENT TO DEMOLISH / REMOVE ASBESTOS. ONS AND / OR ADDITIONAL RESTRICTIONS APPLICABLE TO THIS ADDITIONAL PERMITS REQUIRED FROM OTHER GOVERNMENT.
PART D: STATE OF FLOI  LORIDA STATUTE 713.135: WARNING TO OWNER: YOU  APPROVEMENTS TO YOUR PROPERTY. A NOTICE OF CO  EFORE THE FIRST INSPECTION. IF YOU INTEND TO OB  LORIDA STATUTE 469: ABESTOS ABATEMENT. AS OW  AGREE THAT I WILL COMPLY WITH THE PROVISIONS F	RIDA OFFICIAL NOTIFICATION UR FAILURE TO RECORD A 'NOTICE OF COMMEN DIMMENCEMENT MUST BE RECORDED WITH THE BYTAIN FINANCING CONSULT WITH YOUR LENDER INER / CONTRACTOR / AGENT OF RECORD FOR THE E. S. 469.003 AND TO NOTIFY THE FLORIDA D. E. IT APPLICATION, THERE MAY BE DEED RESTRICTION RDS OF MONROE COUNTY AND THERE MAY BE EP OR OTHER STATE AGENCIES; ARMY CORPS OF	DNS AND WARNINGS ICEMENT' MAY RESULT IN YOUR PAYING TWICE FOR ICOUNTY RECORDER AND A COPY POSTED ON THE JOB SITE ICOUNTY RECORDER AND A COPY POSTED ON THE JOB SITE ICOUNTY RECORDER AND A COPY POSTED ON THE JOB SITE ICOUNTY RECORDER AND A COPY POSTED ON THE JOB SITE ICOUNTY RECORDER AND A NOTICE. ITHE CONSTRUCTION APPLIED FOR IN THIS APPLICATION, IP. OF MY INTENT TO DEMOLISH / REMOVE ASBESTOS. IONS AND / OR ADDITIONAL RESTRICTIONS APPLICABLE TO THIS ADDITIONAL PERMITS REQUIRED FROM OTHER GOVERNMENT IF ENGINEERS OR OTHER FEDERAL AGENCIES.
PART D: STATE OF FLOI LORIDA STATUTE 713.135: WARNING TO OWNER: YOU MPROVEMENTS TO YOUR PROPERTY. A NOTICE OF CO EFORE THE FIRST INSPECTION. IF YOU INTEND TO OB LORIDA STATUTE 469: ABESTOS ABATEMENT. AS OW AGREE THAT I WILL COMPLY WITH THE PROVISIONS F I ADDITION TO THE REQUIREMENTS OF THIS PERMIT A ROPERTY THAT MAY BE FOUND IN THE PUBLIC RECO INTITIES SUCH AS AQUADUCT ATHORITY, FLORIDA DE EDERAL LAW REQUIRES LEAD PAINT ABATEMENT PE	RIDA OFFICIAL NOTIFICATION UR FAILURE TO RECORD A 'NOTICE OF COMMEN DIMMENCEMENT MUST BE RECORDED WITH THE BYTAIN FINANCING CONSULT WITH YOUR LENDER WINER / CONTRACTOR / AGENT OF RECORD FOR THE S. 469.003 AND TO NOTIFY THE FLORIDA D. E. IN APPLICATION, THERE MAY BE DEED RESTRICTED RDS OF MONROE COUNTY AND THERE MAY BE THE OR OTHER STATE AGENCIES; ARMY CORPS OF INTER STANDARDS OF THE USDEP ON STRUCT	ONS AND WARNINGS ICEMENT' MAY RESULT IN YOUR PAYING TWICE FOR ICOUNTY RECORDER AND A COPY POSTED ON THE JOB SITE ICOUNTY RECORDER AND A COPY POSTED ON THE JOB SITE ICOUNTY RECORDER AND A COPY POSTED ON THE JOB SITE ICOUNTY RECORDER AND A COPY POSTED ON THE JOB SITE ICOUNTY RECORDER AND A COPY POSTED ON THE APPLICATION, IN OF MY INTENT TO DEMOLISH / REMOVE ASBESTOS. IONS AND / OR ADDITIONAL RESTRICTIONS APPLICABLE TO THE ICOUNTY PROPERTY OF THE PROPERTY OF TH
PART D: STATE OF FLOI  LORIDA STATUTE 713.135: WARNING TO OWNER: YOU  APPROVEMENTS TO YOUR PROPERTY. A NOTICE OF CO  EFORE THE FIRST INSPECTION. IF YOU INTEND TO OB  LORIDA STATUTE 469: ABESTOS ABATEMENT. AS OW  AGREE THAT I WILL COMPLY WITH THE PROVISIONS F  I ADDITION TO THE REQUIREMENTS OF THIS PERMIT A  ROPERTY THAT MAY BE FOUND IN THE PUBLIC RECON  NOTITIES SUCH AS AQUADUCT ATHORITY, FLORIDA DE	RIDA OFFICIAL NOTIFICATION UR FAILURE TO RECORD A NOTICE OF COMMEN DIMMENCEMENT MUST BE RECORDED WITH THE BYTAIN FINANCING CONSULT WITH YOUR LENDER INER / CONTRACTOR / AGENT OF RECORD FOR THE S. 469.003 AND TO NOTIFY THE FLORIDAD, E. IN APPLICATION, THERE MAY BE DEED RESTRICTED RDS OF MONROE COUNTY AND THERE MAY BE THE OR OTHER STATE AGENCIES; ARMY CORPS OF INTER THE STANDARDS OF THE USDEP ON STRUCTED URLDING OFFICIAL:	DNS AND WARNINGS ICEMENT' MAY RESULT IN YOUR PAYING TWICE FOR ICOUNTY RECORDER AND A COPY POSTED ON THE JOB SITE ICOUNTY RECORDER AND A COPY POSTED ON THE JOB SITE ICOUNTY RECORDER AND A COPY POSTED ON THE JOB SITE ICOUNTY RECORDER AND A COPY POSTED ON THE JOB SITE ICOUNTY RECORDER AND A NOTICE. ITHE CONSTRUCTION APPLIED FOR IN THIS APPLICATION, IP. OF MY INTENT TO DEMOLISH / REMOVE ASBESTOS. IONS AND / OR ADDITIONAL RESTRICTIONS APPLICABLE TO THIS ADDITIONAL PERMITS REQUIRED FROM OTHER GOVERNMENT IF ENGINEERS OR OTHER FEDERAL AGENCIES.
PART D: STATE OF FLOI  LORIDA STATUTE 713.135: WARNING TO OWNER: YOU  MPROVEMENTS TO YOUR PROPERTY. A NOTICE OF CO  EFORE THE FIRST INSPECTION. IF YOU INTEND TO OB  LORIDA STATUTE 469: ABESTOS ABATEMENT. AS OW  AGREE THAT I WILL COMPLY WITH THE PROVISIONS F  I ADDITION TO THE REQUIREMENTS OF THIS PERMIT A  ROPERTY THAT MAY BE FOUND IN THE PUBLIC RECO  NOTITIES SUCH AS AQUADUCT ATHORITY, FLORIDA DE  EDERAL LAW REQUIRES LEAD PAINT ABATEMENT PE	RIDA OFFICIAL NOTIFICATION UR FAILURE TO RECORD A NOTICE OF COMMEN DIMMENCEMENT MUST BE RECORDED WITH THE BYTAIN FINANCING CONSULT WITH YOUR LENDER INER / CONTRACTOR / AGENT OF RECORD FOR THE S. 469.003 AND TO NOTIFY THE FLORIDAD, E. IN APPLICATION, THERE MAY BE DEED RESTRICTED RDS OF MONROE COUNTY AND THERE MAY BE THE OR OTHER STATE AGENCIES; ARMY CORPS OF INTER THE STANDARDS OF THE USDEP ON STRUCTED URLDING OFFICIAL:	DNS AND WARNINGS ICEMENT' MAY RESULT IN YOUR PAYING TWICE FOR ICOUNTY RECORDER AND A COPY POSTED ON THE JOB SITE ICOUNTY RECORDER AND A COPY POSTED ON THE JOB SITE ICOUNTY RECORDER AND A COPY POSTED ON THE JOB SITE ICOUNTY RECORDER AND A COPY POSTED ON THE JOB SITE ICOUNTY RECORDER AND A COPY POSTED ON THE APPLICATION, IN OF MY INTENT TO DEMOLISH / REMOVE ASBESTOS, IONS AND / OR ADDITIONAL RESTRICTIONS APPLICABLE TO THE ICOUNTY RECORDER AND ADDITIONAL PERMITS REQUIRED FROM OTHER GOVERNMENT IF ENGINEERS OR OTHER FEDERAL AGENCIES.  URES BUILT PRIOR TO 1978.  CBO OR PL EXAM, APPROVAL:
PART D: STATE OF FLOI  LORIDA STATUTE 713.135: WARNING TO OWNER: YOU  MPROVEMENTS TO YOUR PROPERTY. A NOTICE OF CO  EFORE THE FIRST INSPECTION. IF YOU INTEND TO OB  LORIDA STATUTE 469: ABESTOS ABATEMENT. AS OW  AGREE THAT I WILL COMPLY WITH THE PROVISIONS F  I ADDITION TO THE REQUIREMENTS OF THIS PERMIT A  ROPERTY THAT MAY BE FOUND IN THE PUBLIC RECO  NOTITIES SUCH AS AQUADUCT ATHORITY, FLORIDA DE  EDERAL LAW REQUIRES LEAD PAINT ABATEMENT PE	RIDA OFFICIAL NOTIFICATION UR FAILURE TO RECORD A NOTICE OF COMMEN DIMMENCEMENT MUST BE RECORDED WITH THE BYTAIN FINANCING CONSULT WITH YOUR LENDER INER / CONTRACTOR / AGENT OF RECORD FOR THE S. 469.003 AND TO NOTIFY THE FLORIDAD, E. IN APPLICATION, THERE MAY BE DEED RESTRICTED RDS OF MONROE COUNTY AND THERE MAY BE THE OR OTHER STATE AGENCIES; ARMY CORPS OF INTER THE STANDARDS OF THE USDEP ON STRUCTED URLDING OFFICIAL:	DNS AND WARNINGS ICEMENT' MAY RESULT IN YOUR PAYING TWICE FOR ICOUNTY RECORDER AND A COPY POSTED ON THE JOB SITE ICOUNTY RECORDER AND A COPY POSTED ON THE JOB SITE ICOUNTY RECORDER AND A COPY POSTED ON THE JOB SITE ICOUNTY RECORDER AND A COPY POSTED ON THE JOB SITE ICOUNTY RECORDER AND A COPY POSTED ON THE JOB SITE ICOUNTY RECORDER AND A COPY POSTED ON THE JOB SITE ICOUNTY RECORDER AND A COPY POSTED ON THE JOB SITE ICOUNTY RECORDER AND A COPY IN THE JOB SITE ICOUNTY RECORDER AND A COPY POSTED ON THE JOB SITE ICOUNTY RECORD AND A COPY POSTED ON THE JOB SITE ICOUNTY RECORD AND A COPY POSTED ON THE JOB SITE ICOUNTY RECORD AND A COPY POSTED ON THE JOB SITE ICOUNTY RECORD AND A COPY POSTED ON THE JOB SITE ICOUNTY RE
PART D: STATE OF FLOI  LORIDA STATUTE 713.135: WARNING TO OWNER: YOU  MPROVEMENTS TO YOUR PROPERTY. A NOTICE OF CO  EFORE THE FIRST INSPECTION. IF YOU INTEND TO OB  LORIDA STATUTE 469: ABESTOS ABATEMENT. AS OW  AGREE THAT I WILL COMPLY WITH THE PROVISIONS F  I ADDITION TO THE REQUIREMENTS OF THIS PERMIT A  ROPERTY THAT MAY BE FOUND IN THE PUBLIC RECO  NOTITIES SUCH AS AQUADUCT ATHORITY, FLORIDA DE  EDERAL LAW REQUIRES LEAD PAINT ABATEMENT PE	RIDA OFFICIAL NOTIFICATION UR FAILURE TO RECORD A NOTICE OF COMMEN DIMMENCEMENT MUST BE RECORDED WITH THE BYTAIN FINANCING CONSULT WITH YOUR LENDER INER / CONTRACTOR / AGENT OF RECORD FOR THE S. 469.003 AND TO NOTIFY THE FLORIDAD, E. IN APPLICATION, THERE MAY BE DEED RESTRICTED RDS OF MONROE COUNTY AND THERE MAY BE THE OR OTHER STATE AGENCIES; ARMY CORPS OF INTER THE STANDARDS OF THE USDEP ON STRUCTED URLDING OFFICIAL:	DNS AND WARNINGS ICEMENT' MAY RESULT IN YOUR PAYING TWICE FOR ICOUNTY RECORDER AND A COPY POSTED ON THE JOB SITE ICOUNTY RECORDER AND A COPY POSTED ON THE JOB SITE ICOUNTY RECORDER AND A COPY POSTED ON THE JOB SITE ICOUNTY RECORDER AND A COPY POSTED ON THE JOB SITE ICOUNTY RECORDER AND A COPY POSTED ON THE JOB SITE ICOUNTY RECORDER AND A COPY PLICABLE TO THE ICOUNTY INTENT TO DEMOLISH / REMOVE ASBESTOS. INS AND / OR ADDITIONAL RESTRICTIONS APPLICABLE TO THE ICOUNTY INTENT OF THE POSTED ON THE GOVERNMENT IF ENGINEERS OR OTHER FEDERAL AGENCIES. ICOUNTY RECORDER AND A COPY PLICABLE TO THE ICOUNTY INTENT OF THE POSTED ON THE POS



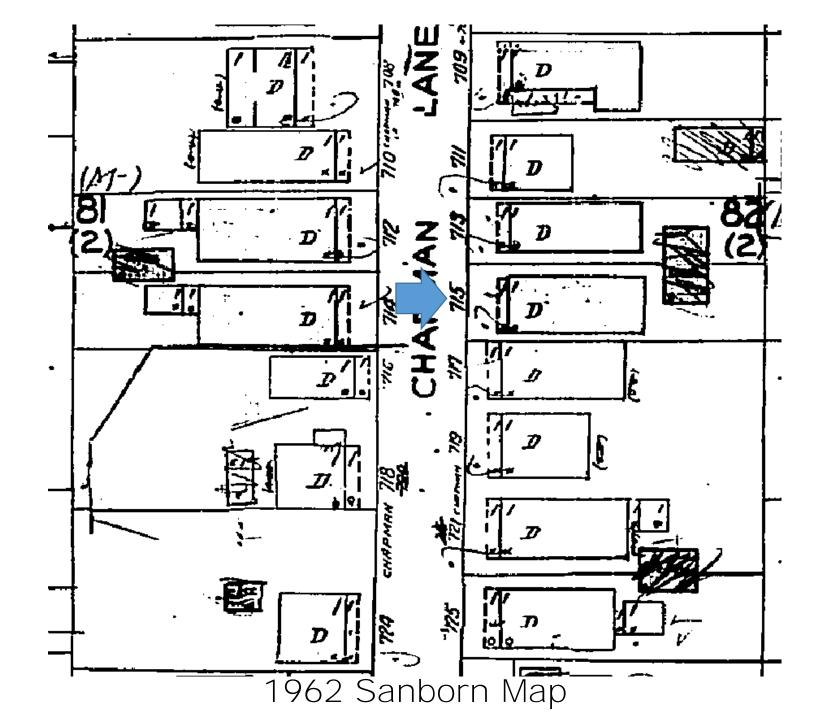
1912 Sanborn Map



1926 Sanborn Map



1948 Sanborn Map



## PROJECT PHOTOS




Property Appraiser's Photograph, c.1965. Monroe County Public Library.


















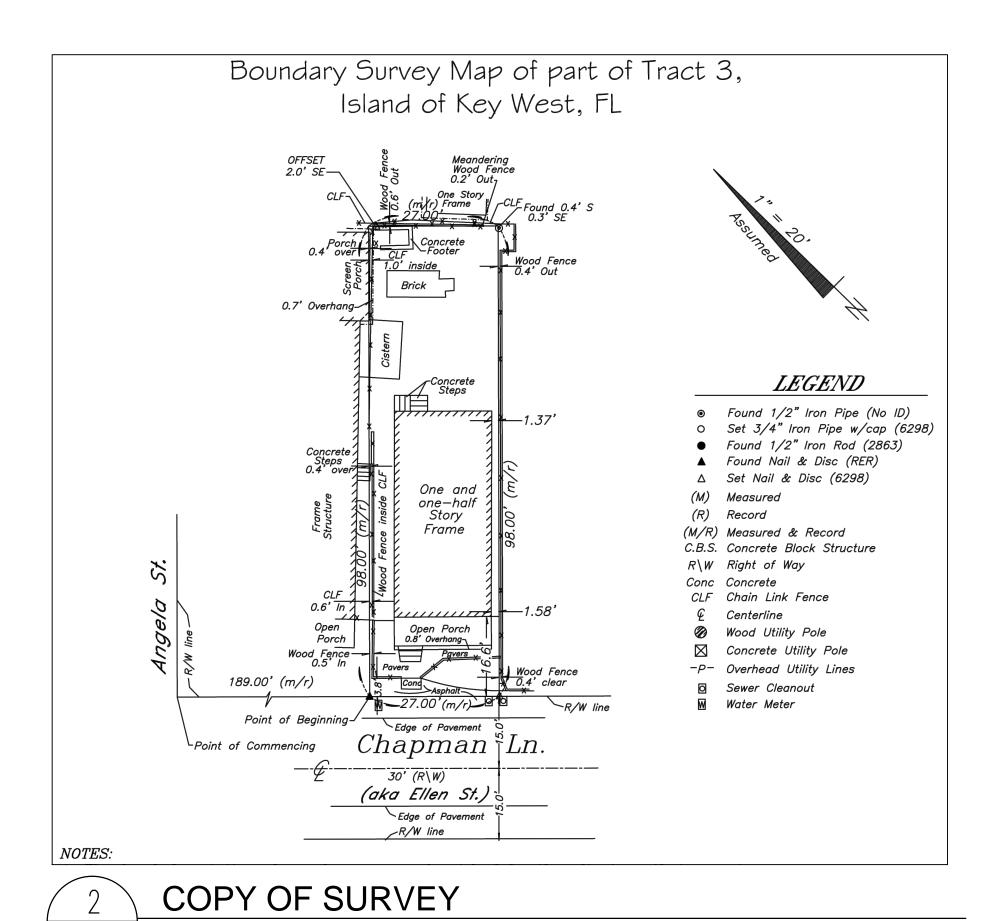


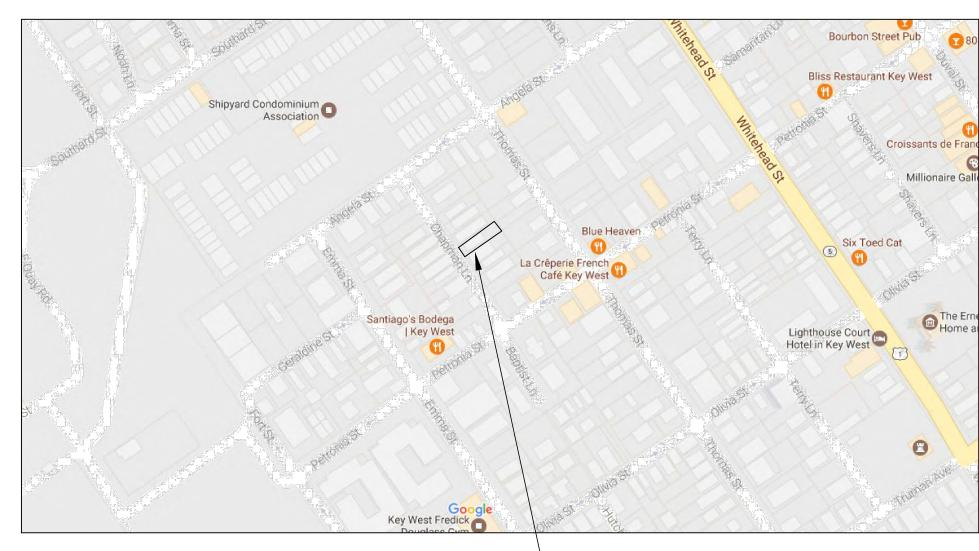






## PROPOSED DESIGN



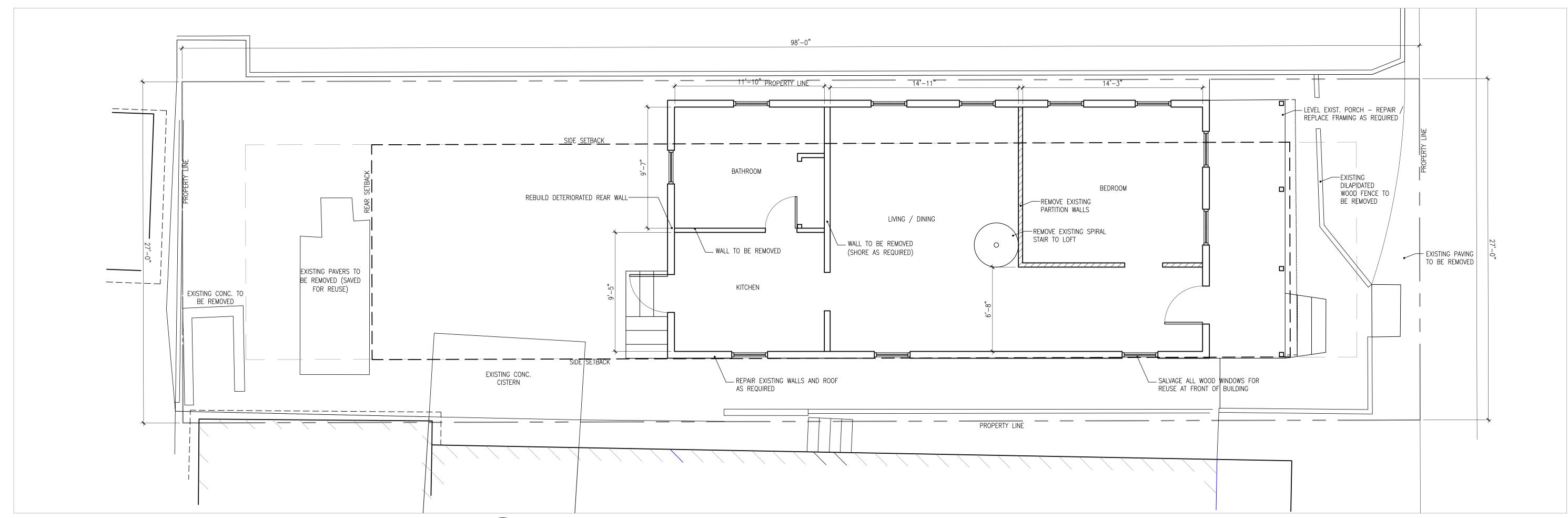


SITE LOCATION

## SITE CALCULATIONS

ZONING DISTRICT: HMDR - FLOOD ZONE: "X"

	ALLOWED	EXISTING	PROPOSED	COMPLIANCE
HEIGHT	30'	20'-6"	20'-6"	Yes
BUILDING COVERAGE	40%	1,015 s.f. (38.3%)	1,058 s.f. (40%)	Yes
IMPERVIOUS SURFACE RATIO	60%	1,249 s.f. (47.2%)	1,299 s.f. (49%)	Yes
LOT SIZE	Min. 4,000 s.f.	2,646 s.f.	N/A	N/A
LOT WIDTH	Min. 40'	27 '	N/A	N/A
LOT DEPTH	Min. 90'	98'	N/A	N/A
FRONT SETBACK	Min. 10'	10'-3"	10'-3"	Yes
SIDE SETBACK (SOUTH)	Min. 5'	1.37'	N/A	Yes
SIDE SETBACK (NORTH)	Min. 7.5'	5'	Yes	Yes
REAR SETBACK	Min. 15'	38'-5.5"	15'	Yes
OPEN SPACE	MIN. 35%	1,249 s.f. (47.2%)	961 s.f.(36.3%)	Yes



EXISTING FIRST FLOOR PLAN - SITE PLAN - DEMO

SCALE: 1/4"=1'-0"

SCALE: N.T.S.

william shepler & associates architecture

201 Front Street, Suite 203 Key West, FL 33040 Tel: 305-890-6191 Email: info@wshepler.com

Consultants:

Submissions / Revisions: H.A.R.C. SUBMISSION: 11.10.17 H.A.R.C. REVISION 1: 11.15.17 H.A.R.C. REVISION 2: 12.12.17

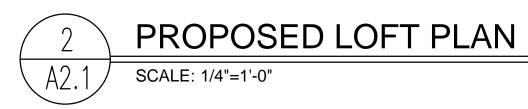
Щ Z

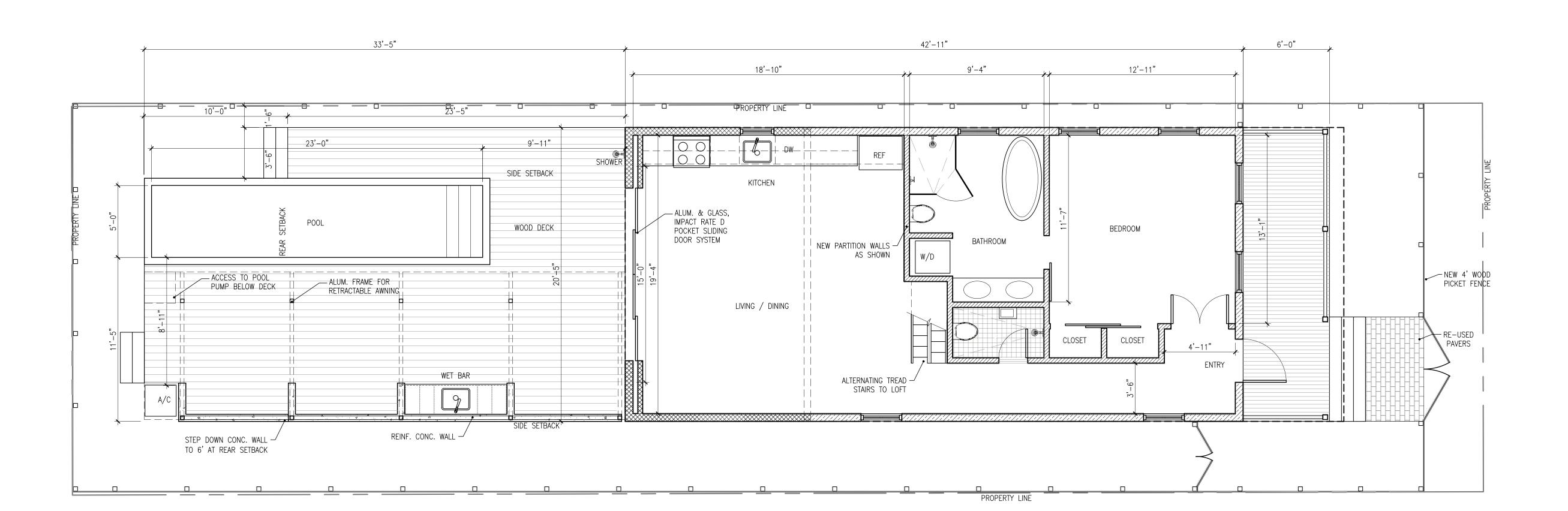
RESIDENTIA Drawing Size | Project #: 17016

5

**EXISTING** SITE / FLOOR

PLAN / SURVEY / CALCS





PROPOPSED FIRST FLOOR PLAN - SITE PLAN SCALE: 1/4"=1'-0"

ANE

APMAN

william shepler & associates

architecture

201 Front Street, Suite 203 Key West, FL 33040

Tel: 305-890-6191 Email: info@wshepler.com

Consultants:

Submissions / Revisions: H.A.R.C. SUBMISSION: 11.10.17 H.A.R.C. REVISION 1: 11.15.17

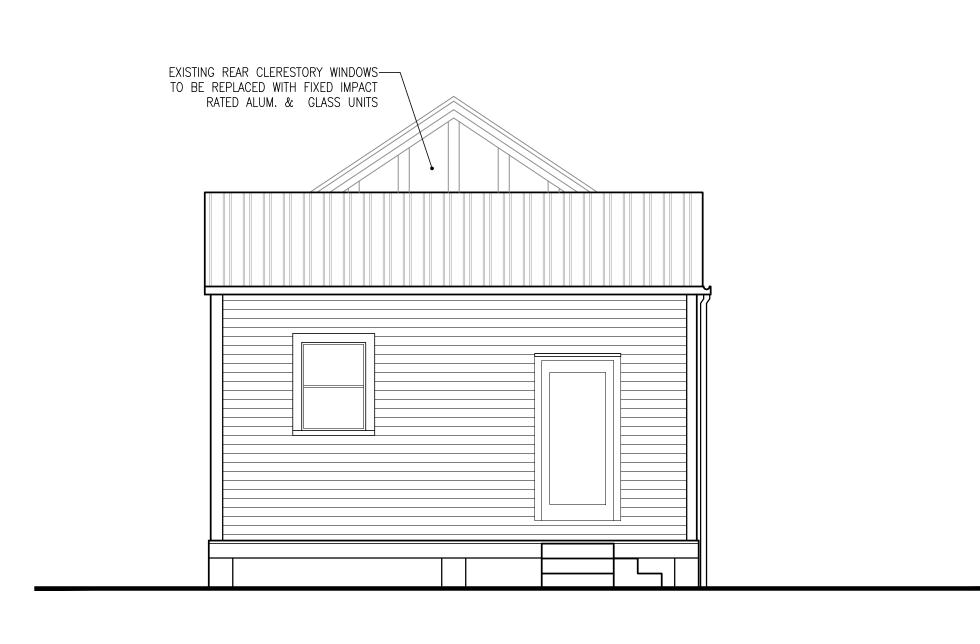
H.A.R.C. REVISION 2: 12.12.17

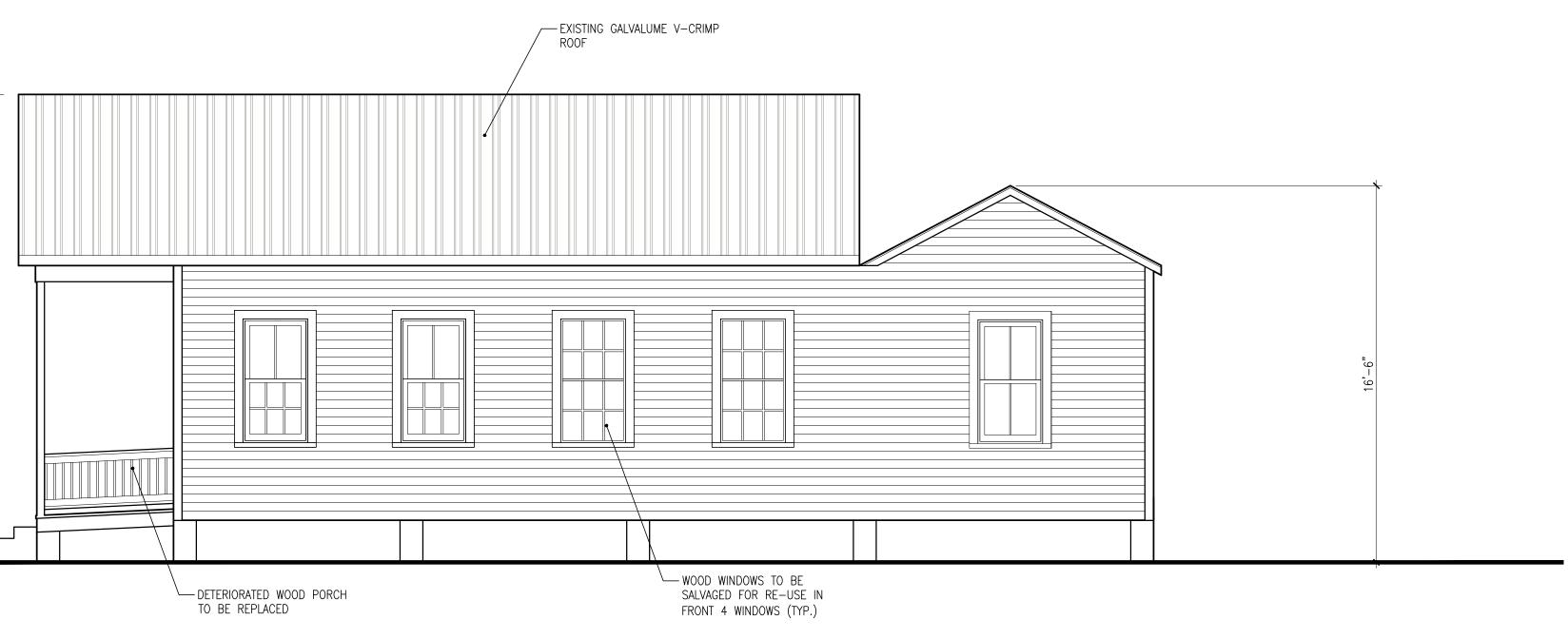
Drawing Size | Project #: 17016

5

**EXISTING &** PROPOSED **FLOOR PLANS** 

RESIDENTIAL



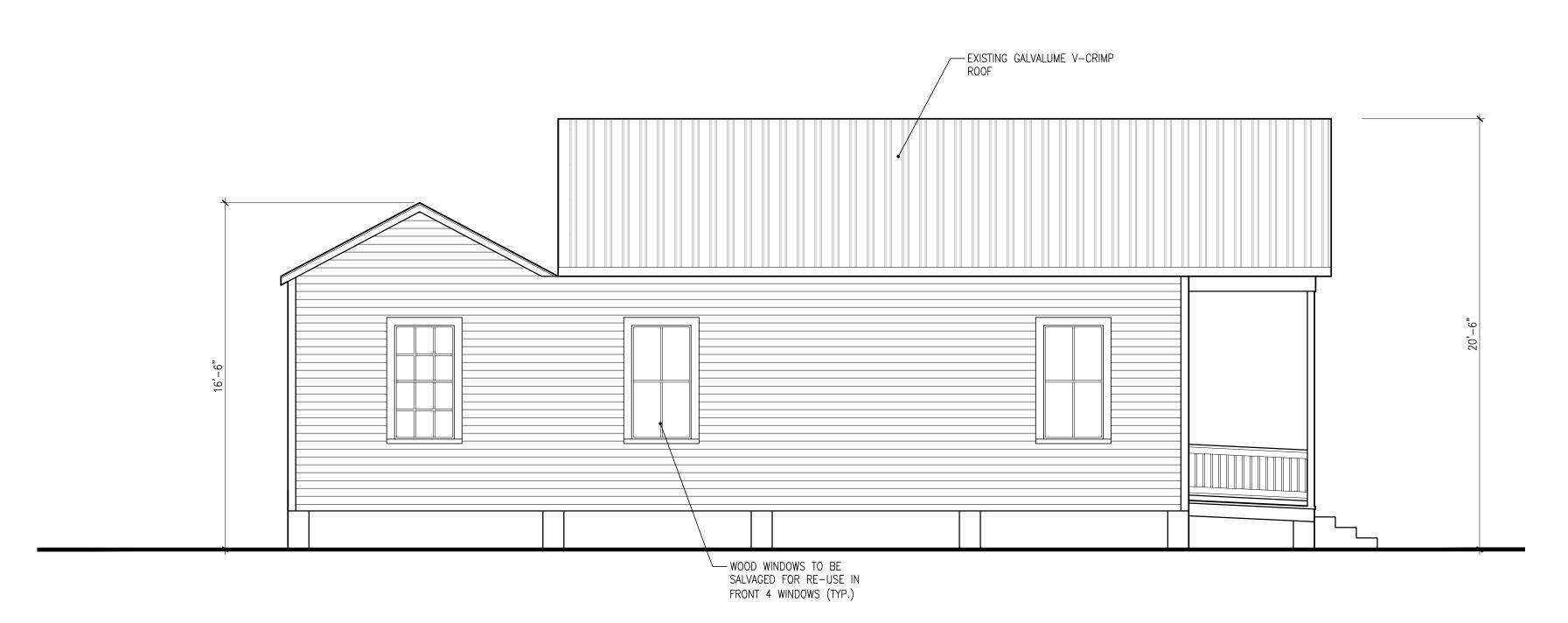


EAST ELEVATION SCALE: 1/4"=1'-0"



SOUTH ELEVATION

SCALE: 1/4"=1'-0"





NORTH ELEVATION SCALE: 1/4"=1'-0"

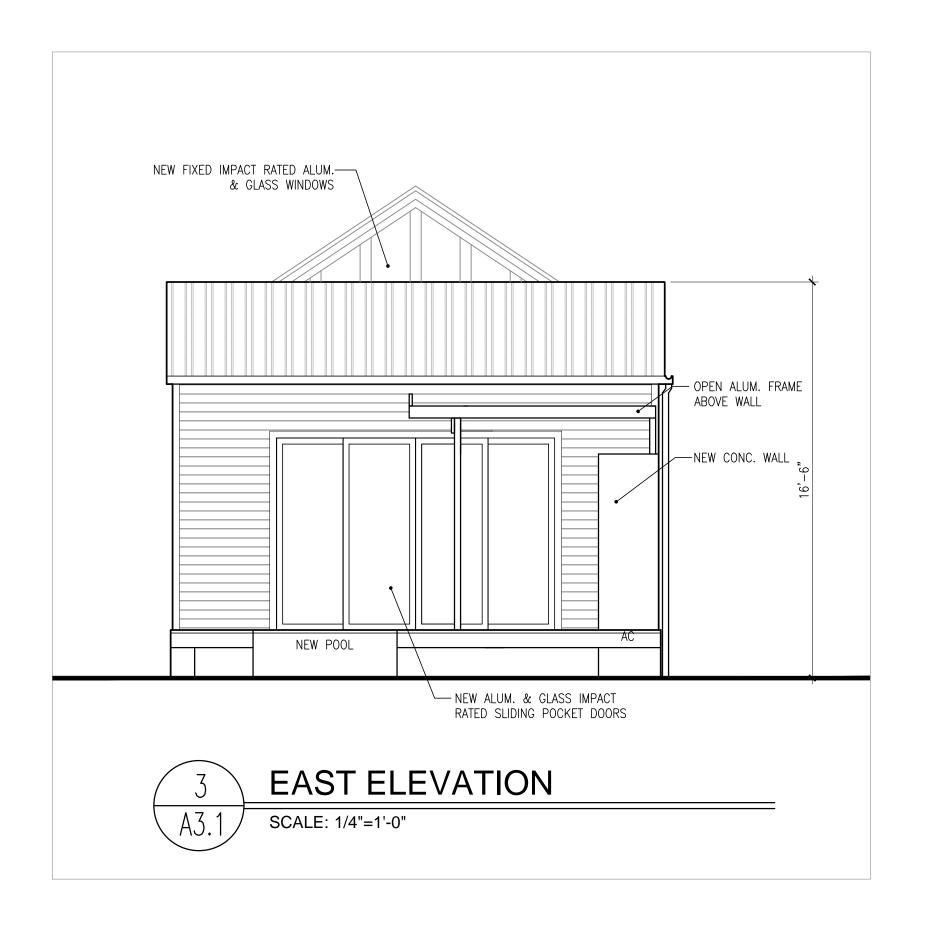


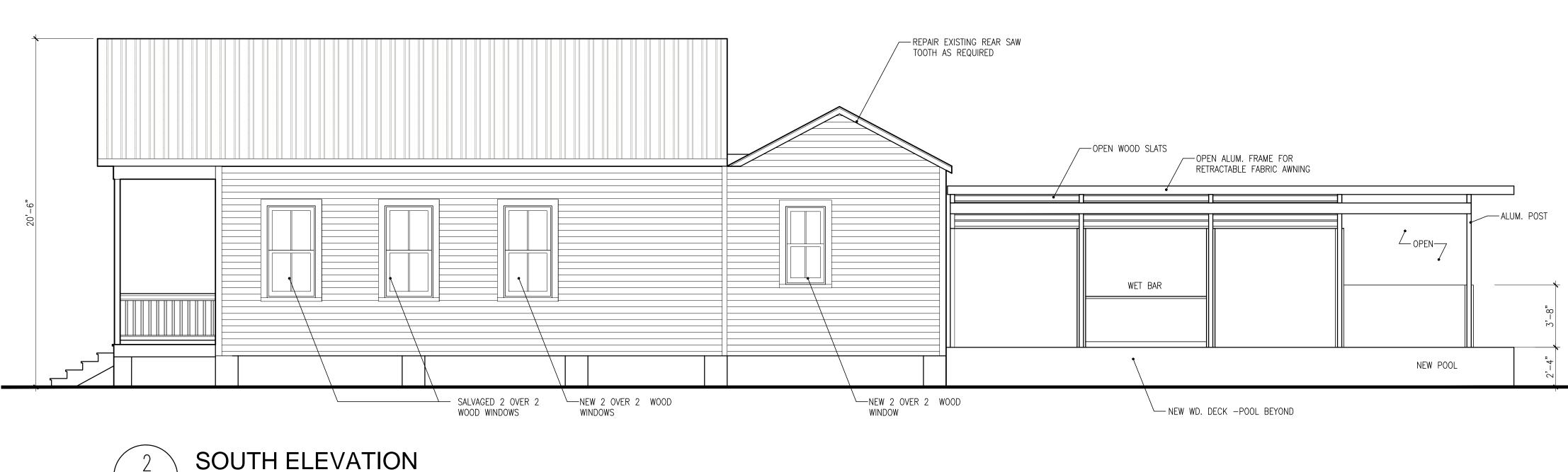
william shepler & associates architecture 201 Front Street, Suite 203 Key West, FL 33040 Tel: 305-890-6191 Email: info@wshepler.com Consultants: Submissions / Revisions: H.A.R.C. SUBMISSION: 11.10.17 H.A.R.C. REVISION 1: 11.15.17 H.A.R.C. REVISION 2: 12.12.17

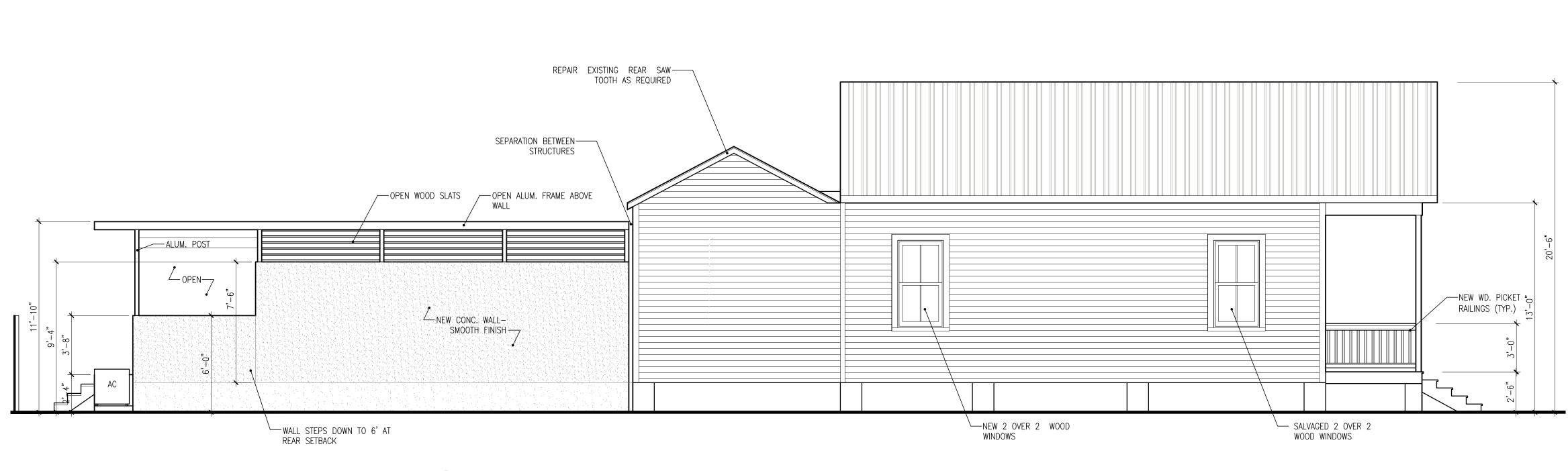
REMODELING

Drawing Size | Project #: 24x36 | 17016

**EXISTING ELEVATIONS** 







NORTH ELEVATION

SCALE: 1/4"=1'-0"

SCALE: 1/4"=1'-0"



william shepler & associates
architecture

201 Front Street, Suite 203
Key West, FL 33040
Tel: 305-890-6191
Email: info@wshepler.com

Seal:

Consultants:

Submissions / Revisions:
H.A.R.C. SUBMISSION: 11.10.17
H.A.R.C. REVISION 1: 11.15.17
H.A.R.C. REVISION 2: 12.12.17

715 CHAPMAN LANE

KEY WEST, FL

RESIDENTIAL REMODELING PROJECT

Drawing Size | Project #: 24x36 | 17016

PROPOSED

ELEVATIONS

Sheet Number:

A-3

The Historic Architectural Review Commission will hold a public hearing at 5:30 p.m., December 19, 2017 at Key West City Hall, 1300 White Street, Key West, Florida. The purpose of the hearing will be to consider a request for:

RENOVATIONS TO HOUSE, INCLUDING PORCH REPAIR, NEW REAR ADDITION, POOL, DECK, AND FENCES. DEMOLITION OF REAR SAWTOOTH ADDITION.

## FOR-#715 CHAPMAN LANE

**Applicant – William Shepler** 

**Application #H17-03-0019** 

If you wish to see the application or have any questions, you may visit the Planning Department during regular office hours at 1300 White Street, call 305-809-3975 or visit our website at www.cityofkeywest-fl.gov.

## THIS NOTICE CAN NOT BE REMOVED FROM THE SITE UNTIL HARC FINAL DETERMINATION

ADA ASSISTANCE: It is the policy of the City of Key West to comply with all requirements of the Americans with Disabilities Act (ADA). Please call the TTY number at 800-955-8771 or 800-955-8770 (Voice) or the ADA Coordinator at 305-809-3731 at least five business days in advance for sign language interpreters, assistive listening devices, or materials in accessible format.

# PROPERTY APPRAISER INFORMATION



## Disclaimer

The Monroe County Property Appraiser's office maintains data on property within the County solely for the purpose of fulfilling its responsibility to secure a just valuation for ad valorem tax purposes of all property within the County. The Monroe County Property Appraiser's office cannot guarantee its accuracy for any other purpose. Likewise, data provided regarding one tax year may not be applicable in prior or subsequent years. By requesting such data, you hereby understand and agree that the data is intended for ad valorem tax purposes only and should not be relied on for any other purpose.

By continuing into this site you assert that you have read and agree to the above statement.

## Summary

Parcel ID 00013540-000000 Account # 1013927 Property ID 1013927 Millage Group 11KW

Location 715 CHAPMAN LN, KEY WEST

Address

KW PT LOT-9 SQR2 TR3 G34-268/71 OR792-1726 OR812-1690 OR908-211 Legal Description OR1091-1405 OR1089-2405/13WILL OR1233-763/64C/T OR1344-1518/19

OR1730-96/97 OR1979-1869/70 OR2542-38C/T OR2609-1202/03

OR2822-1058/59C/T OR2839-416/17 (Note: Not to be used on legal documents)

Neighborhood

**Property Class** 

SINGLE FAMILY RESID (0100)

Subdivision

Sec/Twp/Rng 06/68/25 Affordable No

Housing



## Owner

RING JONATHA P PO Box 40250 Austin TX 78704

## **Valuation**

	2017	2016	2015	2014
+ Market Improvement Value	\$81,046	\$73,575	\$76,235	\$76,192
+ Market Misc Value	\$1,690	\$5,000	\$4,464	\$4,213
+ Market Land Value	\$408,807	\$321,939	\$203,538	\$166,715
= Just Market Value	\$491,543	\$400,514	\$284,237	\$247,120
= Total Assessed Value	\$491,543	\$299,015	\$271,832	\$247,120
- School Exempt Value	\$0	\$0	\$0	\$0
= School Taxable Value	\$491,543	\$400,514	\$284,237	\$247,120

## Land

Land Use	Number of Units	Unit Type	Frontage	Depth
RESIDENTIAL DRY (010D)	2,646.00	Square Foot	27	98

## **Buildings**

**Building ID Exterior Walls WD FRAME** 1 STORY ELEV FOUNDATION Style Year Built 1928 **Building Type** S.F.R. - R1/R1 EffectiveYearBuilt 1980 Gross Sq Ft 1220 Foundation **CONCR FTR** Finished Sq Ft 860 Roof Type GABLE/HIP Roof Coverage Stories 1 Floor METAL Flooring Type Condition AVERAGE CONC S/B GRND Heating Type NONE with 0% NONE Perimeter 126 Functional Obs 0 **Bedrooms** 2 Economic Obs 0 **Full Bathrooms** Depreciation % **Half Bathrooms** 0 Interior Walls WALL BD/WD WAL 450 Grade Number of Fire Pl

Code	Description	Sketch Area	Finished Area	Perimeter
FAT	FINISHED ATTIC	240	0	64
FLA	FLOOR LIV AREA	860	860	126
OPF	OP PRCH FIN LL	120	0	52
TOTAL		1.220	860	242

12/12/2017, 4:03 PM 1 of 4

## Yard Items

Description	Year Built	Roll Year	Quantity	Units	Grade
CH LINK FENCE	1994	1995	1	352 SF	1
FENCES	1994	1995	1	779 SF	2

## Sales

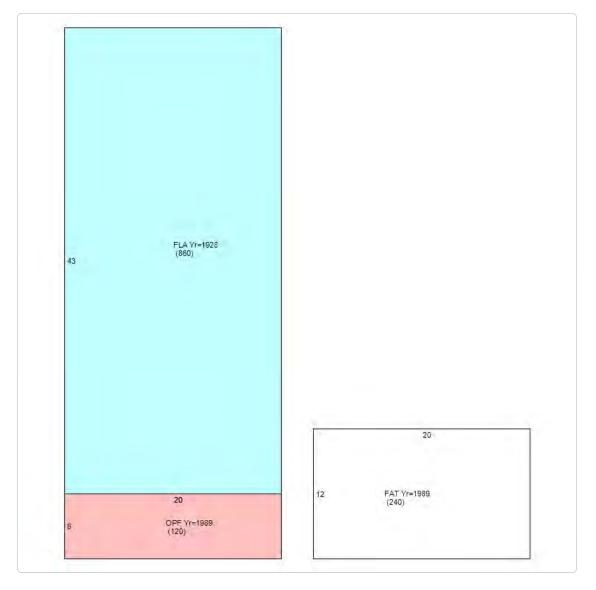
Sale Date	Sale Price	Instrument	Instrument Number	Deed Book	Deed Page	Sale Qualification	Vacant or Improved
2/9/2017	\$532,500	Warranty Deed	2110340	2839	416	02 - Qualified	Improved
10/21/2016	\$435,000	Certificate of Title	2096870	2822	1058	12 - Unqualified	Improved
1/14/2013	<b>\$</b> 0	Quit Claim Deed		2609	1202	11 - Unqualified	Improved
11/15/2011	\$100	Certificate of Title		2542	38	12 - Unqualified	Improved
3/1/2004	\$475,000	Warranty Deed		1979	1869	Q - Qualified	Improved
9/27/2001	\$240,000	Warranty Deed		1730	0096	Q - Qualified	Improved
3/1/1995	\$95,000	Warranty Deed		1344	1518	Q - Qualified	Improved
5/1/1980	\$35,000	Warranty Deed		812	1690	Q - Qualified	Improved

## **Permits**

Number <b>≑</b>	Date Issued <b>♦</b>	Date Completed <b>♦</b>	Amount <b>♦</b>	Permit Type ◆	Notes <b>♦</b>
04-0609	3/2/2004	8/2/2004	\$1,850		PAINT ROOF
9700332	2/1/1997	8/1/1997	\$300		ELECTRICAL
9600670	2/1/1996	8/1/1996	\$850		RENOVATION
B952389	7/1/1995	12/1/1995	\$750		400 S.F. WD.DECK
B951066	4/1/1995	12/1/1995	\$700		REPAIRS
B950856	3/1/1995	12/1/1995	\$1,000		REPAIRS,PAINT & WOOD FEN

## Sketches (click to enlarge)

2 of 4 12/12/2017, 4:03 PM

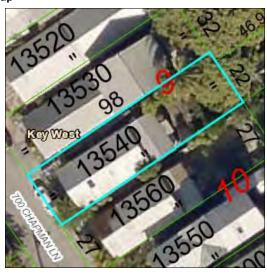


## **Photos**



3 of 4 12/12/2017, 4:03 PM

## Мар



No data available for the following modules: Commercial Buildings, Mobile Home Buildings, Exemptions.

The Monroe County Property Appraiser's office maintains data on property within the County solely for the purpose of fulfilling its responsibility to secure a just valuation for ad valorem tax purposes of all property within the County. The Monroe County Property Appraiser's office cannot guarantee its accuracy for any other purpose. Likewise, data provided regarding one tax year may not be applicable in prior or subsequent years. By requesting such data, you hereby understand and agree that the

Last Data Upload: 12/12/2017 3:58:55 AM

Schneider

Developed by
The Schneider
Corporation

4 of 4