

Historic Architectural Review Commission Staff Report for Item 13

To: Chairman Bryan Green and Historic Architectural Review

Commission Members

From: Kelly Perkins, MHP

HARC Assistant Planner

Meeting Date: January 23, 2018

Applicant: Rick Milelli

Application Number: H17-03-0055

Address: #815 Whitehead Street

.....

Description of Work:

Demolition of rear shed.

Site Facts:

The main structure in the site is a contributing resource to the historic district. The one-story, Bungalow house first appears on the 1926 Sanborn map as part of a development of five Bungalow houses, all of which still stand today. The shed to be demolished does not appear on any historic maps or photographs.

This property received a variance from Planning Board on November 16, 2017 for this project for building coverage, side yard setbacks, and impervious surface.

Guidelines Cited in Review:

Sec. 102-217 (2): Demolition of non-historic or non-contributing buildings.

Sec. 102-218 (b): Criteria for demolitions.

Staff Analysis

As there is no evidence that the existing shed is historic, therefore demolition of the shed meets the following criteria:

- (1) The demolition will not diminish the overall historic character of a district or neighborhood;
- (2) Nor will it destroy the historic relationship between buildings or structures and open space.
- (3) This demolition will not affect the front building façade.
- (4) Staff does not believe elements that are proposed to be demolished will qualify as contributing as set forth in Sec. 1021-62(3).

Therefore, this request can be considered for demolition. As the shed is not historic, only one reading is required for demolition.

APPLICATION

HARC MAJOR PROJECTS CERTIFICATE OF APPROPRIATENESS

\$400 NON-REFUNDABLE BASE APPLICATION FEE - OTHER FEES MAY BE APPLICABLE



City of Key West

1300 WHITE STREET KEY WEST, FLORIDA 33040

HARC COA #	REVISION #	INITIAL & DATE	
17-00300055			
FLOOD ZONE	ZONING DISTRICT	BLDG PERMIT #	Т

A PRE-APPLICATION MEETING WITH HARC STAFF IS REQUIRED PRIOR TO SUBMITTAL

ADDRESS OF PROPOSED PROJECT:	815 Whitehead	
NAME ON DEED:	Dave Amendt	PHONE NUMBER 517 - 290 - 885
OWNER'S MAILING ADDRESS:	532 Riverfront Way EMAIL davidament Ch	
	Knoxville TN 37915	
APPLICANT NAME:	Rrek Milelli	PHONE NUMBER 305-243-33-63
APPLICANT'S ADDRESS:	201 Frunt St Stc 207	EMAIL rmilelli e mefikeys.com
	Icey West FL 33040 29	DI)
APPLICANT'S SIGNATURE:	Icey West FL 33040 139	DATE 11/27/17
ANY PERSON THAT MAKES CHANGE		ROPRIATENESS MUST SUBMIT A NEW APPLICATION.
PROJECT INVOLVES A CONTRIBUTING PROJECT INVOLVES A STRUCTURE TH	STRUCTURE: YES NO INVOL AT IS INDIVIDUALLY LISTED ON THE NATIONA	RUCTURE ELEVATION OF A STRUCTURE LVES A HISTORIC STRUCTURE: YES NO AL REGISTER: YES NO RNSIONS, SQUARE FOOTAGE, LOCATION, ETC.
	dew covered porch over an	existing deck. Construct a
MAIN BUILDING: New porch r	out will be attached to man	in building
	AND	
DEMOLITION (PLEASE FILL OUT AND A	Demo	Open: KEYWWXD Type: RP Drawer: 1
shed located on exter	iv rear deck	Date: 12/13/17 50 Receipt no: 4490 2017 300055
		PT
	Page 1 of 2	CK CHECK 5928 \$500.00

Trans date: 12/13/17 Time: 15:29:27

APPLICATIONS MUST BE SUBMITTED IN PERSON WITH HARD COPIES BY 3PM ON THE SCHEDULED DEADLINE PLEASE SEND AN ELECTRONIC COPY OF ALL DOCUMENTS TO HARC@CITYOFKEYWEST-FL.GOV

ACCESSORY STRUCTU	RE(S): New Ex12	- pool	and pool cabana		
PAVERS:			FENCES:		
DECKS:			PAINTING:		
SITE (INCLUDING GRAD	ING, FILL, TREES, ETC):		POOLS (INCLUDING EQUIPMENT): 8x12 pool and pool equipme	ent	
ACCESSORY EQUIPMENT (GAS, A/C, VENTS, ETC.):			OTHER:		
OFFICIAL USE ONLY:		HARC COM	MISSION REVIEW E	EXPIRES ON:	
MEETING DATE:	APPROVED NO	EDDEFERRED FOR FUTURE CONSIDERATION	INITIAL:		
MEETING DATE:	APPROVEDNO	APPROVEDNOT APPROVEDDEFERRED FOR FUTURE CONSIDERATION			
REASONS OR CONDITIONS:					
STAFF REVIEW COMMENTS:					
FIRST READING FOR DEMO:			SECOND READING FOR DEMO:		
HARC STAFF SIGNATURE ANI			HARC CHAIRPERSON SIGNATURE AND DATE:		

THIS APPLICATION MAY BE REVIEWED BY PLANNING DEPARTMENT STAFF.

CITY OF KEY WEST CERTIFICATE OF APPROPRIATENESS APENDIX FOR DEMOLITIONS APPLICATION NUMBER H-



This document applies only to those properties located within the City of Key West Historic Zoning Districts, properties outside the historic zoning districts which are listed as contributing in the Historic Architectural Survey and or properties listed in the National Register of Historic Places.

Applications must meet or exceed the requirements outlined by the Secretary of the Interior's Standards for Rehabilitation and Guidelines for Rehabilitation and the Key West's Historic Architectural Guidelines. Once submitted, the application shall be reviewed by staff for completeness and scheduled for presentation to the Historic Architectural Review Commission for the next available meeting, unless the demolition request is for a *bona fide* Code Compliance case, in which case staff may review and approve the demolition request. The applicant must be present at this meeting. Any person that makes changes to an approved Certificate of Appropriateness must submit a new application with such modifications.

The filing of this application does not ensure approval as submitted. Applications that do not possess the required submittals or documentation will be considered incomplete and will not be reviewed for approval.

CRITERIA FOR DEMOLITIONS

Before any Certificate of Appropriateness may be issued for a demolition request, the Historic Architectural Review Commission must find that the following requirements are met (please review and comment on each criterion that applies);

demoli	subject of the application is a contributing or historic building or structure, then it should not be shed unless its condition is irrevocably compromised by extreme deterioration or it does not meet the following criteria:
(a)	The existing condition of the building or structure is irrevocably compromised by extreme deterioration.
OR THAT THE BU	JILDING OR STRUCTURE;
(a)	Embodies no distinctive characteristics of a type, period, or method of construction of aesthetic or historic significance in the city and is not a significant and distinguishable building entity whose components may lack individual distinction.
	The shed has no distinctive characteristics.
(b)	Is not specifically associated with events that have made a significant contribution to local, state, or national history.
	No.

c)	Has no significant character, interest, or value as part of the development, heritage, or cultural characteristics of the city, state or nation, and is not associated with the life of a person significant in the past.
d)	Is not the site of a historic event with a significant effect upon society. No
e)	Does not exemplify the cultural, political, economic, social, or historic heritage of the city.
)	Does not portray the environment in an era of history characterized by a distinctive architectural style.
)	If a part of or related to a square, park, or other distinctive area, nevertheless should not be developed or preserved according to a plan based on the area's historic, cultural, natural, or architectural motif.
)	Does not have a unique location or singular physical characteristic which represents an established and familiar visual feature of its neighborhood or of the city, and does not exemplify the best remaining architectural type in a neighborhood. No
i)	Has not yielded, and is not likely to yield, information important in history.

CITY OF KEY WEST CERTIFICATE OF APPROPRIATENESS APENDIX FOR DEMOLITIONS



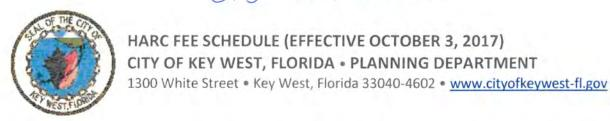
APENDIX FOR DEMOLITIONS
APPLICATION NUMBER H-__-_-

(2) For a contributing historic or noncontributing building or structure, a complete construction plan for the site is approved by the Historic Architectural Review Commission.
(a) A complete construction plan for the site is included in this application
Yes Number of pages and date on plans
O No Reason
criteria will also be reviewed by the Historic Architectural Review Commission for proposed demolitions. The shall not issue a Certificate of Appropriateness that would result in the following conditions (please review t on each criterion that applies);
(1) Removing buildings or structures that are important in defining the overall historic character of a district or neighborhood so that the character is diminished.
(2) Removing historic buildings or structures and thus destroying the historic relationship between buildings or structures and open space; and N/A
(3) Removing an historic building or structure in a complex; or removing a building facade; or removing a significant later addition that is important in defining the historic character of a site or the surrounding district or neighborhood.
(4) Removing buildings or structures that would otherwise qualify as contributing.

Nothing in this application is intended to alter the authority of the Building Official to condemn for demolition dangerous buildings, as provided in Section 102-218 of the Land Development Regulations and Chapter 14 of the Code of Ordinances.

receiving a Certificate of Appropriateness, I realiz proceeding with the work outlined above and that	the work shall conform to all applicable laws of this jurisdiction. By the that this project will require a Building Permit, approval PRIOR to there will be a final inspection required under this application. I also ificate of Appropriateness must be submitted for review. \ \ \ \ \ \ \ \ \ \ \ \ \ \ \ \ \ \
	FICE USE ONLY DING DESCRIPTION:
Contributing Year built Style Not listed Year built Comme	Listed in the NRHPYear
Reviewed by Staff on Notice of hearing posted First reading meeting date Second Reading meeting date TWO YEAR EXPIRATION DATE	Staff Comments

815 Whitehead



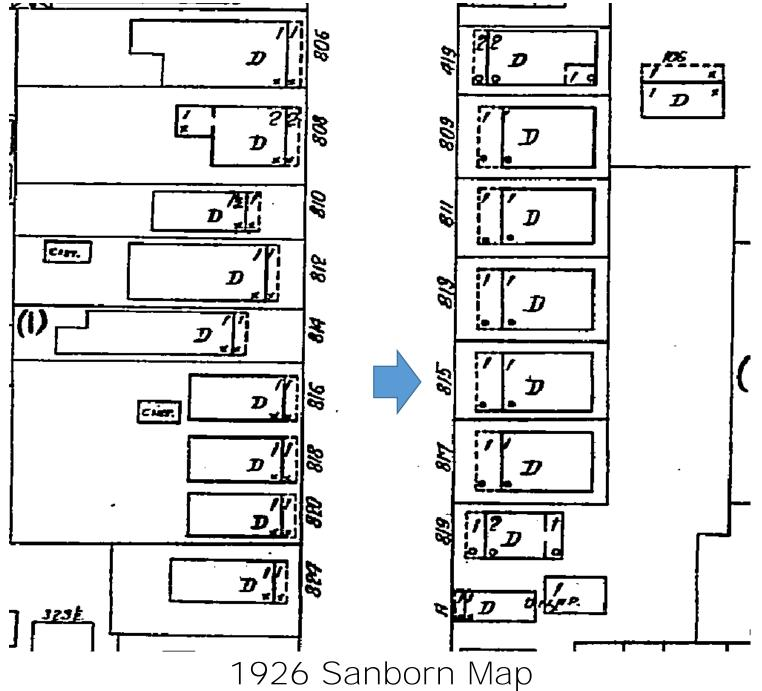
CERTIFICATE OF APPROPRIATENESS PRE-APPLICATION FORM FOR PROJECTS TO BE REVIEWED BY COMMISSION

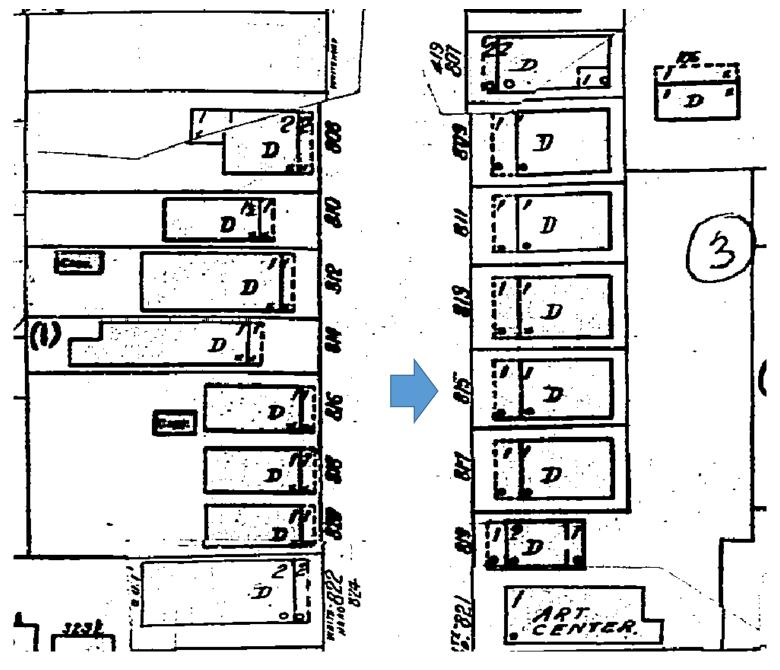
This form must be submitted with your application

Application Type	Current Fees	Code
Major Projects Base Fee- Commission review projects		
Plus the Following Schedule if The Project Proposes:	\$400.00	H2
Demolition of non-historic or non-contributing structures	\$100.00	H4
Demolition of historic or contributing structures	\$200.00	HA
Relocation of a structure on its current site	\$200.00	НВ
Relocation of a structure on another site	\$300.00	HC
Request of non-contributing value	\$300.00	HD
Nomination for contributing resource or review a nomination for the National Register of Historic Places	\$150.00	HE
Mural Projects	\$100.00	HG
Verification Letter for Historic Status	\$400.00	Н9
Economic Hardship Application Fee		
Residential Owner with Homestead	\$15.00	HJ
Residential Owner without Homestead	\$50.00	HK
All Commercial properties	\$100.00	HL
All Fees Will Be Double For All After The Fact Projects	\$ x2	HF

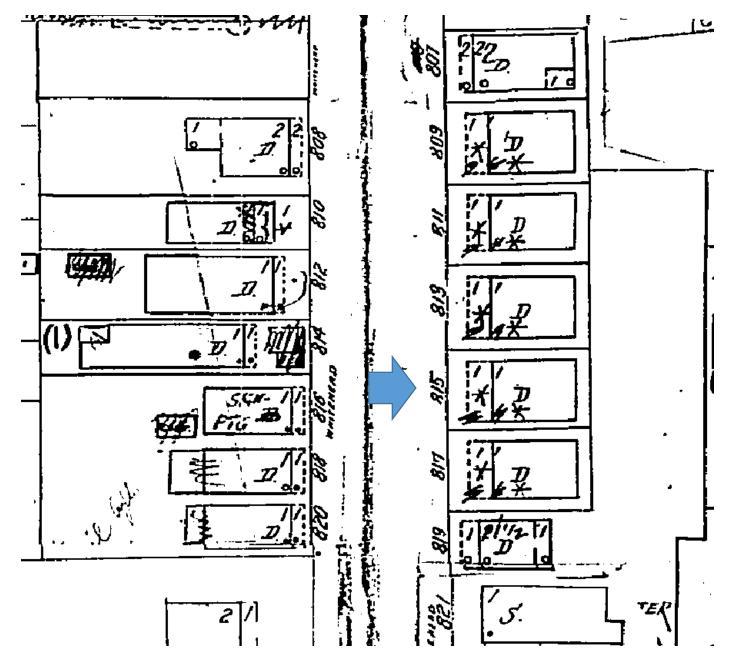
TOTAL OF APPLICATION FEE: \$ 500

Need Survey, Photos	
Date of Pre-Application Meeting: 1/27/17	
By Staff: Ally Herri	





1948 Sanborn Map



1962 Sanborn Map

PROJECT PHOTOS



Property Appraiser's Photograph, c.1965. Monroe County Public Library.

1. Front Elevation Photograph:



Prepared by Meridian Engineering, LLC

2. Rear Elevation Photograph:

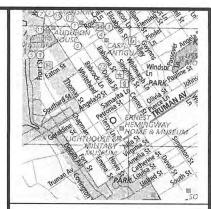


3. Side Elevation Photograph:



Prepared by Meridian Engineering, LLC

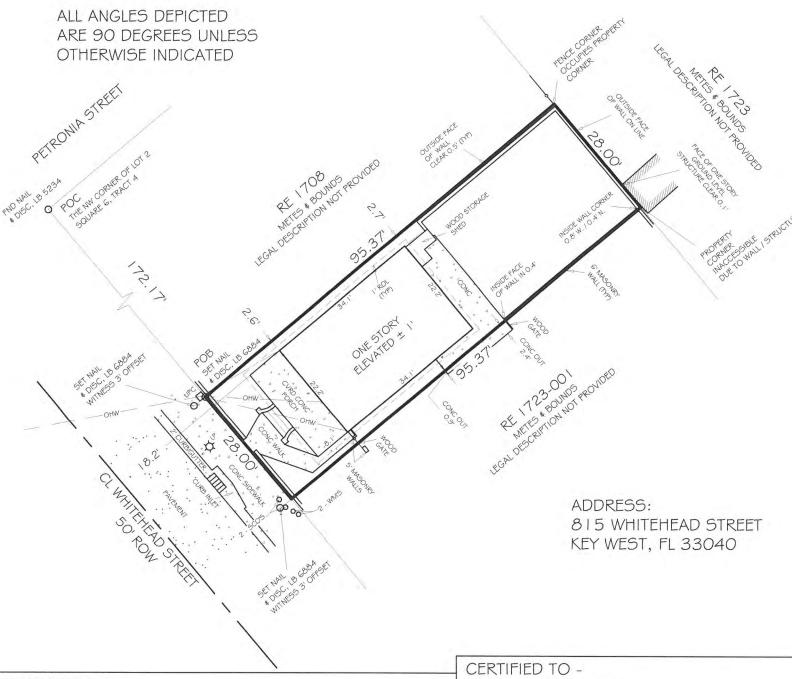
MAP OF BOUNDARY SURVEY PART LOT 2, SQUARE 6, TRACT 4 SIMONTON WALL'S ADDITION ON THE ISLAND OF KEY WEST



LOCATION MAP - NTS

SCALE: I" = 20'

BEARING BASE: DERIVED FROM DEED BOOK "H", PAGE 669 THE SWLY BOUNDARY LINE OF LOT 2, S40°E



LEGAL DESCRIPTION -

On the Island of Key West and being a part of Lot 2, Square 6, Tract 4 of SIMONTON & WALL'S ADDITION, as recorded in Deed Book "H" at Page 669, of the Public Records of Monroe County, Florida, and being more particularly described by metes and bounds as follows:

COMMENCE at the northwest corner of the said Lot 2 and run thence Southeasterly along the Southwesterly boundary of said Lot 2 and the Northeasterly right of way of Whitehead Street for a distance of 172.17 feet to the Point of Beginning of the parcel of land being described herein; thence from said Point of Beginning continue Southeasterly for a distance of 28 feet;

thence run Northeasterly and perpendicular of the said Whitehead Street for a distance of 95.37 feet;

thence run Northwesterly and parallel with the said Whitehead Street for a distance of 28 feet;

thence run Southwesterly for a distance of 95.37 feet back to the Point of Beginning.

RANDALL W. and DAWN R. CLINE
CHICAGO TITLE INSURANCE COMPANY, INC.
FIRST AMERICAN TITLE COMPANY
WELLS FARGO, its successors and/or assigns, ATIMA
FELDMAN KOENIG HIGHSMITH \$ VAN LOON, P.A.

NOTE: FOUNDATIONS BENEATH THE SURFACE ARE NOT SHOWN, MEASURED DIMENSIONS EQUAL PLATTED OR DESCRIBED DIMENSIONS UNLESS INDICATED OTHERWISE. THE FOLLOWING IS A LIST OF ABBREVIATIONS THAT MAY BE FOUND ON THIS SHEET.

BFP = BACK-FLOW PREVENTER
CL = CENTERLINE
CLF = CHAINLINK FENCE
CM = CONCRETE MONUMENT
CONG = CONCRETE
CVRD = COVERED
DELTA = CENTRAL ANGLE
DEASE = DRAINAGE EASEMENT
EL = ELEVATION
ENCL = ENCLOSURE
ENCR = ENCROACHMENT
EOP = EDGE OF PAVEMENT
FFE = FINISHED PLOOR ELEVATION
FH = FIRE HYDRANT
FI = FENCE INSIDE
FND = FOUND
FO = FENCE OUTSIDE
FOL = FENCE OUTSIDE
FOL = GUY WIRE

IP = IRON PIPE
IR = IRON ROD
L = ARC LENGTH
LS = LANDSCAPING
MB = MAILBOX
MEAS = MEASURED
NOVD = NATIONAL GEODETIC
VERTICAL DATUM (1929)
NTS = NOT TO SCALE
OHW = OVERHEAD WRES
PC = POINT OF CURVE
PCC = POINT OF COMPOUND CURVE
PCC = POINT OF COMPOUND CURVE
PCC = POINT OF COMPOUND CURVE
PCP = PERMANENT CONTROL POINT
PK = PARKER KALON NAIL
PL = PROPERTY LINE
POB = POINT OF INTERSECTION
PCC = POINT OF INTERSECTION
PCC = POINT OF COMMENCEMENT

PRC = POINT OF REVERSE CURVE
PRM = PERMANENT REFERENCE
MONUMENT
T = POINT OF TANGENT
R = RADIUS
RCS = RESIDENCE
ROL = ROOF OVERHANG LINE
ROW = RIGHT OF WAY
ROWL = RIGHT OF WAY
LINE
SCO = SANITARY CLEAN-OUT
TBM = TEMPORARY BENCHMARK
TS = TRAFFIC SIGN
TYP = TYPICAL
UEASE = UTILITY EASEMENT
UPC = CONCRETE UTILITY POLE
UPW = WOOD UTILITY POLE
WDF = WOOD FENCE
WM = WATER METER
WV = WATER METER

NOTE: LEGAL DESCRIPTIONS HAVE BEEN FURNISHED BY THE CLIENT OR HIS/HER REPRESENTATIVE, PUBLIC RECORDS HAVE NOT BEEN RESEARCHED BY THE SURVEYOR TO DETERMINE THE ACCURACY OF THESEDESCRIPTIONS NOR HAVE ADJOINING PROPERTIES BEEN RESEARCHED TO DETERMINE OVERLAPS OR HIATUS.

SCALE:	1"=20'			
FIELD WORK DATE	C	5/27/	08	
REVISION DATE		-/-/-		
SHEET	ļ	OF	1	
DRAWN BY:		KB		
CHECKED BY:		RR		
INVOICE NO .	8	0522	03	

I HEREBY CERTIFY THAT THIS SURVEY WAS MADE UNDER MY RESPONSIBLE CHARGE AND MEETS THE MINIMUM TECHNICAL STANDARDS AS SET FORTH BY THE FLORIDA BOARD OF PROFESSIONAL SURVEYORS AND MAPPERS IN CHAPTER 6 I 6 I 7 - 6, FLORIDA ADMINISTRATIVE CODE, PURSUANT TO SECTION 472.027, FLORIDA STATUTES. THIS SURVEY, WHEN SCHEDULE B HAS BEEN PROVIDED MEETS THE PROVISIONS OF FLORIDA ENDORSEMENT FORM 9, SUBPARAGRAPH I (B) I (SETBACKS), I (B)3(ENCROACHMENTS), \$ I (B)4(EASEMENTS), SCHEDULE "B" HAS NOT BEEN PROVIDED.

NOT VALID WITHOUT THE SIGNATURE AND THE RAISED SEAL OF A FLORIDA SURVEYOR AND MAPPER



PROFESSIONAL SURVEYOR AND MAPPER

30364 QUAIL ROOST TRAIL, BIG PINE KEY, FL 33043 OFFICE (305) 872 - 1348 FAX (305) 872 - 5622

SIGNED ROBERT E. REECE, PSM #5632, PROFESSIONAL SURVEYOR AND MAPPER, LB #6084

PROPOSED DESIGN

SITE DATA

SITE ADDRESS: 815 WHITEHEAD ST. KEY WEST, FL 33040

RE: 00017080-000100 ZONING: HMDR (HISTORIC MEDIUM DENSITY RESIDENTIAL)

FLOOD ZONE: AE6

F.I.R.M.- COMMUNITY#12087C; MAP & PANEL #1516 SUFFIX K; DATE:02-18-05

LEGAL DESCRIPTION: KW PT LOTS 2 AND 4 SQR 6 TR

SETBACKS: FRONT 10 FT; SIDE 5 FT; STREET SIDE 7.5 FT REAR 15 FT

OCCUPANCY: R-3 RESIDENTIAL SINGLE FAMILY TYPE OF CONSTRUCTION: VB

SECTION/TOWNSHIP/RANGE: 6-68-25

DESIGN DATA

THE WORK DEPICTED HEREIN WAS DESIGNED TO MEET THE REQUIREMENTS OF THE 2014 FLORIDA BUILDING CODE AND THE LATEST EDITIONS OF THE FLORIDA MODEL ENERGY CODE, FIRE CODE, LIFE

SAFETY CODE AND THE NATIONAL ELECTRIC CODE. THE FOLLOWING LOADINGS WERE USED:

DESIGN LOADS: ASCE 7-10 WIND LOAD: 180 mph; 3 sec gust; EXPOSURE C; ROOF LIVE LOAD 20 PSF; DEAD LOAD 15 PSF; FLOOR LL 40 PSF

SOIL BEARING CAPACITY ASSUMED 2000LBS PER SQ.FT. FEMA FLOOD DESIGN PER ASCE 24-05

INDEX OF DRAWINGS

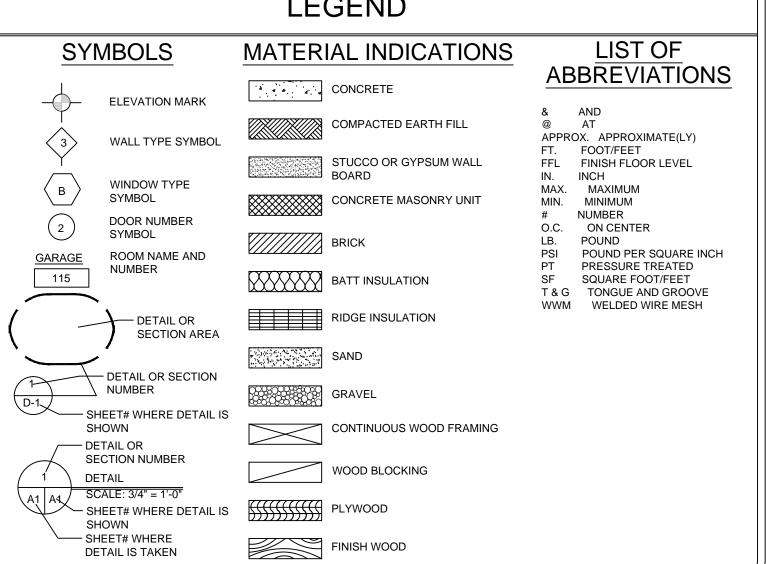
SHEET CS-1 - SITE PLAN, PROJECT DATA, EXISTING FLOOR PLAN SHEET A-1 - EXISTING ELEVATIONS

SHEET A-2 - PROPOSED ELEVATIONS

GENERAL NOTES

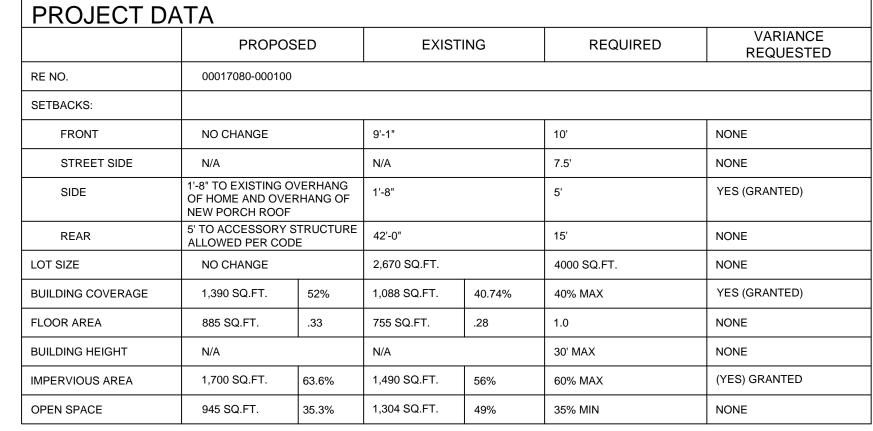
- 1. THESE PLANS ARE FOR THE CONSTRUCTION AT THE LOCATION SO DESIGNATED HEREIN.
- 2. THE CONTRACTOR SHALL PROVIDE ALL MATERIAL, LABOR, EQUIPMENT AND SUPERVISION NECESSARY TO PROVIDE THE WORK COMPLETE AND READY FOR USE.
- 3. THERE SHALL BE NO DEVIATION FROM THESE PLANS WITHOUT PRIOR APPROVAL FROM THE ENGINEER OF RECORD. 4. THE CONTRACTOR SHALL VISIT THE SITE AND BECOME FAMILIAR WITH EXISTING CONDITIONS BEFORE BID. CHECK AND VERIFY ALL DIMENSIONS AND CONDITIONS OF THE WORK SITE AND REPORT ANY DISCREPANCIES, DIFFERENCES OR CONDITIONS THAT ARE UNSATISFACTORY OR UNSAFE.
- 5. NOTIFY THE ENGINEER OF RECORD IMMEDIATELY OF ANY DISCREPANCIES, DIFFERENCES, UNSATISFACTORY OR UNSAFE CONDITIONS. ANY MODIFICATIONS OR CHANGES MADE WITHOUT PRIOR WRITTEN APPROVAL FROM THE OWNER AND ENGINEER OF RECORD SHALL NOT BE ALLOWED. ANY REWORK, RESTORATION OR OTHER IMPACT AS A RESULT OF NOT OBTAINING SUCH PRIOR APPROVAL WILL BE MADE BY THE CONTRACTOR WITHOUT ADDITIONAL COST
- 6. THE CONTRACTOR SHALL PROVIDE FOR THE SAFETY, PREVENTION OF INJURY OR OTHER LOSS AT THE JOB TO ALL PERSONS EMPLOYED IN THE WORK, PERSONS VISITING THE WORK AND THE GENERAL PUBLIC. THE CONTRACTOR SHALL ALSO BE RESPONSIBLE FOR THE PREVENTION OF DAMAGE, DUE TO THE WORK, TO MATERIALS OR EQUIPMENT
- 7. NO RESEARCH AS TO THE PRESENCE OF UNDERGROUND UTILITIES HAS BEEN INCLUDED ON OR PERFORMED FOR THIS PROJECT. CONTRACTOR SHALL BE RESPONSIBLE FOR CALLING SUNSHINE UTILITY LOCATE SERVICE PRIOR TO ANY CONSTRUCTION WITHIN ANY PUBLIC RIGHT-OF-WAY OR OTHER AREAS WHERE UNDERGROUND UTILITIES MAY BE PRESENT (I.E. IN AND AROUND UTILITY EASEMENTS, ETC.)
- 8. THE GENERAL CONTRACTOR SHALL PROVIDE AN ON-SITE DUMPSTER IN A LOCATION COORDINATED WITH THE OWNER FOR THE DISPOSAL OF REMOVED MATERIAL AND CONSTRUCTION DEBRIS. THE DUMPSTER SHALL BE EMPTIED AT APPROPRIATE INTERVALS TO PREVENT OVERFLOW AND UNSIGHTLY CONDITIONS.
- 9. THE CONTRACTOR SHALL PERFORM ALL WORK IN STRICT CONFORMANCE WITH THE PLANS, 2014 FLORIDA BUILDING CODE, LOCAL CODES AND ORDINANCES, MANUFACTURER RECOMMENDATIONS AND ACCEPTABLE TRADE PRACTICES. ANY CONFLICT BETWEEN THESE REQUIREMENTS AND THE MOST STRINGENT REQUIREMENTS SHALL GOVERN THE
- 10. SHOP DRAWINGS OF ALL PREFABRICATED STRUCTURAL FLOOR AND ROOF SYSTEMS AND MECHANICAL SYSTEMS SHALL BEAR THE SEAL OF A FLORIDA PROFESSIONAL ENGINEER AS REQUIRED BY THE 2014 FLORIDA BUILDING CODE AND SHALL BE SUBMITTED TO THE ENGINEER OF RECORD BY THE CONTRACTOR FOR APPROVAL PRIOR TO
- FABRICATION AND INSTALLATION. 11. THE CONTRACTOR SHALL NOT SCALE DRAWINGS. ANY INFORMATION THAT THE CONTRACTOR CANNOT OBTAIN
- FROM DIMENSIONS, DETAIL OR SCHEDULE SHALL BE OBTAINED FROM THE ENGINEER OF RECORD. 12. THE CONTRACTOR SHALL COORDINATE THE WORK OF ALL TRADES TO PREVENT ANY CONFLICTS.
- 13. THE CONTRACTOR SHALL FURNISH ALL SUBCONTRACTORS WITH A COMPLETE SET OF PLANS. ALL CHANGES SHALL
- BE NOTED ON THE DRAWINGS AND (2) COMPLETE AS-BUILT SETS SHALL BE DELIVERED TO THE OWNER AFTER
- 14. THESE PLANS, AS DRAWN AND NOTED, COMPLY WITH THE BUILDING ENVELOPE ENERGY REQUIREMENTS OF THE FLORIDA MODEL ENERGY CODE. THE CONTRACTOR SHALL FAMILIARIZE HIMSELF WITH THE GOVERNING CODE IN ITS ENTIRETY AND BUILD IN ACCORDANCE WITH ALL PROVISIONS OF THIS CODE.

LEGEND

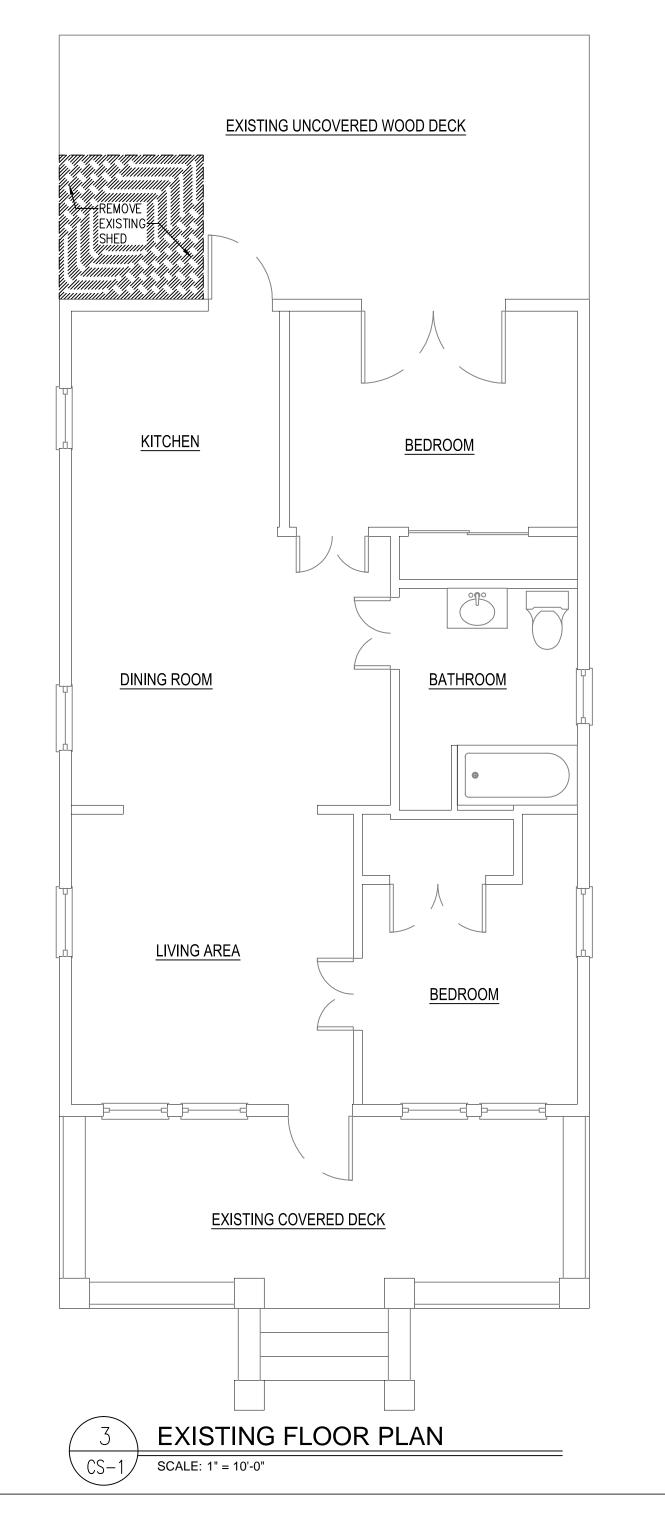


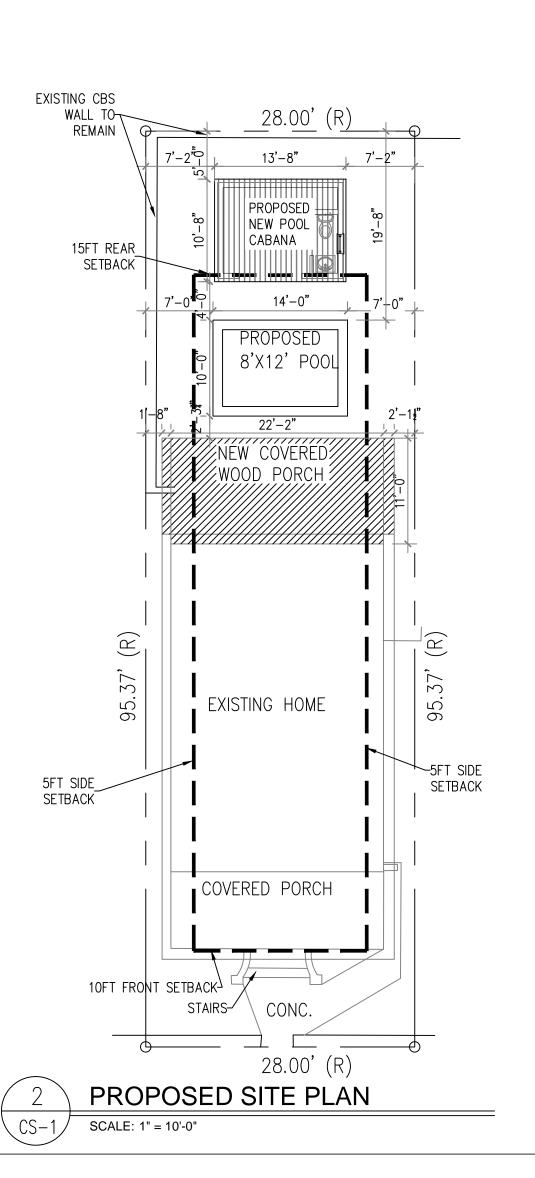
HARC APPLICATION

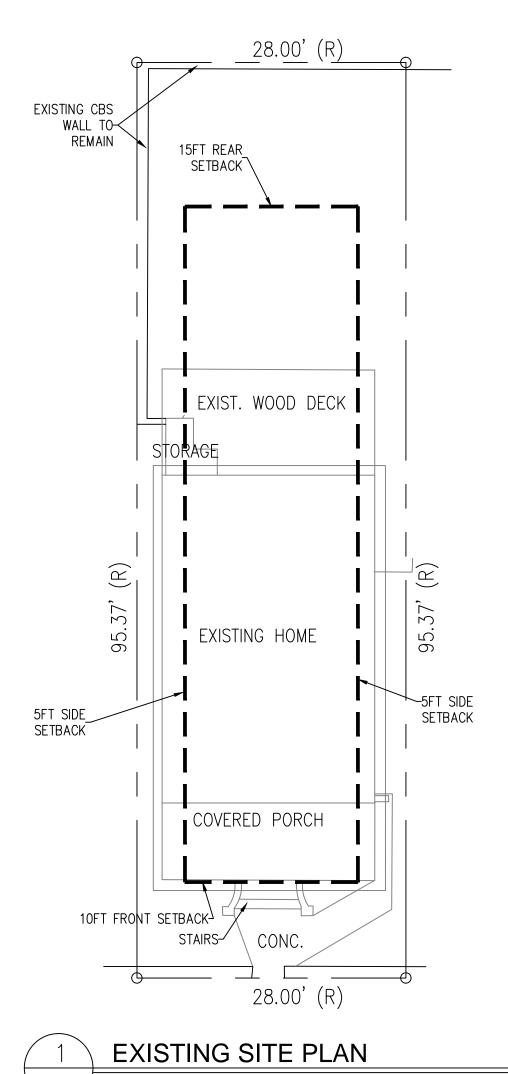
815 WHITHEAD ST KEY WEST, FLORIDA 33040



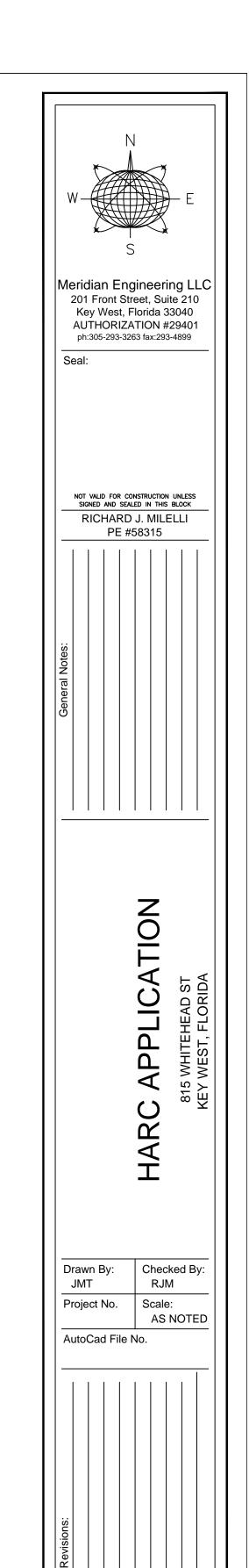
VARIANCES APPROVED AT NOVEMBER 2017 PLANNING BOARD MEETING

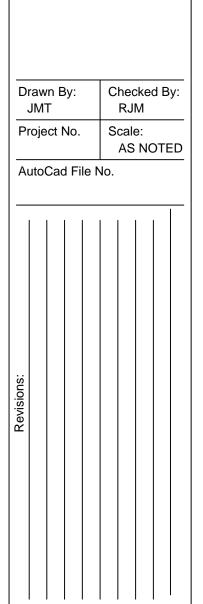






SCALE: 1" = 10'-0"

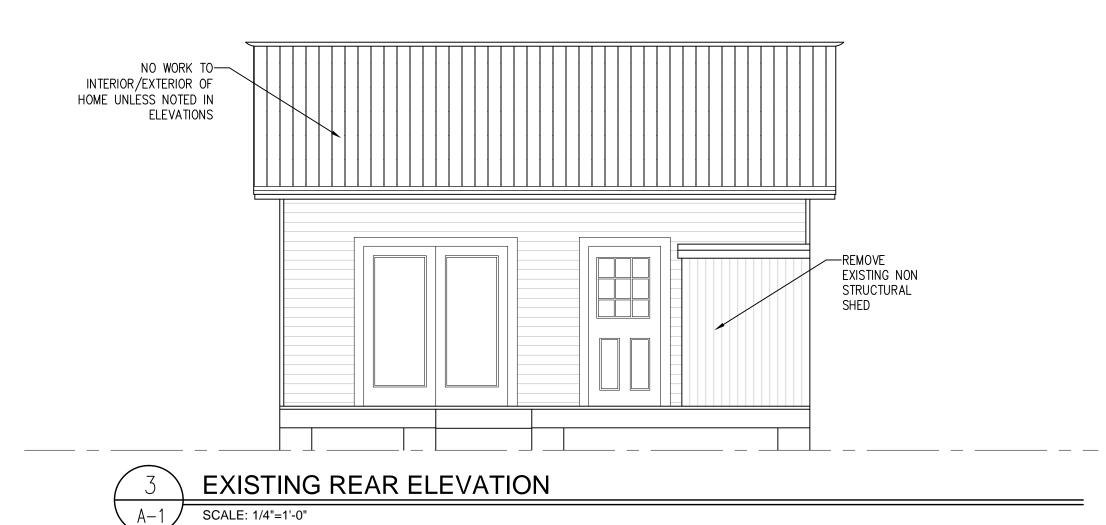


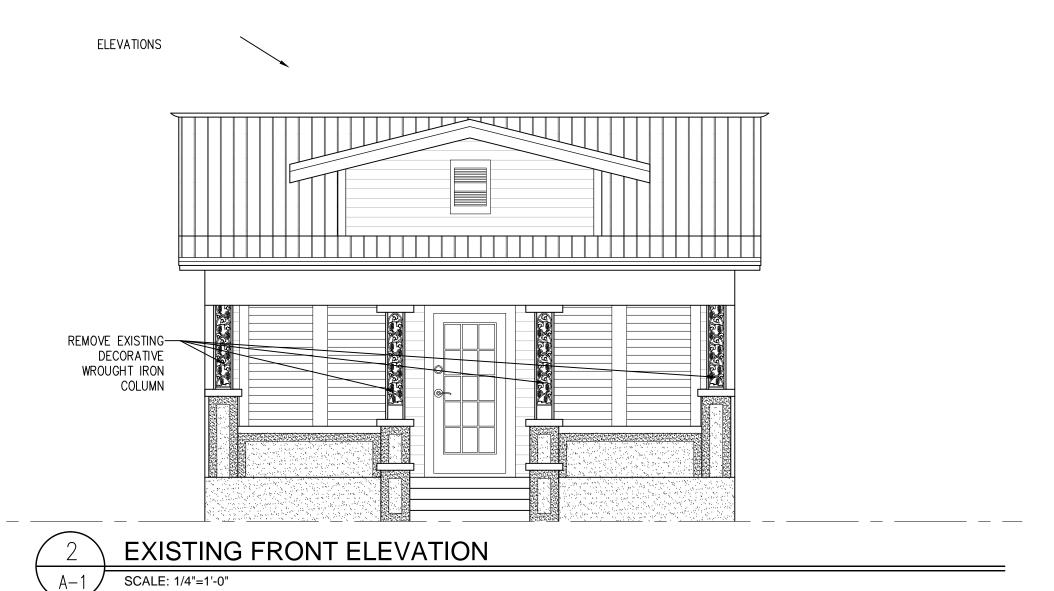


COVER SHEET

AND SITE PLANS

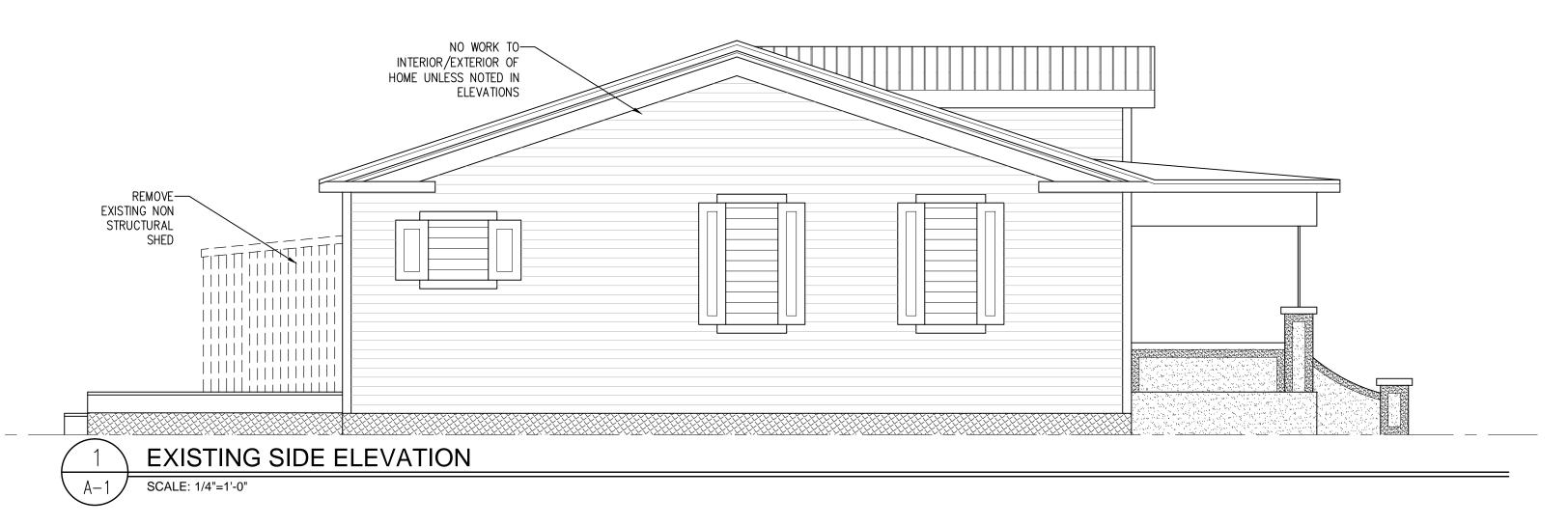
Date: NOVEMBER 20,2017

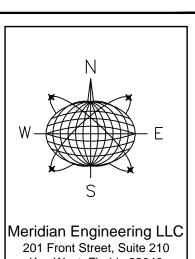







4 EXISTING SIDE ELEVATION
A-1 SCALE: 1/4"=1'-0"






Meridian Engineering LLC 201 Front Street, Suite 210 Key West, Florida 33040 AUTHORIZATION #29401 ph:305-293-3263 fax:293-4899

NOT VALID FOR CONSTRUCTION UNLESS SIGNED AND SEALED IN THIS BLOCK RICHARD J. MILELLI



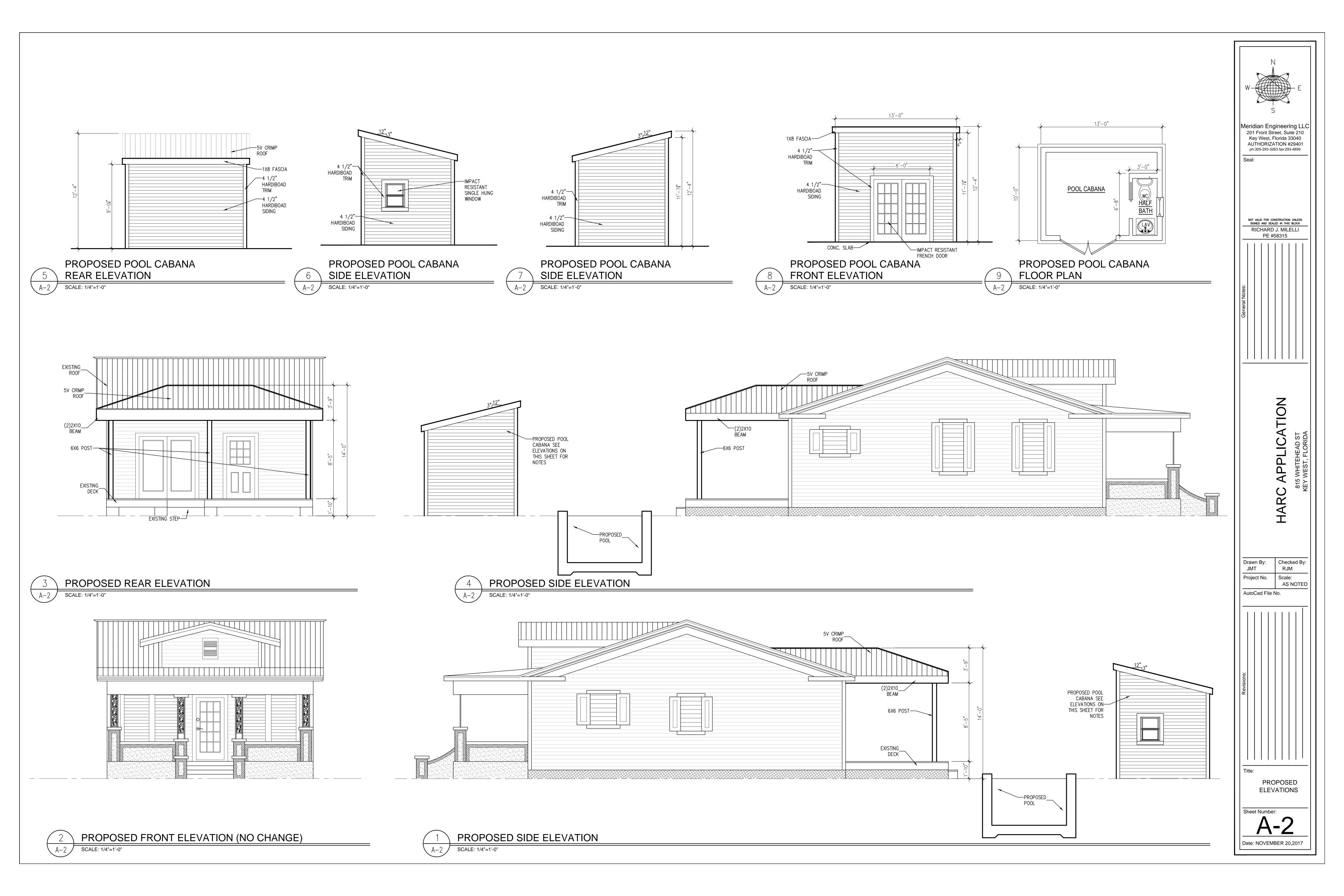
HARC APPLICATION
815 WHITEHEAD ST
KEY WEST, FLORIDA

Drawn By: Checked By: RJM
Project No. Scale: AS NOTED
AutoCad File No.



Title:
EXISTING
ELEVATIONS





PLANNING BOARD RESOLUTION

PLANNING BOARD RESOLUTION NO. 2017-55

A RESOLUTION OF THE CITY OF KEY WEST PLANNING BOARD GRANTING WITH CONDITIONS A VARIANCE TO MAXIMUM BUILDING COVERAGE, MAXIMUM IMPERVIOUS SURFACE REQUIREMENTS, AND MINIMUM SIDE YARD SETBACKS ON PROPERTY LOCATED AT 815 WHITEHEAD STREET (RE#00017080-000100; AK#1017515) IN THE HISTORIC MEDIUM DENSITY RESIDENTIAL (HMDR) ZONING DISTRICT PURSUANT TO SECTIONS 90-395 AND 122-600 (4) a. AND b., AND 122-600 (6) b. OF THE LAND DEVELOPMENT REGULATIONS OF THE CODE OF ORDINANCES OF THE CITY OF KEY WEST, FLORIDA.

WHEREAS, the applicant proposes to install a 96-square-foot swimming pool, a 130-square-foot pool cabana, and a 5V crimp roof over an existing 243-square-foot rear porch, triggering side and rear yard setbacks, maximum impervious surface, and maximum building coverage on property located at 815 Whitehead Street (RE # 00017080-000100; AK # 1017515);

WHEREAS, Section 122-600 of the Land Development Regulations (the "LDRs") of the Code of Ordinances (the "Code") of the City of Key West, Florida (the "City") provides that the minimum side-yard setback is 5 feet, the maximum allowable impervious surface is 60 percent, and the maximum allowable building coverage is 40 percent;

WHEREAS, the applicant requests a variance to the minimum side yard setback;
WHEREAS, the proposed right side-yard setback is 2'1" from the 5' requirement;
WHEREAS, the applicant requests a variance to the minimum side yard setback;
WHEREAS, the applicant requests a variance to the minimum side yard setback;
WHEREAS, the proposed building coverage is 49%, exceeding the allowable 40%;
WHEREAS, the applicant requests a variance to the maximum building coverage;

Page 1 of 5 Resolution No. 2017-55

WHEREAS, the proposed impervious surface is 63.6%, exceeding the allowable 60%;

WHEREAS, the applicant requests a variance to the maximum impervious surface;

WHEREAS, this matter came before the Planning Board at a duly noticed public hearing on November 16, 2017;

WHEREAS, the Planning Board finds that special conditions and circumstances exist which are peculiar to the land, structure, or building involved and which are not applicable to other land, structures, or buildings in the same district;

WHEREAS, the Planning Board finds that the special conditions and circumstances do not result from the action or negligence of the applicant;

WHEREAS, the Planning Board finds that granting the variance requested will not confer upon the applicant any special privileges denied by the land development regulations to other lands, buildings, or structures in the same zoning district;

WHEREAS, the Planning Board finds that literal interpretation of the provisions of the land development regulations would deprive the applicant of rights commonly enjoyed by other properties in this same zoning district under the terms of this ordinance and would work unnecessary and undue hardship on the applicant;

WHEREAS, the Planning Board finds that the variance granted is the minimum variance that will make possible the reasonable use of the land, building, or structure;

WHEREAS, the Planning Board finds that the granting of the variance will be in harmony with the general intent and purpose of the land development regulations and that such variance will not be injurious to the area involved or otherwise detrimental to the public interest or welfare;

WHEREAS, the Planning Board finds that no nonconforming use of neighboring lands,

Page 2 of 5 Resolution No. 2017-55

structures, or buildings in the same district, and no permitted use of lands, structures, or buildings in other districts are grounds for the issuance of the requested variance;

WHEREAS, the Planning Board finds that the applicant has demonstrated a "good neighbor policy" by contacting or attempting to contact all noticed property owners who have objected to the variance application, and by addressing the objections expressed by these neighbors;

NOW, THEREFORE, BE IT RESOLVED by the Planning Board of the City of Key West, Florida:

Section 1. That the above recitals are incorporated by reference as if fully set forth herein.

Section 2. An approval by Resolution of the City of Key West Planning Board for the maximum building coverage requirements, maximum impervious surface requirements, and side-yard setback requirements variance for the construction of a 130-square-foot pool cabana, a 96-square-foot pool, and a 5V crimp roof over an existing 243-square-foot rear porch on the property located at 815 Whitehead Street (RE # 00017080-000100; AK # 1017515) in the HMDR Zoning District pursuant to Sections 90-395, 122-600 (4) a. and b., and 122-600 (6) b. of the City of Key West Land Development Regulations with the following conditions:

General Conditions:

 The proposed constructions shall be consistent with the plans signed and sealed July 26, 2017 by Richard J. Milelli, Professional Engineer (PE).
 No approval granted for any other work or improvements shown on the plans other than the construction of a pool, a pool cabana, and a roof over the existing rear deck.

Condition required to be completed prior to issuance of a building permit:

A Certificate of Appropriateness shall be obtained for the proposed development.

Section 3. It is a condition of this variance that full, complete, and final application for all

Page 3 of 5 Resolution No. 2017-55

conditions of this approval for any use and occupancy for which this variance is wholly or partly necessary, shall be submitted in their entirety within two years after the date hereof, and further, that no application shall be made after expiration of the two-year period without the applicant obtaining an extension from the Planning Board and demonstrating that no change of circumstances to the property or its underlying zoning has occurred.

Section 4. The failure to fully and completely apply the conditions of approval for permits for use and occupancy pursuant to this variance in accordance with the terms of the approval as described in Section 3 hereof, shall immediately operate to terminate this variance, which variance shall be of no force or effect.

Section 5. This variance does not constitute a finding as to ownership or right to possession of the property, and assumes, without finding, the correctness of the applicant's assertion of legal authority respecting the property.

Section 6. This Resolution shall go into effect immediately upon its passage and adoption and authentication by the signatures of the presiding officer and the Clerk of the Commission.

Section 7. This Resolution is subject to appeal periods as provided by the City of Key West Code of Ordinances (including the Land Development Regulations). After the City appeal period has expired, this permit will be rendered to the Florida Department of Economic Opportunity. Pursuant to Chapter 73C-44, F.A.C., this permit is not effective for forty-five (45) days after it has been properly rendered to the DEO with all exhibits and applications attached to or incorporated by reference in this approval; that within the forty-five (45) day review period the DEO can appeal the permit to the Florida Land and Water Adjudicatory Commission; and that such an appeal stays the effectiveness of the permit until the appeal is resolved by agreement or order.

Page 4 of 5 Resolution No. 2017-55

Read and passed on first reading at a regularly scheduled meeting held this 16th day of November 2017.

Authenticated by the Chairman of the Planning Board and the Planning Director;

7	TT 1	1 1
am	HAL	land

City of Key West Planning Board

1-29.17

Date

Attest:

Patrick Wright

Planning Director

11-28-17

Date

Filed with the Clerk:

Cheryl Smith City Clerk Date

Page 5 of 5 Resolution No. 2017-55

SITE DATA

SITE ADDRESS. BIS WHITEHEAD ST. KEY WEST, FL. 33040
RE: 001709-000100
ZONING: HMDR (HISTORIC MEDIUM DENSITY RESIDENTIAL)
FLOOD ZONE: AEB
FLOOD ZONE: AEB
FLOOM ZONE: AEB
FLOOM

OCCUPANCY R-3 RESIDENTIAL SINGLE FAMILY TYPE OF CONSTRUCTION: VR

DESIGN DATA

THE WORK DEPICTED HEREIN WAS DESIGNED TO MEET THE REQUIREMENTS OF THE 2014 FLORIDA BUILDING CODE AND THE LATEST EDITIONS OF THE FLORIDA MODEL ENERGY CODE, FIRE CODE, LIFE SAFETY CODE AND THE HATIONAL ELECTRIC CODE.
THE FOLLOWING LOADINGS WERE USED.
DESIGN LOADS ASCE 7-10

DESIGN LOADS: ASCE 7-10

DESIGN LOADS: ASCE 7-10
WIND LOAD 100 mph 3 see guiet EXPOSURE C; ROOF LIVE LOAD 20 PSF; DEAD LOAD 15 PSF; FLOOR LL 40 PSF
SOIL BEARING CAPACITY ASSUMED 2000LBS PER SQ.FT.
FEMA FLOOD DESIGN PER ASCE 24-26

INDEX OF DRAWINGS

SHEET CS-1 - SITE PLAN, PROJECT DATA, EXISTING FLOOR PLAN SHEET A-1 - EXISTING ELEVATIONS SHEET A-2 - PROPOSED ELEVATIONS

GENERAL NOTES

- 1. THESE PLANS ARE FOR THE CONSTRUCTION AT THE LOCATION SO DESIGNATED HEREIN.

 2. THE CONTRACTOR SHALL PROVIDE ALL MATERIAL, LABOR, EQUIPMENT AND SUPERVISION NECESSARY TO PROVIDE THE WORK COMPLETE AND READY FOR USE.

 3. THERE SHALL BE NO DEVIATION FROM THESE PLANS WITHOUT PRIOR APPROVAL FROM THE ENGINEER OF RECORD.

 4. THE CONTRACTOR SHALL WISH THE SITE AND BECOME FAMILIAR WITH EXISTING CONDITIONS BEFORE BID. CHECK AND VERIETY ALL DIMENSIONS AND CONDITIONS OF THE WORK SITE AND REPORT BAY DISCREPANCIES, DIFFERENCES OR CONDITIONS THAT ARE UNSATISFACTORY OR UNSAFE.

 5. OR CONDITIONS THAT ARE UNSATISFACTORY OR UNSAFE.

 1. UNSAFE CONDITIONS. ANY MOOFPOT MADERITETY OF ANY DISCREPANCIES, DIFFERENCES, UNSATISFACTORY OR UNSAFE. CONDITIONS THAT ARE UNSATISFACTORY OR UNSAFE.

 1. UNSAFE CONDITIONS. ANY MOOFPOT MADERITETY OF ANY DISCREPANCIES, DIFFERENCES, UNSATISFACTORY OR UNSAFE.

 1. UNSAFE CONDITIONS. ANY MOOFPOT MADERITETY OF ANY DISCREPANCIES, DIFFERENCES, UNSATISFACTORY OR UNSAFE CONDITIONS. ANY MADERITETY OR OF THE MOOFPOT MADERITETY OR ON THE OWNER AND DEVIAL FROM THE OWNER AND THE CONTRACTOR WITHOUT ADDITIONAL COST OR COMPENSATION FROM THE OWNER.

 5. THE CONTRACTOR SHALL FOR THE PREVENTION OF DISCREPANCIES OF THE COST AT THE LOBT OALL PERSONS EMPLOYED IN THE WORK, PERSONS ON SISTING THE WORK AND THE GENERAL PUBLIC. THE CONTRACTOR SHALL SHOW THE WORK, PERSONS ON SISTING THE WORK AND THE GENERAL PUBLIC. THE CONTRACTOR AND OTHER PROPERTY AT THE SITE OR ADJACENT THERETO.

 7. NO RESEARCH AS TO THE PRESENCE OF UNDERGROUND UTILITIES HAS BEEN INCLUDED ON OR PERFORMED FOR THIS PROJECT. CONTRACTOR SHALL BE RESPONSIBLE FOR CALLING SURSHINE UTILITY LOCATE SERVICE PRIOR TO ANY CONSTRUCTION WITHIN ANY PUBLIC RIGHT-OF-MAY OR OTHER AREAS WHERE UNDERGROUND UTILITIES MAY BE PRESENTED OR TO REDERGROUND UTILITIES MAY BE PRESENTED OR OTHER AREAS WHERE UNDERGROUND UTILITIES MAY BE PRESENTED OR OTHER AND SERVICE WHERE THE SAIL BE EMPTITED AT A PROPORTIATE INTER

- WORK.

 10. SHOP DRAWINGS OF ALL PREFABRICATED STRUCTURAL FLOOR AND ROOF SYSTEMS AND MECHANICA. SYSTEMS
 SHALL BEAR THE SEAL OF A FLORIDA PROFESSIONAL ENGINEER AS REQUIRED BY THE 2014 FLORIDA BUILDING CODE
 AND SHALL BE SUBMITTED TO THE ENGINEER OF RECORD BY THE CONTRACTOR FOR APPROVAL PRIOR TO
 FABRICATION AND INSTALLATION.


 11. THE CONTRACTOR SHALL NOT SCALE DRAWINGS. ANY INFORMATION THAT THE CONTRACTOR CANNOT OBTAIN
 FROM DIBMENSIONS, DETAIL OR SCHEDULE SHALL BE OBTAINED FROM THE ENGINEER OF RECORD.

 12. THE CONTRACTOR SHALL DOORDINATE THE WORK OF ALL TRADES TO PREVENT ANY CONFLICTS.

 13. THE CONTRACTOR SHALL PURNISH ALL SUBCONTRACTORS WITH A COMPLETE SET OF PLANS, ALL CHANGES SHALL
 BE NOTED ON THE DRAWINGS AND (2) COMPLETE AS BUILT SETS SHALL BE DELIVERED TO THE OWNER AFTER
 COMPLETION OF WORK.

 14. THESE PLANS, AS DRAWIN AND NOTED, COMPLY WITH THE BUILDING ENVELOPE ENERGY REQUIREMENTS OF THE
 FLORIDA MODEL ENERGY CODE. THE CONTRACTOR SHALL FAMILIARZE HIMSELF WITH THE GOVERNING CODE IN ITS
 ENTIRETY AND BUILD IN ACCORDANCE WITH ALL PROVISIONS OF THIS CODE.


LEGEND



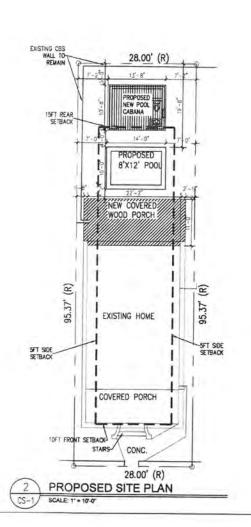
VARIANCE APPLICATION

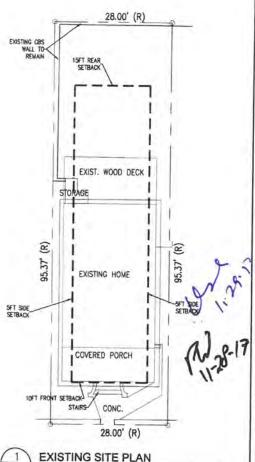
815 WHITHEAD ST KEY WEST, FLORIDA 33040

	PROP	PROPOSED EXISTING				VARIANCE
	-		-		REQUIRED	REQUESTED
RE NO.	00017080-0001	00				
SETBACKS:	1					
FRONT	NO CHANGE	NO CHANGE 9-1"			10	NONE
STREET SIDE	NA		N/A		7.5	NONE
SIDE	OF HOME AND ON	1'-8" TO EXISTING OVERHANG OF HOME AND OVERHANG OF NEW PORCH ROOF			5	YES
REAR	5' TO ACCESSOR' ALLOWED PER CO	Y STRUCTURE	42-0"		15	NONE
LOT SIZE	NO CHANGE		2,670 SQ.FT.		4000 SQ.FT.	NONE
BUILDING COVERAGE	1,390 SQ.FT.	52%	1,088 SQ.FT.	40.74%	40% MAX	YES
FLOOR AREA	885 SQ.FT.	.33	755 SQ.FT.	28	1.0	NONE
BUILDING HEIGHT	N/A		N/A		30 MAX	NONE
MPERVIOUS AREA	1,700 SQ FT	63.6%	1,490 BQ.FT.	56%	60% MAX	YES
OPEN SPACE	945 SQ.FT.	353%	1.304 SQ.FT.	49%	36% MIN	NONE



LOCATION MAP

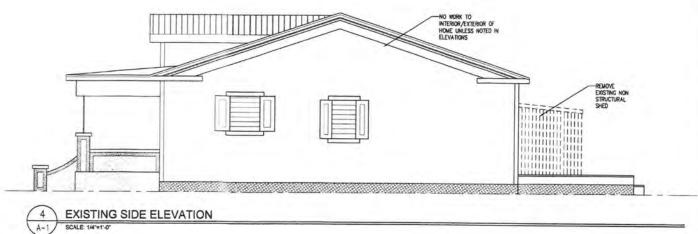


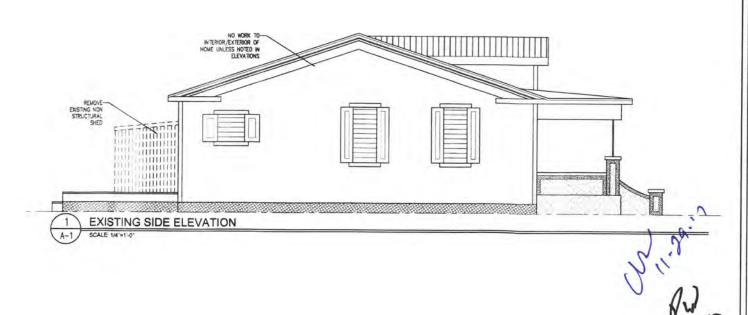












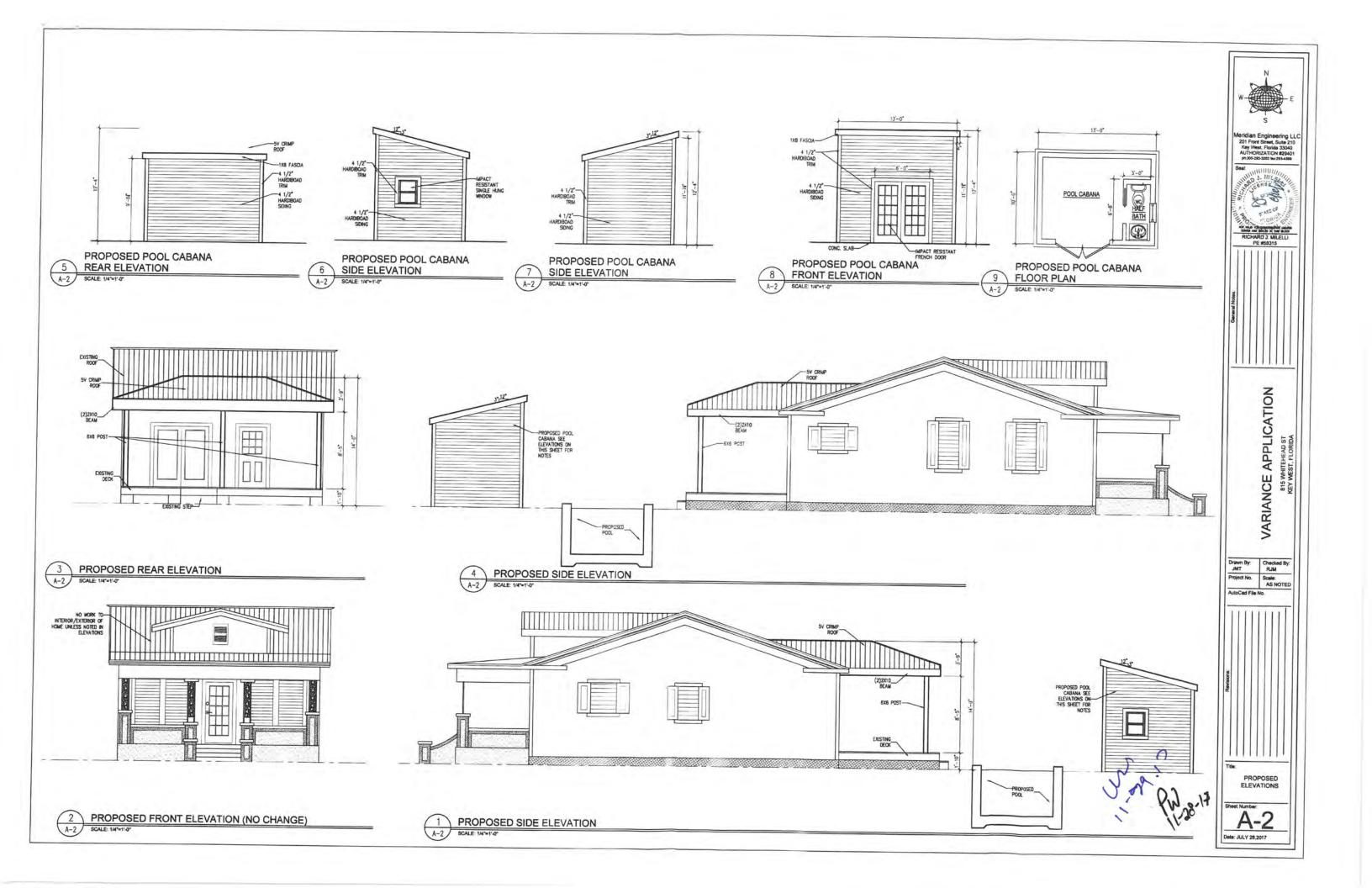


VARIANCE APPLICATION Drawn By: Checked By:

AS NOTED
Ш
Ш
Ш

EXISTING ELEVATIONS

A-1 Date: JULY 26,2017



The Historic Architectural Review Commission will hold a public hearing at 5:30 p.m., January 23, 2017 at Key West City Hall, 1300 White Street, Key West, Florida. The purpose of the hearing will be to consider a request for:

NEW COVERED PORCH OVER EXISTING DECK. NEW POOL AND CABANA. DEMOLITION OF REAR SHED. FOR- #815 WHITEHEAD STREET

Applicant – Rick Milelli

Application #H17-03-0055

If you wish to see the application or have any questions, you may visit the Planning Department during regular office hours at 1300 White Street, call 305-809-3975 or visit our website at www.cityofkeywest-fl.gov.

THIS NOTICE CAN NOT BE REMOVED FROM THE SITE UNTIL HARC FINAL DETERMINATION

ADA ASSISTANCE: It is the policy of the City of Key West to comply with all requirements of the Americans with Disabilities Act (ADA). Please call the TTY number at 800-955-8771 or 800-955-8770 (Voice) or the ADA Coordinator at 305-809-3731 at least five business days in advance for sign language interpreters, assistive listening devices, or materials in accessible format.

PROPERTY APPRAISER INFORMATION



Disclaimer

The Monroe County Property Appraiser's office maintains data on property within the County solely for the purpose of fulfilling its responsibility to secure a just valuation for ad valorem tax purposes of all property within the County. The Monroe County Property Appraiser's office cannot guarantee its accuracy for any other purpose. Likewise, data provided regarding one tax year may not be applicable in prior or subsequent years. By requesting such data, you hereby understand and agree that the data is intended for ad valorem tax purposes only and should not be relied on for any other purpose.

By continuing into this site you assert that you have read and agree to the above statement.

Summary

Parcel ID 00017080-000100 1017515 Account # Property ID 1017515 Millage Group **11KW**

Location 815 WHITEHEAD ST, KEY WEST

Address

KW PT LOTS 2 AND 4 SQR 6 TR 4 OR475-39-40 OR2273-1710 OR2273-1717 Legal

OR2306-1658/59P/R OR2369-246/48 OR2774-1311/12 OR2788-1238/39 Description

(Note: Not to be used on legal documents)

Neighborhood SINGLE FAMILY RESID (0100) **Property Class**

Subdivision

Sec/Twp/Rng

06/68/25 Affordable Nο

Housing



Owner

AMENDT DAVID FISHER LESLEE H/W 532 Riverfront WAY 532 Riverfront WAY Knoxville TN 37915 Knoxville TN 37915

Valuation

	2017	2016	2015	2014
+ Market Improvement Value	\$99,404	\$90,654	\$73,388	\$69,421
+ Market Misc Value	\$7,595	\$7,854	\$3,232	\$2,938
+ Market Land Value	\$367,551	\$422,169	\$367,280	\$331,814
= Just Market Value	\$474,550	\$520,677	\$443,900	\$404,173
= Total Assessed Value	\$452,674	\$520,677	\$435,681	\$396,074
- School Exempt Value	(\$25,000)	\$0	\$0	\$0
= School Taxable Value	\$427,674	\$520,677	\$443,900	\$404,173

Land

Land Use	Number of Units	Unit Type	Frontage	Depth
RESIDENTIAL DRY (010D)	2.670.00	Square Foot	0	0

Buildings

Building ID 1255 **Exterior Walls** ABOVE AVERAGE WOOD with 4% WD FRAME 1 STORY ELEV FOUNDATION 1938 Style Year Built 1995 EffectiveYearBuilt **Building Type** S.F.R. - R1/R1 WD CONC PADS Gross Sq Ft 1136 Foundation Finished Sq Ft 924 Roof Type GABLE/HIP Roof Coverage Stories 1 Floor METAL

Flooring Type Condition AVERAGE CONC S/B GRND Heating Type NONE with 0% NONE Perimeter 128 Functional Obs 0 **Bedrooms** 2

Economic Obs 0 **Full Bathrooms** Depreciation % **Half Bathrooms** Interior Walls WALL BD/WD WAL 450 Grade Number of Fire Pl

Code	Description	Sketch Area	Finished Area	Perimeter
OPX	EXC OPEN PORCH	176	0	0
FLA	FLOOR LIV AREA	924	924	0
SBF	UTIL FIN BLK	36	0	0
TOTAL		1.136	924	0

1/17/2018, 2:01 PM 1 of 4

Yard Items

Description	Year Built	Roll Year	Quantity	Units	Grade
RW2	1949	1950	1	56 SF	3
FENCES	1983	1984	1	720 SF	4
WOOD DECK	2010	2011	1	286 SF	2

Sales

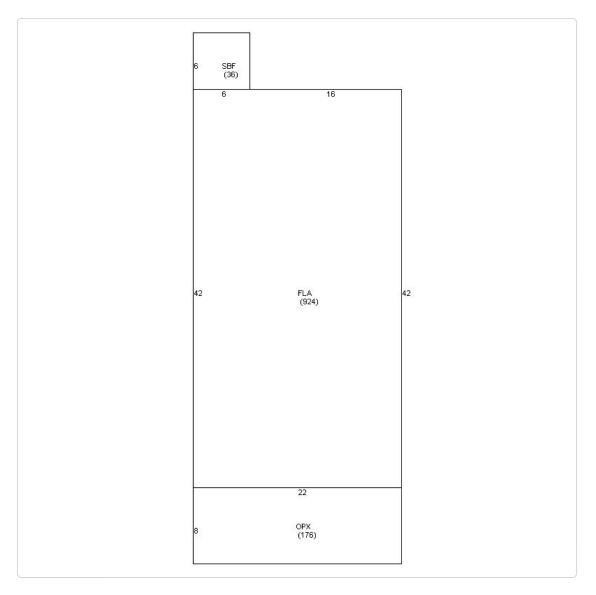
Sale Date	Sale Price	Instrument	Instrument Number	Deed Book	Deed Page	Sale Qualification	Vacant or Improved
3/24/2016	\$475,000	Warranty Deed		2788	1238	37 - Unqualified	Improved
12/18/2015	\$409,500	Warranty Deed		2774	1311	37 - Unqualified	Improved
5/22/2008	\$350,000	Warranty Deed		2369	246	Q - Qualified	Improved
2/1/1971	\$8,000	Conversion Code		475	39	Q - Qualified	Improved

Permits

Number	Date Issued	Date	Amount	Permit	
₹	₹	Completed 🕏	\$	Type ♦	Notes ◆
8-3908	10/20/2008	2/28/2010	\$700		INSTALL PICKETS ON EXIST'G WALL 4X4 WITH 2X4 FRAMING, 1X4 PICKETS & 1 1/2"SPACING- MOUNTING BRACKETSABU#442 FOR 4X4
8-2363	7/3/2008	2/28/2010	\$3,500		TEAR OFF OLD ROOF ON 11X24 FLAT PORCH ROOF RE-ROOF WITH NEW EVES DRIP DRY PORCH ROOF W/GREY PEEL&SEAL ROOF MATERIAL 214SF
9900090	1/25/1999	12/5/1999	\$28,700		RENOVATIONS

Sketches (click to enlarge)

2 of 4 1/17/2018, 2:01 PM



Photos



3 of 4 1/17/2018, 2:01 PM

qPublic.net - Monroe County, FL

Мар



No data available for the following modules: Commercial Buildings, Mobile Home Buildings, Exemptions.

The Monroe County Property Appraiser's office maintains data on property within the County solely for the purpose of fulfilling its responsibility to secure a just valuation for ad valorem tax purposes of all property within the County. The Monroe County Property Appraiser's office cannot guarantee its accuracy for any other purpose. Likewise, data provided regarding one tax year may not be applicable in prior or subsequent years. By requesting such data, you hereby understand and agree that the

Last Data Upload Data: 1/16/2018, 3:27:39 AM

Schneider

Developed by
The Schneider
Corporation

4 of 4