

Historic Architectural Review Commission Staff Report for Item 16

To: Chairman Bryan Green and Historic Architectural Review

Commission Members

From: Kelly Perkins

HARC Assistant Planner

Meeting Date: January 23, 2018

Applicant: William Rowan

Application Number: H18-03-0002

Address: #1421 Catherine Street

Description of Work:

Demolition of front porch and existing carport. Removal of side addition. <u>Partial demolition of southwest</u> wall of main building.

Site Facts:

The one-story, wood frame structure is listed as a contributing resource in the survey, and it first appears on the 1912 Sanborn map as the earlier Sanborn maps from the 1800s don't include this area of Key West. The building today has the one-story frame vernacular structure with the rear sawtooth structure. The building has a non-historic small addition on the side of the building and a non-historic carport attached to the structure. The front porch has been altered with a concrete porch floor, brick posts, and an awning added to the front of the house.

This address came before HARC a year and a half ago to demolish the carport and build a new, separate carport.

Ordinances Cited in Review:

Sec. 102-217 (2): Demolition of non-historic or non-contributing buildings.

Sec. 102-218 (a): Criteria for demolition of a historic or contributing building.

Sec. 102-218 (b): Criteria for demolitions.

Staff Analysis

This Certificate of Appropriateness proposes the partial demolition of a side wall, which is historic. Staff feels that the wall does meet some of the criteria listed in Sec. 102-218, and therefore cannot be considered for demolition:

(1) The wall does embody distinctive characteristics and is not significant and distinguished entity.

The wall contains the distinctive characteristics of the rectangular form of frame vernacular structures in Key West.

- (2) The wall is not specifically associated with events that have made a significant contribution to local, state, or national history;
- (3) The wall has significant character, interest, or value as part of the development, heritage, or cultural characteristics of the city, state or nation, but is not associated with the life of a person significant in the past;

The side wall of the contributing structure is associated with the development of Key West. One aspect of the character of these frame vernacular structures are their simple, rectangular forms.

- (4) The wall to be demolished is not the site of a historic event with a significant effect upon society;
- (5) The wall does not exemplify the cultural, political, economic, social, or historic heritage of the city;
- (6) The wall does portray the environment in an era of history characterized by a distinctive architectural style;

The wall to be demolished portrays a distinctive feature of frame vernacular houses in Key West.

- (7) The wall is not related to a square, park, or other distinctive area.
- (8) The wall does have a unique location or singular physical characteristic which represents an established and familiar visual feature of its neighborhood or of the city, and does exemplify the best remaining architectural type in a neighborhood.

As stated above, the physical characteristic of the wall represents an established and familiar visual feature of this structure and architectural type.

(9) The wall has not yielded, and is not likely to yield, information important in history.

Staff feels that the wall meets criteria 1, 3, 6, and 8 and therefore, demolition is not consistent with Sec.102-218. Since these elements are historic, two readings are required for demolition.

Staff believes the side addition and front porch are not historic, as they do not appear in the Sanborn maps or historic photographs, and therefore, meets the following criteria:

- (1) The demolition will not diminish the overall historic character of a district or neighborhood;
- (2) Nor will it destroy the historic relationship between buildings or structures and open space.
- (3) This demolition will affect the front building façade, but the project proposes to restore the front porch to a more appropriate form.
- (4) Staff does not believe elements that are proposed to be demolished will qualify as contributing as set forth in Sec. 1021-62(3).

Therefore, this request can be considered for demolition. As these elements are not historic, only one reading is required for demolition.

APPLICATION

HARC MAJOR PROJECTS CERTIFICATE OF APPROPRIATENESS

\$400 NON-REFUNDABLE BASE APPLICATION FEE - OTHER FEES MAY BE APPLICABLE



City of Key West

1300 WHITE STREET KEY WEST, FLORIDA 33040

HARC COA #	REVISION #	INITIAL & DATE
18-00300002		1 4 1 1 1
FLOOD ZONE	ZONING DISTRICT	BLDG PERMIT #

A PRE-APPLICATION MEETING WITH HARC STAFF IS REQUIRED PRIOR TO SUBMITTAL

ADDRESS OF PROPOSED PROJECT:	1421 CATHERINE ST.	
NAME ON DEED:	4-47 (4-47)	PHONE NUMBER
	BRENDA DONNELLY	305.304.116
OWNER'S MAILING ADDRESS:	SAME AS ABOVE	BIOGNOAL & BRENDADOWNELLY, COM
APPLICANT NAME:	WILLIAM ROWAN	PHONE NUMBER 305 256 3784
APPLICANT'S ADDRESS:	321 PEACEN LANE	ENAI (rowan@amail.com
	NGACCHICL CONTRACT	Wir bast (25 gmail.com)
APPLICANT'S SIGNATURE:	Mund R	DATE 12:26.17
ANY PERSON THAT MAKES CHAN	GES TO AN APPROVED CERTIFICATE OF APPROVE	PRIATENESS MUST SUBMIT A NEW APPLICATION.
CONTEMPLATED BY THE APPLICANT AND TH EXCEEDING THE SCOPE OF THE DESCRIPTION WORK AND THE SUBMITTED PLANS, THE AFORMATION OF THE SUBMITTED PLANS, THE APPLICANT OF THE SUBMITTED PLANS, THE APPLICANT AND THE SUBMITTED PLANS, THE SU	E CITY. THE APPLICANT FURTHER STIPULATES THAT SHO ON OF WORK, AS DESCRIBED HEREIN, AND IF THERE IS CO DREMENTIONED DESCRIPTION OF WORK SHALL BE CONTI	CONFLICTING INFORMATION BETWEEN THE DESCRIPTION OF ROLLING. CTURE ELEVATION OF A STRUCTURE X ES A HISTORIC STRUCTURE: YES X NO
DETAILED PROJECT DESCR	IPTION INCLUDING MATERIALS, HEIGHT, DIMENS	IONS, SQUARE FOOTAGE, LOCATION, ETC.
GENERAL: RAISE ONE	FOOT TO MEET FEMA	RESOUREMENT
REMAVE FRONT POP	CH AND RECONSTRUCT HIST	DE C FORCH W/FRONT ENTRY STEPS
REMOVE EXISTING CARD	PORT AND DIMINISH SIZE A	NO LOCATION.
ADD ONE STORY WOO	O FRAME ADDITION (6'x 16') A	NO ACCESSORY STEUCTURE (10 x 14)
MAIN BUILDING		
KEWIAB		
DEMOLITION (PLEASE FILL OUT AND A	ATTACH DEMOLITION APPENDIX):	
TWE PROPERTY.		RECEIVED
45		JAN 0 2 2017
	Page 1 of 2	JAN 0 2 2017

BY:

APPLICATIONS MUST BE SUBMITTED IN PERSON WITH HARD COPIES BY 3PM ON THE SCHEDULED DEADLINE PLEASE SEND AN ELECTRONIC COPY OF ALL DOCUMENTS TO HARC@CITYOFKEYWEST-FL.GOV

ACCESSORY STRUCTURE(S	IN ONE STO	RT WOO	D FRAMED (10'X14')	
PAVERS: DRIVEWA	AY PARKING	5	FENCES: PRONT 3' HIGH	
TURF BLOCK			BRHIND FIRST SIDE WINDOW	0 6 HIGH
DECKS: FOOL DEC	K (W000)		PAINTING: MATCH EXISTING W	HITE COUR
SITE (INCLUDING GRADING,	And the second s	FILL	POOLS (INCLUDING EQUIPMENT):	
ACCESSORY EQUIPMENT (C			OTHER:	
FLOOD LEVEL AND ACCESSION STR	D AQUADRIOT			
OFFICIAL USE ONLY:	<u> </u>	HARC CO	MMISSION REVIEW	EXPIRES ON:
MEETING DATE:	APPROVED	NOT APPRO	VED DEFERRED FOR FUTURE CONSIDERATION	INITIAL:
MEETING DATE:	APPROVED	NOT APPRO		INITIAL:
MEETING DATE:	APPROVED	NOT APPRO		INITIAL:
REASONS OR CONDITIONS:				

THIS APPLICATION MAY BE REVIEWED BY PLANNING DEPARTMENT STAFF.

SECOND READING FOR DEMO:

HARC CHAIRPERSON SIGNATURE AND DATE:

FIRST READING FOR DEMO:

HARC STAFF SIGNATURE AND DATE:

HARC Certificate of Appropriateness: Demolition Appendix



HARC COA #	INITIAL & DATE	
ZONING DISTRICT	BLDG PERMIT #	

ADDRESS OF PROPOSED PROJECT:	1421 CATHERINE ST.
PROPERTY OWNER'S NAME:	BRENDA DONNELLY
APPLICANT NAME:	WILLIAM ROWAN

I hereby certify I am the owner of record and that the work shall conform to all applicable laws of this jurisdiction. By receiving a Certificate of Appropriateness, I realize that this project will require a Building Permit approval PRIOR to proceeding with the work outlined above and that a final inspection is required under this application. I also understand that any changes to an approved Certificate of Appropriateness must be submitted for review.

Brenda, Donne IM
12/29/17
DATE AND PRINT NAME

DETAILED PROJECT DESCRIPTION OF DEMOLITION

- 1. REMOVE ENTIRE FRONT PORCH EXCEPT HISTORIC PORTION OF ROOF
- 2. REMOVE EXISTING CARPORT /
- 3. REMOVE SMALL ADDITION (BATH/STO.) 5'x 15" ON WEST SIDE OF MAIN' STRUCTURE

CRITERIA FOR DEMOLITION OF CONTRIBUTING OR HISTORIC STRUCTURES:

Before any Certificate of Appropriateness may be issued for a demolition request, the Historic Architectural Review Commission must find that the following requirements are met (please review and comment on each criterion that applies);

- (1) If the subject of the application is a contributing or historic building or structure, then it should not be demolished unless its condition is irrevocably compromised by extreme deterioration or it does not meet any of the following criteria:
 - (a) The existing condition of the building or structure is irrevocably compromised by extreme deterioration.
- (2) Or explain how the building or structure meets the criteria below:
 - (a) Embodies no distinctive characteristics of a type, period, or method of construction of aesthetic or historic significance in the city and is not a significant and distinguishable building entity whose components may lack individual distinction.

BOTH CARPORT (ATTACHED) AND SMALL ADDITION ARE NOT OF HISTORICAL SIGNIFICANCE.

us	provided in Section 102-218 of the Land Development Regulations and Chapter 14 of the Code of Ordinance
	(b) Is not specifically associated with events that have made a significant contribution to local, state, or national history.
	No
	(c) Has no significant character, interest, or value as part fo the development, heritage, or cultural characteristics of the
	state or nation, and is not associated with the life of a person significant in the past.
	Na
	(d) Is not the site of a historic event with significant effect upon society.
	NO
	(e) Does not exemplify the cultural, political, economic, social, or historic heritage of the city.
	No
	(f) Does not portray the environment in an era of history characterized by a distinctive architectural style.
	No
	(g) If a part of or related to a square, park, or other distinctive area, nevertheless should not be developed or preserved
	according to a plan based on the area's historic, cultural, natural, or architectural motif.
	NOT
	(h) Does not have a unique location or singular physical characteristic which represents an established and familiar visu feature of its neighborhood or of the city, and does not exemplify the best remaining architectural type in a neighborhood

Nothing in this application is intended to alter the authority of the Building Official to condemn for demolition dangerous buildings,

as provided in Section 102-218 of the Land Development Regulations and Chapter 14 of the Code of Ordinances.
NO
(i) Has not yielded, and is not likely to yield, information important in history.
NO
CRITERIA FOR DEMOLITION OF NON-CONTRIBUTING OR NON-HISTORIC STRUCTURES:
The following criteria will also be reviewed by the Historic Architectural Review Commission for proposed demolitions. The Commission shall not issue a Certificate of Appropriateness that would result in the following conditions (please review and comment on each criterion that applies);
(1) Removing buildings or structures that are important in defining the overall historic character of a district or neighborhood so that the character is diminished.
N.A.
(2) Removing historic buildings or structures and thus destroying the historic relationship between buildings or structures and open space.
N.A.
(3) Removing an historic building or structure in a complex; or removing a building facade; or removing a significant later addition that is mportant in defining the historic character of a site or the surrounding district or neighborhood.
N, A
4) Removing buildings or structures that would otherwise qualify as contributing.
N.A.

Nothing in this application is intended to alter the authority of the Building Official to condemn for demolition dangerous buildings,

HARC FEE SCHEDULE (EFFECTIVE OCTOBER 3, 2017) CITY OF KEY WEST, FLORIDA • PLANNING DEPARTMENT

1300 White Street • Key West, Florida 33040-4602 • www.cityofkeywest-fl.gov

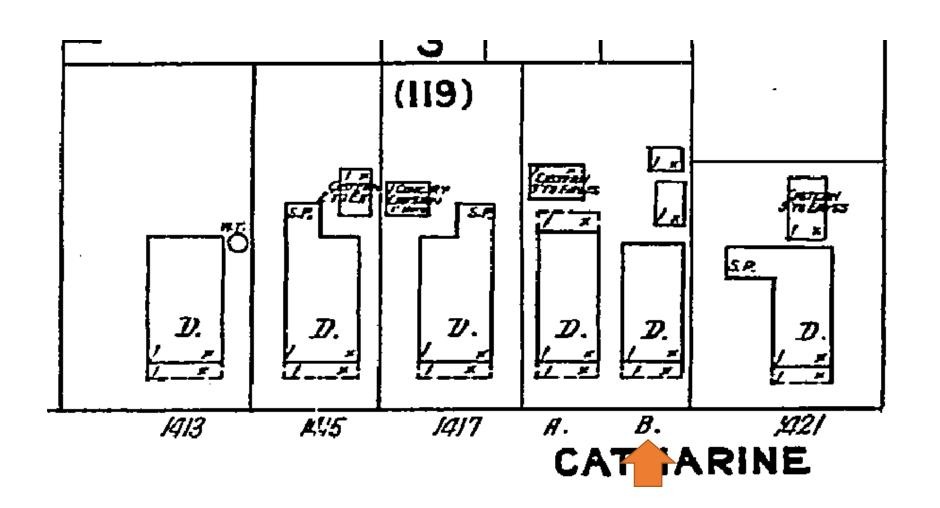
CERTIFICATE OF APPROPRIATENESS PRE-APPLICATION FORM FOR PROJECTS TO BE REVIEWED BY COMMISSION

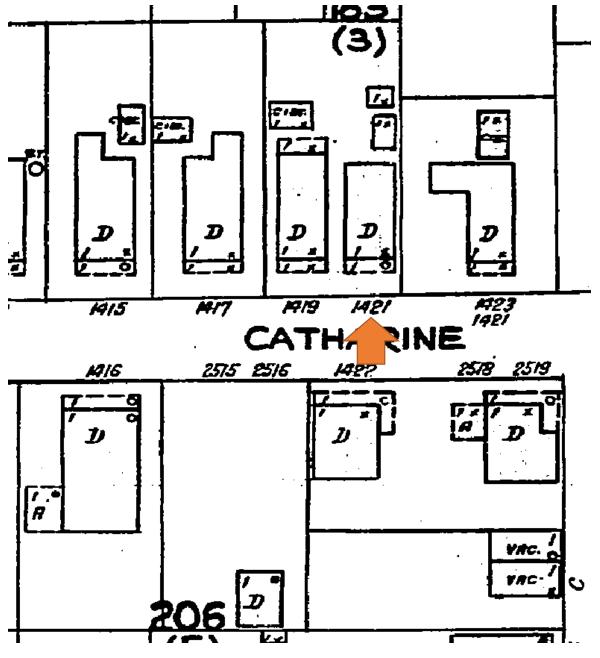
This form must be submitted with your application

Application Type	Current Fees	Code
Major Projects Base Fee- Commission review projects		
Plus the Following Schedule if The Project Proposes:	\$400.00	H2
Demolition of non-historic or non-contributing structures	\$100.00	H4
Demolition of historic or contributing structures	\$200.00	HA
Relocation of a structure on its current site	\$200.00	НВ
Relocation of a structure on another site	\$300.00	HC
Request of non-contributing value	\$300.00	HD
Nomination for contributing resource or review a nomination for the National Register of Historic Places	\$150.00	HE
Mural Projects	\$100.00	HG
Verification Letter for Historic Status	\$400.00	Н9
Economic Hardship Application Fee		
Residential Owner with Homestead	\$15.00	HJ
Residential Owner without Homestead	\$50.00	HK
All Commercial properties	\$100.00	HL
All Fees Will Be Double For All After The Fact Projects	\$ x2	HF

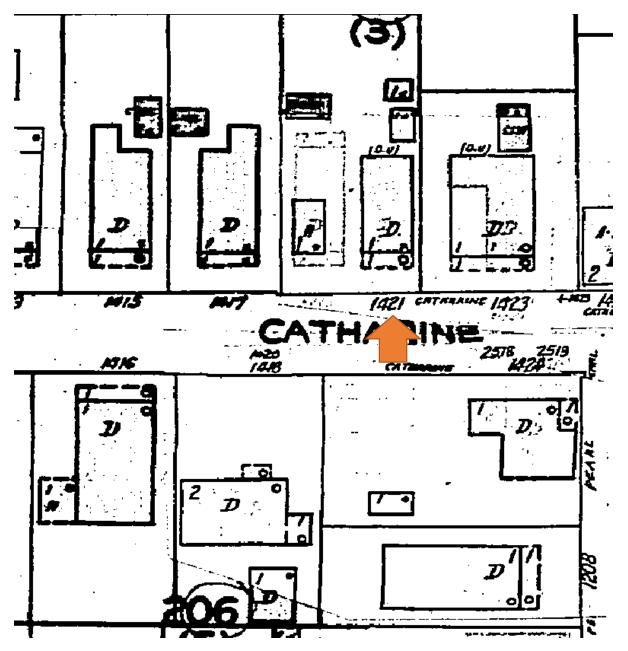
TOTAL OF APPLICATION FEE: \$ 600

W 0 14				re, vecc		
bu	rt pro	ch	2),000	veg reco	ranco	19(0)
ate of Pre-A	Application M	eeting: 12	14/17			

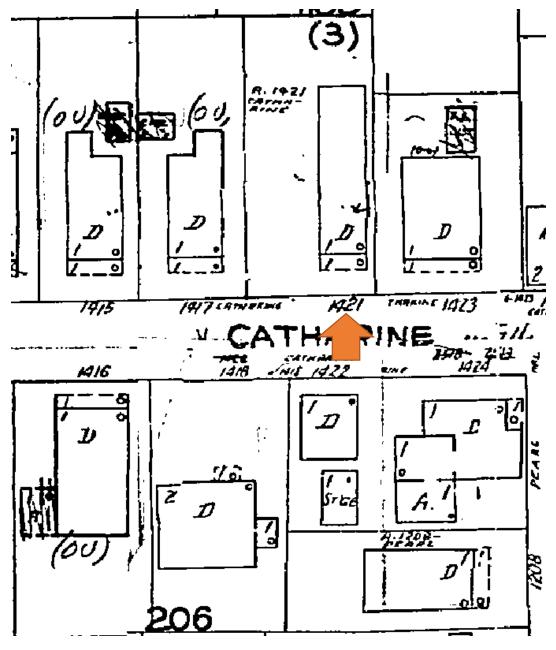




1926 Sanborn Map



1948 Sanborn Map



1962 Sanborn Map

PROJECT PHOTOS



Property Appraiser's Photograph, c.1965. Monroe County Public Library.







PROPOSED DESIGN



SURVEY

SITE DATA ZONNO HMDR FL000 AEG 6,2 7.2 36686 LOTGIZE ALLOWED EXETING BUILDING COVERNOR 40%-14679 31,6%-11629 40%-14675 IMPERVOLLS RATIO 60%/220 SF 38%/ 3855 46%-16845 60% 12283 SF. 34% 1280 SF OPEN SPACE 35%/1284SF SETBACKS FRONT Co.25 8.75 51 16.0 SIDE REAR 30.85 N.C. REAR ! (AUCESTORY) 50 STORM DRAINAGE

BUILDING STELLTURES (PROPOSED)

HISTORIC

51'x122' 16'x161

HARC APPROVAL HIG-03-0042

91895.5

ADOTTON

9'x 16'

2566.F. 1446.F.

ACCESSORY 10'x 145

1459F 14036F < 14676F

IMPERVIOLS APEAS

BLPGG. 1937 G.F

POOL 210 * CONCRETE 25

* PARKINE BR * WALKWAY 30

1684 SF

* 50%

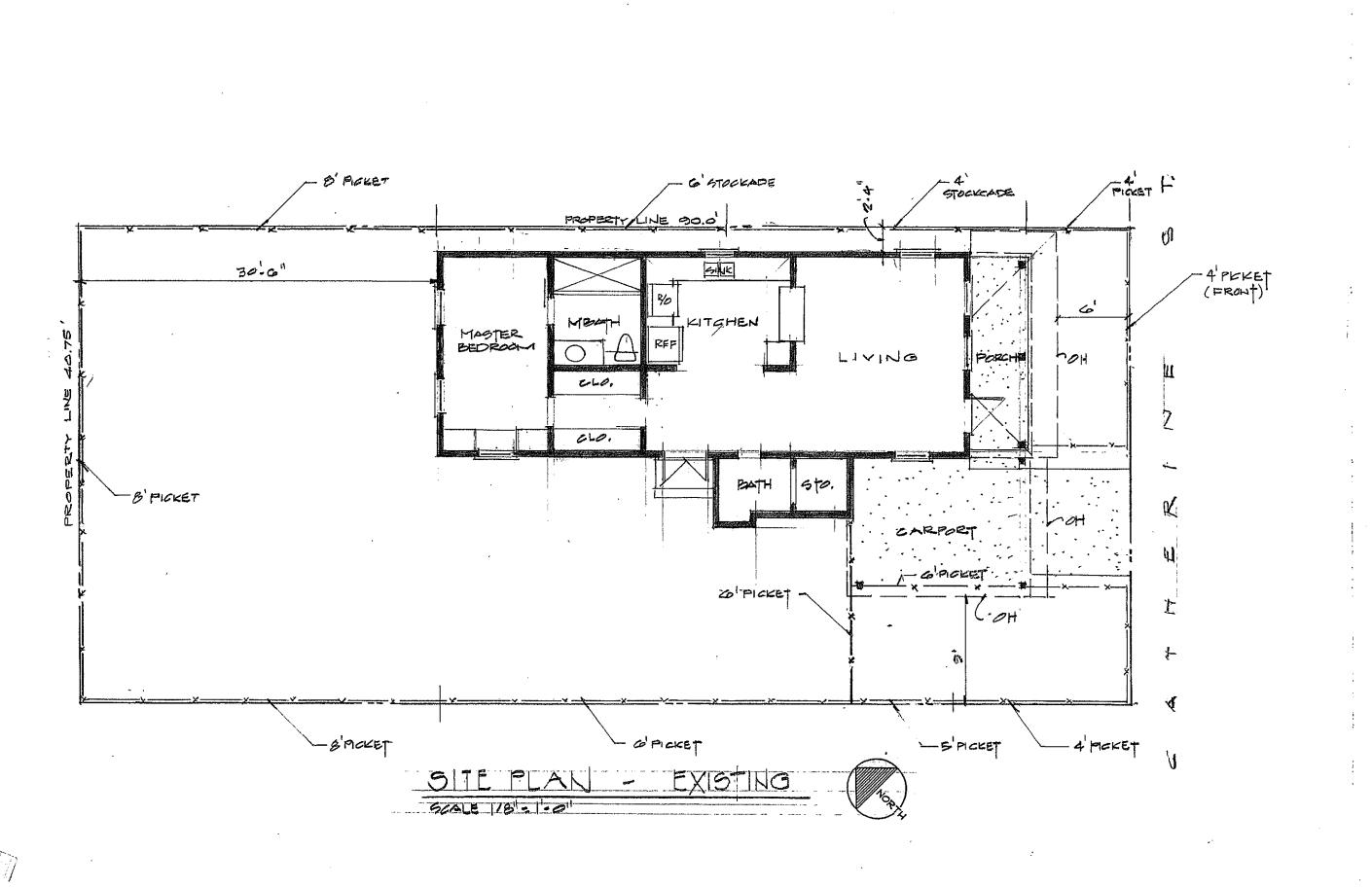
NEW ADDITION & ACRESOR

ARCHITECTURE
ON EANS
NEWNET, FROMEN, FROMEN

Project Nº:

Date: 11-25-17



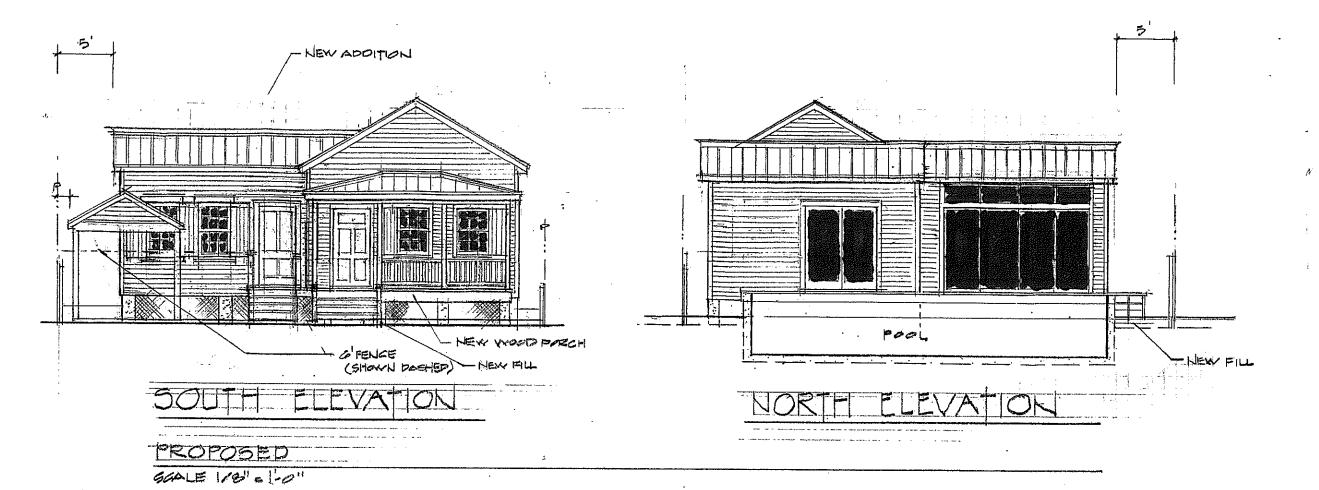


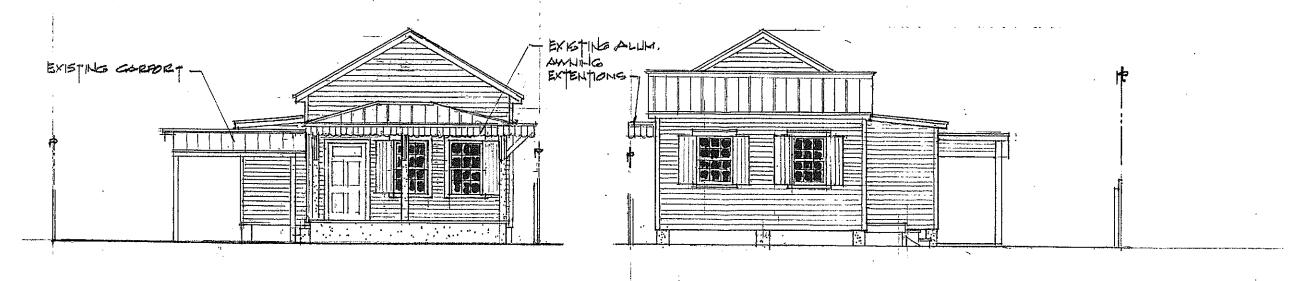
42 OXTHERINE ARCHITECTURE Project No: Date: 11 :25 - 17

2 0 6

NEW ADDITION 1421 CATHERINE

3 0F 6





ELEVATION

EXISTING



HERINE NEW 52 124

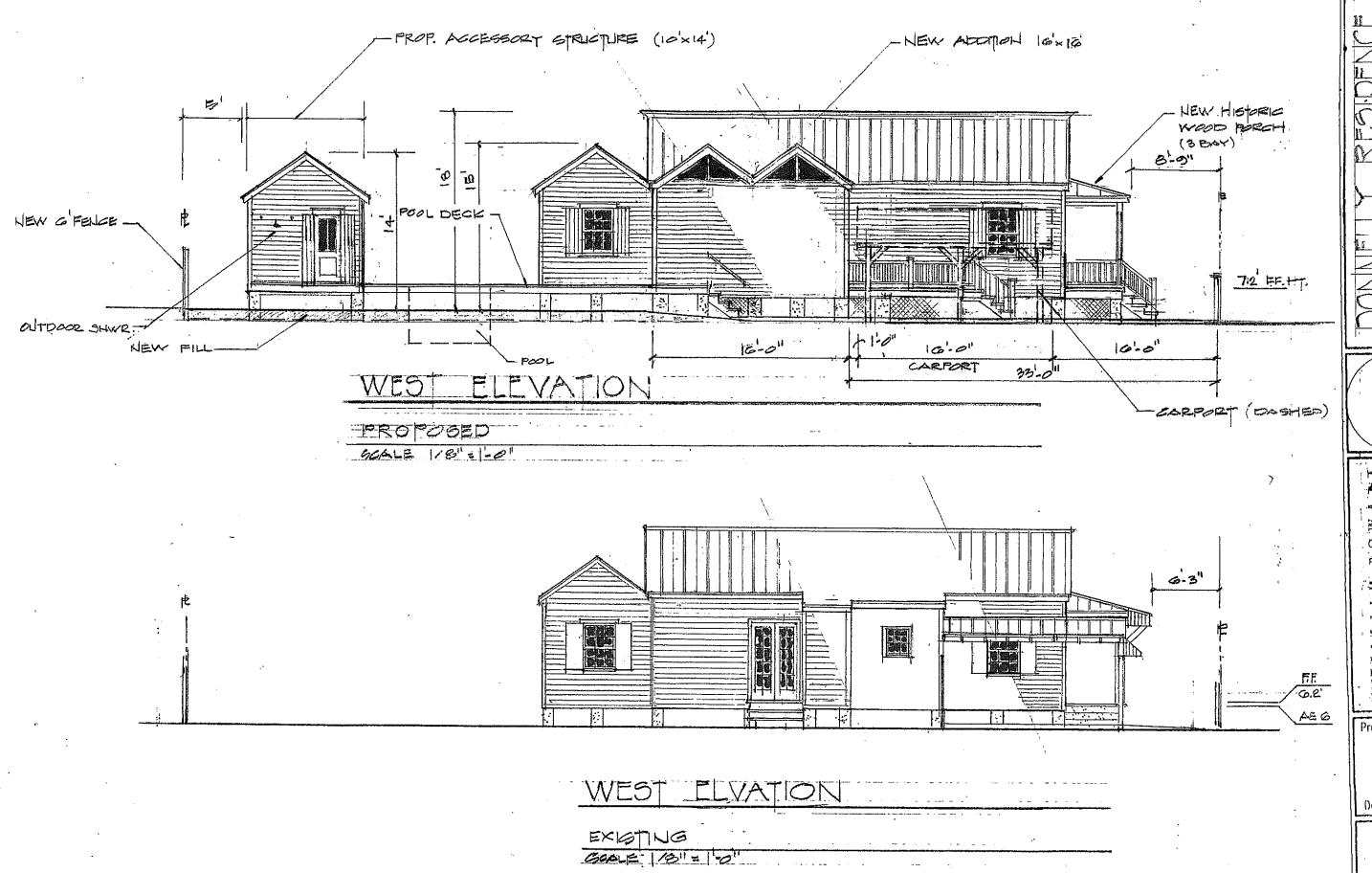
LEIAM BOWAL

Project No:

Jania Jania

Date: 11.25 17

4 0= 6



NEW ADDITION & ACCESSORY / 1481 CATHERINE KEY WEST FL.

ARCHITICTURE
SIPERCONDANE
STORMS SOUNDS
SOUNDANE
STORMS SECTION
SOUNDANE
SECTION DESCRIPTION
SOUNDANE
SECTION
SOUNDA

Project NP:

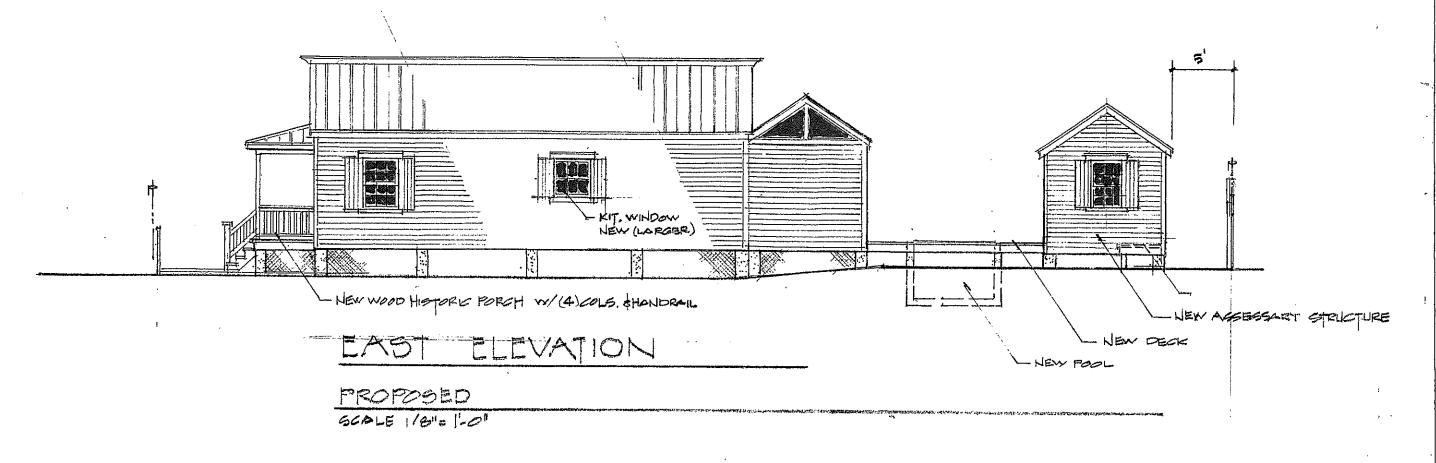
.

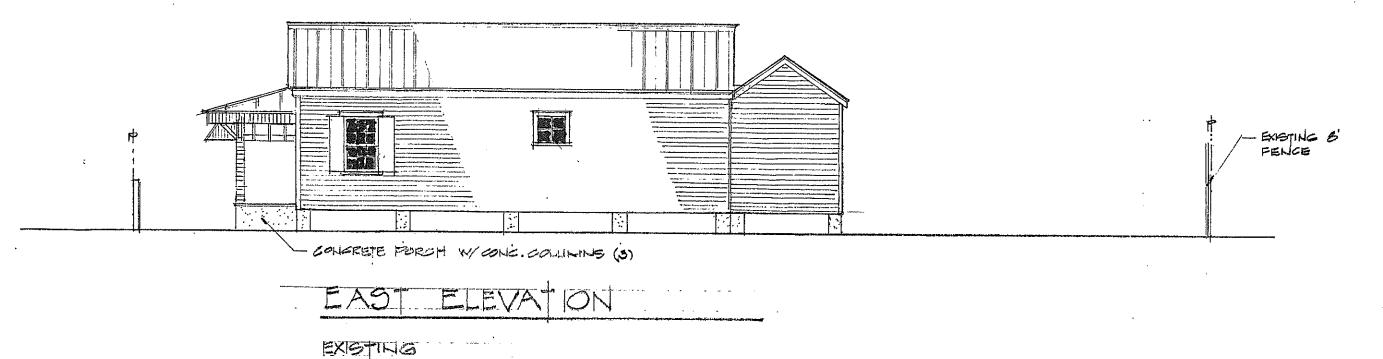
Date: 11-25-17

4

5000

60 OF 60





GEALE 18"= -0"



STREETSCAPE EXISTING

CATHERINE STREET



STREETSCAPE PROPOSED

CATHERINE STREET

STREETSCAPE OF CATHERINE STREET 1417 CATHERINE STREET - 1126 PEARL STREET

SCALE: 3/16 = 1'-0"



The Historic Architectural Review Commission will hold a public hearing <u>at 5:30 p.m., January 23, 2017 at Key West City Hall, 1300 White Street</u>, Key West, Florida. The purpose of the hearing will be to consider a request for:

RAISE HOUSE ONE FOOT. RECONSTRUCTION OF FRONT PORCH AND STAIRS. NEW CARPORT AND ONE-STORY ADDITION. NEW ACCESSORY STRUCTURE AND POOL. SITE IMPROVEMENTS. DEMOLITION OF FRONT PORCH AND EXISTING CARPORT. REMOVAL OF SIDE ADDITION.

FOR- #1421 CATHERINE STREET

Applicant - William Rowan

Application #H18-03-0002

If you wish to see the application or have any questions, you may visit the Planning Department during regular office hours at 1300 White Street, call 305-809-3975 or visit our website at www.cityofkeywest-fl.gov.

THIS NOTICE CAN NOT BE REMOVED FROM THE SITE UNTIL HARC FINAL DETERMINATION

ADA ASSISTANCE: It is the policy of the City of Key West to comply with all requirements of the Americans with Disabilities Act (ADA). Please call the TTY number at 800-955-8771 or 800-955-8770 (Voice) or the ADA Coordinator at 305-809-3731 at least five business days in advance for sign language interpreters, assistive listening devices, or materials in accessible format.

PROPERTY APPRAISER INFORMATION



Disclaimer

The Monroe County Property Appraiser's office maintains data on property within the County solely for the purpose of fulfilling its responsibility to secure a just valuation for ad valorem tax purposes of all property within the County. The Monroe County Property Appraiser's office cannot guarantee its accuracy for any other purpose. Likewise, data provided regarding one tax year may not be applicable in prior or subsequent years. By requesting such data, you hereby understand and agree that the data is intended for ad valorem tax purposes only and should not be relied on for any other purpose.

By continuing into this site you assert that you have read and agree to the above statement.

Summary

Parcel ID 00034820-000000 1035700 Account # Property ID 1035700 Millage Group 10KW

Location 1421 CATHERINE ST, KEY WEST

Address

KW KNIGHTS SUB PB 1-27 LOT 9 SQR 3 TR 14 OR311-556-557 OR528-299D/C Legal

OR1670-304/305(ORDER) OR1706-2180/82 OR1949-2096Q/C(LG) Description

(Note: Not to be used on legal documents)

Neighborhood

Subdivision

SINGLE FAMILY RESID (0100) **Property Class**

Sec/Twp/Rng 05/68/25 Affordable Nο

Housing



Owner

DONNELLY BRENDA J 1421 Catherine ST Key West FL 33040

Valuation

	2017	2016	2015	2014
+ Market Improvement Value	\$91,737	\$83,133	\$86,032	\$93,644
+ Market Misc Value	\$2,212	\$2,241	\$1,961	\$1,797
+ Market Land Value	\$471,114	\$392,870	\$297,459	\$222,626
= Just Market Value	\$565,063	\$478,244	\$385,452	\$318,067
= Total Assessed Value	\$279,041	\$273,302	\$271,402	\$269,248
- School Exempt Value	(\$25,000)	(\$25,000)	(\$25,000)	(\$25,000)
= School Taxable Value	\$254,041	\$248,302	\$246,402	\$244,248

Land

Land Use	Number of Units	Unit Type	Frontage	Depth
RESIDENTIAL DRY (010D)	3,739.00	Square Foot	41	92

Buildings

Building ID 2773 **Exterior Walls** ABOVE AVERAGE WOOD Style Year Built 1938 1994 **Building Type** S.F.R. - R1/R1 EffectiveYearBuilt WD CONC PADS Gross Sq Ft 1028 Foundation Finished Sq Ft 782 Roof Type GABLE/HIP Roof Coverage Stories 1 Floor METAL Flooring Type Condition AVERAGE CERM/CLAY TILE Perimeter **Heating Type** NONE with 0% NONE 126 Functional Obs 0 **Bedrooms** 2 Economic Obs 0 **Full Bathrooms** Depreciation % **Half Bathrooms** Interior Walls WALL BD/WD WAL 450 Grade Number of Fire Pl

Code	Description	Sketch Area	Finished Area	Perimeter
CPF	CARPORT FIN	121	0	0
FLA	FLOOR LIV AREA	782	782	0
OPF	OP PRCH FIN LL	85	0	0
SBF	UTIL FIN BLK	40	0	0
TOTAL		1.028	782	0

1/17/2018, 1:24 PM 1 of 4

Yard Items

Description	Year Built	Roll Year	Quantity	Units	Grade
PATIO	1954	1955	1	44 SF	2
WOOD DECK	1986	1987	1	280 SF	2
FENCES	2000	2001	1	100 SF	2

Sales

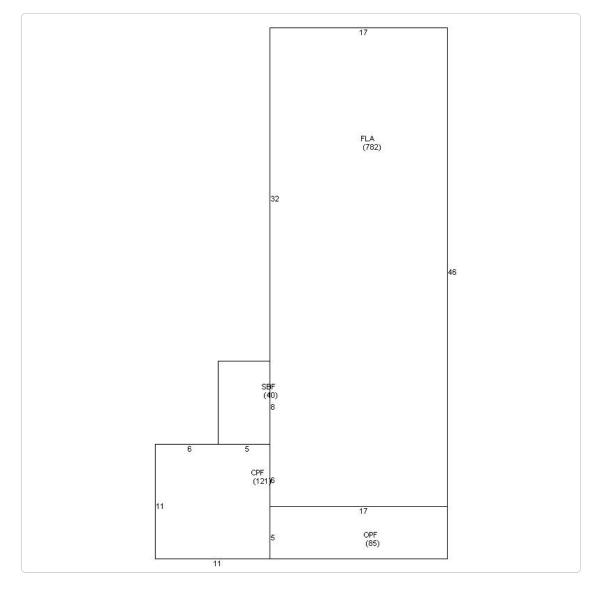
Sale Date	Sale Price	Instrument	Instrument Number	Deed Book	Deed Page	Sale Qualification	Vacant or Improved
6/22/2001	\$259,000	Warranty Deed		1706	2180	Q - Qualified	Improved

Permits

Number \$	Date Issued 🕏	Date Completed 🕏	Amount ♦	Permit Type 🕏	Notes ♦
06-4299	7/17/2006	9/28/2006	\$2,300		ATF-2.5 TON SPLIT SYSTEM
06-3981	6/30/2006	9/28/2006	\$900		ELECTRIC FOR A/C
06-0214	1/23/2006	7/7/2006	\$10,000	Residential	HURRICANE REPAIRS RE4PLACE DAMAGED ROOF WITH V-CRIMP
06-0243	1/23/2006	7/7/2006	\$5,000	Residential	HURRICANE REPAIRS INSTALL /8 PLYWOOD & INSUILATION FOR NEW ROOF
0102283	6/13/2001	10/15/2001	\$1,000	Residential	UPGRADE ELECTRICAL SERVIC
9601984	5/1/1996	8/1/1996	\$10,500		RENOVATIONS
9602078	5/1/1996	8/1/1996	\$1,700		ROOF
B933256	11/1/1993	10/1/1994	\$300		REPAIRS

Sketches (click to enlarge)

2 of 4 1/17/2018, 1:24 PM



Photos



3 of 4 1/17/2018, 1:24 PM

qPublic.net - Monroe County, FL

Мар



No data available for the following modules: Commercial Buildings, Mobile Home Buildings, Exemptions.

The Monroe County Property Appraiser's office maintains data on property within the County solely for the purpose of fulfilling its responsibility to secure a just valuation for ad valorem tax purposes of all property within the County. The Monroe County Property Appraiser's office cannot guarantee its accuracy for any other purpose. Likewise, data provided regarding one tax year may not be applicable in prior or subsequent years. By requesting such data, you hereby understand and agree that the

Last Data Upload Data: 1/16/2018, 3:27:39 AM

Schneider

Developed by
The Schneider
Corporation

4 of 4