

Historic Architectural Review Commission Staff Report for Item 19

To: Chairman Bryan Green and Historic Architectural Review

Commission Members

From: Enid Torregrosa, MSHP

Historic Preservation Planner

Meeting Date: January 23, 2018

Applicant: William Rowan, Architect

Application Number: H18-03-0004

Address: #1021 Washington Street

Description of Work:

Relocation of existing garage and raising the structure approximately 2'-5". Garage to be re adapted to guest house with new rear shed dormer and glass doors.

Site Facts:

The main house located at #1021 Washington Street is as a contributing resource to the historic district. The house, originally built circa 1926, has changed through time. Mr. Bernie Papy built the house, a 14 terms Florida Representative who served in the Florida House of Representatives representing Monroe County from 1935 until the 1962 term. The house is a unique example of a bungalow style located on a spacious lot. The house has been under renovations for the past years.

The existing three bay carport footprint was depicted for the first time in the 1948 Sanborn map. The current carport still stands as the carport depicted in a circa 1965 photograph taken by the property appraisers office. The structure is at grade and the flood zone is AE6. The applicant is requesting the minimum height in order to comply with flood requirements.

Guidelines and Ordinance Cited on Review:

• Secretary of The Interior's Standards and Guidelines for Rehabilitation (pages 16-23), specifically Standards 1, 2, 9 and 10.

- Roofing (page 26), specifically guideline 5.
- Dormers (page 27), specifically guidelines 1 and 2.
- Additions, alterations (pages 37a-37k), specifically guidelines 1, 2, 5, 6, and 9.

Staff Analysis

The Certificate of Appropriateness in review is for the re adaptive use of a historic carport. Due to the encroachment of the rear wall to the neighbor's property, the carport will be relocated 7'-6" from the rear property line and 5' from the side property line. As a requirement with relocations, the structure must meet FEMA. The proposed plan will raise the structure approximately 2' from its existing grade location. By doing this the westernmost bay will be raised over a concrete wall, while the rest two bays will be raised over footers.

The plans propose a wood deck in front of the central and easternmost bay, while changing the existing garage doors into sliding doors. The plan also includes the installation of a large shed dormer at the rear of the roof. The new shed roof will have metal shingles. A wood deck is also proposed on the east side of the carport, and sliding doors are proposed on the structure's east elevation.

Consistency with Guidelines

It is staff's opinion that the proposed design is consistent with the cited guidelines and SOIS. Character defining features of the garage will be preserved, while a new use is given to the structure. Staff finds that the "dormer" proposed on the rear is really a second floor addition. Although it will change the roof's configuration, the addition will not be visible from the street and will not have any adverse impact in surrounding properties.

APPLICATION

HARC MAJOR PROJECTS CERTIFICATE OF APPROPRIATENESS

\$400 NON-REFUNDABLE BASE APPLICATION FEE - OTHER FEES MAY BE APPLICABLE



City of Key West

1300 WHITE STREET KEY WEST, FLORIDA 33040

HARC COA #	REVISION #	INITIAL & DATE
18-0036000	1	
FLOOD ZONE	ZONING DISTRICT	BLDG PERMIT #

A PRE-APPLICATION MEETING WITH HARC STAFF IS REQUIRED PRIOR TO SUBMITTAL

ADDRESS OF PROPOSED PROJECT:	1021 WASHINGTON ST	c
NAME ON DEED:	EVAN/ARMO EXELL	PHONE NUMBER
OWNER'S MAILING ADDRESS:	1021 WASHINGTON ST	EMAIL
APPLICANT NAME:	WILLIAM ROWAN	PHONE NUMBER 296 37894
APPLICANT'S ADDRESS:	321 PEACON LANE	EMAIL vous ragmail.com
APPLICANT'S SIGNATURE:	Min R	DATE 12.86.17
ANY PERSON THAT MAKES CHAN	IGES TO AN APPROVED CERTIFICATE OFAPPRO	PRIATENESS MUST SUBMIT A NEW APPLICATION.
WORK AND THE SUBMITTED PLANS, THE AFC PROJECT INCLUDES: REPLACEMENT PROJECT INVOLVES A CONTRIBUTING PROJECT INVOLVES A STRUCTURE TH	OREMENTIONED DESCRIPTION OF WORK SHALL BE CONTROL TOF WINDOWS RELOCATION OF A STRUCTURE: YES ** NO INVOLVE HAT IS INDIVIDUALLY LISTED ON THE NATIONAL	JCTURE \succeq ELEVATION OF A STRUCTURE \succeq JES A HISTORIC STRUCTURE: YES \succeq NO REGISTER: YES NO \succeq
	RIPTION INCLUDING MATERIALS, HEIGHT, DIMEN	
GENERAL: MOVING STRUC	TURK (GARAGE) TO MEET I	REAR SIDE SETBACKS
RPISING STRUC	TRUPE (GARAGE) TO MART F	TEMP AND MAIN STRUCTURE
MAIN BUILDING: (GARAGE)	ADAPTIVE REDEE TO GUE	ST HOUSE PLUS GARAGE
ADDITION	of shoo dormer on i	REAR PORTION OF ROOF
RAISING S	TRUCTURE APPROX. 2.5	TO MEET FEMA
EST ADDING .	TWO SETS OF GLASS DOO	es that match texisting down
DEMOLITION (PLEASE FILL OUT AND A		
BENER APPEN	DIX	
		RECEIVED
858 5	Page 1 of 2	JAN 0 2 2017

BY:

APPLICATIONS MUST BE SUBMITTED IN PERSON WITH HARD COPIES BY 3PM ON THE SCHEDULED DEADLINE PLEASE SEND AN ELECTRONIC COPY OF ALL DOCUMENTS TO HARC@CITYOFKEYWEST-FL.GOV

ACCESSORY STRUCTU	RE(S): (THE STRUCTURE	16 to the AN Decressing s	STRUCTURE	
PAVERS: EXISTIN	LE (SEE PLAN)	FENCES: 6' HIGH FENCE BETWIE	FIEN STIPFIE	
	DEORS SURROUNDING CONNECTIVE WITH	PAINTING: MATOL EXISTING		
	E AND ACCESSORY BO	s.		
SITE (INCLUDING GRAD	ING, FILL, TREES, ETC):	POOLS (INCLUDING EQUIPMENT): SEE PLAN FOR		
SEE SITE F	ZON FOR LANDSCAPING	POOL & POOL ROUTHWENT		
ACCESSORY EQUIPMEN	NT (GAS, A/C, VENTS, ETC.):	OTHER:		
	ason to the location			
A/C COMPTURE	EQUIAMENT			
w/ POOL 15		MMISSION REVIEW E	XPIRES ON:	
OFFICIAL USE ONLY:	HARC COM		XPIRES ON:	
		/EDDEFERRED FOR FUTURE CONSIDERATION	10 10 10 10 10 10 10 10 10 10 10 10 10 1	

THIS APPLICATION MAY BE REVIEWED BY PLANNING DEPARTMENT STAFF.

STAFF REVIEW COMMENTS:

FIRST READING FOR DEMO:

HARC STAFF SIGNATURE AND DATE:

SECOND READING FOR DEMO:

HARC CHAIRPERSON SIGNATURE AND DATE:

HARC Certificate of Appropriateness: Demolition Appendix



EXISTING ROOF.

PERMIT #
,

KEY WEST	r, FLORIDA 33040							
ADDRESS OF PROPOSED PROJECT:	1021 WASHINGTON	J 5T.						
PROPERTY OWNER'S NAME:	EVAN/ PLMA E	ELL						
APPLICANT NAME: WILLIAM ROWAN								
I hereby certify I am the owner of record Appropriateness, I realize that this projection is required under this app submitted for review.	ct will require a Building Permit approva	PRIOR to proceeding with	the work outlined above and that a					
PROPERTY OWNER'S SIGNATURE		12/29/17	DATE AND PRINT NAME					
	DETAILED PROJECT DESCRIPT	TION OF DEMOLITION						
REMOVE TWO	THIRDS OF PEOR	ROOF PUR CON	USTRUCT					
SHED DORME	e. THE DORMER	WILL BE SET !	BACK FROM					
	THE ROOF 2 F		/					
	n the western f							
CRITERIA	FOR DEMOLITION OF CONTRIBUT	TING OR HISTORIC STRUCT	TURES:					
Before any Certificate of Appropriat must find that the following requires								
(1) If the subject of the application is a cirrevocably compromised by extreme d			emolished unless its condition is					
(a) The existing condition	of the building or structure is irrevoca	bly compromised by extreme	deterioration.					
NA.								
(2) Or explain how the building or struc	ture meets the criteria below:							
	e characteristics of a type, period, or t and distinguishable building entity w							
THE DEMOUT	IN IS RESTRICTED	TO THE REAR	TWO THROOS OF					

(i) Has not yielded, and is not likely to yield, information important in history. N.A. CRITERIA FOR DEMOLITION OF NON-CONTRIBUTING OR NON-HISTORIC STRUCTURES: The following criteria will also be reviewed by the Historic Architectural Review Commission for proposed demolitions. TI Commission shall not issue a Certificate of Appropriateness that would result in the following conditions (please review are comment on each criterion that applies); (1) Removing buildings or structures that are important in defining the overall historic character of a district or neighborhood so that the character is diminished. A PARTION OF THE REAR ROOF AREA (NOT SEEN FROM FUBLICAT) IS TO BE REMARD AND A SHOW ROOF CONSTRUCTOR IN ITS PLACE. (2) Removing historic buildings or structures and thus destroying the historic relationship between buildings or structures and open space. N.A. (3) Removing an historic building or structure in a complex; or removing a building facade; or removing a significant later addition that is important in defining the historic character of a site or the surrounding district or neighborhood. N.A.	N.A.
CRITERIA FOR DEMOLITION OF NON-CONTRIBUTING OR NON-HISTORIC STRUCTURES: The following criteria will also be reviewed by the Historic Architectural Review Commission for proposed demolitions. TI Commission shall not issue a Certificate of Appropriateness that would result in the following conditions (please review all comment on each criterion that applies); (1) Removing buildings or structures that are important in defining the overall historic character of a district or neighborhood so that the character is diminished. A PORTION OF THE REAR ROOF AREA (NOT SEEN FROM PUBLICET) IS TO BE DEMONDED AND A SHED ROOF CONSTRUCTED IN ITS PLACE. (2) Removing historic buildings or structures and thus destroying the historic relationship between buildings or structures and open space. (3) Removing an historic building or structure in a complex; or removing a building facade; or removing a significant later addition that is important in defining the historic character of a site or the surrounding district or neighborhood.	
CRITERIA FOR DEMOLITION OF NON-CONTRIBUTING OR NON-HISTORIC STRUCTURES: The following criteria will also be reviewed by the Historic Architectural Review Commission for proposed demolitions. TI Commission shall not issue a Certificate of Appropriateness that would result in the following conditions (please review arcomment on each criterion that applies); (1) Removing buildings or structures that are important in defining the overall historic character of a district or neighborhood so that the character is diminished. A PARTION OF THE REAR ROOF SERSA (NOT SEEN FROM PUBLICET) IS TO BE DEMONDED AND A SHED PORP CONSTRUCTED IN ITS PLACE. (2) Removing historic buildings or structures and thus destroying the historic relationship between buildings or structures and open space. N. A. (3) Removing an historic building or structure in a complex; or removing a building facade; or removing a significant later addition that is important in defining the historic character of a site or the surrounding district or neighborhood.	(i) Has not yielded, and is not likely to yield, information important in history.
The following criteria will also be reviewed by the Historic Architectural Review Commission for proposed demolitions. TI Commission shall not issue a Certificate of Appropriateness that would result in the following conditions (please review arcomment on each criterion that applies); (1) Removing buildings or structures that are important in defining the overall historic character of a district or neighborhood so that the character is diminished. A PARTION OF THE REAR ROOF AREA (NOT SEEN FROM PUBLICST). IS TO BE REMARD AND A SHED POOP KENSTRUCTED IN ITS PLACE. (2) Removing historic buildings or structures and thus destroying the historic relationship between buildings or structures and open space. N. A. (3) Removing an historic building or structure in a complex; or removing a building facade; or removing a significant later addition that is important in defining the historic character of a site or the surrounding district or neighborhood.	N.A.
The following criteria will also be reviewed by the Historic Architectural Review Commission for proposed demolitions. TI Commission shall not issue a Certificate of Appropriateness that would result in the following conditions (please review arcomment on each criterion that applies); (1) Removing buildings or structures that are important in defining the overall historic character of a district or neighborhood so that the character is diminished. A PARTION OF THE REAR ROOF AREA (NOT SEEN FROM PUBLICST). IS TO BE REMARD AND A SHED POOP KENSTRUCTED IN ITS PLACE. (2) Removing historic buildings or structures and thus destroying the historic relationship between buildings or structures and open space. N. A. (3) Removing an historic building or structure in a complex; or removing a building facade; or removing a significant later addition that is important in defining the historic character of a site or the surrounding district or neighborhood.	
Commission shall not issue a Certificate of Appropriateness that would result in the following conditions (please review as comment on each criterion that applies); (1) Removing buildings or structures that are important in defining the overall historic character of a district or neighborhood so that the character is diminished. A PRETIDEN OF THE REAR ROOF AREA (NOT SEEN FROM PUBLICE). IS TO BE REMOVED AND A SHED POOP CONSTRUCTED IN ITS PLACE. (2) Removing historic buildings or structures and thus destroying the historic relationship between buildings or structures and open space. N. A. (3) Removing an historic building or structure in a complex; or removing a building facade; or removing a significant later addition that is important in defining the historic character of a site or the surrounding district or neighborhood.	CRITERIA FOR DEMOLITION OF NON-CONTRIBUTING OR NON-HISTORIC STRUCTURES:
Character is diminished. A PORTION OF THE REAR ROOF AREA (NOT SEEN FROM PUBLICST). IS TO BE DEMONDED AND A SHED ROOF CONSTRUCTED IN ITS PLACE. (2) Removing historic buildings or structures and thus destroying the historic relationship between buildings or structures and open space. N. A. (3) Removing an historic building or structure in a complex; or removing a building facade; or removing a significant later addition that is important in defining the historic character of a site or the surrounding district or neighborhood.	commission shall not issue a Certificate of Appropriateness that would result in the following conditions (please review a
PLACE, (2) Removing historic buildings or structures and thus destroying the historic relationship between buildings or structures and open space. (3) Removing an historic building or structure in a complex; or removing a building facade; or removing a significant later addition that is important in defining the historic character of a site or the surrounding district or neighborhood.	하는 그렇지도 다양하다가 들었다면 하는 생물을 하실을 하는데 하는 것이 하는데
PLACE, (2) Removing historic buildings or structures and thus destroying the historic relationship between buildings or structures and open space. (3) Removing an historic building or structure in a complex; or removing a building facade; or removing a significant later addition that is important in defining the historic character of a site or the surrounding district or neighborhood.	A PORTION OF THE REAR ROOF AREA (NOT SEEN FROM PUBLICST)
(2) Removing historic buildings or structures and thus destroying the historic relationship between buildings or structures and open space. (3) Removing an historic building or structure in a complex; or removing a building facade; or removing a significant later addition that is important in defining the historic character of a site or the surrounding district or neighborhood.	IS TO BE DEMONSO AND A SHED POOF CONSTRUCTED IN ITS
(3) Removing an historic building or structure in a complex; or removing a building facade; or removing a significant later addition that is important in defining the historic character of a site or the surrounding district or neighborhood.	Punce,
(3) Removing an historic building or structure in a complex; or removing a building facade; or removing a significant later addition that is important in defining the historic character of a site or the surrounding district or neighborhood.	2) Removing historic buildings or structures and thus destroying the historic relationship between buildings or structures and open space.
important in defining the historic character of a site or the surrounding district or neighborhood.	N.A.
important in defining the historic character of a site or the surrounding district or neighborhood.	
important in defining the historic character of a site or the surrounding district or neighborhood.	
N.A.	. 그 그리아 이 사람이 하는 것이 있다면 이 사람이 이렇게 하는 것이 하는 것이 없어 없는 것이 없었다면 하는 것이 없는 것이 없어 없는 것이 없는 것이 없는 것이 없어
	N.A.
(4) Removing buildings or structures that would otherwise qualify as contributing.) Removing buildings or structures that would otherwise qualify as contributing.
N.Z.	N.Z.

Nothing in this application is intended to alter the authority of the Building Official to condemn for demolition dangerous buildings,

Enid Torregrosa

From: Evan Bell - Ecoscapes <idg5@bellsouth.net>

Sent: Thursday, January 18, 2018 7:51 AM

To: Enid Torregrosa
Cc: Enid Torregrosa

Subject: FW: 1021 Washington Street

Enid

Great to see you yesterday. Thanks for filling in the gaps where Bill left out..

Below you will see email from my rear neighbor..

Let me know if I can assist further.

E

From: paula carbonell [mailto:noworrieskw@netzero.net]

Sent: Thursday, January 18, 2018 6:47 AM

To: Keysecoscapes@gmail.com **Subject:** 1021 Washington Street

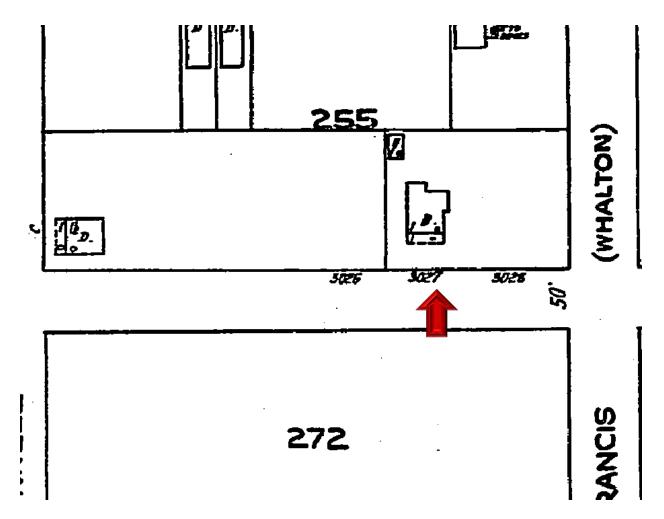
Evan Bell Enid Torregrosa HARC January 18, 2018 My address is 1016 South, Key West. My home is directly behind and adjacent to 1021 Washington Street, owned by Evan Bell. Evan has discussed with me his proposed plan to relocate the "garage' at the rear of the property. For quite a number of years the present location of the garage has been problematic. I am agreeable to relocation off of the property line and renovation of the structure. I look forward to the site plans and proposed changes. I feel that the relocation of the "garage" will be most beneficial to me as well as to Mr. Bell and his family Sincerely, Paula J. Carbonell

Duchess Says Goodbye To Royal Family

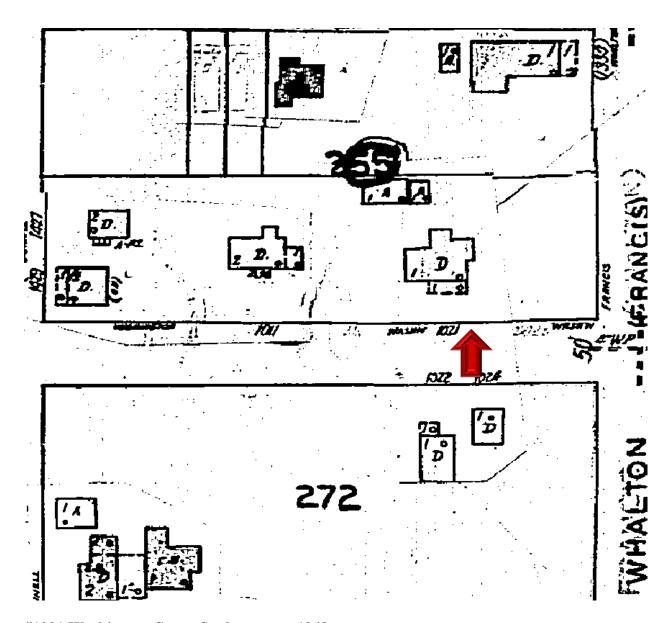
risingstarnewspaper.com

http://thirdpartyoffers.netzero.net/TGL3242/5a608950a13ea9504fd4st03vuc

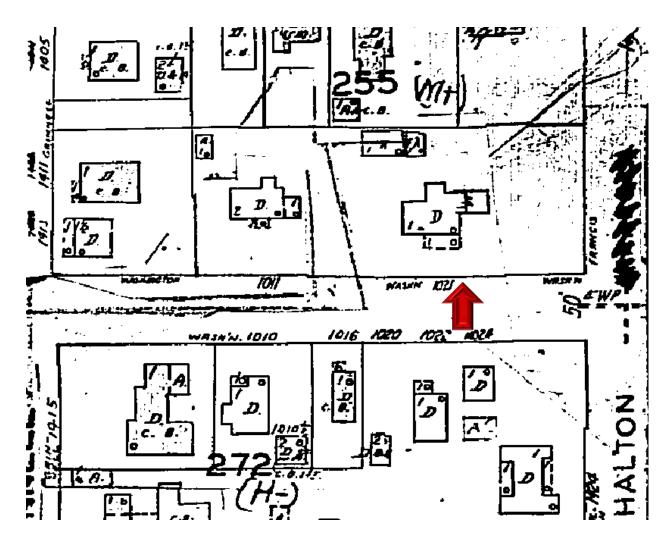




#1021 Washington Street Sanborn map 1926



#1021 Washington Street Sanborn map 1948



#1021 Washington Street Sanborn map 1962

PROJECT PHOTOS



#1021 Washington Street main house circa 1965. Monroe County Library



#1021 Washington Street garage circa 1965. Monroe County Library













Boundary Survey Map of part of Lots 4 \$ 5, all Lots 6 \$ 7, Block 6, KEY WEST WEBB REALTY COMPANY'S SUBDIVISION LEGEND Set 3/4" Iron Pipe w/cap (6298) Set Nail & Disc (6298) Record (M/R) Measured & Record C.B.S. Concrete Block Structure $R \setminus W$ Right of Way Chain Link Fence Whalton St. Centerline Wood Utility Pole 45' (r) -R/W Line-44'8" (r) Concrete Utility Pole Point of Commencing Overhead Utility Lines Sewer Cleanout Remainder Remainder Lot 4 Lot 5 66.00, Point of 89.67' Lot 3 Part of Generator Lot 4 OMO Planter 22.33' (m) Part of Lot 5 112' (r) Washington 0 29.5 Wall 0.3' Out-1 One Story Frame Lot 6 Lot 18 Brick Structure Eo Out 121.00' E 48, BI 28.9' 112' (r) 0.3' Clear-2' Overhang (Typical) Concrete Concrete Lot 17 on line Lot 7 One Story C.B.S. 16.3' 25.0 112.00' (m/r) Lot 8 Sheet One of Two Sheets J. LYNN O'FLYNN, Inc. NOTE: This Survey Map is not Professional Surveyor & Mapper PSM #6298 full and complete without the attached Survey Report. 3430 Duck Ave., Key West, FL 33040 (305) 296-7422 FAX (305) 296-2244

Boundary Survey Report of part of Lots 4 \$ 5, all Lots 6 \$ 7, Block 6, KEY WEST WEBB REALTY COMPANY'S SUBDIVISION

NOTES:

1. The legal description shown hereon was authored by the undersigned.

This survey does not determine or imply ownership. 2. Underground foundations and utilities were not located.

3. All angles are 90° (Measured & Record) unless otherwise noted.

4. Street address: 1021 Washington Street, Key West, FL.

5. This survey is not valid without the signature and the original raised seal of a Florida licensed surveyor and mapper.

6. Lands shown hereon were not abstracted for rights-of-way, easements, ownership, or other instruments of record.

7. North Arrow is assumed and based on the legal description.

8. Date of field work: August 26, 2015

9. Ownership of fences is undeterminable, unless otherwise noted.

10. The Survey Report is not full and complete without the attached Survey Map.

BOUNDARY SURVEY OF: A parcel of land on the Island of Key West and known on William A. Whitehead's map of said Island delineated in February A.D. 1829, as part of Tract Eighteen (18), and is now more particularly known and described as part of Lots Four (4) and Five (5), all of Lots Six (6) and Seven (7) of Block Six (6) of said Tract Eighteen (18), made by the Webb Realty Company and recorded in Plat Book 1, Page 42, of the Public Records of Monroe County, Florida, said parcel being more particularly described by metes and bounds as follows: COMMENCE at the intersection of the Northwesterly right of way line of Washington Street with the Southwesterly right of way line of Whalton Street and run thence Southwesterly along the Northwesterly right of way line of the said Washington Street for a distance of 66.00 feet to the Point of Beginning; thence continue Southwesterly along the Northwesterly right of way line of the said Washington Street for a distance of 121.00 feet to the Southerly corner of the said Lot 7; thence Northwesterly and at right angles along the Southwesterly boundary line of the said Lot 7 for a distance of 112.00 feet to the Westerly corner of the said Lot 7; thence Northeasterly and at right angles along the Northwesterly boundary line of the said Lots 6 and 7, for a distance of 95.75 feet to the Northerly corner of the said Lot 6; thence Southeasterly and at right angles for a distance of 22.33 feet to the Westerly corner of the said Lot 4; thence Northeasterly and at right angles along the Northwesterly boundary line of the said Lot 4 for a distance of 25.25 feet; thence Southeasterly and at right angles for a distance of 89.67 feet back to the Point of Beginning.

BOUNDARY SURVEY FOR: Evan Bell; Wells Fargo;

Sanchez & Ashby, P.A.;

Chicago Title Insurance Company;

I HEREBY CERTIFY that this survey was made under my responsible charge and meets the Standard of Practice as set forth by the Florida Board of Professional Surveyors & Mappers in Chapter 5J-17, Florida Administrative Code, pursuant to Section 472.027, Florida Statutes.

J. LYNN O'FLYNN, INC.

J. Lynn O'Flynn, PSM

Florida Reg. #6298

THIS SURVEY IS NOT ASSIGNABLE

August 26, 2015 Recertified November 18, 2015

Sheet Two of Two Sheets

J. LYNN O'FLYNN, Inc.

Professional Surveyor & Mapper PSM #6298

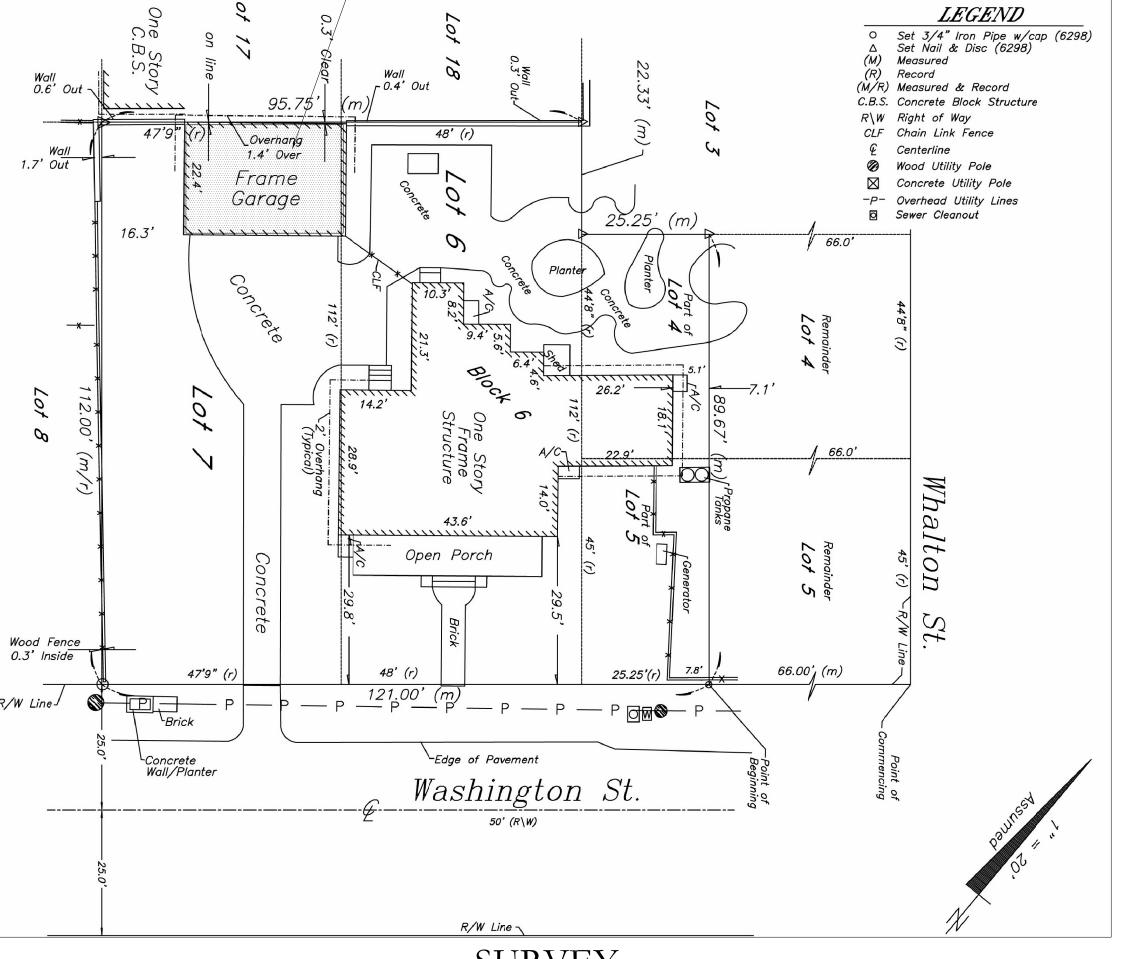
3430 Duck Ave., Key West, FL 33040 (305) 296-7422 FAX (305) 296-2244

PROPOSED DESIGN

DATE: 12-25-2017

BELL RESIDENCE GARAGE RELOCATION AND REMODEL

1021 WASHINGTON STREET KEY WEST, FLORIDA 33040



- STRUCTURE TO BE RELOCATED

SURVEY



STREET VIEW (FROM WASHINGTON STREET)



FRONT VIEW GARAGE



SITE LOCATION

		SHEET INDEX
N	O.	DESCRIPTION
1	С	COVER, SURVEY, NOTES, LOCATION, PHOTOS
2	Αl	DEMO PLAN, PARTIAL PLAN EXISTING, ELEVATIONS
3	A2	PARTIAL PLAN & ELEVATIONS PROPOSED, NOTES, SECTION
4	A3	DETAILS, NOTES, RELOCATION PLAN, STREETSCAPE

PROPOSED WORK

- RELOCATE AND ELEVATE EXISTING HISTORIC GARAGE.
- FINISH INTERIOR OF EXISTING GARAGE PER PLANS.
- REPLACE EXISTING WOOD DOORS WITH IMPACT RATED DOORS.
- REGRADE EXISTING YARD TO ACCOMODATE NEW ELEVATION.
 INSTALL NEW WOOD DECK FROM RELOCATED GARAGE TO EXISTING RESIDENCE.

GENERAL NOTES

All work shall comply with the Florida Building Code, latest edition, and all applicable laws, codes and ordinances of the city, county, and the state of Florida. In the city of Key West, applicable Codes forming the basis of this design and compliance requirements for the contractor include:

BUILDING: Florida Building Code, 2014

ELECTRICAL: National Electrical Code, 2014

PLUMBING: Florida Building Code (Plumbing), 2014

MECHANICAL: Florida Building Code (Mech.), 2014

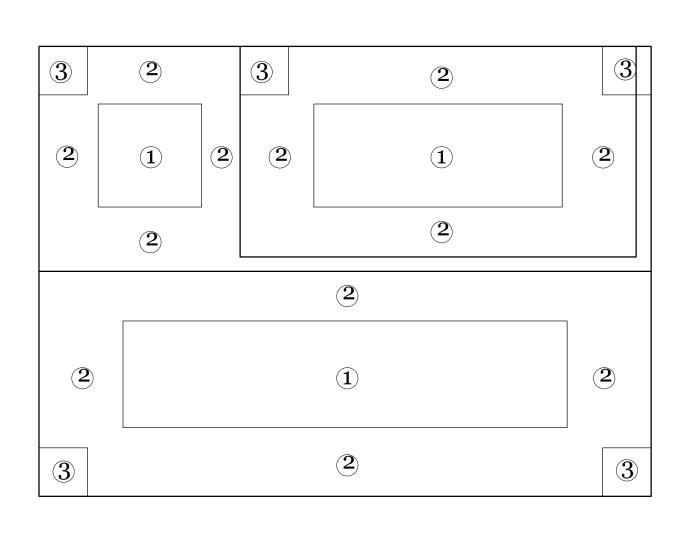
This project is designed in accordance with A.S.C.E. 7-10 to resist wind loads of 180 mph (gusts) (Exposure C)

LP Gas Code, 2014 edition (NFPA 58)

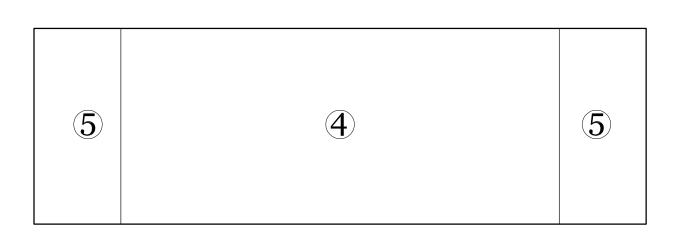
PROJECT DATA							
	PROPOSED		EXISTING		ALLOWED		VAR. REQ
RE NO.	000-39160-0000	000-39160-000000					
SETBACKS:							
FRONT	21.4'		21.4'		30'		NO
SIDE	5.5'	5.5'		15.1'		5'	
SIDE	5.1'	5.1'		5.1' 5'			NO
REAR	7.5' AUX BUIL	7.5' AUX BUILDING		-1.4' 25'			NO
LOT SIZE	12,988 S.F.	12,988 S.F.			6,000 S.F. MIN.		NO
BUILDING COVERAGE	3,894 S.F.	30%	3,845 S.F.	30%	4,545 S.F.	35%	NO
BUILDING HEIGHT	19'±	19'±			30'		NO
IMPERVIOUS AREA	5,989 S.F.	46%	6,615 S.F.	51%	6,494 S.F.	50%	NO
OPEN SPACE	5,128 S.F.	39%	5,537 S.F.	43%	4,545 S.F. MIN.	35%	NO

Floor a	nd Roof Live Loads
Attics:	20 psf w/ storage, 10 psf w/o storage
Habitable Attics, Bedroom:	30 psf
All Other Rooms:	40 psf
Garage:	40 psf
Roofs:	20 psf
Wi	nd Design Data
Ultimate Wind Speed:	180 mph
Nominal Wind Speed:	139 mph
Risk Category:	П
Wind Exposure:	C
Enclosure Classification:	Enclosed
Internal Pressure Coefficient:	0.18 +/-
Components and Cladding Desi	gn Pressures:
Roofing Zone	1: +24.2 psf max., -38.6 psf min.
Roofing Zone	2: +24.2 psf max., -67.1 psf min.
Roofing Zone	3: -99.2 psf min.
Roofing a	at Zone 2 Overhangs: -78.4 psf min.
Roofing a	at Zone 3 Overhangs: -132.0 psf min.
Stucco, Cladding, Doors & Win	ndows:
Zone	4: +42.1 psf max., -45.6 psf min.
Zone	5: +42.1 psf max., -56.3 psf min.
End Zone Wide	th: 4.00 ft.
The Nominal Wind Speed wa and Cladding Design Pressures.	as used to determine the above Component
All exterior glazed openings per Section 1609.1.2 of the 2014	shall be protected from wind-borne debris as 4 FBC.
The site of this building is not as per Section 1609.1.1.1 of the	subject to special topographic wind effects 2014 FBC.
Geotec	chnical Information
Design Soil Load-Bearing Capa	city: 2,000 psf
Flo	ood Design Data
Flood Zone:	AE6
Elevation of Lowest Floor:	7.50 NAVD

PRESSURE COMPONENT DESIGN



PRESSURE ZONES -ROOF-PLAN VIEW



PRESSURE ZONES -WALLS-ELEVATION VIEW END ZONE = 4'

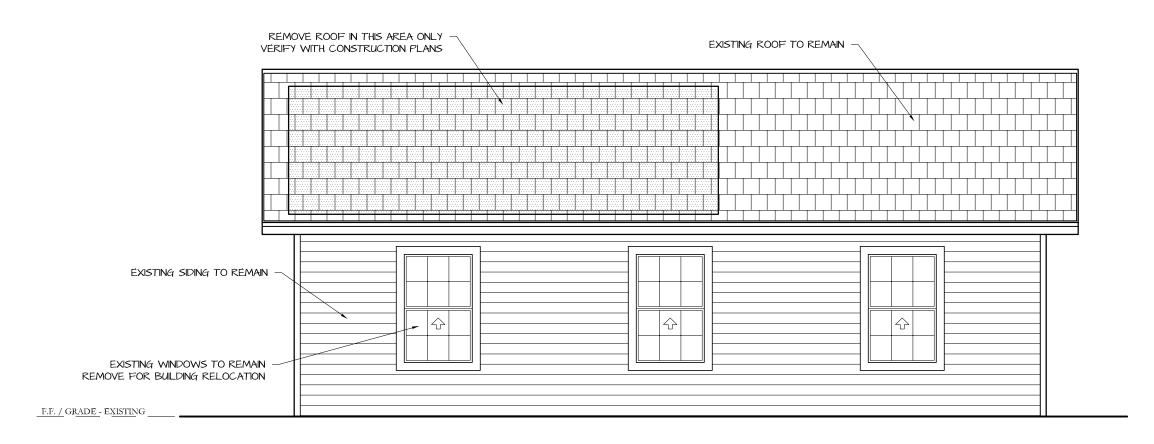
DATE: 12-25-2017

2 OF 4

- 14'-10<u>1</u>" SETBACK EXISTING ROLL UP GARAGE DOORS TYP. LANDSCAPE







1/4'' = 1'-0''

DEMOLITION NOTES I. If Demolition commences prior to permit, GC shall obtain demo permits.

2. Furnish all labor and materials as required to complete demolition and removal of all items as indicated.

3. Provide strict control of job cleaning and prevent dust and debris from emanating from demolition area. Keep area clean. 4. If any questions arise as to the removal of any material, clarify the point in question with the architect or owner before proceeding.

5. At completion of demolition work the construction areas shall be left in "broom clean" condition. All debris and misc. material shall be moved to waste area provided by the contractor. 6. Debris removal must be performed in accordance with owner and building management requirements and procedures.

7. Carefully remove all existing light fixtures and lenses (where demolition is note) and store for future use. Before indicated

reinstallation, inspect each fixture and repair or replace parts as required. All relocated fixtures shall be in full operating order. All tubes and/or ballasts not reused shall be disposed of in a proper manner.

8. In partitions to be removed, remove all outlets, stitches, wires, etc. to their source as required. 9. Contractor shall be responsible for patching and/or repairing any damage caused by him or his subcontractors to existing

construction. Refinish to match existing adjacent finish or as noted herein.

10. No existing smoke detector, public address speaker, fire alarm box or similar device, including the associated wiring shall be damaged during demolition and subsequent construction. Relocation of smoke detectors, public address speakers and fire alarm equipment, necessitated by new construction shall be accomplished as a first priority, and per the plans. No active smoke detector shall be covered or otherwise removed or used for other than its intended purpose.

II. Remove all interior doors U.N.O.

12. Removal of any equipment, cabling, switches, and conduit pertaining to data/communications and telephone shall be verified with telephone companies or service owner data/communications representative as required to prevent new construction delays.

13. Carefully remove windows and doors as noted in plans for possible reuse.

14. Demolition is not necessarily limited to what is shown on the drawings. The intent is to indicate the general scope of demolition required

to complete the work in accordance with the contract drawings.

15 Shore or support headers as needed 16. Contractor to coordinate with owner for reuse of existing millwork.

17. Verify with Architect or Engineer before removal of any structural support not shown in drawings

18. Support walls and roof with temporary supports during relocation of building

19. Replace existing sill beam where needed when placed on new footers and stem wall. 20. use extreeme caution with existing siding, roofing, and historical members.

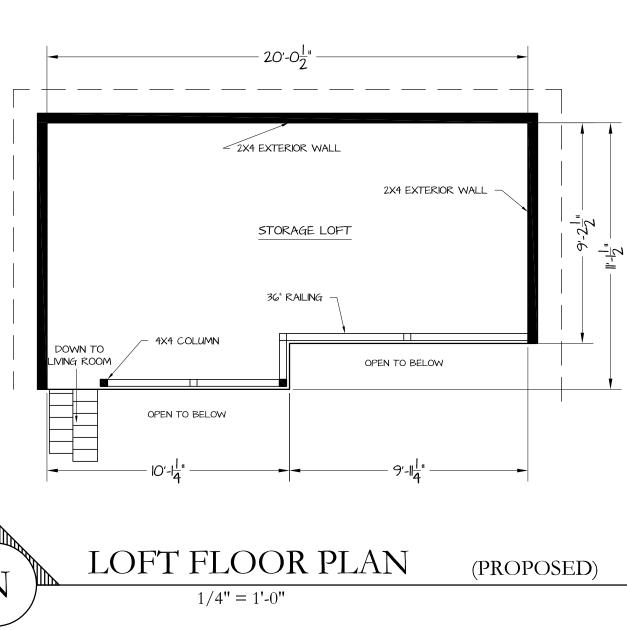
NORTH ELEVATION (EXISTING)





PROJECT NO:

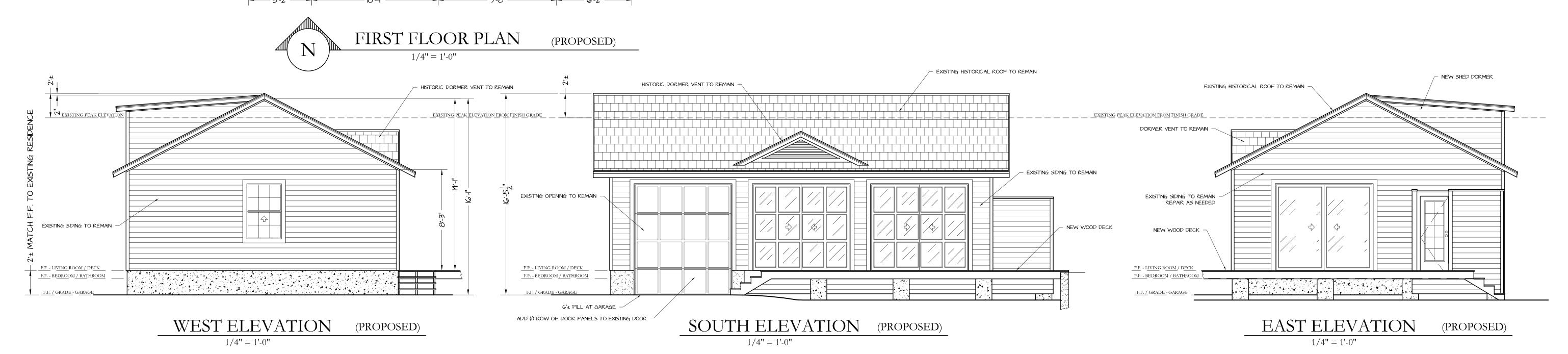
DATE: 12-25-2017





DOOR SCHEDULE

MK.	TYPE	SIZE	MATERIAL	FINISH	NOTES	NOA
1	_	9'-0" X 8'-0"	WOOD	PAINT	ADD WOOD PANELS TO EXISTING DOOR	
2	- 11	7'-0" × 8'-0"	IMPACT ALUMINUM	PAINT	SLIDING (MATCH HISTORIC PANELS) TM WINDOWS SERIES 390	+80.0 / -94.0 PSF 13-0517.01 7/3/18 PRES. REQ. +37.2 / -40.7 PSF
3	11	7'-0" × 8'-0"	IMPACT ALUMINUM	PAINT	SLIDING (MATCH HISTORIC PANELS) TM WINDOWS SERIES 390	+80.0 / -94.0 PSF 13-0517.01 7/3/18 PRES. REQ. +37.2 / -40.7 PSF
4	111	6'-8" X 2'-4"	IMPACT ALUMINUM	PAINT	IMPACT EXTERIOR FULL LIGHT OUT SWING	+80.0 / -80.0 PSF 15-0G11.05 4/21/21 PRES. REQ. +40.8 / -44.4 PSF



CONSTRUCTION PLAN GENERAL NOTES

I. Do not scale drawings, written dimensions govern. All partition locations shall be as shown on the partition plan. In case of conflict, verify with the owner or architect.

5' SETBACK

EXISTING WINDOWS TO REMAIN

GARAGE

BEDROOM

LIVING ROOM 19'-10" X 12'-3"

WOOD DECK

WOOD DECK

2. All new gypsum board partitions shall be taped and sanded smooth with no visible joints. Patch and repair surfaces to match adjacent or adjoining surfaces where required. All surfaces shall be aligned and sanded

3. All partitions are dimensioned from finish face of gypsum board to finish face of gypsum board unless otherwise noted. All dimensions marked "Clear" or "clr" shall be maintained and shall allow for thicknesses of all wall finishes, U.N.O.

4. Dimensions noted "clear" or "clr" must be accurately maintained and shall not vary more than +/- 1/8" without instruction from architect and/or owner, as applicable.

5. Dimensions marked +/- mean a tolerance not greater nor smaller than 2 inches from indicated dimension, U.N.O. verify field dimensions exceeding tolerance with architect or owner.

6. All dimensions to the exterior window wall are to the inside face of sill, U.N.O. 7. Notify architect or owner of any discrepancies of conflicts in the locations of the new construction.

8. All exposed gypsum board edges to have metal edge trim work or equivalent.

9. All work shall be directed and installed, plumb, level, square, and true and in proper alignment. 10. Obtain approval from architect or owner, as applicable, prior to modifying building components, systems and items not identified prior to adjusting any and all other field conditions required to fit plans. 11. All existing and new floor penetrations for piping shall be fully blocked and sealed in accordance with the

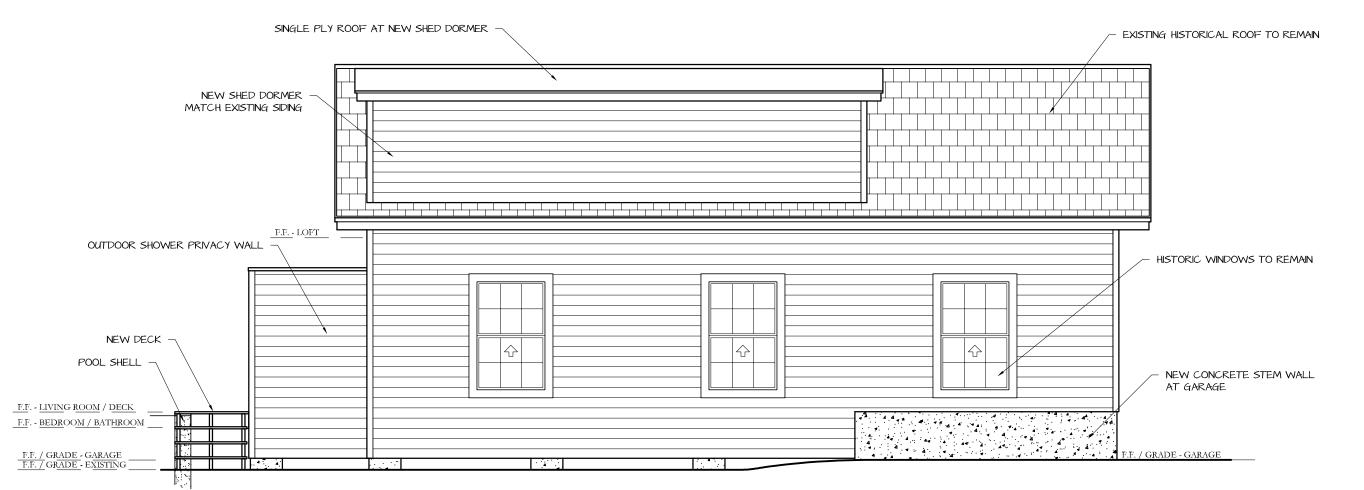
applicable building fire codes." 12^{1} . Trim the bottoms of the doors to clear the top of finished floor, as applicable, by $\frac{1}{2}$ " maximum, U.N.O., Verify slab conditions, trim each door to fit condition. Where radical variations in floor elevation exist,

doors shall be ordered with bottom stile sized to accommodate these undercut conditions.
13. Dimensions locating doors are to the inside of edge of jamb U.N.O.
14. All "wet walls" to receive concrete board or green board.

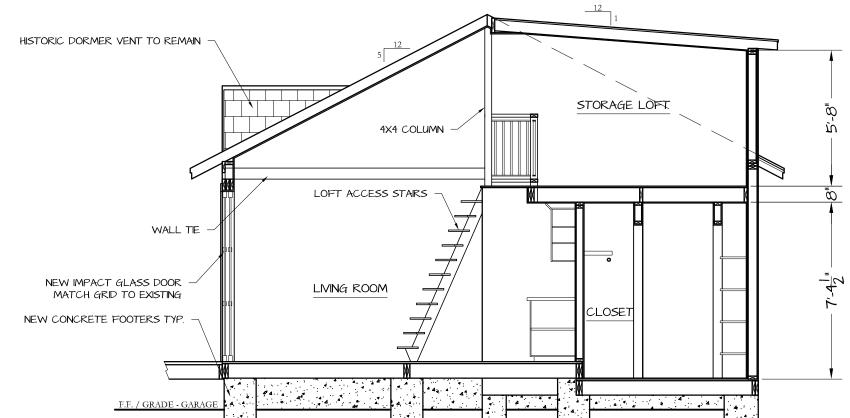
15. Remove all concrete slabs on grade to be under new wood framed deck.

16. New location of garage to be min. 5' from side property line and min. of 7.5' from rear property line.

17. Grade existing earth to accomidate new garage floor.

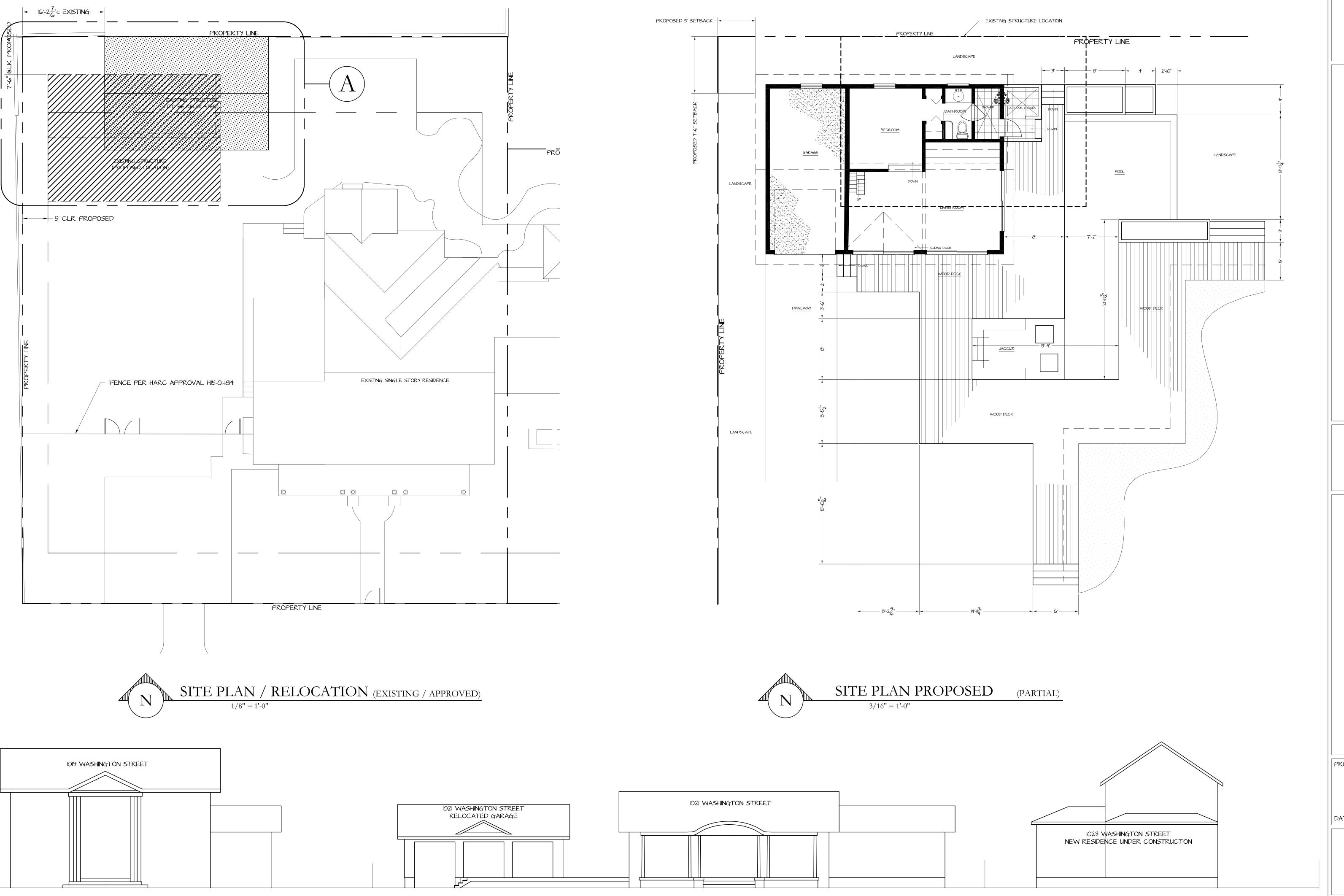






SECTION VIEW (PROPOSED)

3 OF 4



TO I L I L I AR SZI PEACON LANE

DATE: 12-25-2017

A3
4 OF 4

STREETSCAPE (PROPOSED)

The Historic Architectural Review Commission will hold a public meeting at <u>5:30 p.m., January 23, 2018 at City Hall, 1300 White Street</u>, Key West, Florida. The purpose of the hearing will be to consider a request for:

RELOCATION OF EXISTING GARAGE AND RAISING THE STRUCTURE APPROXIMATELY 2'-5". GARAGE TO BE RE ADAPTED TO GUEST HOUSE WITH NEW REAR SHED DORMER AND GLASS DOORS. PARTIAL DEMOLITION OF REAR ROOF OF EXISTING GARAGE.

#1021 WASHINGTON STREET

Applicant – William Rowan, Architect Application #18-03-004 If you wish to see the application or have any questions, you may visit the Planning Department during regular office hours at 1300 White Street, call 305-809-3973 or visit our website at www.citvofkevwest-fl.gov.

THIS NOTICE CAN NOT BE REMOVED FROM THE SITE UNTIL HARC FINAL DETERMINATION

ADA ASSISTANCE: It is the policy of the City of Key West to comply with all requirements of the Americans with Disabilities Act (ADA). Please call the TTY number at 800-955-8771 or 800-955-8770 (Voice) or the ADA Coordinator at 305-809-3811 at least five business days in advance for sign language interpreters, assistive listening devices, or materials in accessible format.

PROPERTY APPRAISER INFORMATION



Disclaimer

The Monroe County Property Appraiser's office maintains data on property within the County solely for the purpose of fulfilling its responsibility to secure a just valuation for ad valorem tax purposes of all property within the County. The Monroe County Property Appraiser's office cannot guarantee its accuracy for any other purpose. Likewise, data provided regarding one tax year may not be applicable in prior or subsequent years. By requesting such data, you hereby understand and agree that the data is intended for ad valorem tax purposes only and should not be relied on for any other purpose.

By continuing into this site you assert that you have read and agree to the above statement.

Summary

00039160-000000 Parcel ID Account # 1039900 Property ID 1039900 Millage Group 10KW

1021 WASHINGTON ST, KEY WEST Location

Address

KW WEBB REALTY CO SUB PB1-42 PT LOTS 4 AND 5 AND ALL LOTS 6

Legal Description AND 7 SQR 6 TR 18 OR145-472/74 OR2290-1990/1992E OR2743-

1523/25 OR2770-1963-65

(Note: Not to be used on legal documents)

Neighborhood 6131

SINGLE FAMILY RESID (0100) **Property Class**

The Webb Realty Co Subdivision

Sec/Twp/Rng 05/68/25 Affordable

Housing



Owner

BELL EVAN A 1120 SEMINARY ST KEY WEST FL 33040

Valuation

	2017	2016	2015	2014
+ Market Improvement Value	\$285,220	\$213,216	\$0	\$268,522
+ Market Misc Value	\$17,730	\$17,778	\$0	\$16,604
+ Market Land Value	\$825,324	\$1,434,367	\$1,449,262	\$1,743,302
= Just Market Value	\$1,128,274	\$1,665,361	\$1,449,262	\$2,028,428
= Total Assessed Value	\$1,128,274	\$1,665,361	\$262,499	\$929,865
- School Exempt Value	\$0	\$0	(\$25,000)	(\$25,000)
= School Taxable Value	\$1,128,274	\$1,665,361	\$237,499	\$904,865

Land

Land Use	Number of Units	Unit Type	Frontage	Depth
RES SUPERIOR DRY (01SD)	12.987.00	Square Foot	0	0

3

0

500

Buildings

Building ID 3068 **Exterior Walls** ABOVE AVERAGE WOOD Style Year Built 1953 **Building Type** S.F.R. - R1/R1 EffectiveYearBuilt 2008 Gross Sq Ft **CONCR FTR** Foundation Finished Sq Ft 2007 Roof Type GABLE/HIP 1 Floor **Roof Coverage** METAL Stories CONC S/B GRND Condition GOOD Flooring Type Perimeter 232 **Heating Type** FCD/AIR DUCTED with 0% NONE

Functional Obs Bedrooms Economic Obs **Full Bathrooms** Depreciation % 8 Half Bathrooms WALL BD/WD WAL Interior Walls Grade

Code	Description	Sketch Area	Finished Area	Number of Fire Pl Perimeter	1
DGF	DETCHED GARAGE	704	0	0	
OPX	EXC OPEN PORCH	136	0	0	

Code	Description	Sketch Area	Finished Area	Perimeter
FLA	FLOOR LIV AREA	2,007	2,007	0
OPU	OP PR UNFIN LL	160	0	0
TOTAL		3,007	2,007	0

Yard Items

Description	Year Built	Roll Year	Quantity	Units	Grade
FENCES	1952	1953	1	2100 SF	5
PATIO	1975	1976	1	1571 SF	2
BRICK PATIO	1998	1999	1	100 SF	3

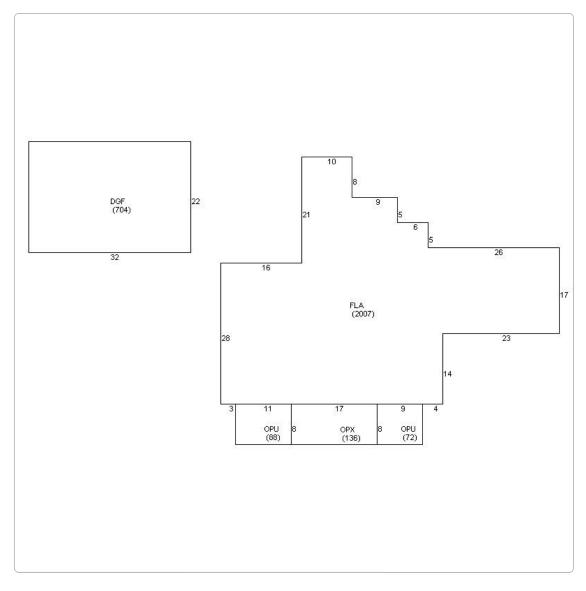
Sales

Sale Date	Sale Price	Instrument	Instrument Number	Deed Book	Deed Page	Sale Qualification	Vacant or Improved
11/19/2015	\$1,400,000	Warranty Deed		2770	1963	37 - Unqualified	Improved
5/29/2015	\$2,500,000	Warranty Deed		2743	1523	05 - Qualified	Improved

Permits

Number ♦	Date Issued	Date Completed ♦	Amount \$	Permit Type ♦	Notes ≑
17-1084	3/28/2017		\$29,000	Residential	ELECTRICAL WIRING AS PER PLANS.
17-0298	3/13/2017		\$500,000	Residential	CONSTRUCT ONE NEW SINGLE FAMILY RESIDENCE; APPROX 2200 SF
16-2784	9/7/2016	3/2/2017	\$13,878	Residential	INSTALL 3 TON AND 2 TON SYSTEM WITH 15 DROPS
16-3176	8/30/2016		\$5,000	Residential	INSTALL 112SF OF 4'H ALONF FRONT, INSTALL 35' OF 6'H PICKET
16-2844	8/16/2016	3/2/2017	\$16,500	Residential	ROUGH AND SET 3 BATHROOMS, 4 LAVS, 3 TOILETS, 3 SHOWERS, 1 TUB,1 KITCH SINK, 1 BAR SINK
16-1898	5/12/2016	3/2/2017	\$4,000	Residential	COMPLETE ELECTRICAL REMODEL OF RESIDENTIAL DWELLING PER PLANS
15-4838	5/9/2016	3/17/2017	\$150,000	Residential	ADDING NEW BATHROOM, REMOVE INTERIOR WALLS ISNTALL STELL COLUMN ALL BEAM CLEANINGUP AND SISSTERING CEILING RAFTERW REMODELING KITCHEN AND BATHROOM. INSTALL IMPACT DOORS AND WINDOWS NEW INSULATION
16-1275	5/9/2016		\$2,800	Residential	CONSTRUCT WOOD FENCE FOR SEPARATION OF LOSTS. 6' FENCE 110' SIDES AND REAR 1 GATE.
15-2542	6/24/2015	7/10/2015	\$6,000	Residential	DEMOLITION OF SINGLE-FAMILY RESIDENTIAL UNIT (COTTAGEO RESERVING ITS BPAS EXEMPTION FOR NEW SINGLE FAMILY RESIDENCE ON LOT 3.
07-1467	3/27/2007	7/31/2007	\$3,260	Residential	R & R EAST GABLE END FASCIA
07-1153	3/7/2007	7/31/2007	\$10,620	Residential	INSTALL STAND BY 16KW GENERATOR TO BE ABOVE FLOOD PAIAIN
03-3730	11/10/2003	11/16/2004	\$42,626	Residential	FOUNDATION & ADDITION
03-3703	10/24/2003	11/16/2004	\$4,900	Residential	ELECTRICAL
03-3719	10/24/2003	11/16/2004	\$3,000	Residential	PLUMBING
03-0586	3/7/2003	11/16/2004	\$6,000	Residential	REPLACE FENCE
03-0217	1/27/2003	11/16/2004	\$6,000	Residential	REPAINT GUEST HOUSE
02-2023	7/26/2002	10/9/2002	\$2,500	Residential	REPAINT ALL BUILDINGS
02-1174	5/7/2002	10/9/2002	\$3,000	Residential	REPAIR TERMITE DAMAGE
01-3244	9/27/2001	10/31/2001	\$2,300	Residential	FENCE REPAIRS
01-2253	6/14/2001	10/31/2001	\$2,500	Residential	REPLACE GUTTERS/DOWNSPOUT
98-1931	8/24/1998	12/12/1998	\$1,000	Residential	HURRICANE SHUTTERS
98-0752	3/17/1998	12/12/1998	\$5,000	Residential	REPLACE TILE ON PORCH
97-3066	9/1/1997	12/1/1997	\$3,000	Residential	REPAINT HOUSE
97-2167	7/1/1997	12/1/1997	\$5,400	Residential	AWNINGS

Sketches (click to enlarge)



Photos



Мар



No data available for the following modules: Commercial Buildings, Mobile Home Buildings, Exemptions.

The Monroe County Property Appraiser's office maintains data on property within the County solely for the purpose of fulfilling its responsibility to secure a just valuation for ad valorem tax purposes of all property within the County. The Monroe County Property Appraiser's office cannot guarantee its accuracy for any other purpose. Likewise, data provided regarding one tax year may not be applicable in prior or subsequent years. By requesting such data, you hereby understand and agree that the

Last Data Upload Data: 1/16/2018 3:27:39 AM

