

### Historic Architectural Review Commission Staff Report for Item 3

**To:** Chairman Bryan Green and Historic Architectural Review

**Commission Members** 

**From:** Kelly Perkins

HARC Assistant Planner

Meeting Date: April 24, 2018

**Applicant:** William Rowan

**Application Number:** H18-03-0002

Address: #1421 Catherine Street

### **Description of Work:**

Demolition of front porch and existing carport. Removal of side addition.

### **Site Facts:**

The one-story, wood frame structure is listed as a contributing resource in the survey, and it first appears on the 1912 Sanborn map as the earlier Sanborn maps from the 1800s don't include this area of Key West. The building today has the one-story frame vernacular structure with the rear sawtooth structure. The building has a non-historic small addition on the side of the building and a non-historic carport attached to the structure. The front porch has been altered with a concrete porch floor, brick posts, and an awning added to the front of the house.

This property came before HARC in January for a larger side addition. The Commission postponed it for redesign.

### **Ordinances Cited in Review:**

Sec. 102-217 (2): Demolition of non-historic or non-contributing buildings.

Sec. 102-218 (a): Criteria for demolition of a historic or contributing building.

Sec. 102-218 (b): Criteria for demolitions.

### **Staff Analysis**

This Certificate of Appropriateness proposes the demolition of a non-historic side addition and non-historic front porch. Therefore, staff believes

Staff believes the side addition and front porch are not historic, as they do not appear in the Sanborn maps or historic photographs, and therefore, meets the following criteria:

- (1) The demolition will not diminish the overall historic character of a district or neighborhood;
- (2) Nor will it destroy the historic relationship between buildings or structures and open space.
- (3) This demolition will affect the front building façade, but the project proposes to restore the front porch to a more appropriate form.
- (4) Staff does not believe elements that are proposed to be demolished will qualify as contributing as set forth in Sec. 1021-62(3).

Therefore, this request can be considered for demolition. As these elements are not historic, only one reading is required for demolition.

### APPLICATION

### HARC MAJOR PROJECTS CERTIFICATE OF APPROPRIATENESS

\$400 NON-REFUNDABLE BASE APPLICATION FEE - OTHER FEES MAY BE APPLICABLE

CATHERINE STREET



ADDRESS OF PROPOSED PROJECT:

### City of Key West

1300 WHITE STREET KEY WEST, FLORIDA 33040

1421

HARC COA #	REVISION #	INITIAL & DATE	
FLOOD ZONE	ZONING DISTRICT	BLDG PERMIT #	

### A PRE-APPLICATION MEETING WITH HARC STAFF IS REQUIRED PRIOR TO SUBMITTAL

NAME ON DEED:	BRENDA	DONNELY		PHONE NUMBER	
OWNER'S MAILING ADDRESS:		ATHERINE	STREET	EMAIL	
	KEY WES		33040		
APPLICANT NAME:	WILLIAM	ROWAN/ E		PHONE NUMBER (305) 296	2751
APPLICANT'S ADDRESS:		con LN.	MINO VOICE	EMAIL Wrowan@	3784
	JUI TEN	1		Witterance	gmail. com
APPLICANT'S SIGNATURE:	R	A	5		DATE 3/28/2018
ANY PERSON THAT MAKES CH	ANGES TO AN APPROV	ED CERTIFICATE	OFAPPROPRIA	TENESS MUST SUBMIT A	NEW APPLICATION.
FLORIDA STATUTE 837.06: WHOEVER KNO PERFORMANCE OF HIS OR HER OFFICIAL THE APPLICANT FURTHER HEREBY ACKNO CONTEMPLATED BY THE APPLICANT AND EXCEEDING THE SCOPE OF THE DESCRIP WORK AND THE SUBMITTED PLANS, THE A PROJECT INCLUDES: REPLACEME PROJECT INVOLVES A CONTRIBUTION PROJECT INVOLVES A STRUCTURE	DUTY SHALL BE GUILTY OF OWLEDGES THAT THE SCO THE CITY. THE APPLICANT PRIOR OF WORK, AS DESCRIPTION OF WINDOWS FOR WINDOWS FOR WINDOWS FOR STRUCTURE: YES	F A MISDEMEANOR OF PE OF WORK AS DEFURTHER STIPULATION OF WORK SHAPE OF	OF THE SECOND DESCRIBED IN THE ATTEST THAT SHOULD BE THERE IS CONFIDENT OF A STRUCTUINVOLVES ATTEST OF THE SECOND OF A STRUCTUINVOLVES ATTEST OF THE SECOND	DEGREE PUNISHABLE PER SEGREPLICATION SHALL BE THE SEGREPLICATION SHALL BE THE SEGREPLICATION BE TAKEN LICTING INFORMATION BETWILLING.  JRE ELEVATION CONTROL STRUCTURE:	CTION 775.082 OR 775.083. COOPE OF WORK THAT IS N BY THE CITY FOR EEN THE DESCRIPTION OF  OF A STRUCTURE YES NO
DETAILED PROJECT DES	CRIPTION INCLUDING I	MATERIALS, HEIG	GHT, DIMENSION	NS, SQUARE FOOTAGE, LO	DCATION, ETC.
GENERAL: EXSTUG STRUCTO	ME: REBUILD	FRONT PO	bech to	HISTORIC FEAT	vees (wood)
	BUDROOM S			•	USTNY STRUCTURE
CONNECT W/ GLA	SS BREEKA	4. ADD	Accessor	STRUITURE D	Rone of
PROPERTY APROX 10'	x 14', ADD	CNEPSET	over 1	EXISTNA DRIVE	way
MAIN BUILDING: RES	TORE FRONT	PORCH	TO HI	STORIE WOOD	PORCH.
RECONFIGURE I	NTERIOR TO	More			
MASTER SUITE AP	'ROX. 22' X	12', Ac	o Covere	ED GLASS BR	EEZEWM
BETWEEN MAIN ST	PRICTURE AND	MASTOR	SUITE ALL	WOOD CONSTRUCTION	w/5V MITALAGOF)
DEMOLITION (PLEASE FILL OUT AN	D ATTACH DEMOLITION	N APPENDIX):	REMOVE	CONCRETE &	ALIMIATIN
FRONT PORCH PE	emove CAR	PERT , Co	VICETTE I	DRIVEWAY PARS F	de landscape
FRONT PORCH PO	DINA CONT.	ON SHE	ET 2 X	ROMOVE BAT OF HISTORY	H/STORAGE ON SIDE STRUCTURE (NOT HERE
		Page 1 of			

### APPLICATIONS MUST BE SUBMITTED IN PERSON WITH HARD COPIES BY 3PM ON THE SCHEDULED DEADLINE PLEASE SEND AN ELECTRONIC COPY OF ALL DOCUMENTS TO HARC@CITYOFKEYWEST-FL.GOV

MAIN BUILDING CONT. ADD (	2) NEW H	STORIC WOOD WINDOWS, ADD I NE	W GLASS			
SUIDOR Q ROPE OF STR	UCTURE					
		OFFICE AT ROME OF PROPER	274			
	W/5V	METAL ROOF, IMPACT DOORS				
PAVERS: PAVEYS & NEW DI	HVEWAY	FENCES: NEW 6' WOOD FENCE	@ Pone of			
ROMOVE EXISTING CONCRETE	F082	PROPORTY				
DECKS: New WOOD DECK	ARONO	PAINTING:				
POOL AND BETWEEN MA						
AND EXISTNA STRUCTURE						
SITE (INCLUDING GRADING, FILL, TREES, ETC)	:	POOLS (INCLUDING EQUIPMENT): 7'×30' @ REFOR				
RE- GRADE/FIL NEW CONS	TEUCTION)	of Property, Pau taup.				
FOR DRAININGE, SWALE @		Ruge Proposity LINE				
ACCESSORY EQUIPMENT (GAS, A/C, VENTS, E		OTHER: NEW WOOD PRAND CAR	APRT W/5V			
		RODEING APRESE 16' × 10'				
OFFICIAL USE ONLY:	HARC COM	MMISSION REVIEW E	XPIRES ON:			
MEETING DATE: APPROVED	NOT APPROV	/EDDEFERRED FOR FUTURE CONSIDERATION	INITIAL:			
MEETING DATE: APPROVED	NOT APPROV	/EDDEFERRED FOR FUTURE CONSIDERATION	INITIAL:			
MEETING DATE:	NOT APPROV	/FD DEFERRED FOR FUTURE CONSIDERATION	INITIAL:			

MEETING DATE:	APPROVED _	NOT APPROVED	DEFERRED FOR FUTURE CONSIDERATION	INITIAL:
MEETING DATE:	APPROVED _	NOT APPROVED	DEFERRED FOR FUTURE CONSIDERATION	INITIAL:
MEETING DATE:	APPROVED _	NOT APPROVED	DEFERRED FOR FUTURE CONSIDERATION	INITIAL:
REASONS OR CONDITIONS:				
STAFF REVIEW COMMENTS:				
STAFF REVIEW COMMENTS:				
STAFF REVIEW COMMENTS:				
STAFF REVIEW COMMENTS:  FIRST READING FOR DEMO:		SECO	DND READING FOR DEMO:	

THIS APPLICATION MAY BE REVIEWED BY PLANNING DEPARTMENT STAFF.

### HARC Certificate of Appropriateness: Demolition Appendix



HARC COA #	INITIAL & DATE			
ZONING DISTRICT	BLDG PERMIT #			

ADDRESS OF PROPOSED PROJECT:	1421 CATHERINE ST.
PROPERTY OWNER'S NAME: APPLICANT NAME:	BRENDA DONNELLY
	WILLIAM ROWAN

I hereby certify I am the owner of record and that the work shall conform to all applicable laws of this jurisdiction. By receiving a Certificate of Appropriateness, I realize that this project will require a Building Permit approval PRIOR to proceeding with the work outlined above and that a final inspection is required under this application. I also understand that any changes to an approved Certificate of Appropriateness must be submitted for review.

Brenda, Donne IM
12/29/17
DATE AND PRINT NAME

### DETAILED PROJECT DESCRIPTION OF DEMOLITION

- 1. REMOVE ENTIRE FRONT PORCH EXCEPT HISTORIC PORTION OF ROOF
- 2. REMOVE EXISTING CARPORT /
- 3. REMOVE SMALL ADDITION (BATH/STO.) 5'x 15" ON WEST SIDE OF MAIN' STRUCTURE

### CRITERIA FOR DEMOLITION OF CONTRIBUTING OR HISTORIC STRUCTURES:

Before any Certificate of Appropriateness may be issued for a demolition request, the Historic Architectural Review Commission must find that the following requirements are met (please review and comment on each criterion that applies);

- (1) If the subject of the application is a contributing or historic building or structure, then it should not be demolished unless its condition is irrevocably compromised by extreme deterioration or it does not meet any of the following criteria:
  - (a) The existing condition of the building or structure is irrevocably compromised by extreme deterioration.
- (2) Or explain how the building or structure meets the criteria below:
  - (a) Embodies no distinctive characteristics of a type, period, or method of construction of aesthetic or historic significance in the city and is not a significant and distinguishable building entity whose components may lack individual distinction.

BOTH CARPORT (ATTACHED) AND SMALL ADDITION ARE NOT OF HISTORICAL SIGNIFICANCE.

us	provided in Section 102-218 of the Land Development Regulations and Chapter 14 of the Code of Ordinance
	(b) Is not specifically associated with events that have made a significant contribution to local, state, or national history.
	No
	(c) Has no significant character, interest, or value as part fo the development, heritage, or cultural characteristics of the
_	state or nation, and is not associated with the life of a person significant in the past.
	N
	(d) Is not the site of a historic event with significant effect upon society.
	NO
	(e) Does not exemplify the cultural, political, economic, social, or historic heritage of the city.
	No.
	(f) Does not portray the environment in an era of history characterized by a distinctive architectural style.
	No
	(g) If a part of or related to a square, park, or other distinctive area, nevertheless should not be developed or preserved according to a plan based on the area's historic, cultural, natural, or architectural motif.
	Nor
	(h) Does not have a unique location or singular physical characteristic which represents an established and familiar visu feature of its neighborhood or of the city, and does not exemplify the best remaining architectural type in a neighborhood

Nothing in this application is intended to alter the authority of the Building Official to condemn for demolition dangerous buildings,

as provided in Section 102-218 of the Land Development Regulations and Chapter 14 of the Code of Ordinances.
NO
(
(i) Has not yielded, and is not likely to yield, information important in history.
NO
CRITERIA FOR DEMOLITION OF NON-CONTRIBUTING OR NON-HISTORIC STRUCTURES:
The following criteria will also be reviewed by the Historic Architectural Review Commission for proposed demolitions. The Commission shall not issue a Certificate of Appropriateness that would result in the following conditions (please review are comment on each criterion that applies);
(1) Removing buildings or structures that are important in defining the overall historic character of a district or neighborhood so that the character is diminished.
N.A.
(2) Removing historic buildings or structures and thus destroying the historic relationship between buildings or structures and open space.
N.A.
(3) Removing an historic building or structure in a complex; or removing a building facade; or removing a significant later addition that is mportant in defining the historic character of a site or the surrounding district or neighborhood.
N.A
4) Removing buildings or structures that would otherwise qualify as contributing.
N.A.

Nothing in this application is intended to alter the authority of the Building Official to condemn for demolition dangerous buildings,

### HARC FEE SCHEDULE (EFFECTIVE OCTOBER 3, 2017) CITY OF KEY WEST, FLORIDA • PLANNING DEPARTMENT

1300 White Street • Key West, Florida 33040-4602 • www.cityofkeywest-fl.gov

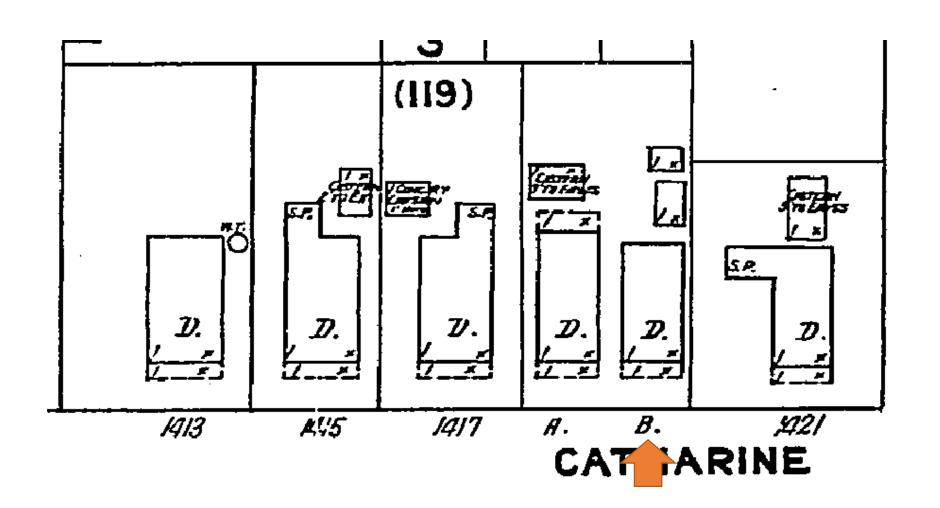
### CERTIFICATE OF APPROPRIATENESS PRE-APPLICATION FORM FOR PROJECTS TO BE REVIEWED BY COMMISSION

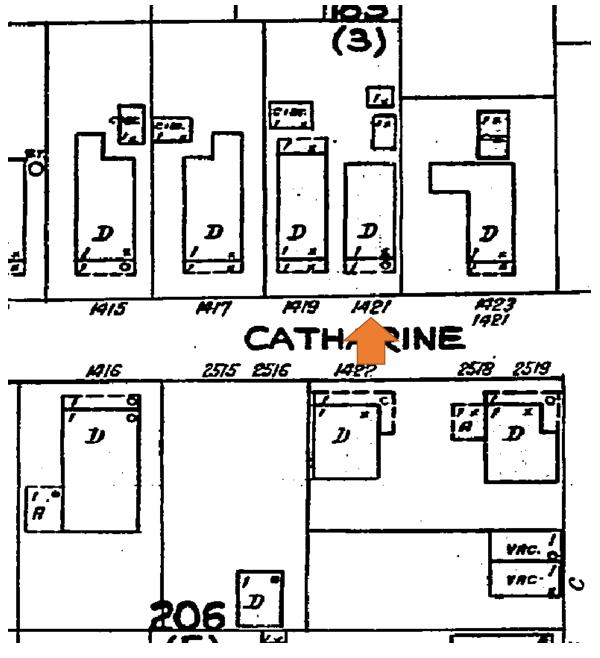
### This form must be submitted with your application

Application Type	Current Fees	Code
Major Projects Base Fee- Commission review projects		
Plus the Following Schedule if The Project Proposes:	\$400.00	H2
Demolition of non-historic or non-contributing structures	\$100.00	H4
Demolition of historic or contributing structures	\$200.00	HA
Relocation of a structure on its current site	\$200.00	НВ
Relocation of a structure on another site	\$300.00	HC
Request of non-contributing value	\$300.00	HD
Nomination for contributing resource or review a nomination for the National Register of Historic Places	\$150.00	HE
Mural Projects	\$100.00	HG
Verification Letter for Historic Status	\$400.00	Н9
Economic Hardship Application Fee		
Residential Owner with Homestead	\$15.00	HJ
Residential Owner without Homestead	\$50.00	HK
All Commercial properties	\$100.00	HL
All Fees Will Be Double For All After The Fact Projects	\$ x2	HF

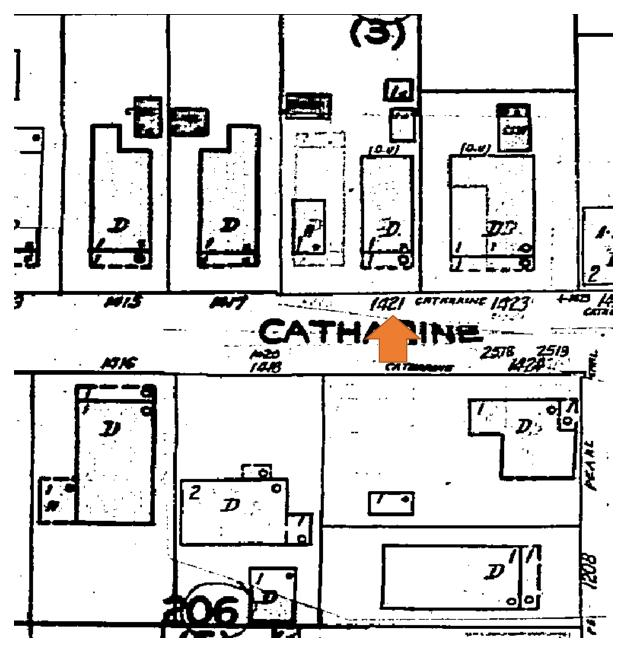
TOTAL OF APPLICATION FEE: \$ 600

D 0 14				re, veco		
Su	of pro	h	J Procio	re, reco	MOINC	197 01
ate of Pre-A	application Me	eeting: 12	14/17			

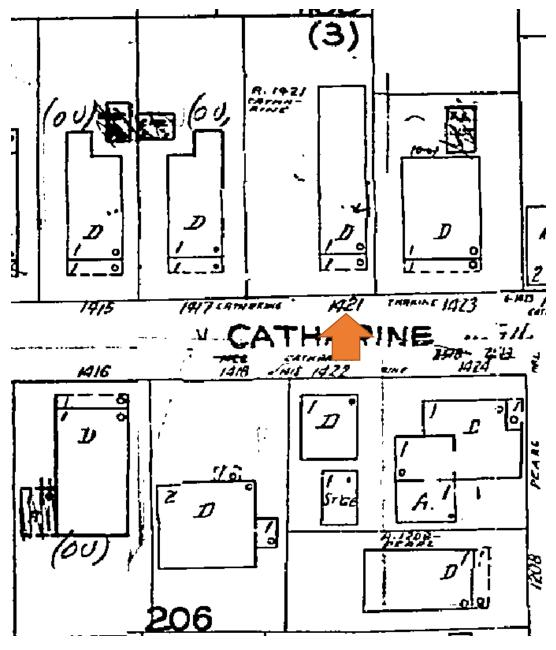




1926 Sanborn Map



1948 Sanborn Map



1962 Sanborn Map

## PROJECT PHOTOS




Property Appraiser's Photograph, c.1965. Monroe County Public Library.



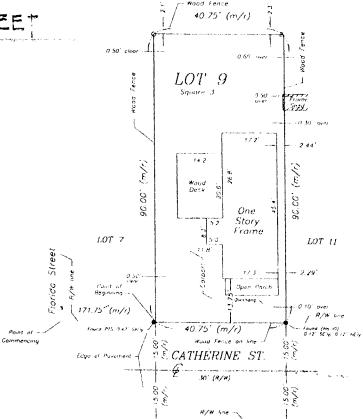




## REVISED DESIGN



VIEW FROM STREET



LOT 10

SURVEY

SITE DATA ZONING HMDR AE G FLOOP 6,2 7.2 36636 LOT SIZE PEURO E. MILOWED BUILDING COVERSE 403-1470 SF 31.6%-11625 40%-1470 AF IMPERVOLLS PATIO 60%/22015F 38% / 3855. 52%/ 1930 35%/1284SF 60% 12283 SF, 345% 5PEN GRAB SETENCKS #2011+ 6.25 8.7E 6.0 = SIDE REAR 30.85 N.Z. REAR ! ( societions 5.1 GOOM DRAINAGE HARC APPROVAL HIG-03-0042

BUILDING ETPLYTURES PROPOSED) H1347000 50'x19: 900 -5 5 12-22 + 4×4 2885F. 1446,4, ZACIPS KT ACCIFICACION! 10' × 14' 14050 1472 5F 14,70 SF IMPERVIOLIO AGEAS BLPGG. 1472 S.F POOL 210 CONCRETE DRIVEWAY 56 to. 1872 SF. 2201 SF (ALLOWED) GO %

OPEN SPACE

IMPERVIOUS ARIA 1872 SF

DEJK AREA 530 SF

1 100 GE \_ 21/0 CE \_ 10 66 CE /28 ES .. بعرادمر+

NEW,

LEIAM ROW ARCHITECTURE

Project No:

Date: 11-25 17

1 00 6

WEST. ATHERINE NEW

ARCHITECTURE 521 PERCON L'ANTE 305 196 5784

Project No:

Date: 11 .25 . 17

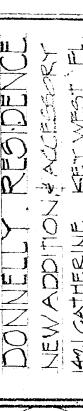
DONNELLY REDIDENCE NEW ADDITION'S ACCESSORY

ARCHITECTURE
SIPPLICATION MANAGEMENT MANAGEMENT

Project No:

Date:

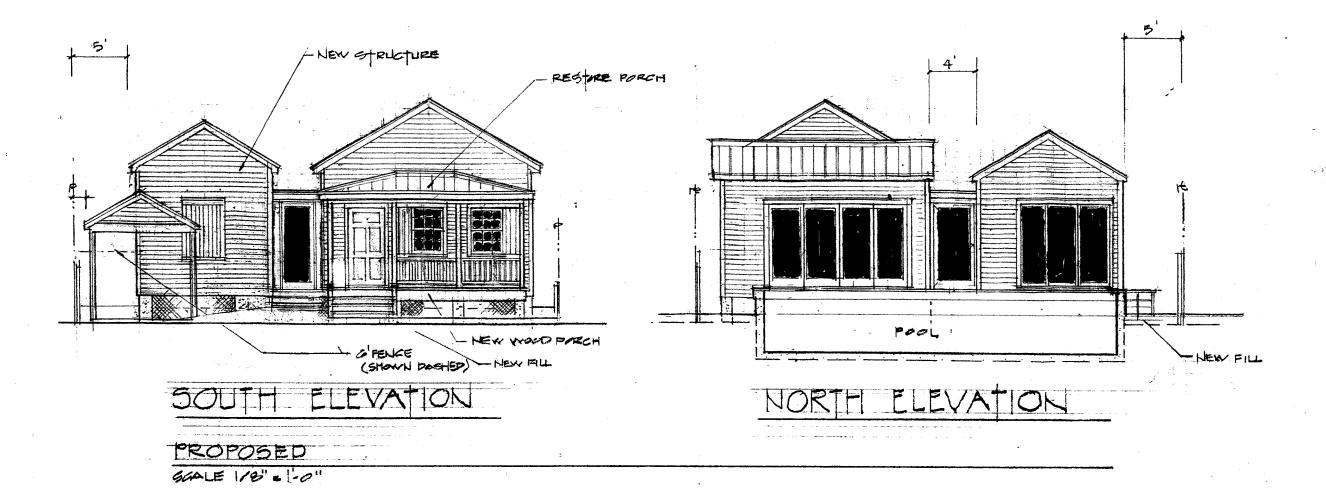
3000

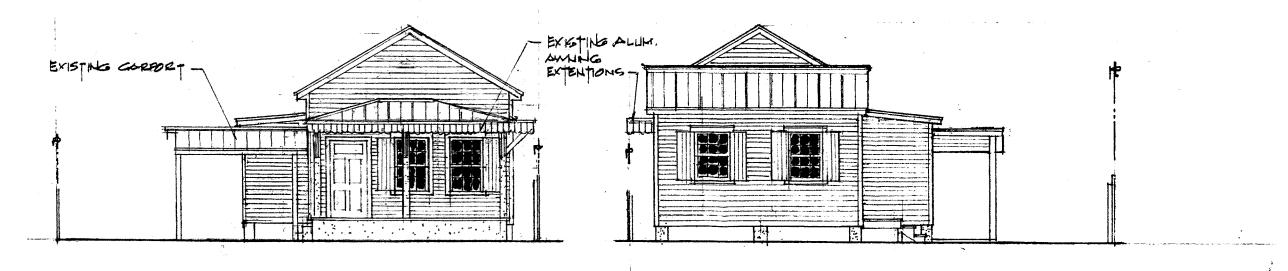


ARCHITICTURE

Project No:

Date: 11.25.17

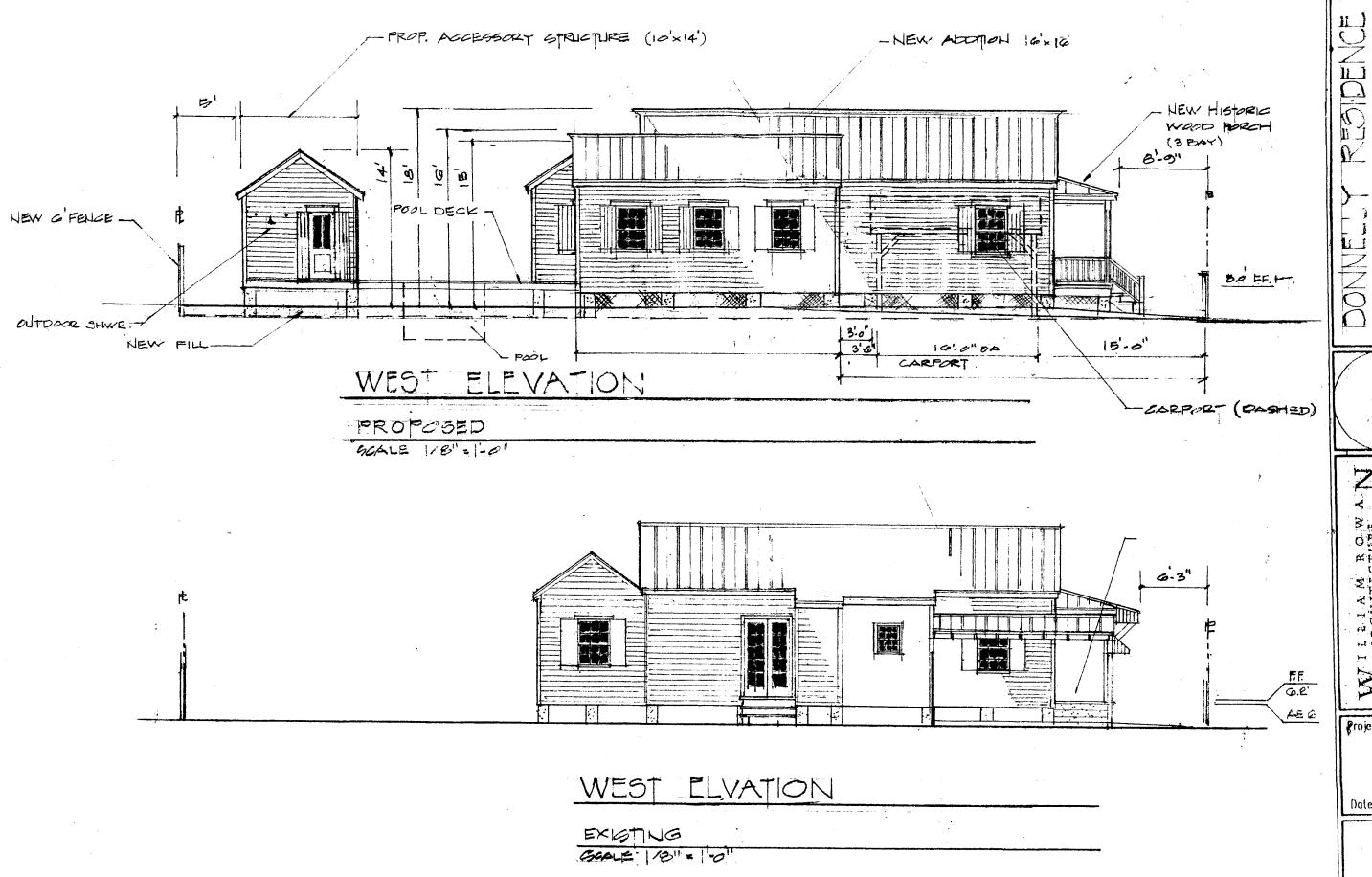




ELEVATION

NORTH ELEVATION

EXISTING



NEW ADDITION A ALBERTANT | 142 CATHERINE | RET WEST. | F.

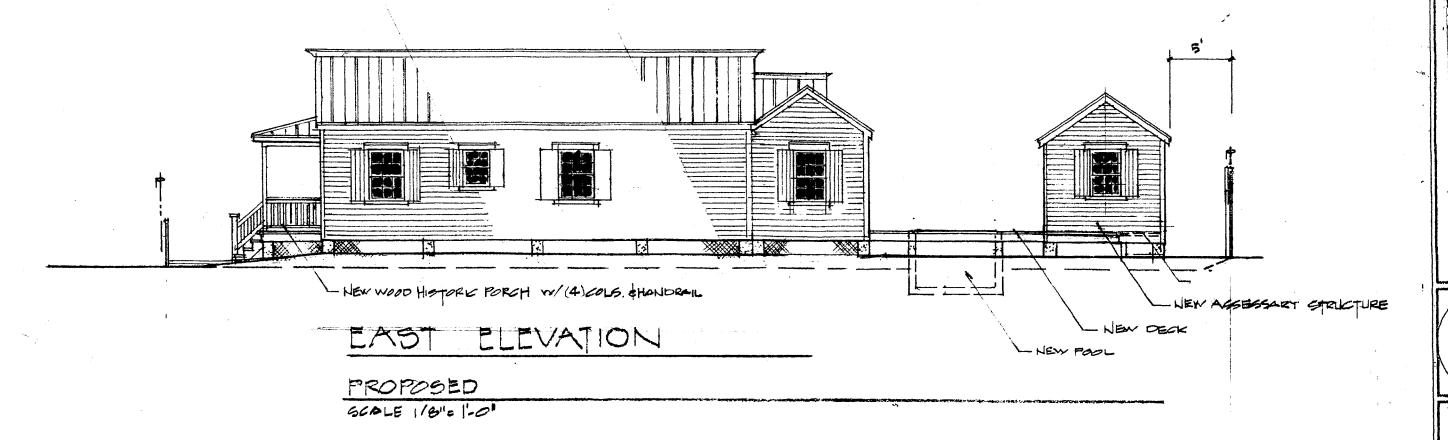
WILLIAM ROWAIN
ARCHITECTURE
SILFEACON LENE
RENEWEL FROM A PROPERTY AND PROPERTY AND

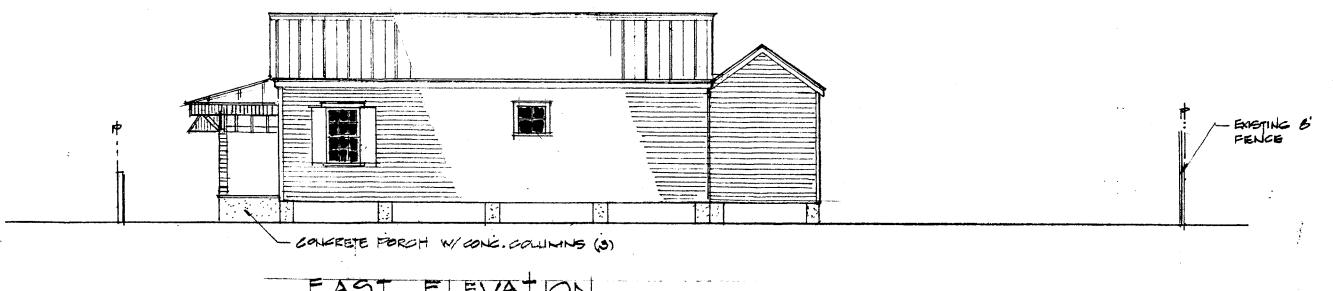
Project No:

Date: 11 · 25 · 17

4

5 or 6





EXISTING

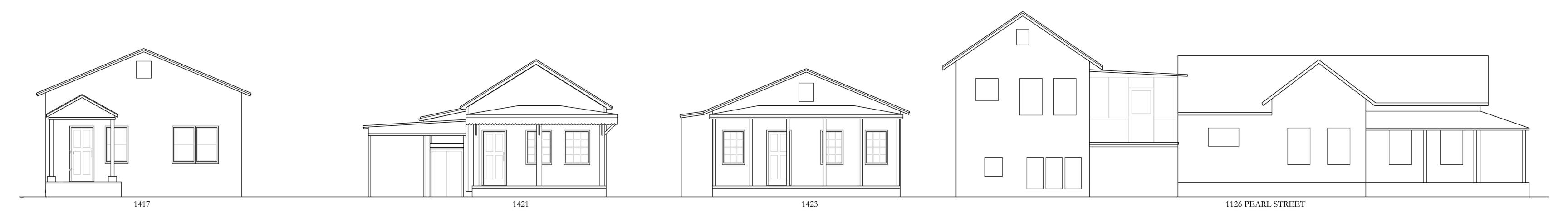
GEALE 18"=1-0"

NEW.

ARCHITECTURE

Project No:

Date: 11.25.17



### STREETSCAPE EXISTING

CATHERINE STREET



### STREETSCAPE PROPOSED

CATHERINE STREET

STREETSCAPE OF CATHERINE STREET 1417 CATHERINE STREET - 1126 PEARL STREET

SCALE: 3/16 = 1'-0"



### U.S. DEPARTMENT OF HOMELAND SECURITY FEDERAL EMERGENCY MANAGEMENT AGENCY National Flood Insurance Program

### **ELEVATION CERTIFICATE**

Important: Read the instructions on pages 1-9.

OMB No. 1660-0008

Expiration Date: July 31, 2015

		SECT	ION A - PRO	PERTY IN	FORMAT	TION	FOR INSI	JRANCE COMPANY USE
A1. Building Owner's Name	BRENDA DON	NELLY					Policy Nu	mber:
A2. Building Street Address 1421 CATHERINE STREET		Unit, Suite, and/or E	Bldg. No.) or P.O	. Route and	d Box No.		Company	NAIC Number:
City KEY WEST			State FI	ZIP	Code 330	)40		
A3. Property Description (L MONROE COUNTY PROP				escription,	etc.)			
A4. Building Use (e.g., Res A5. Latitude/Longitude: Lal A6. Attach at least 2 photo A7. Building Diagram Num A8. For a building with a cr a) Square footage of 6 b) Number of perman- or enclosure(s) with c) Total net area of fo d) Engineered flood o	man N24°33'21.05" graphs of the bulber 5 awlspace or encirally space or enciral flood opening in 1.0 foot above od openings in	Long. W081°47'14 Iding if the Certificat losure(s): closure(s) gs in the crawlspace e adjacent grade	.82" te is being used	o obtain flo	For a bui a) Squa b) Num within c) Total	nce. ilding with an att	ached garag tached gara at flood oper adjacent gr d openings	ge <u>N/A</u> sq ft nings in the attached garage ade <u>0</u>
	SECT	TION B - FLOOD	INSURANCE	RATE MA	P (FIRM	) INFORMATI	ON	
B1. NFIP Community Name KEY WEST, CITY OF 120		lumber	B2. County Na MONROE	ne			B3. State	
B4. Map/Panel Number 12087C1516	B5. Suffix K	B6. FIRM Index E 02/18/2005	Effecti	FIRM Par ve/Revised 02/18/2005		B8. Flood Zone(s) AE		ase Flood Elevation(s) (Zone O, use base flood depth)
<ol> <li>Building elevations are         *A new Elevation Certifications – Zones A1-         below according to the         Benchmark Utilized: AA</li> </ol>	based on: cate will be requ A30, AE, AH, A building diagram	(with BFE), VE, V1-	rawings* ion of the building V30, V (with BF	☐ Buildi g is comple E), AR, AR only, enter	ng Under ( te. /A, AR/AE, meters.	Construction*	⊠ Fir	oished Construction  O. Complete Items C2.a-h
Indicate elevation datur	n used for the ele		through h) below	. MINGVE		NAVD 1988	Other/Sour	ce:
Datum used for building	elevations mus	be the same as tha	it used for the Bi	E.		Che	eck the mea	surement used.
a) Top of bottom floor (i b) Top of the next highe c) Bottom of the lowest d) Attached garage (top e) Lowest elevation of r	er floor horizontal struct of slab) nachinery or equ	ural member (V Zon	es only)		6.2 N/A. N/A. N/A. 6.2		☐ feet☐ fee	meters meters meters meters meters meters
(Describe type of equality of Lowest adjacent (fining) Highest adjacent (fining) Lowest adjacent grades (Described Equality of Lowest adjacent grades)	shed) grade nex ished) grade nex	t to building (LAG) t to building (HAG)	rs, including stru	ctural supp	4.2 4.3 ort 4.2		<ul><li> feet</li><li> feet</li><li> feet</li></ul>	☐ meters ☐ meters ☐ meters
	SECTION	ON D - SURVEYO	OR, ENGINEE	R. OR AR	CHITEC	T CERTIFICA	TION	
This certification is to be signiformation. I certify that the I understand that any false Check here if comment Check here if attachm	gned and sealed e information on statement may nts are provided sents.	by a land surveyor, this Certificate repre be punishable by fin	engineer, or arc esents my best e e or imprisonme	hitect authofforts to int nt under 18 and longitu surveyor?	orized by laterpret the B U.S. Cod de in Section Ye	aw to certify ele- data available. e, Section 1001 ion A provided t es \( \square\) No	vation	1-7-2015
Certifier's Name ERIC ISA		C	EL ODIDA MEN	1000	Number P	The second second		7
Title SURVEYOR & MAPI Address 19960 OVERSE		Company Name City SUGARLOA		State FL		ode 33042		STOREL P
		Date 01/07/2015			ne (305) 3			
Signature		Date UNUTIZUE	,	reiebiioi	(303)	354-3030		The second second

## PREVIOUSLY SUBMITTED DESIGN



SURVEY

SITE DATA ZONNO HMDR FL000 AEG 6,2 7.2 36686 LOTGIZE ALLOWED EXETING BUILDING COVERNOR 40%-14679 31,6%-11629 40%-14675 IMPERVOLLS RATIO 60%/220 SF 38%/ 3855 46%-16845 60% 12283 SF. 34% 1280 SF OPEN SPACE 35%/1284SF SETBACKS FRONT Co.25 8.75 51 16.0 SIDE REAR 30.85 N.C. REAR ! (AUCESTORY) 50 STORM DRAINAGE

BUILDING STELLTURES (PROPOSED)

HISTORIC

51'x122' 16'x161

HARC APPROVAL HIG-03-0042

91895.5

ADOTTON

9'x 16'

2566.F. 1446.F.

ACCESSORY 10'x 145

1459F 14036F < 14676F

IMPERVIOLS APEAS

BLPGG. 1937 G.F

POOL 210 \* CONCRETE 25

\* PARKINE BR \* WALKWAY 30

1684 SF

\* 50%

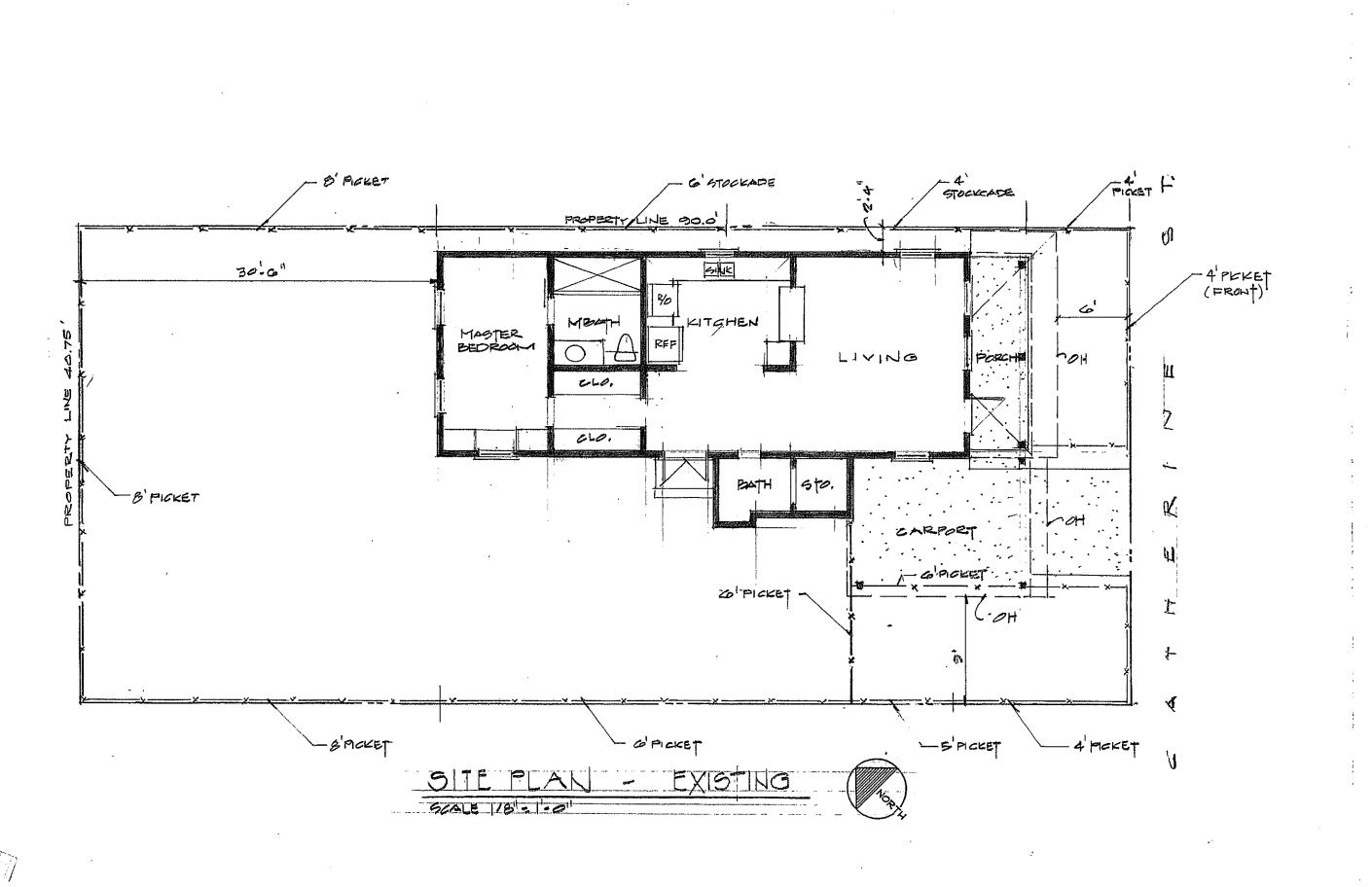
NEW ADDITION & ACRESOR

ARCHITECTURE
ON EANS
NEWNET, FROMEN, FROMEN

Project Nº:

Date: 11-25-17



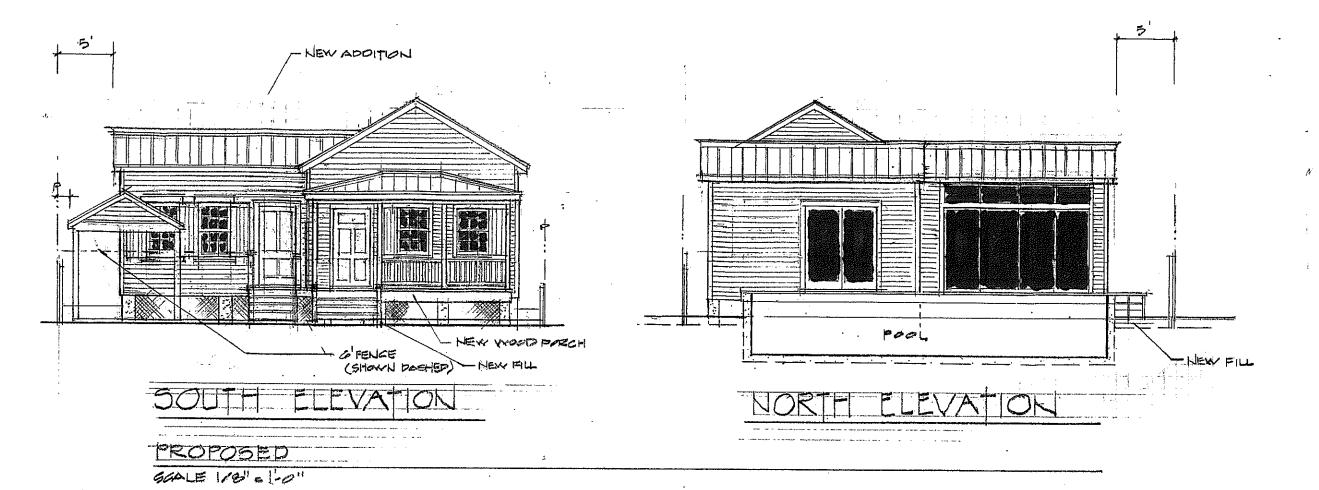


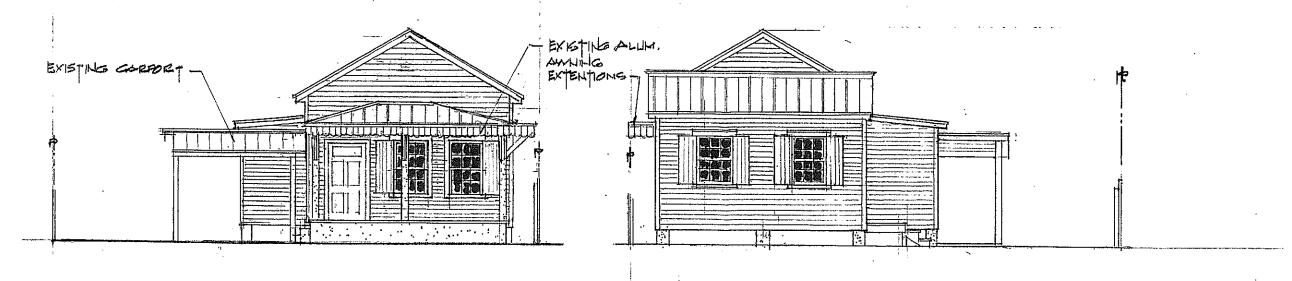
42 OXTHERINE ARCHITECTURE Project No: Date: 11 :25 - 17

2 0 6

NEW ADDITION 1421 CATHERINE

3 0F 6





ELEVATION

EXISTING



HERINE NEW 52 124

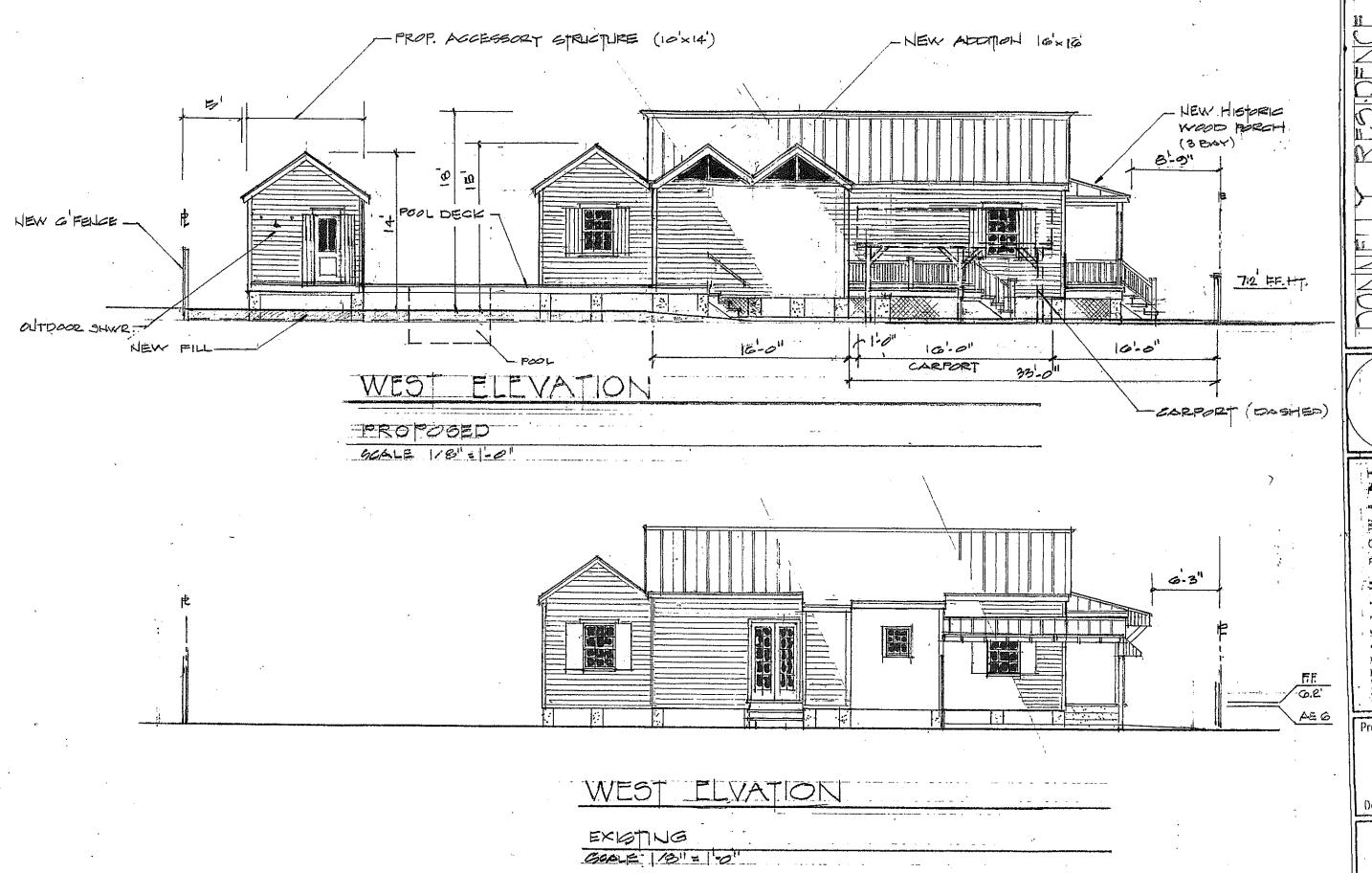
LEIAM BOWAL

Project No:

Jania Jania

Date: 11.25 17

4 0= 6



NEW ADDITION & ACCESSORY / 1481 CATHERINE KEY WEST FL.

ARCHITICTURE
SIPERCONDANE
STORMS SOUNDS
SOUNDANE
STORMS SECTION
SOUNDANE
SECTION DESCRIPTION
SOUNDANE
SECTION
SOUNDA

Project NP:

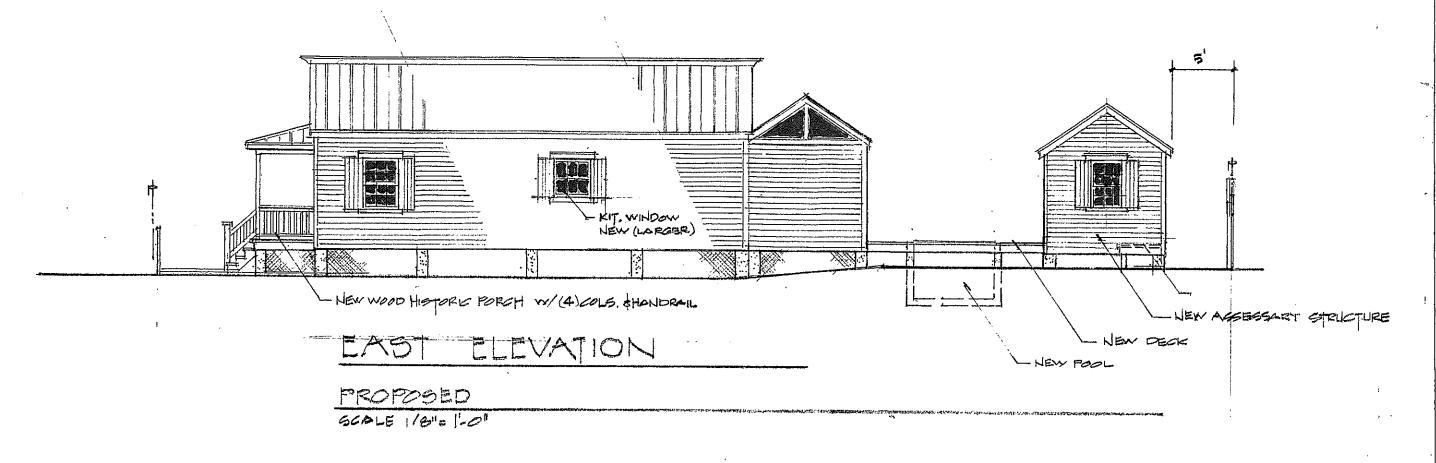
.

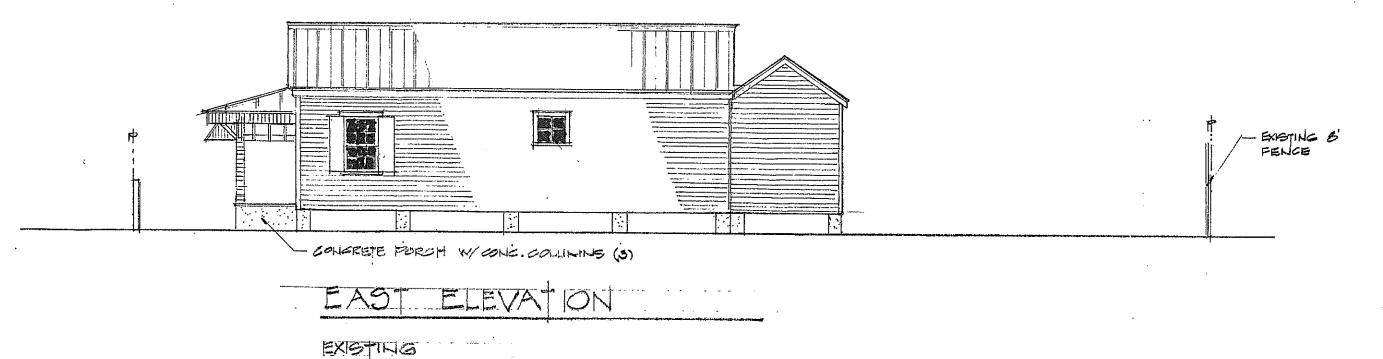
Date: 11-25-17

4

5000

60 OF 60





GEALE 18"= -0"



### STREETSCAPE EXISTING

CATHERINE STREET



### STREETSCAPE PROPOSED

CATHERINE STREET

STREETSCAPE OF CATHERINE STREET 1417 CATHERINE STREET - 1126 PEARL STREET

SCALE: 3/16 = 1'-0"



The Historic Architectural Review Commission will hold a public hearing <u>at 5:30 p.m., January 23, 2017 at Key West City Hall, 1300 White Street</u>, Key West, Florida. The purpose of the hearing will be to consider a request for:

RAISE HOUSE ONE FOOT. RECONSTRUCTION OF FRONT PORCH AND STAIRS. NEW CARPORT AND ONE-STORY ADDITION. NEW ACCESSORY STRUCTURE AND POOL. SITE IMPROVEMENTS. DEMOLITION OF FRONT PORCH AND EXISTING CARPORT. REMOVAL OF SIDE ADDITION.

### FOR- #1421 CATHERINE STREET

Applicant - William Rowan

**Application #H18-03-0002** 

If you wish to see the application or have any questions, you may visit the Planning Department during regular office hours at 1300 White Street, call 305-809-3975 or visit our website at <a href="https://www.cityofkeywest-fl.gov">www.cityofkeywest-fl.gov</a>.

### THIS NOTICE CAN NOT BE REMOVED FROM THE SITE UNTIL HARC FINAL DETERMINATION

ADA ASSISTANCE: It is the policy of the City of Key West to comply with all requirements of the Americans with Disabilities Act (ADA). Please call the TTY number at 800-955-8771 or 800-955-8770 (Voice) or the ADA Coordinator at 305-809-3731 at least five business days in advance for sign language interpreters, assistive listening devices, or materials in accessible format.

# PROPERTY APPRAISER INFORMATION



### Disclaimer

The Monroe County Property Appraiser's office maintains data on property within the County solely for the purpose of fulfilling its responsibility to secure a just valuation for ad valorem tax purposes of all property within the County. The Monroe County Property Appraiser's office cannot guarantee its accuracy for any other purpose. Likewise, data provided regarding one tax year may not be applicable in prior or subsequent years. By requesting such data, you hereby understand and agree that the data is intended for ad valorem tax purposes only and should not be relied on for any other purpose.

By continuing into this site you assert that you have read and agree to the above statement.

### Summary

Parcel ID 00034820-000000 1035700 Account # Property ID 1035700 Millage Group 10KW

Location 1421 CATHERINE ST, KEY WEST

Address

KW KNIGHTS SUB PB 1-27 LOT 9 SQR 3 TR 14 OR311-556-557 OR528-299D/C Legal

OR1670-304/305(ORDER) OR1706-2180/82 OR1949-2096Q/C(LG) Description

(Note: Not to be used on legal documents)

Neighborhood

Subdivision

SINGLE FAMILY RESID (0100) **Property Class** 

Sec/Twp/Rng 05/68/25 Affordable Nο

Housing



### Owner

DONNELLY BRENDA J 1421 Catherine ST Key West FL 33040

### Valuation

	2017	2016	2015	2014
+ Market Improvement Value	\$91,737	\$83,133	\$86,032	\$93,644
+ Market Misc Value	\$2,212	\$2,241	\$1,961	\$1,797
+ Market Land Value	\$471,114	\$392,870	\$297,459	\$222,626
= Just Market Value	\$565,063	\$478,244	\$385,452	\$318,067
= Total Assessed Value	\$279,041	\$273,302	\$271,402	\$269,248
- School Exempt Value	(\$25,000)	(\$25,000)	(\$25,000)	(\$25,000)
= School Taxable Value	\$254,041	\$248,302	\$246,402	\$244,248

### Land

Land Use	Number of Units	Unit Type	Frontage	Depth
RESIDENTIAL DRY (010D)	3,739.00	Square Foot	41	92

### **Buildings**

**Building ID** 2773 **Exterior Walls** ABOVE AVERAGE WOOD Style Year Built 1938 1994 **Building Type** S.F.R. - R1/R1 EffectiveYearBuilt WD CONC PADS Gross Sq Ft 1028 Foundation Finished Sq Ft 782 Roof Type GABLE/HIP Roof Coverage Stories 1 Floor METAL Flooring Type Condition AVERAGE CERM/CLAY TILE Perimeter **Heating Type** NONE with 0% NONE 126 Functional Obs 0 **Bedrooms** 2 Economic Obs 0 **Full Bathrooms** Depreciation % **Half Bathrooms** Interior Walls WALL BD/WD WAL 450 Grade Number of Fire Pl

Code	Description	Sketch Area	Finished Area	Perimeter
CPF	CARPORT FIN	121	0	0
FLA	FLOOR LIV AREA	782	782	0
OPF	OP PRCH FIN LL	85	0	0
SBF	UTIL FIN BLK	40	0	0
TOTAL		1.028	782	0

1/17/2018, 1:24 PM 1 of 4

### Yard Items

Description	Year Built	Roll Year	Quantity	Units	Grade
PATIO	1954	1955	1	44 SF	2
WOOD DECK	1986	1987	1	280 SF	2
FENCES	2000	2001	1	100 SF	2

### Sales

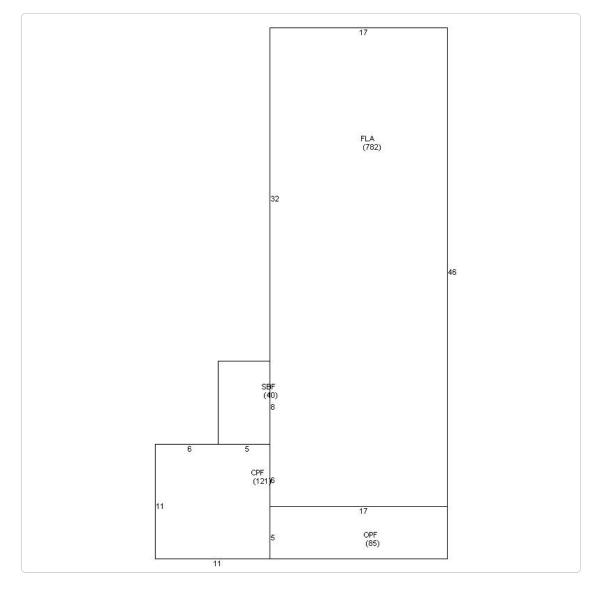
Sale Date	Sale Price	Instrument	Instrument Number	Deed Book	Deed Page	Sale Qualification	Vacant or Improved
6/22/2001	\$259,000	Warranty Deed		1706	2180	Q - Qualified	Improved

### **Permits**

Number <b>♦</b>	Date Issued 🕏	Date Completed 🕏	Amount <b>♦</b>	Permit Type 🕏	Notes <b>♦</b>
06-4299	7/17/2006	9/28/2006	\$2,300		ATF-2.5 TON SPLIT SYSTEM
06-3981	6/30/2006	9/28/2006	\$900		ELECTRIC FOR A/C
06-0214	1/23/2006	7/7/2006	\$10,000	Residential	HURRICANE REPAIRS RE4PLACE DAMAGED ROOF WITH V-CRIMP
06-0243	1/23/2006	7/7/2006	\$5,000	Residential	HURRICANE REPAIRS INSTALL /8 PLYWOOD & INSUILATION FOR NEW ROOF
0102283	6/13/2001	10/15/2001	\$1,000	Residential	UPGRADE ELECTRICAL SERVIC
9601984	5/1/1996	8/1/1996	\$10,500		RENOVATIONS
9602078	5/1/1996	8/1/1996	\$1,700		ROOF
B933256	11/1/1993	10/1/1994	\$300		REPAIRS

Sketches (click to enlarge)

2 of 4 1/17/2018, 1:24 PM



### Photos



3 of 4 1/17/2018, 1:24 PM

qPublic.net - Monroe County, FL

### Мар



No data available for the following modules: Commercial Buildings, Mobile Home Buildings, Exemptions.

The Monroe County Property Appraiser's office maintains data on property within the County solely for the purpose of fulfilling its responsibility to secure a just valuation for ad valorem tax purposes of all property within the County. The Monroe County Property Appraiser's office cannot guarantee its accuracy for any other purpose. Likewise, data provided regarding one tax year may not be applicable in prior or subsequent years. By requesting such data, you hereby understand and agree that the

Last Data Upload Data: 1/16/2018, 3:27:39 AM

Schneider

Developed by
The Schneider
Corporation

4 of 4