

Historic Architectural Review Commission Staff Report for Item 13

To: Chairman Bryan Green and Historic Architectural Review

Commission Members

From: Enid Torregrosa, MSHP

Historic Preservation Planner

Meeting Date: June 26, 2018

Applicant: Oropeza, Stones & Cardenas

Application Number: H18-03-0026

Address: #231 Front Street

Description of Work:

Removal of existing awning structure on Pier B.

Site Facts:

Pier B is a private own cruise ship landing located in the west side of the island. Originally, the pier was part of the property declared as surplus from the Naval Station. Originally, the pier was a wooden dock, built around 1910. In the 1930s, a reinforced concrete pier replaced the old wooden one and during WWII, the main platform was strengthened and reinforced. The pier consists of two platforms with a main connector to land. The easternmost platform used to have the docks storage facilities with an observation tower, which was demolished in the 1990s. Currently the pier connector has a metal fence and a frame covered canopy as the entry/ exit post. Pier B is one of four main piers that had survived from the Navy era in the western basin, Mole Pier being the other one. In order to accommodate larger vessels, during the 1990s, the westernmost platform was increased in size by extending the north and west sides.

Ordinance Cited on Review:

• Section 102-217 (2), demolition for non-contributing or non-historic structures of the Land Development Regulations.

Staff Analysis

The Certificate of Appropriateness proposes the removal of a non-historic covered structure that serves as an entry/ exist shelter for tourists on board of cruise ships docking at Pier B. The structure has no architectural quality and is not a significant structure within the site. Since the structure in question is non-historic, this review shall be based on section 102-218 (b), which requires the following criteria for demolitions: The historic architectural review commission shall not issue permits that would result in:

(1) Removing buildings or structures that are important in defining the overall historic character of a district or neighborhood so that the character is diminished;

It is staff's opinion that the removal of the current shelter will not jeopardize nor will diminish the character of the area.

(2) Removing historic buildings or structures and thus destroying the historic relationship between buildings or structures and open space;

The structure to be demolished is not historic.

(3) Removing an historic building or structure in a complex; or removing a building facade; or removing a significant later addition that is important in defining the historic character of a site or the surrounding district or neighborhood.

The non-historic structure is not significant or important in defining the historic character of the site.

(4) Removing buildings or structures that would otherwise qualify as contributing, as set forth in section 102-62(3).

It is staff's opinion that the structure in question will not qualify to be a contributing resource to the historic district in a near future.

In conclusion, it is staff's opinion that the Commission can consider the requested demolition as it complies with the criteria stated under the Land Development Regulations. If approved, this will be the first and only required reading for the demolition.

APPLICATION

HARC MAJOR PROJECTS CERTIFICATE OF APPROPRIATENESS

\$400 NON-REFUNDABLE BASE APPLICATION FEE - OTHER FEES MAY BE APPLICABLE



City of Key West

1300 WHITE STREET KEY WEST, FLORIDA 33040

HARC COA #	REVISION #	INITIAL & DATE
18-00300026		
FLOOD ZONE	ZONING DISTRICT	BLDG PERMIT #

A PRE-APPLICATION MEETING WITH HARC STAFF IS REQUIRED PRIOR TO SUBMITTAL

ADDRESS OF PROPOSED PROJECT:	231 FRONT STREET, KEY (WEST FLORIDA 33040
NAME ON DEED:	PIER B DEVELOPMENT CORF	
OWNER'S MAILING ADDRESS:	1001 E. ATLANTIC AUE, 20	EMAIL
	DELRAY BEACH, FL 3348'	
APPLICANT NAME:	0	PHONE NUMBER
APPLICANT'S ADDRESS: 29 2018	1001 6 ATLANTIC AUE STE	EMAIL bill walsh @ ocean prop. com
PARY	DELRAY, BEACH, FL 334	
APPLICANT'S SIGNATURE:	William Walel	DATE 4 16 2018
ANY PERSON THAT MAKES CHANG	GES TO AN APPROVED CERTIFICATE OF APPROPRIA	
PROJECT INCLUDES: REPLACEMENT PROJECT INVOLVES A CONTRIBUTING PROJECT INVOLVES A STRUCTURE THA	REMENTIONED DESCRIPTION OF WORK SHALL BE CONTROL OF WINDOWS NO RELOCATION OF A STRUCTU STRUCTURE: YES NO NO INVOLVES A AT IS INDIVIDUALLY LISTED ON THE NATIONAL REG PTION INCLUDING MATERIALS, HEIGHT, DIMENSION	URE NO ELEVATION OF A STRUCTURE O NOVER A HISTORIC STRUCTURE: YES NO _X
ON PIER 1	CTURE FOR CRUISE POR	ET SECURITY LOCATED
	E SHIPS	AND SELURITY FOR
DEMOLITION (PLEASE FILL OUT AND AT	TTACH DEMOLITION APPENDIX): N/A NO	O DEMO Oper: KEYWUXC Type: BP Drawer: 1
		Date: 5/29/18 50 Receipt no: 14931 2018 300026
		PT * BUILDING PERMITS-NEW 1.00 \$400.00 Trans number: 3127228
	Page 1 of 2	CK CHECK 5626 \$400.00

APPLICATIONS MUST BE SUBMITTED IN PERSON WITH HARD COPIES BY 3PM ON THE SCHEDULED DEADLINE PLEASE SEND AN ELECTRONIC COPY OF ALL DOCUMENTS TO HARC@CITYOFKEYWEST-FL.GOV

ACCESSORY STRUCTURE	(S):				
PAVERS: N/A			FENCES: 4-5 FT FENCES		
DECKS: EXISTIN	16,		PAINTING: WHITE		
SITE (INCLUDING GRADING	S, FILL, TREES, ETC)		POOLS (INCLUDING EQUIPMENT): N/A		
ACCESSORY EQUIPMENT (GAS, A/C, VENTS, ET	°C.):	OTHER:		
OFFICIAL USE ONLY:		HARC COM	MMISSION REVIEW E	EXPIRES ON:	
EETING DATE:	APPROVED	NOT APPROV		INITIAL:	
ETING DATE:	APPROVED	NOT APPROV	The second secon	INITIAL:	
ASONS OR CONDITIONS:			ZEDDEFERRED FOR FUTURE CONSIDERATION	INITIAL:	
AFF REVIEW COMMENTS:					
RST READING FOR DEMO:			SECOND READING FOR DEMO:		

THIS APPLICATION MAY BE REVIEWED BY PLANNING DEPARTMENT STAFF.

HARC CHAIRPERSON SIGNATURE AND DATE:

HARC STAFF SIGNATURE AND DATE:

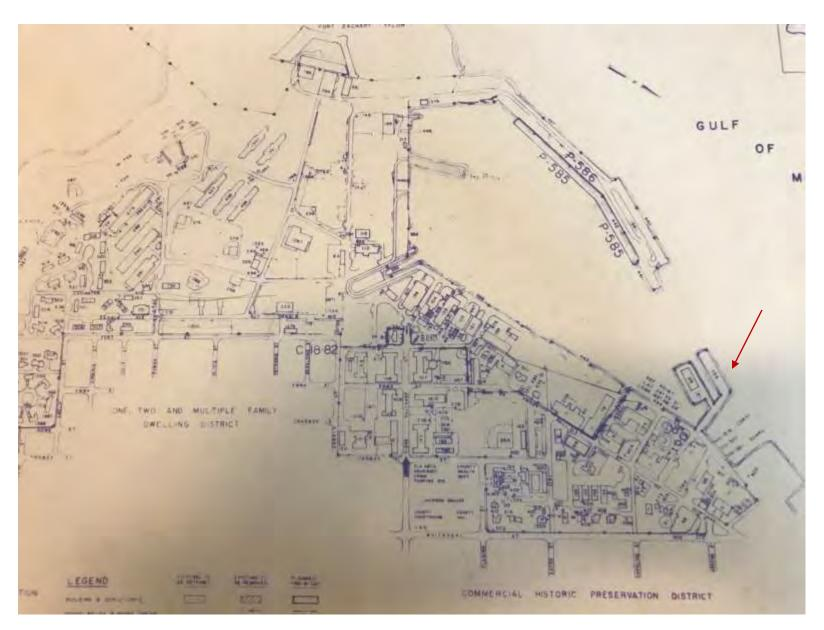
NAS TRUMAN ANNEX MAPS



1943 Map




1957 Map



1982 Map


PROJECT PHOTOS



Historic wooden Pier B. Monroe County Library.



Pier B under construction circa 1930. Monroe County Library.



Aerial photograph 1980. Monroe County Library.



Pier B during Mariel Boat Lift of 1980. Monroe County Library.



Aerial photograph October 7, 1987. Monroe County Library.









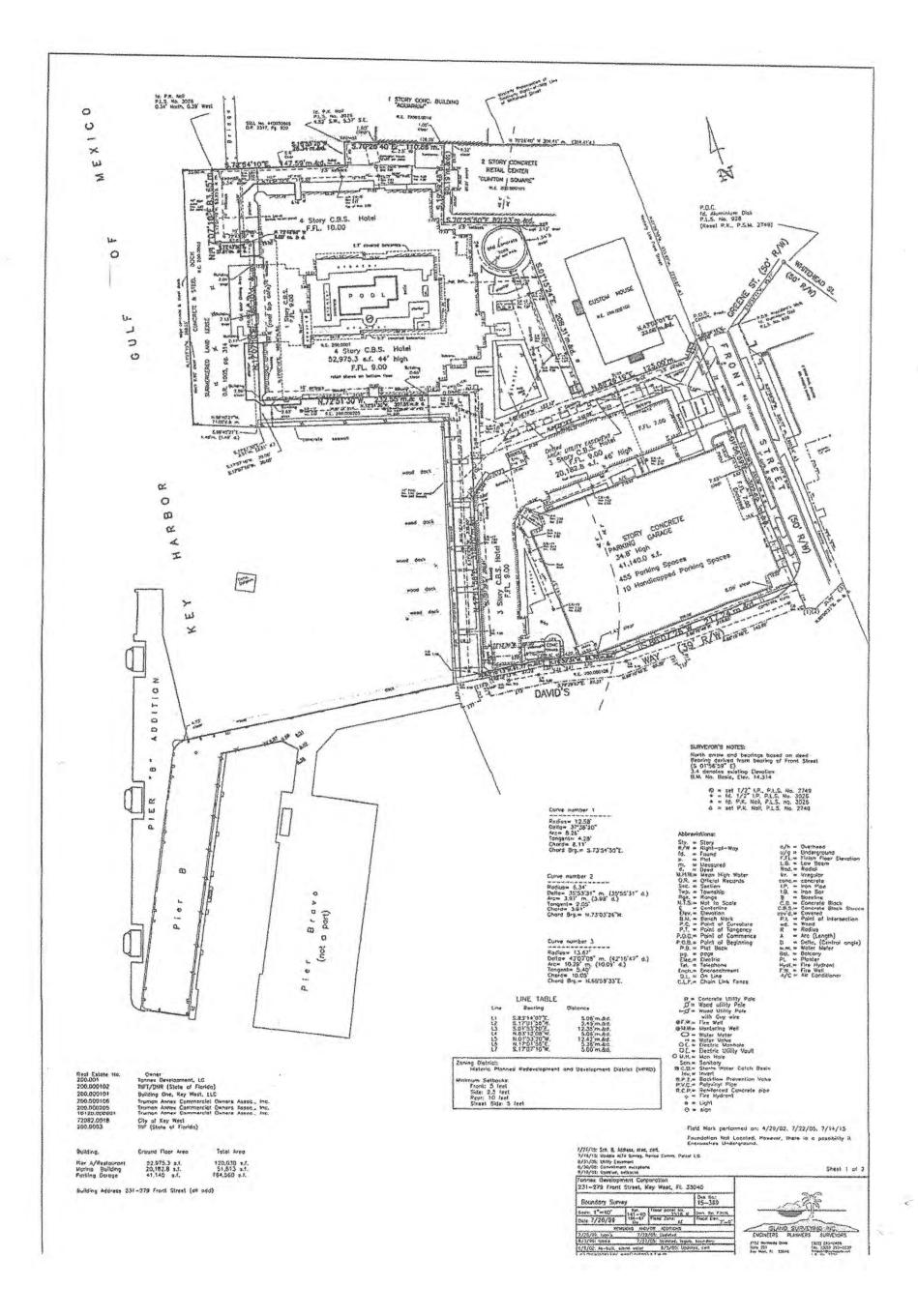




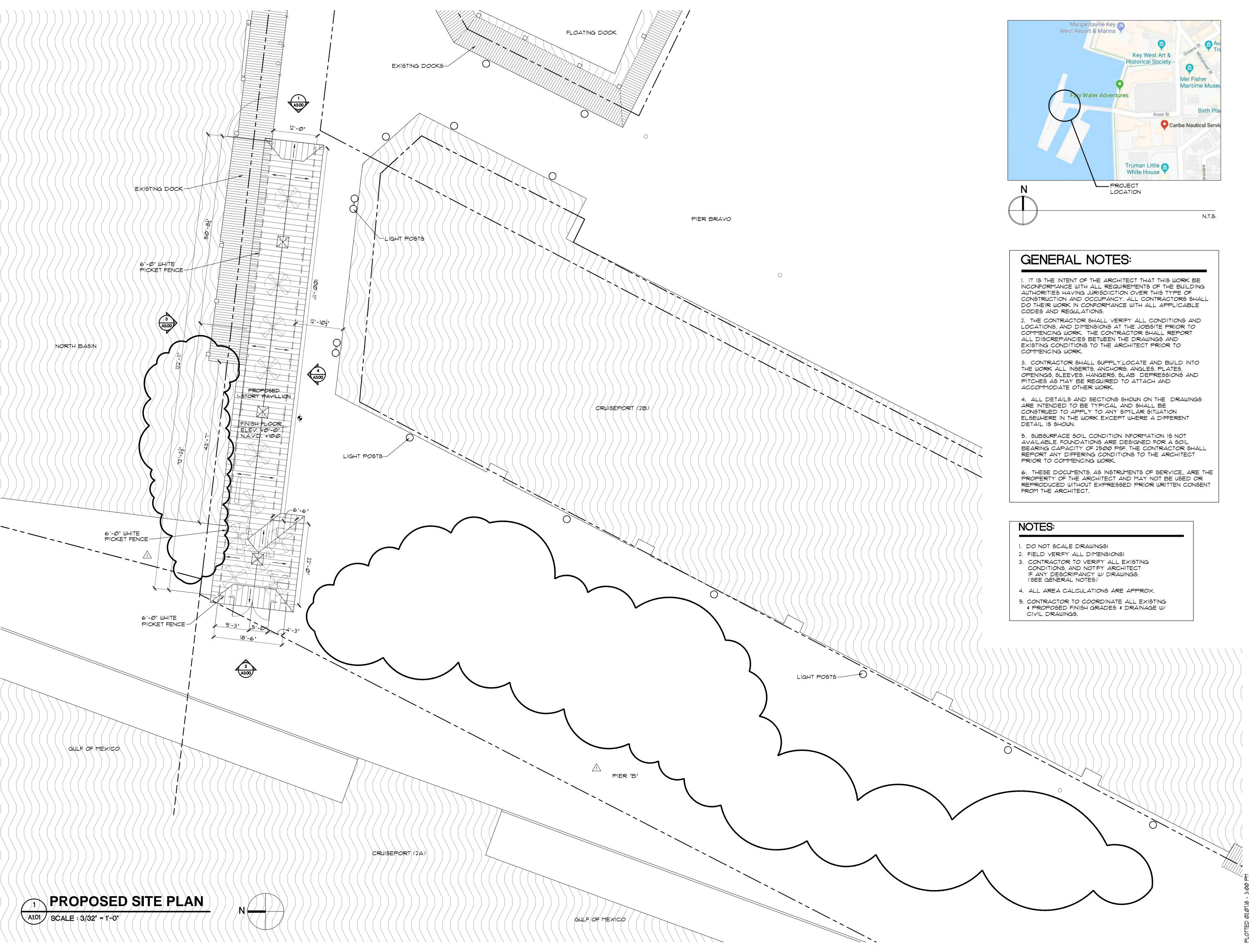








PROPOSED DESIGN





1045 East Atlantic Ave. Suite 303 Delray Beach, Florida 33483 TEL: 561-276-6011 FAX: 561-276-6129

ISSUED FOR HARC

BIDS

PERMIT

CONSTRUCTION

PROJECT TITLE

KEY WEST DOCKS

CLIENT APPROVAL

REVISIONS

REVISED Ø5.25.18 AS PER HARC COMMENTS:
- REMOVE DOCK RAMP AND PAVILION DOCK SIDE GATE.
- REMOVE THE ADDITIONAL PROPOSED SITE GATE AND FENC ALONG PIER "B".

THIS DRAWING IS NOT FOR CONSTRUCTION, IT HAS BEEN ISSUED FOR GOVERNMENTAL REVIEW AND/OR PRELIMINARY PRICING ONLY.

FILE NUMBER

DRAWING TITLE

207A101

PROPOSED SITE PLAN

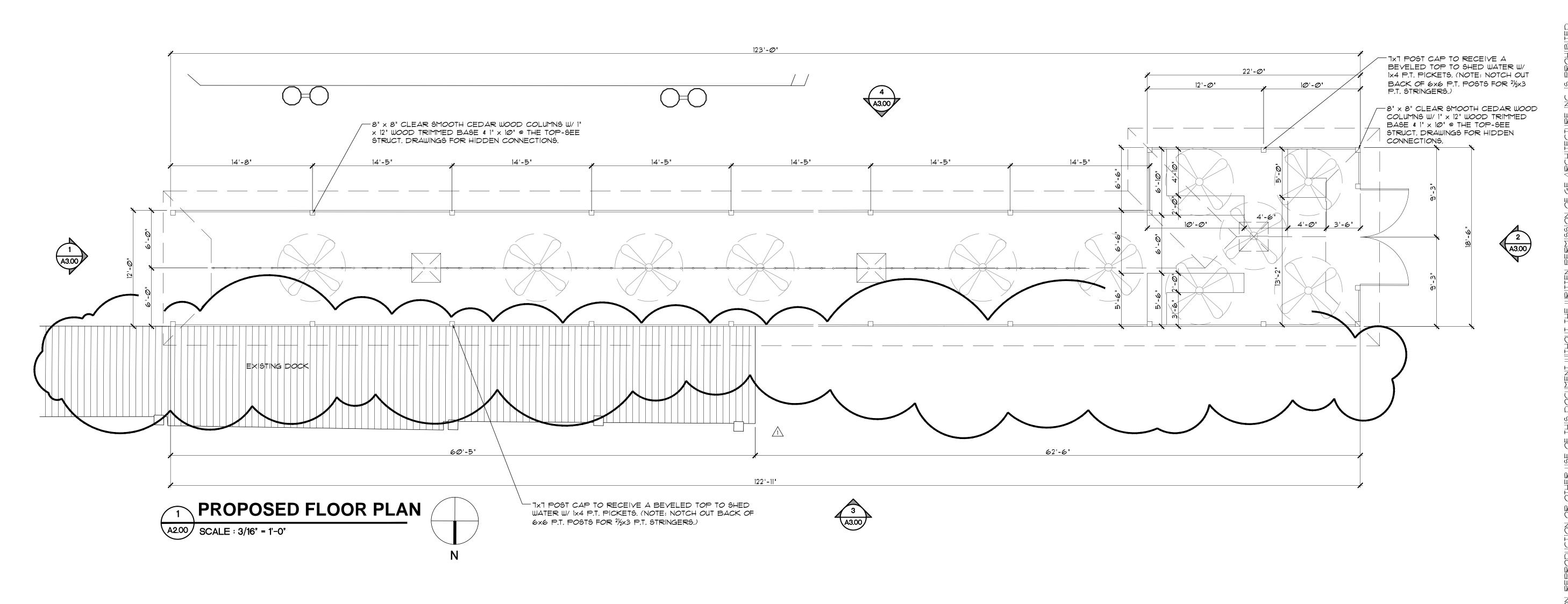
DATE DRAWN BY

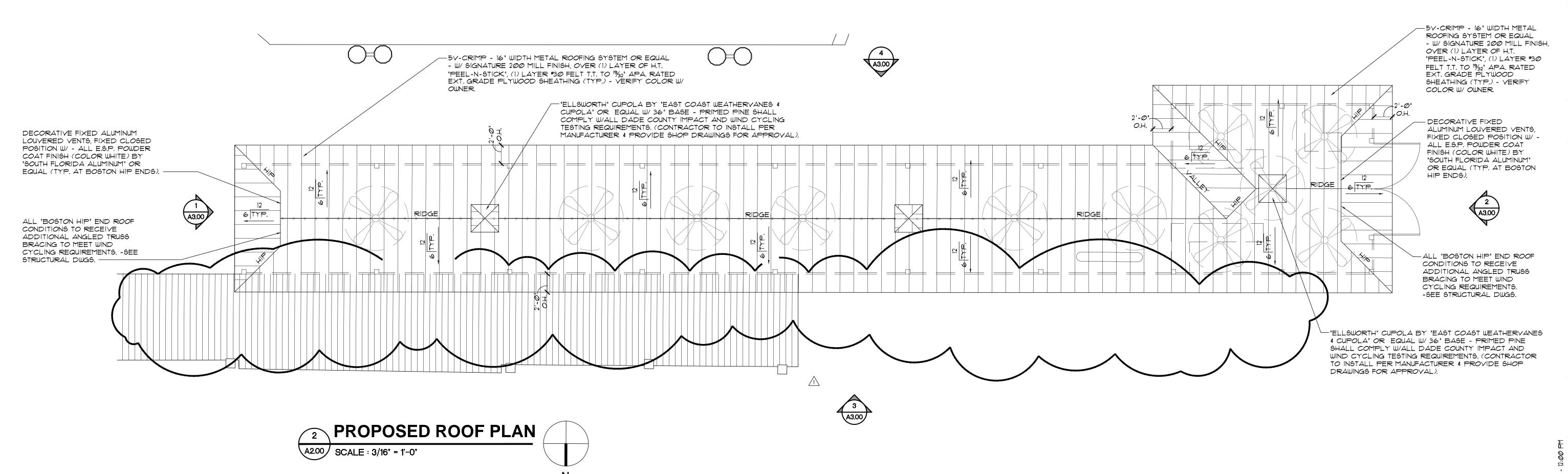
O4.16.18 GE/AH

20 PAWING NUMBER

DRAWING NUMBER

A1.01







1045 East Atlantic Ave. Suite 303 Delray Beach, Florida 33483 TEL: 561-276-6011 FAX: 561-276-6129

III ISSUED FOR HARC

BIDS

PERMIT 5.25

CONSTRUCTION

PROJECT TITLE

KEY WEST DOCKS

L CLIENT APPROVAL

REVISIONS

REVISED Ø5.25.18 AS PER HARC COMMENTS: - REMOVE DOCK RAMP AND PAVILION DOCK SIDE GATE.

THIS DRAWING IS NOT FOR CONSTRUCTION,
IT HAS BEEN ISSUED FOR GOVERNMENTAL
BEVICE AND OR POET IN A PARTY REPORTS.

REVIEW AND/OR PRELIMINARY PRICING ONLY.

FILE NUMBER 207A200

PROPOSED
FLOOR

AND ROOF PLA

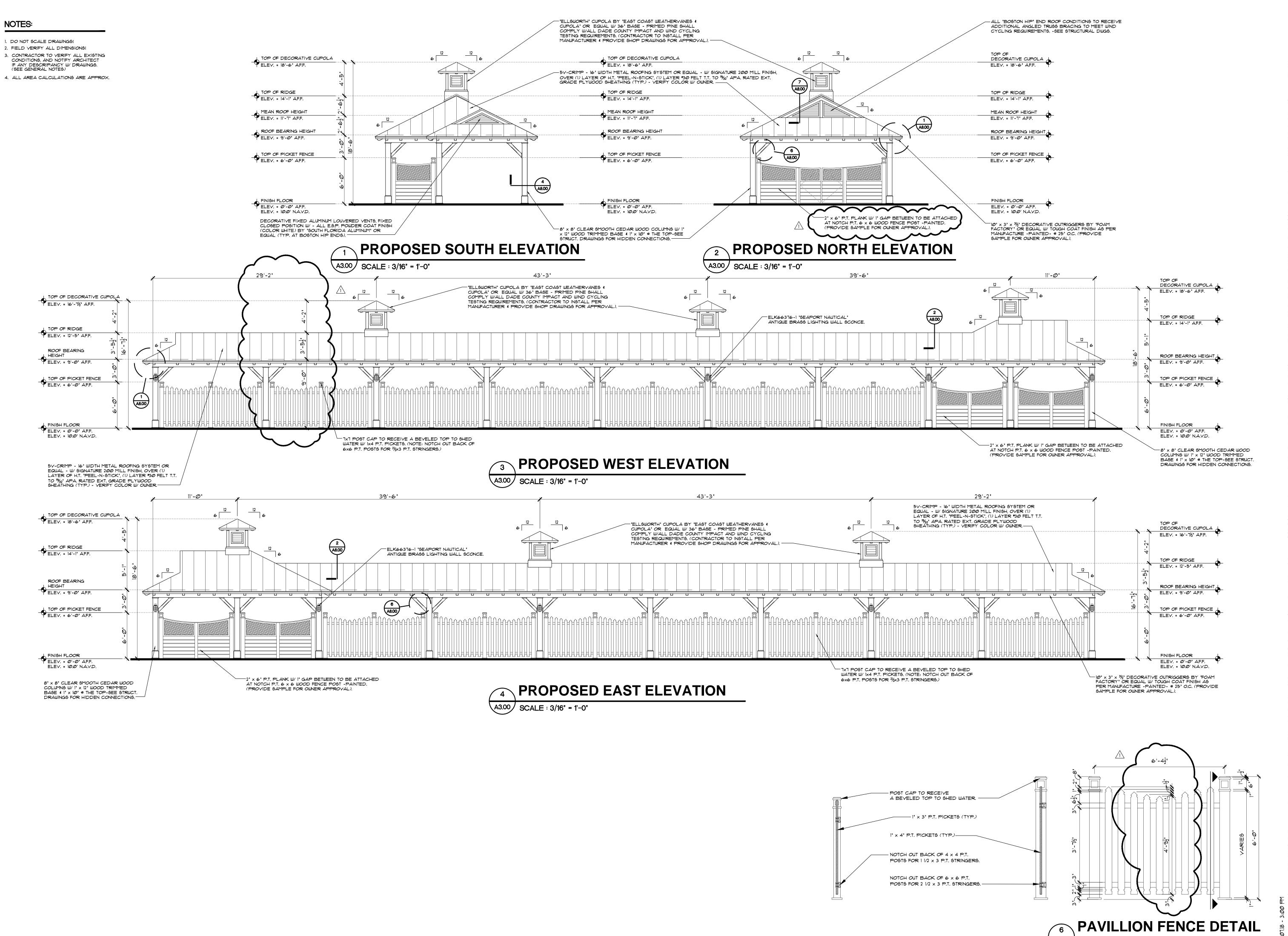
 DATE
 DRAWN BY

 04.16.18
 GE/AH

 JOB NUMBER
 20180207

DRAWING NUMBER

^2 ^0





1045 East Atlantic Ave. Suite 303 Delray Beach, Florida 33483 TEL: 561-276-6011 FAX: 561-276-6129

ISSUED FOR HARC COMMENTS

BIDS

PERMIT 525.8

CONSTRUCTION

KEY
WEST
DOCKS

CLIENT APPROVAL

REVISIONS

REVISED Ø5.25.18 AS PER HARC COMMENTS:
- PROVIDE ADDITIONAL DIMENSIC OF ARCHITECTURAL ELEMENTS & LABEL MATERIALS.

THIS DRAWING IS NOT FOR CONSTRUCTION, IT HAS BEEN ISSUED FOR GOVERNMENTAL REVIEW AND/OR PRELIMINARY PRICING

REVIEW AND/OR PRELIMINARY PRICI ONLY.

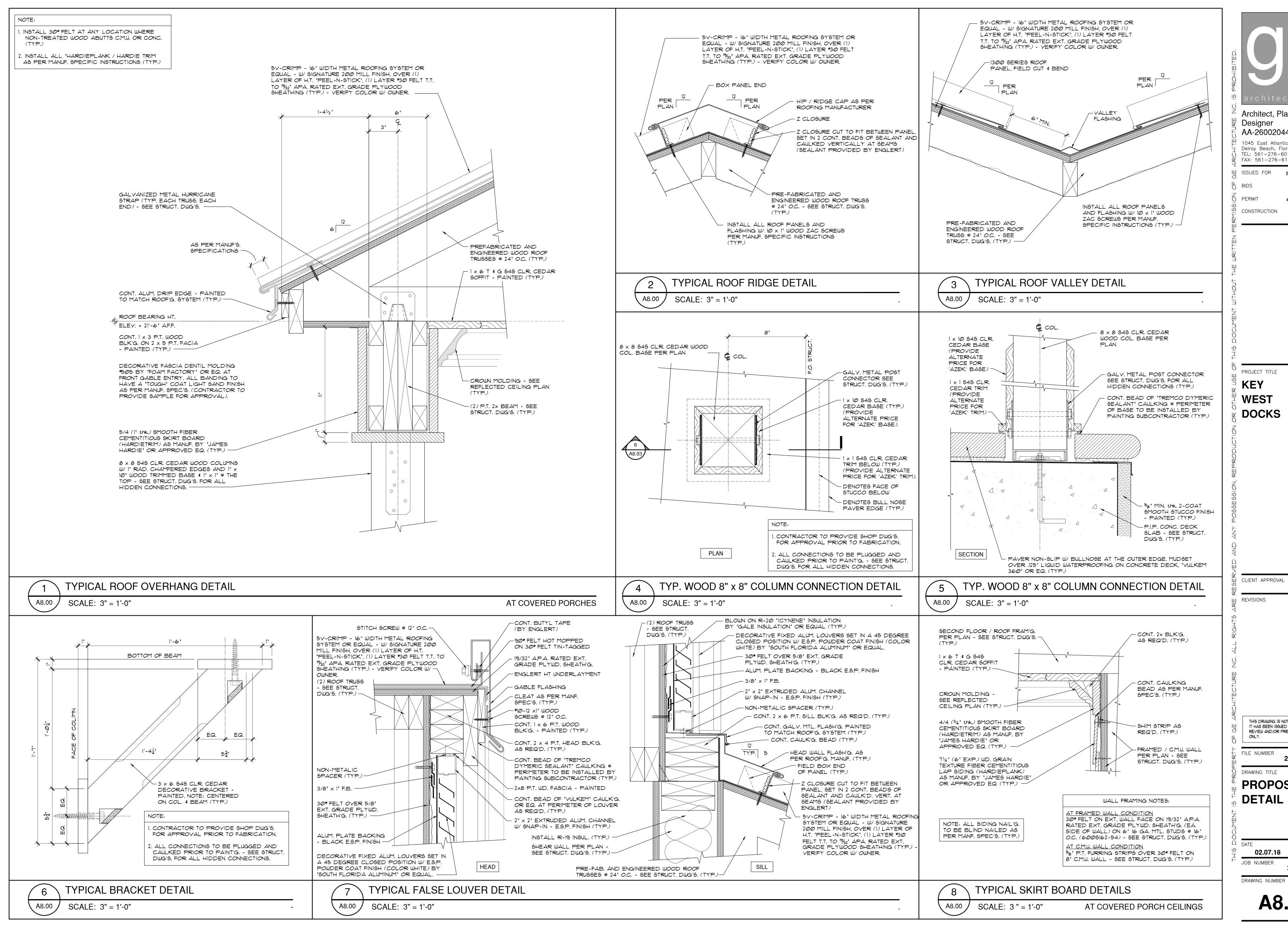
FILE NUMBER 207A300

PROPOSED ELEVATIONS

DRAWING NUMBER

DRAWING TITLE

A3.00



1045 East Atlantic Ave. Suite 303 Delray Beach, Florida 33483 TEL: 561-276-6011 FAX: 561-276-6129

ISSUED FOR BUILDING PERMIT

CONSTRUCTION

PROJECT TITLE

CLIENT APPROVAL

REVISIONS

THIS DRAWING IS NOT FOR CONSTRUCTION, IT HAS BEEN ISSUED FOR GOVERNMENTAL REVIEW AND/OR PRELIMINARY PRICING

FILE NUMBER 207A800

DRAWING TITLE **PROPOSED**

GE/AH/MJ 02.07.18 JOB NUMBER

20180207







1045 East Atlantic Ave. Suite 303 1 Delray Beach, Florida 33483 1 TEL: 561-276-6011 1 FAX: 561-276-6129

III ISSUED FOR HARC

BIDS

CONSTRUCTION

PERMIT

PROJECT TITLE

KEY WEST DOCKS

CLIENT APPROVAL

REVISIONS

THIS DRAWING IS NOT FOR CONSTRUCTION,
IT HAS BEEN ISSUED FOR GOVERNMENTAL
REVIEW AND/OR PRELIMINARY PRICING
ONLY

FILE NUMBER

207A300C

DRAWING TITLE

CONTEXT

ELEVATION

DATE DRAWN BY GE/AH

JOB NUMBER 20180207

DRAWING NUMBER

A3.00C

The Historic Architectural Review Commission will hold a public meeting at <u>5:30 p.m.</u>, <u>June 26, 2018 at City</u> <u>Hall, 1300 White Street</u>, Key West, Florida. The purpose of the hearing will be to consider a request for:

SHADE STRUCTURE FOR CRUISE PORT SECURITY LOCATED ON PIER B. REMOVAL OF EXISTING AWNING STRUCTURE ON PIER B.

#231 FRONT STREET

Applicant – OROPEZA, STONES & CARDENAS Application #18-03-0026

If you wish to see the application or have any questions, you may visit the Planning Department during regular office hours at 1300 White Street, call 305-809-3973 or visit our website at www.cityofkeywest-fl.gov.

THIS NOTICE CAN NOT BE REMOVED FROM THE SITE UNTIL HARC FINAL DETERMINATION

ADA ASSISTANCE: It is the policy of the City of Key West to comply with all requirements of the Americans with Disabilities Act (ADA). Please call the TTY number at 800-955-8771 or 800-955-8770 (Voice) or the ADA Coordinator at 305-809-3811 at least five business days in advance for sign language interpreters, assistive listening devices, or materials in accessible format.

PROPERTY APPRAISER INFORMATION



Disclaimer

The Monroe County Property Appraiser's office maintains data on property within the County solely for the purpose of fulfilling its responsibility to secure a just valuation for ad valorem tax purposes of all property within the County. The Monroe County Property Appraiser's office cannot guarantee its accuracy for any other purpose. Likewise, data provided regarding one tax year may not be applicable in prior or subsequent years. By requesting such data, you hereby understand and agree that the data is intended for ad valorem tax purposes only and should not be relied on for any other purpose.

By continuing into this site you assert that you have read and agree to the above statement.

Summary

Parcel ID 00000200-000203

 Account #
 8846720

 Property ID
 8846720

 Millage Group
 10KW

Location Address VACANT LAND, KEY WEST

Legal Description KW PARCEL OF FILLED LANDS LYING W'LY OF SQR 17 & PIER B & N 1/2 ACCESS PIER .6134 AC OR1302-2290/94

(Note: Not to be used on legal documents)

Neighborhood 32010

Property Class NON AGRICULTURE (9900)

Subdivision
Sec/Twp/Rng 06/68/25
Affordable Housing No

Owner

PIER B DEVELOPMENT CORP 1000 MARKET ST UNIT 300 PORTSMOUTH NH 03801

Valuation

	2017	2016	2015	2014
+ Market Improvement Value	\$O	\$0	\$0	\$0
+ Market Misc Value	\$1,415,710	\$1,415,710	\$1,216,059	\$1,122,008
+ Market Land Value	\$61	\$61	\$61	\$61
= Just Market Value	\$1,415,771	\$1,415,771	\$1,216,120	\$1,122,069
= Total Assessed Value	\$1,415,771	\$1,337,732	\$1,216,120	\$1,122,069
- School Exempt Value	\$O	\$0	\$0	\$0
= School Taxable Value	\$1,415,771	\$1,415,771	\$1,216,120	\$1,122,069

Land

Land Use	Number of Units	Unit Type	Frontage	Depth
ENVIRONMENTALLY SENS (000X)	0.61	Acreage	0	0

Yard Items

Description	Year Built	Roll Year	Quantity	Units	Grade	
CON DKS/CONPIL	1994	1995	1	36264 SE	5	

Sales

Sale Date	Sale Price	Instrument	Instrument Number	Deed Book	Deed Page	Sale Qualification	Vacant or Improved
3/1/1994	\$3,300,000	Warranty Deed		1302	2290	K - Unqualified	Vacant

Permits

Notes ♦	Permit Type ◆	Amount ♦	Date Completed ♦	Date Issued ♦	Number ♦
RENOVATION/ADDITION		\$2,950,000	8/16/2001	8/25/1999	99-3006
REPAIR PIER B		\$50,000	12/1/1995	12/1/1994	B944186

Мар



No data available for the following modules: Buildings, Commercial Buildings, Mobile Home Buildings, Exemptions, Sketches (click to enlarge), Photos.

The Monroe County Property Appraiser's office maintains data on property within the County solely for the purpose of fulfilling its responsibility to secure a just valuation for ad valorem tax purposes of all property within the County. The Monroe County Property Appraiser's office cannot guarantee its accuracy for any other purpose. Likewise, data provided regarding one tax year may not be applicable in prior or subsequent years. By requesting such data, you hereby understand and agree that the

Developed by

Last Data Upload: 6/20/2018 4:17:05 AM