

Historic Architectural Review Commission Staff Report for Item 6

To: Chairman Bryan Green and Historic Architectural Review

Commission Members

From: Enid Torregrosa, MSHP

Historic Preservation Planner

Meeting Date: July 24, 2018

Applicant: Bender & Associates- Haven Burkee- Architect

Application Number: H18-01-0028

Address: #813 Waddell Avenue

Description of Work:

Demolition of exterior rear wall, roof, and partial demolition of west wall on main house-**Second Reading.**

Site Facts:

The building in question is not in the surveys. According to the Property Appraiser's records, the one-story cbs house is more than 50 years, as it was built in 1954. The 1962 Sanborn map depicts in the lot a one-story concrete block dwelling. By looking at the 1962 Sanborn map, the ca. 1965 photo and the Property Appraiser's records it is staff's opinion that the house was expanded and altered towards its west side. The ranch house has flat roofs, an exterior chimney, and pronounced horizontal eaves. Across the site, there is an open lot. The house located towards the east side is a new two-story frame structure and the house located towards the west side is a one-story cbs house. Although the house is on an "x" flooding zone, the area is prone to heavy floods.

The city recognizes a second unit through a Beneficial Use Allocation granted in 2014. The city also vacated an alleyway, located towards the east side of the lot.

Ordinance Cited on Review:

• Section 102-217 (3), demolition for contributing and historic structures of the Land Development Regulations for the architectural elements in the main house.

Staff Analysis

This report is for the second reading for request demolition of historic elements within the house. On June 26, 2018, the Commission approved proposed new plans and the first reading for demolition. The Certificate of Appropriateness proposes the demolition of the existing roof, exterior rear wall and partial demolition of the west wall. Staff visited this site more than two years ago, as there was an application that proposed the demolition of the entire structure. Since then no building permits or COA applications have been filed for exterior repairs. Today the house looks more deteriorated, but there is still no evidence of severe deterioration or a collapsible structure.

It is staff's opinion that the request for the elements of the main house proposed to be demolition should be reviewed based on the demolition criteria of Chapter 102 Section 218 of the LDR's. The criteria state the following;

- (a) The historic architectural review commission shall issue a certificate of appropriateness for an application for demolition:
 - (1) If the subject of the application is a contributing or <u>historic building</u> <u>or structure</u>, then it should not be demolished unless its condition is irrevocably compromised by extreme deterioration or it does not meet any of the criteria of section 102-125(1) through (9).
 - (2) For a contributing historic or noncontributing building or structure, a complete construction plan for the site is approved by the historic architectural review commission.
- (b) The historic architectural review commission shall not issue permits that would result in:
 - (1) Removing buildings or structures that are important in defining the overall historic character of a district or neighborhood so that the character is diminished;
 - The existing house depicts an important architectural period of mid-century modern architecture. The reconstruction of the roof that will match the existing one is necessary for protecting the house of flood damage. The proposed partial demolition of the side wall and demolition of the rear wall will not jeopardize nor will diminish the character of the mid-century home nor its surroundings.
 - (2) Removing historic buildings or structures and thus destroying the historic relationship between buildings or structures and open space;
 - The ample front yard will be kept and, although there will be a side addition, the side yard will be larger than minimum required by

- zoning regulations. The site is a double lot and the extension will give a much needed lot to volume ratio, which is one of many important characteristics in the Casa Marina area.
- (3) Removing an historic building or structure in a complex; or removing a building facade; or removing a significant later addition that is important in defining the historic character of a site or the surrounding district or neighborhood.
 - This will not be the case for the existing cbs ranch house.
- (4) Removing buildings or structures that would otherwise qualify as contributing, as set forth in section 102-62(3).

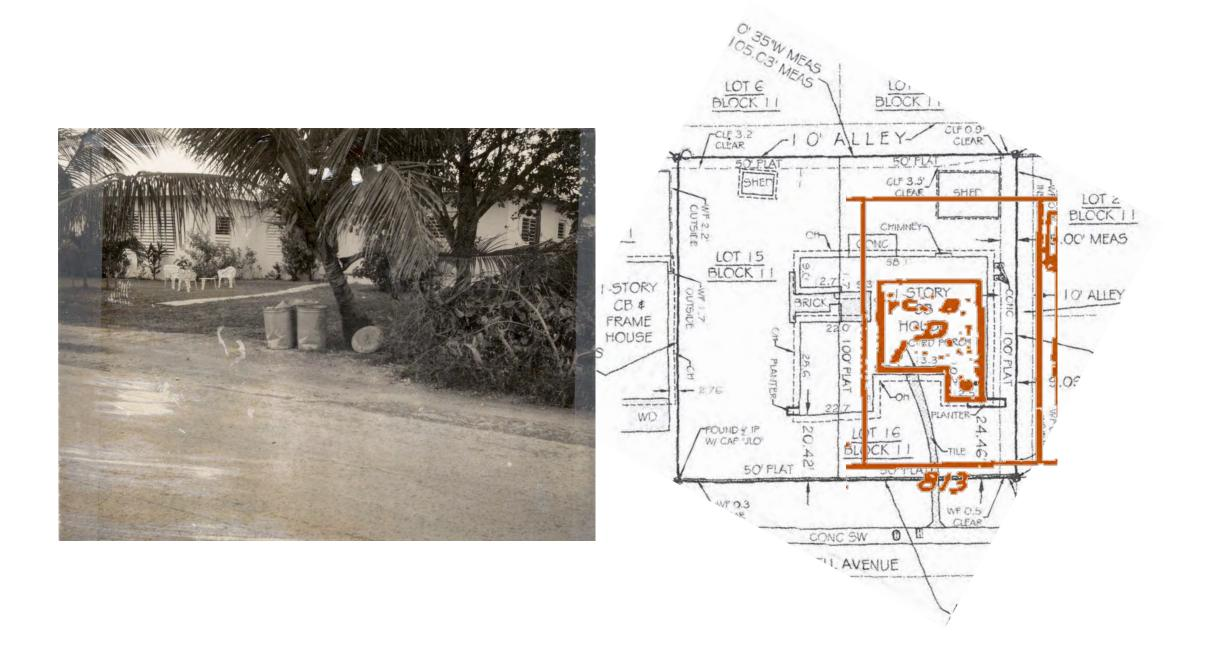
 It is staff's opinion that the existing structure does qualify as a contributing structure to the Casa Marina area, but the design promotes the preservation of the building, with the exception of the roof rear wall and partial side wall.

Staff opines that the elements to be demolished do not meet the following criteria:

- (1) The one-story mid-century ranch house embodies distinctive characteristics of its time, period of construction and aesthetics for its style. Although the house shows some minor deterioration, it still possesses its historic architectural attributes. The proposed elements to be demolished will not alter nor jeopardize the historic character and architectural quality of the house.
- (2) Staff is not aware that the house is specifically associated with events that have made a significant contribution to local, state, or national history.
- (3) The house has significant character, interest, and value as part of the Casa Marina development. The house represents a period of construction however; the house is not associated with the life of a person significant in the past. The demolition of the architectural elements will not diminish the architectural value of the house.
- (4) Staff is not aware of any historic event with a significant effect upon society.
- (5) The house exemplifies the historic heritage of the city. Casa Marina was developed as a contemporary community of its time where distinctive yard patterns as well as mid-century simple architecture are character-defining features of the historic neighborhood. The removal of the roof and its build back, the removal of the rear wall and the partial removal of the side wall will not have any effect of historic patterns found in the area.
- (6) The historic house portrays distinctive architectural style of its time and the proposed design will promote and preserve such.
- (7) The house is not related to a square, park, or other distinctive area.

- (8) The house does have a unique location and singular physical characteristic, which represents an established and familiar visual feature of its neighborhood. The proposed design will preserve the visual features of the mid-century house.
- (9) The house yields, and is likely to yield, information important in history, it is a historic house and is a physical record of its time, and the proposed design will not jeopardize that record. The new additions will read as such and not as part of the historic fabric of the building.

In conclusion, it is staff's opinion that the Commission can consider the requested demolitions as they comply with the criteria for demolition stated under the Land Development Regulations. If approved, this will be the last required reading for the demolition of the roof, rear wall and partial demolition of the side wall of the house.



APPLICATION

HARC MAJOR PROJECTS CERTIFICATE OF APPROPRIATENESS

\$400 NON-REFUNDABLE BASE APPLICATION FEE - OTHER FEES MAY BE APPLICABLE



City of Key West

1300 WHITE STREET
KEY WEST, FLORIDA 33040

REVISION #	INITIAL & DATE
ZONING DISTRICT	BLDG PERMIT #

A PRE-APPLICATION MEETING WITH HARC STAFF IS REQUIRED PRIOR TO SUBMITTAL

ADDRESS OF PROPOSED PROJECT:	813 Waddell Avenue					
NAME ON DEED:	Fred Maggio	PHONE NUMBER				
OWNER'S MAILING ADDRESS:	727 Waddell Avenue	EMAIL				
	Key West, FL					
APPLICANT NAME:	Bender & Associates Architects PHONE NUMBER 305-296-1347					
APPLICANT'S ADDRESS:	410 Angela Street	EMAIL hburkee@benderarchitects.com				
	Key West, FL					
APPLICANT'S SIGNATURE:	MANERI BAL	DATE 5 29.18				
CONTEMPLATED BY THE APPLICANT AND TH EXCEEDING THE SCOPE OF THE DESCRIPTION WORK AND THE SUBMITTED PLANS, THE AFOUR PROJECT INCLUDES: REPLACEMENT PROJECT INVOLVES A CONTRIBUTING PROJECT INVOLVES A STRUCTURE THE	E CITY. THE APPLICANT FURTHER STIPULATES THAT SHOON OF WORK, AS DESCRIBED HEREIN, AND IF THERE IS COREMENTIONED DESCRIPTION OF WORK SHALL BE CONTI	ONFLICTING INFORMATION BETWEEN THE DESCRIPTION OF ROLLING. CTURE ELEVATION OF A STRUCTURE _X _ ES A HISTORIC STRUCTURE: YES _X NO REGISTER: YES NO _X _				
GENERAL: Renovation of a his addition. The renovation	storic non-contributing single family revalued in the state of the sta	esidence and construction of a new to resolve past and potential future				
MAIN BUILDING:						
DEMOLITION (PLEASE FILL OUT AND A	TTACH DEMOLITION APPENDIX):					

APPLICATIONS MUST BE SUBMITTED IN PERSON WITH HARD COPIES BY 3PM ON THE SCHEDULED DEADLINE PLEASE SEND AN ELECTRONIC COPY OF ALL DOCUMENTS TO HARC@CITYOFKEYWEST-FL.GOV

ACCESSORY STRUCTUR	E(S):			
	8			
PAVERS:			FENCES:	
DECKS:			PAINTING: See attached drawings.	
SITE (INCLUDING GRADIN	IG, FILL, TREES, ETC)	:	POOLS (INCLUDING EQUIPMENT):	
See attached draw	vings.			
ACCESSORY EQUIPMENT	(GAS, A/C, VENTS, E1	°C.):	OTHER:	
See attached drav				
OFFICIAL USE ONLY:		HARC COM	IMISSION REVIEW	EXPIRES ON:
MEETING DATE:	APPROVED _	NOT APPROV	EDDEFERRED FOR FUTURE CONSIDERATION	
MEETING DATE:	APPROVED _	NOT APPROV	EDDEFERRED FOR FUTURE CONSIDERATION	
REASONS OR CONDITIONS:	APPROVED _	NOT APPROVI	EDDEFERRED FOR FUTURE CONSIDERATION	INITIAL:
CEASONS OR CONDITIONS.				
STAFF REVIEW COMMENTS:				
IRST READING FOR BEMO	(0)	6/26/2018	SECOND READING FOR DEMO:	
IARC STAFF SIGNATURE AND D		1 /	HARC CHAIRPERSON SIGNATURE AND DATE:	

THIS APPLICATION MAY BE REVIEWED BY PLANNING DEPARTMENT STAFF.

HARC Certificate of Appropriateness: Demolition Appendix



HARC COA #	INITIAL & DATE
ZONING DISTRICT	BLDG PERMIT #

ADDRESS OF PROPOSED PROJECT:	813 Waddell Avenue
PROPERTY OWNER'S NAME:	Fred Maggio
APPLICANT NAME:	Bender & Associates Architects

submitted for review.
final inspection is required under this application. I also understand that any changes to an approved Certificate of Appropriateness must be
Appropriateness, I realize that this project will require a Building Permit approval PRIOR to proceeding with the work outlined above and that
I hereby certify I am the owner of record and that the work shall conform to all applicable laws of this jurisdiction. By receiving a Certificate of

PROPERTY OWNER'S SIGNATURE

Fred Maggio

5.2918

DATE AND PRINT NAME

DETAILED PROJECT DESCRIPTION OF DEMOLITION

Removal of rear yard and partial West side yard exterior walls to accommodate a new addition. Removal of existing roof structure to perform repair work to concrete tie-beams and to extend wall height and floor elevation to address past and potential future flooding issues. Also to be removed are two non-historic storage sheds. See attached plans and specifications.

CRITERIA FOR DEMOLITION OF CONTRIBUTING OR HISTORIC STRUCTURES:

Before any Certificate of Appropriateness may be issued for a demolition request, the Historic Architectural Review Commission must find that the following requirements are met (please review and comment on each criterion that applies);

- (1) If the subject of the application is a contributing or historic building or structure, then it should not be demolished unless its condition is irrevocably compromised by extreme deterioration or it does not meet any of the following criteria:
 - (a) The existing condition of the building or structure is irrevocably compromised by extreme deterioration.

Not applicable

- (2) Or explain how the building or structure meets the criteria below:
 - (a) Embodies no distinctive characteristics of a type, period, or method of construction of aesthetic or historic significance in the city and is not a significant and distinguishable building entity whose components may lack individual distinction.

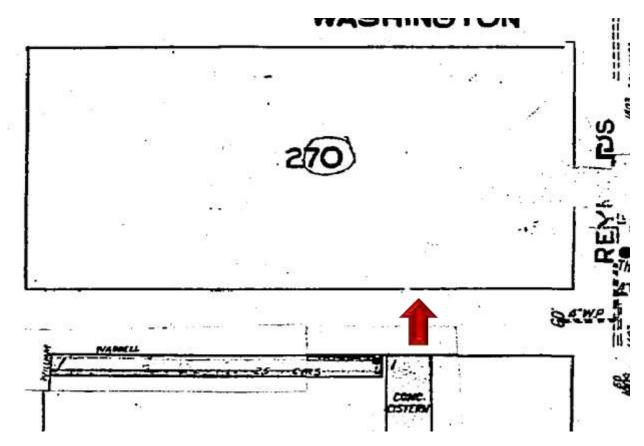
The existing building is a 1960's construction that embodies no distinctive characteristics of a type, period, or method of construction of aesthetic or historic significance in the city.

as provided in sec	ction 102-218 of the Land Development Regulations and Chapter 14 of the Code of Ordinances.
(b) la not angoi	
The existing building	fically associated with events that have made a significant contribution to local, state, or national history, ng is not specifically associated with events that have made a significant al, state or national history.
	ificant character, interest, or value as part fo the development, heritage, or cultural characteristics of the city and is not associated with the life of a person significant in the past.
	ng has no significant character, interest, or value as part of the development, al characteristics of the city, state or nation, and is not associated with the life of a in the past.
(d) Is not the sit	te of a historic event with significant effect upon society.
The existing building	ng is not the site of a historic event with significant effect upon society.
(e) Does not ex	emplify the cultural, political, economic, social, or historic heritage of the city.
The existing buildin he city.	g is not exemplify the cultural, political, economic, social, or historic heritage of
(f) Does not por	tray the environment in an era of history characterized by a distinctive architectural style.
The existing buildir distinctive architect	ng does not portray the environment in an area of history characterized by a tural style.
1.0	r related to a square, park, or other distinctive area, nevertheless should not be developed or preserved plan based on the area's historic, cultural, natural, or architectural motif.
Not applicable.	
	ve a unique location or singular physical characteristic which represents an established and familiar visual ighborhood or of the city, and does not exemplify the best remaining architectural type in a neighborhood.

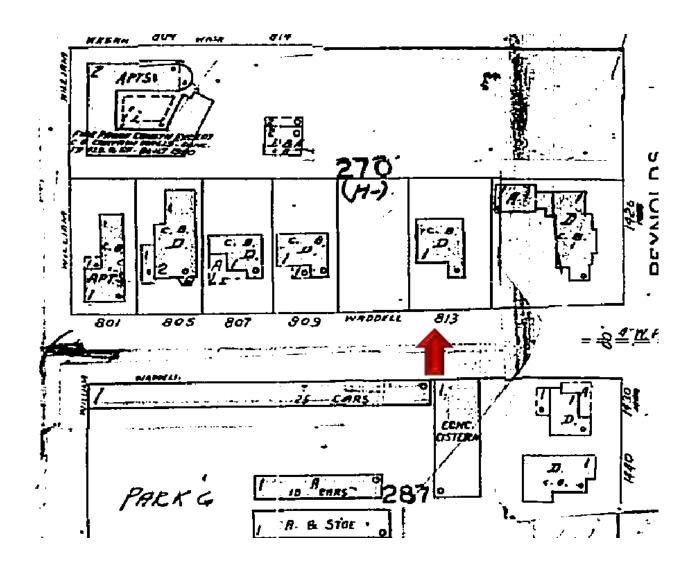
Nothing in this application is intended to alter the authority of the Building Official to condemn for demolition dangerous buildings,

as provided in Section 102-218 of the Land Development Regulations and Chapter 14 of the Code of Ordinances.
The existing building does not have a unique location or singular physical characteristic which represents an established and familiar visual feature of its neighborhood or of the city, and does not exemplify the best remaining architectural type in a neighborhood.
(i) Has not yielded, and is not likely to yield, information important in history.
— The existing building has not yielded, and is not likely to yield, information important to history.
CRITERIA FOR DEMOLITION OF NON-CONTRIBUTING OR NON-HISTORIC STRUCTURES:
The following criteria will also be reviewed by the Historic Architectural Review Commission for proposed demolitions. The Commission shall not issue a Certificate of Appropriateness that would result in the following conditions (please review and comment on each criterion that applies);
(1) Removing buildings or structures that are important in defining the overall historic character of a district or neighborhood so that the character is diminished.
Not applicable.
(2) Removing historic buildings or structures and thus destroying the historic relationship between buildings or structures and open space.
Not applicable.
(3) Removing an historic building or structure in a complex; or removing a building facade; or removing a significant later addition that is important in defining the historic character of a site or the surrounding district or neighborhood.
— Not applicable.
(4) Removing buildings or structures that would otherwise qualify as contributing.
Not applicable.

Nothing in this application is intended to alter the authority of the Building Official to condemn for demolition dangerous buildings,



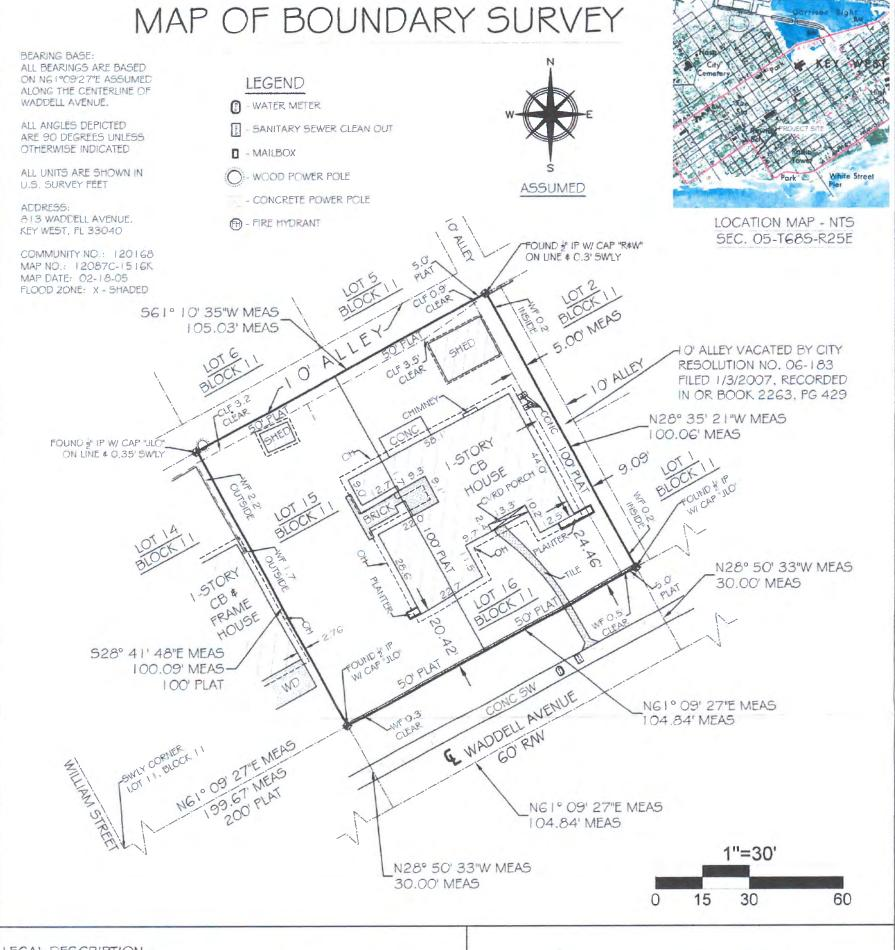
#813 Waddell Avenue Sanborn map 1948.



#813 Waddell Avenue Sanborn map 1962.

PROJECT PHOTOS





LEGAL DESCRIPTION -

Lot Fifteen (15) and Sixteen (16) in Block Eleven (11) of Tract Seventeen (17) according to The Key West Investment Company's Subdivision, recorded in Plat Book 1, Page 69, Monroe County, Florida, Records.

TOGETHER WITH:

That portion of a vacated alleyway in the dimensions of 100 feet in length and 10 feet in width to the abutting property owners at 1426 Reynolds Street and 813 Waddell Avenue, as shown in City Resolution No. 06-183, filed 1/3/2007, recorded in Official Records Book 2263, Page 429 of the Public Records.

CERTIFIED TO -

813 Waddell Properties, LLC, a Florida limited liability company; Smith Oropeza Hawks, Attorneys at Law; Chicago Title Company;

TOTAL AREA = 10,500.92 SQFT±

NOTE: FOUNDATIONS BENEATH THE SURFACE ARE NOT SHOWN, MEASURED DIMENSIONS EQUAL PLATTED OR DESCRIBED DIMENSIONS UNLESS INDICATED OTHERWISE THE FOLLOWING IS A LIST OF ABBREVIATIONS THAT MAY BE FOUND ON THIS SHEET.

EPP = BACK-FLOW PREVENTER

BC = BLOW OUT

C 4 G = 2 CONCRETE CURB & GUTTER

CB = CONCRETE BLOCK

CBW = CONCRETE BLOCK WALL

CL = CENTERUNE

CONC = CONCRETE MONLIMENT
CONC = CONCRETE
EPP = CONCRETE POWER POWE

DELTA = CENTRAL ANGLE DEASE - DRAINAGE FASEMENT FL = ELEVATION

ENCL = ENCLOSURE
EP = EDGE OF PAVEMENT
FF = FINISHED FLOOR ELEVATION
FH = FIRE HYDRANT

- FENCE INSIDE

GUY - GUY WIRE

MD = MALDOX
MEAS = MEASURED
MF = METAL FENCE
MHWL = MEAN HIGH WATER UNP
NOVD = NATIONAL GEODETIC
OH = ROOF OVERHANG
OHW = OVERHEAD WIRES
FO = POINT OF CURVE
FM = PARRING MTER
FCP = PERMANENT CONTROL POINT
FK = PARRIER KALON NAL
FOD = FOINT OF DESIRNING
FI = POINT OF DESIRNING

POC = POINT OF COMMENCEMENT PEC = POINT OF REVERSE CURVE PEM = PERMANENT REFERENCE

MONUMENT PT = POINT OF TANGENT

SSCO = SANITARY SEWER CLEAULOUT
SW = SIDE WAND
TOM = TEMPORARY DENCHMARK
TOB = TOP OF BANK
TOB = TOP OF SUPE
TS = TRAFFIC SIGN
TYP = TYPICAL
LUR = UTILITY EASEMENT
WD = WOOD DECK
WF = WOOD FENCE
WL = WOOD LANDING
WM = WATER METER
WPP = WCOOD POWER POLE
WRACK LINE - LINE OF DEBRIS ON SHORE
WY = WATER METER
WY = WATER MALER
WY = WATER MALER
WE SOUND THESE

NOTE: LEGAL DESCRIPTIONS HAVE BEEN FURNISHED BY THE CLIENT OR HIS/HER REPRESENTATIVE, PUBLIC RECORDS HAVE NOT BEEN RESEARCHED BY THE SURVEYOR TO DETERMINE THE ACCURACY OF THESE DESCRIPTIONS NOR HAVE ADJOINING PROPERTIES BEEN RESEARCHED TO DETERMINE OVERLAPS OR HIATUS. ADDITIONS OR DELETIONS TO SURVEY MAP OR REPORT BY OTHER THAN THE SIGNING PARTY IS PROHIBITED WITHOUT WRITTEN CONSENT OF THE SIGNING PARTY. THE BOLD LINE SHOWN HEREON REPRESENTS THE SURVEYORS OPINION OF THE DEED LINES. THE MEAN HIGH WATER LINE WAS NOT DETERMINED FOR THIS SURVEY. THE APPARENT MEAN HIGH WATER LINE IS SHOWN FOR REFERENCE ONLY.

SCALE:		1"=30)'
FIELD WORK, DATE	02	/25/2	015
REVISION DATE	X>	(/XX/X)	0XX
SHEET	1	OF	1
DRAWN BY:		MPB	
CHECKED BY	n.		_
INDICACE NO			

I HEREBY CERTIFY THAT THIS SURVEY WAS MADE UNDER MY RESPONSIBLE CHARGE AND MEETS THE STANDARDS OF PRACTICE AS SET FORTH BY THE FLORIDA BOARD OF PROFESSIONAL SURVEYORS AND MAPPERS IN CHAPTER 5J-17, FLORIDA ADMINISTRATIVE CODE, PURSUANI TO SECTION 472.027. FLORIDA STATUTES AND COMPLIES WITH CHAPTER 177. FLORIDA STATUTES



NOT VALID WITHOUT THE SIGNATURE AND THE RAISED SEAL OF A FLORIDA SURVEYOR AND MAPPER

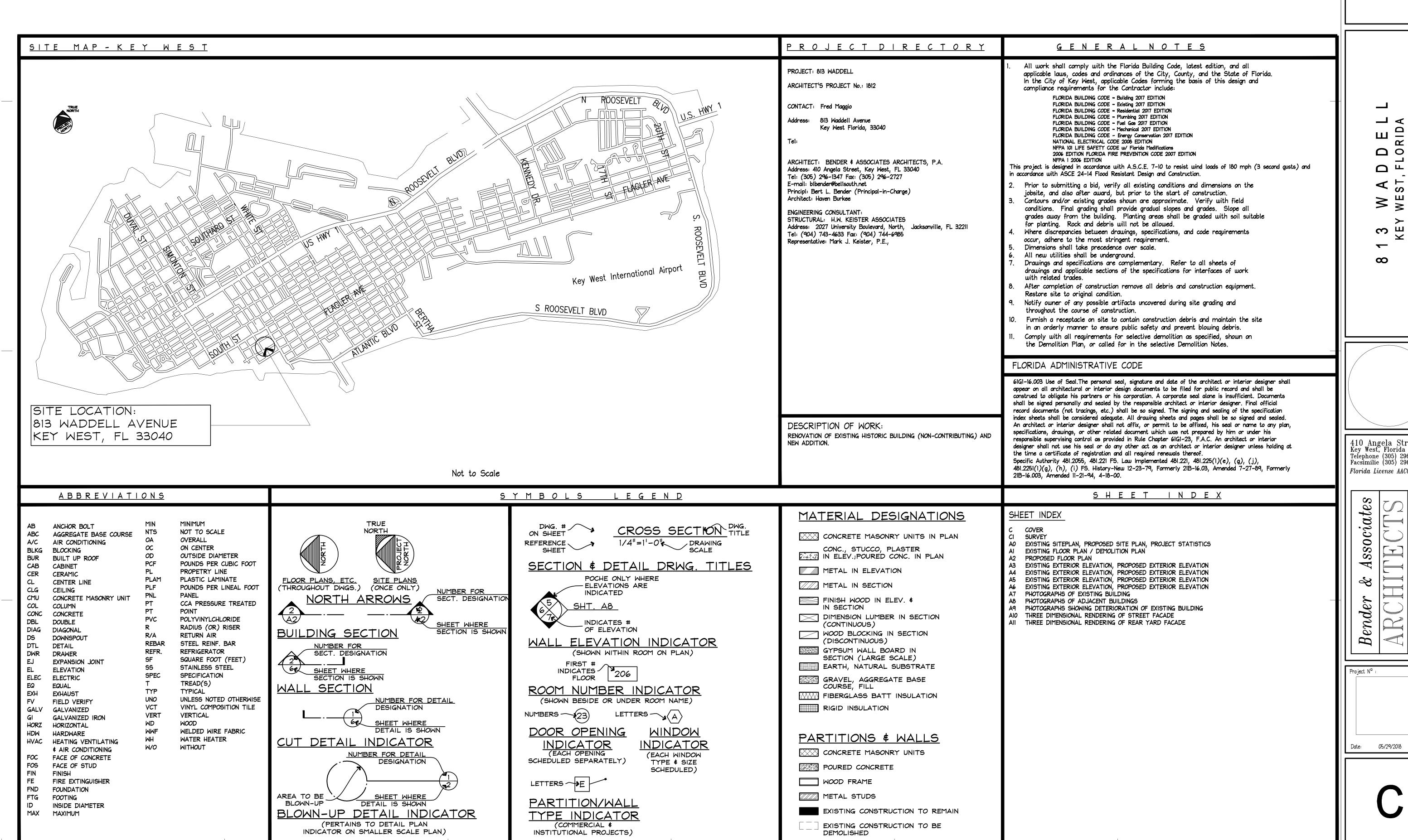


FLORIDA KEYS LAND SURVEYING

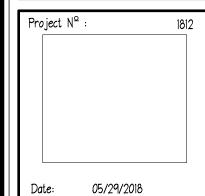
19960 OVERSEAS HIGHWAY SUGARLOAF KEY, FL 33042 PHONE: (305) 394-3690 EMAIL: FKLSemail@Gmail.com

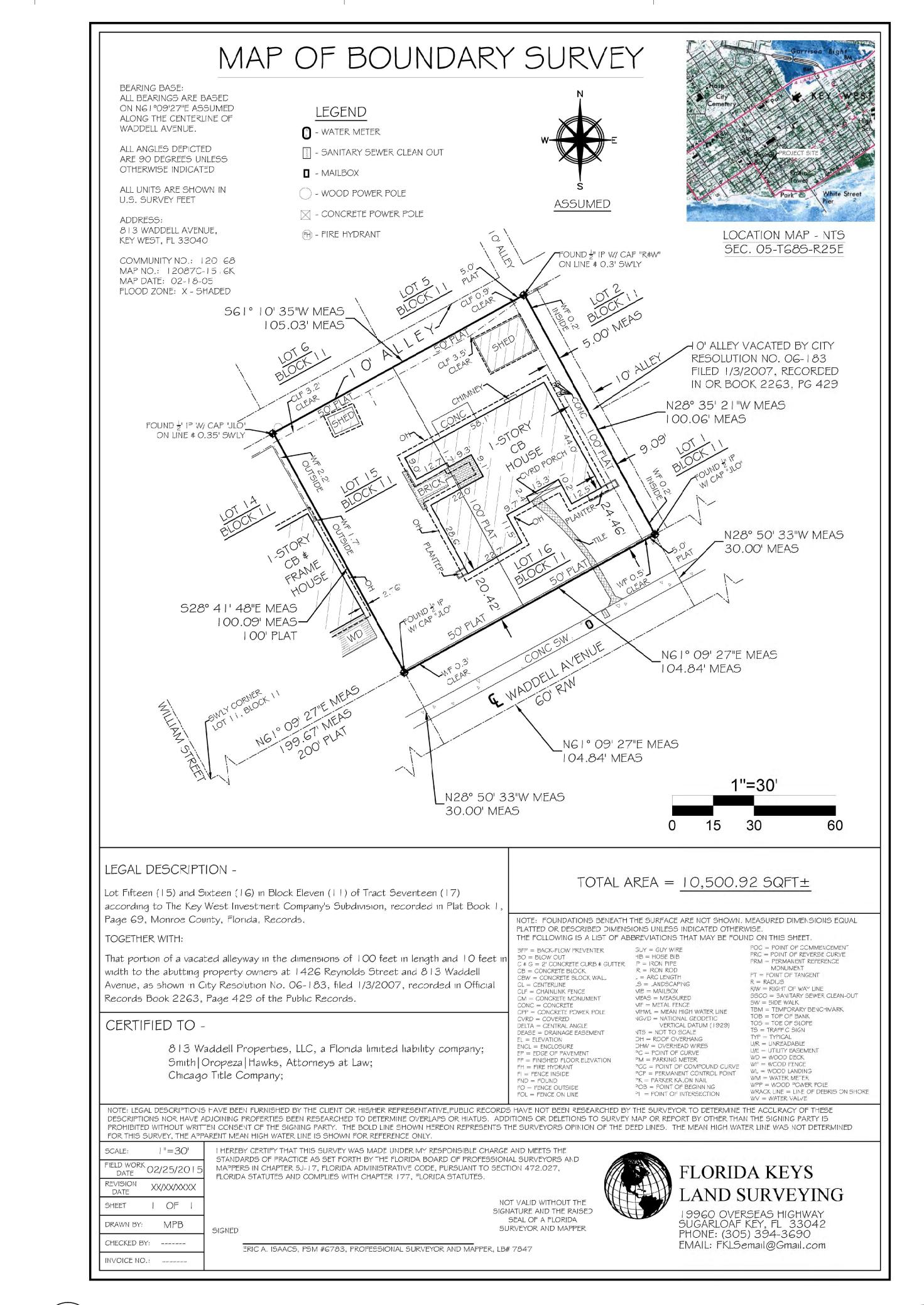
813 WADDELL AVENUE

Key West Florida 33040 (HARC APPLICATION)



410 Angela Street Key West, Florida 33040 Telephone (305) 296-1347 Facsimilie (305) 296-2727 Florida License AAC002022





S U R V E Y

SCALE: N.T.S.



05/29/2018

0

П

က္သ

410 Angela Street Key West, Florida 33040 Telephone (305) 296-1347 Facsimilie (305) 296-2727

Florida License AAC002022

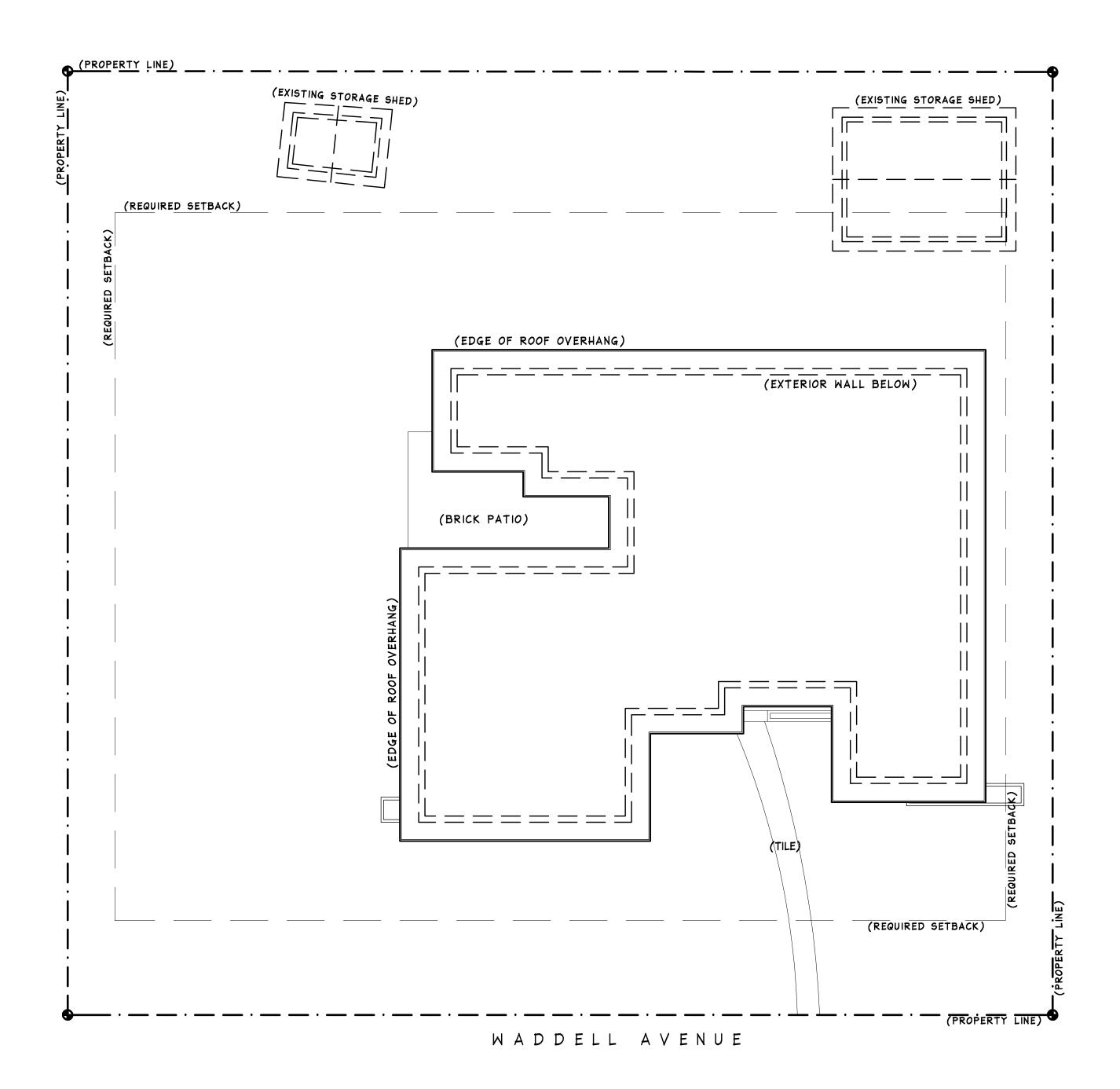
Issociates

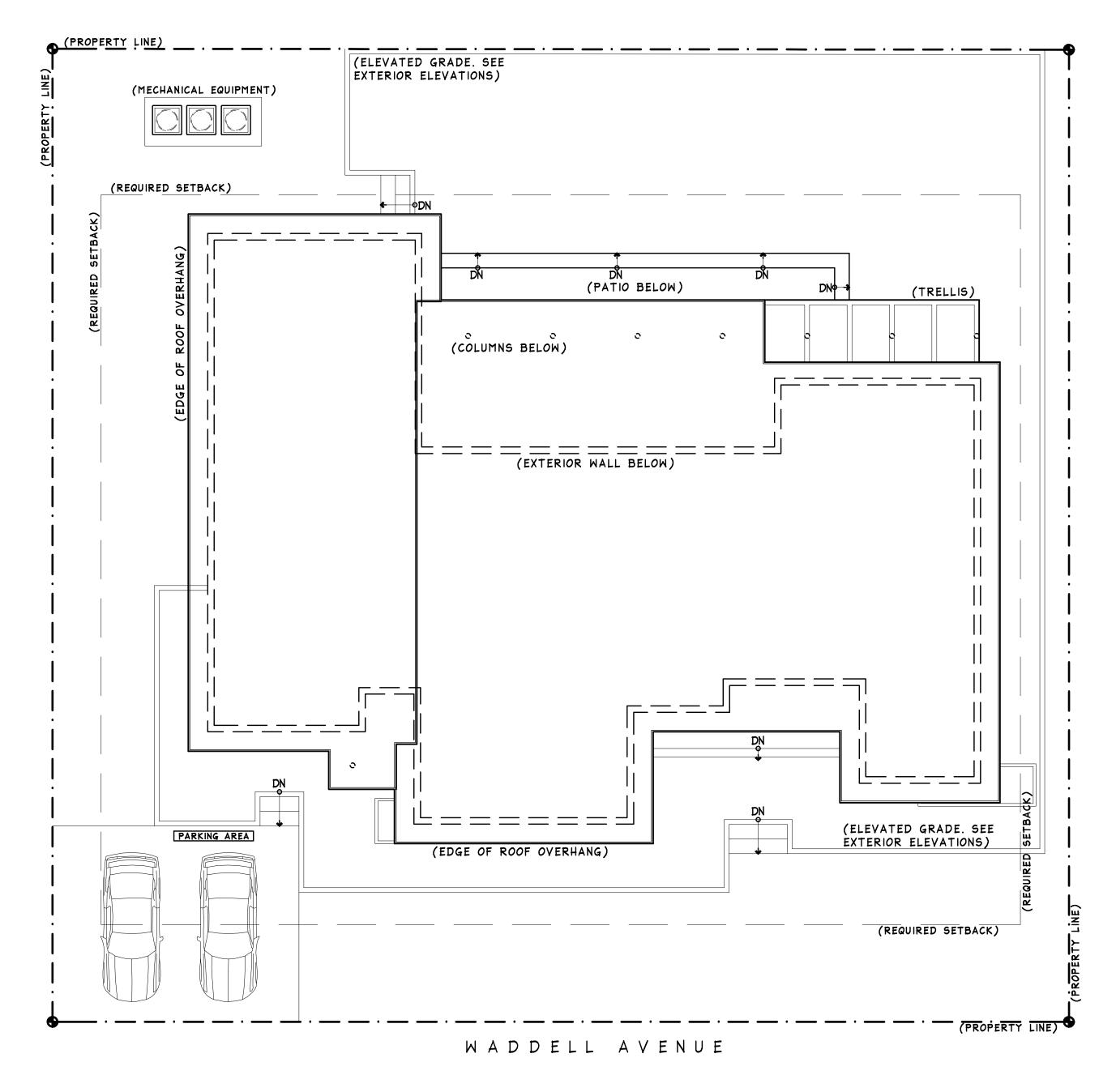
B

Project Nº :

 ∞

PROJEC	T STATIS	STICS	
FEMA FLOOD ZONE	ZONE 'X'		
ZONING DESIGNATION	HMDR		
LOT SIZE	10,500 S.F.		
OCCUPANCY	SINGLE FAMILY		
	REQUIRED	EXISTING	PROPOSED PROPOSED
BUILDING COVERAGE 10,500 S.F. X 40%	4,200 S.F. MAX.	3,115 S.F.	4,190 S.F.
BUILDING HEIGHT	30'-0" MAX.	10'-10"	13'-0"
IMPERVIOUS SURFACE 10,500 S.F. X 60%	6,300 S.F. MAX.	3,290 S.F.	5,050 S.F.
FRONT SETBACK (STREET)	10'-0" MIN.	14'-6"	14'-6" (NO CHANGE)
SIDE SETBACK (EAST)	5'-0" MIN.	7'-1"	7'-1" (NO CHANGE)
SIDE SETBACK (WEST)	5'-0" MIN.	35'-2"	14'-0"
REAR SETBACK	15'-0" MIN.	29'-6"	17'-0"
OPEN SPACE (35%)	3,675 S.F. MIN.	7,210 S.F.	5,450 S.F.









1/8" = 1'-0"
PROJECT

Project Nº :

Date: 05/29/2018

0

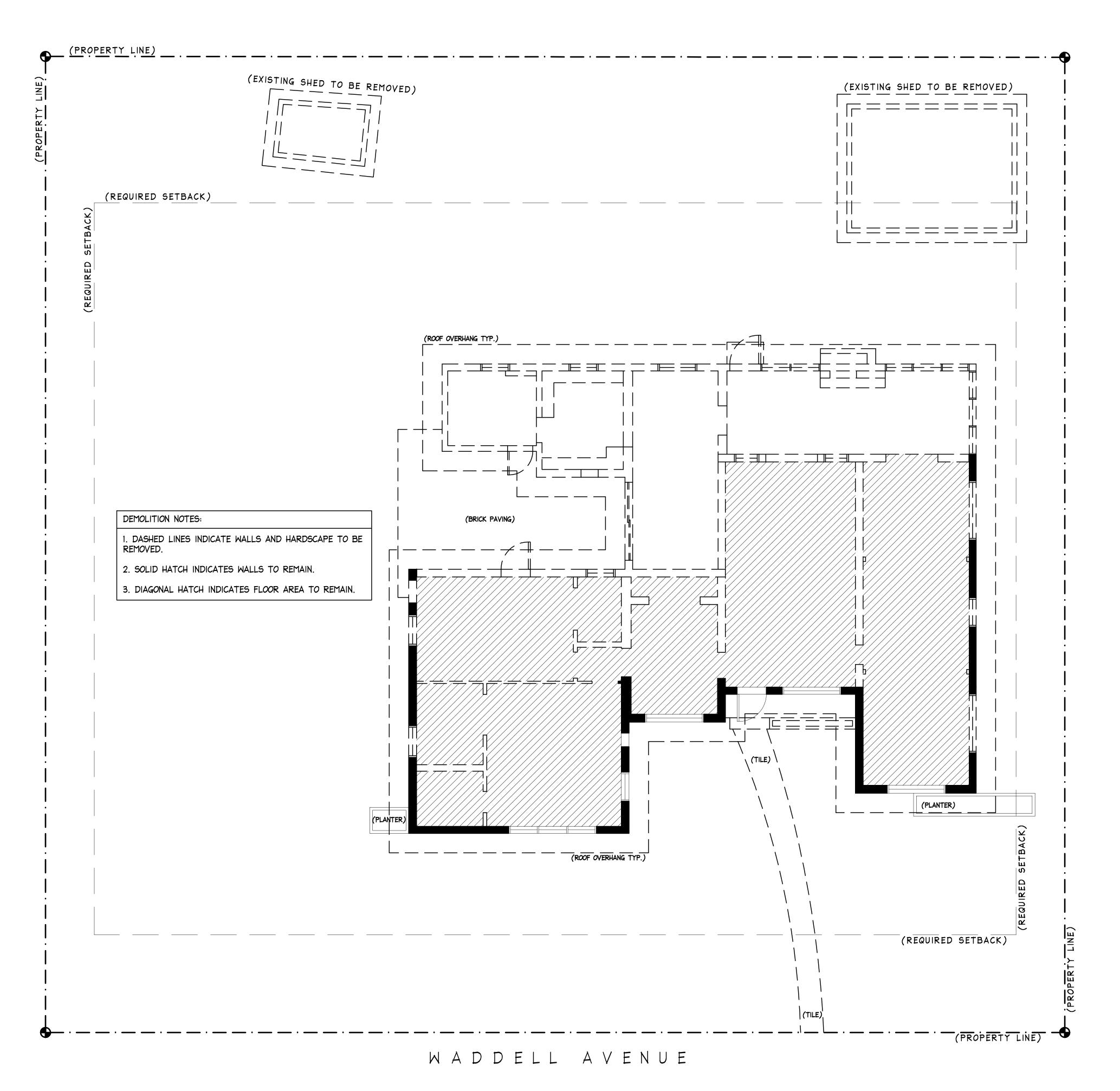
П

 $\mathcal{L}_{\Pi}^{\times}$

410 Angela Street Key West, Florida 33040 Telephone (305) 296-1347 Facsimilie (305) 296-2727

Florida License AAC002022

 ∞



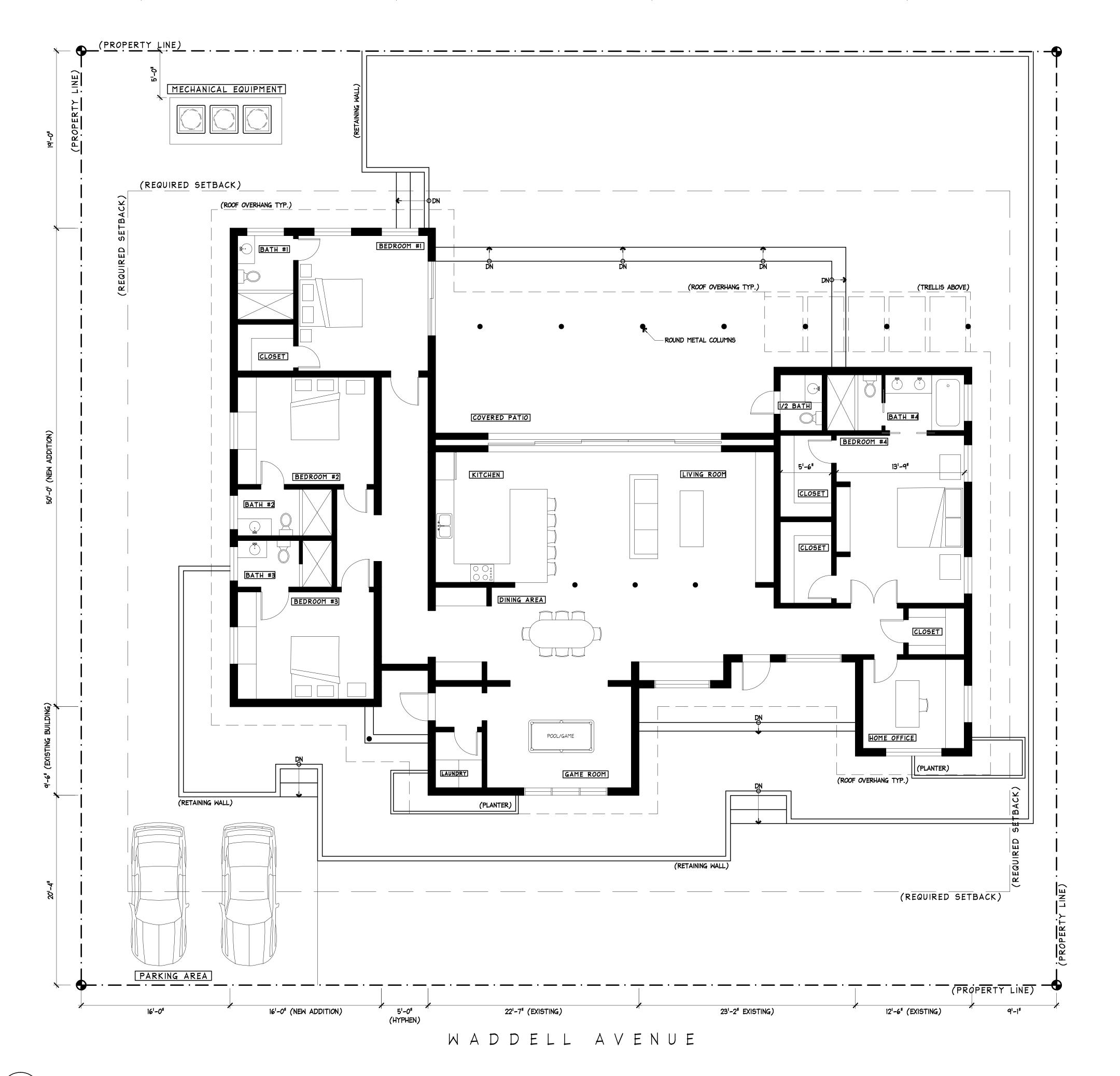
S E ∞ 410 Angela Street Key West, Florida 33040 Telephone (305) 296-1347 Facsimilie (305) 296-2727 Florida License AAC002022 Associates

Prejects 1°ing FLOOR PLAN 1812

Date: 05/29/2018

П

EXISTING FLOOR PLAN



410 Angela Street
Key West, Florida 33040
Telephone (305) 296-1347
Facsimilie (305) 296-2727
Florida License AAC002022

0

П

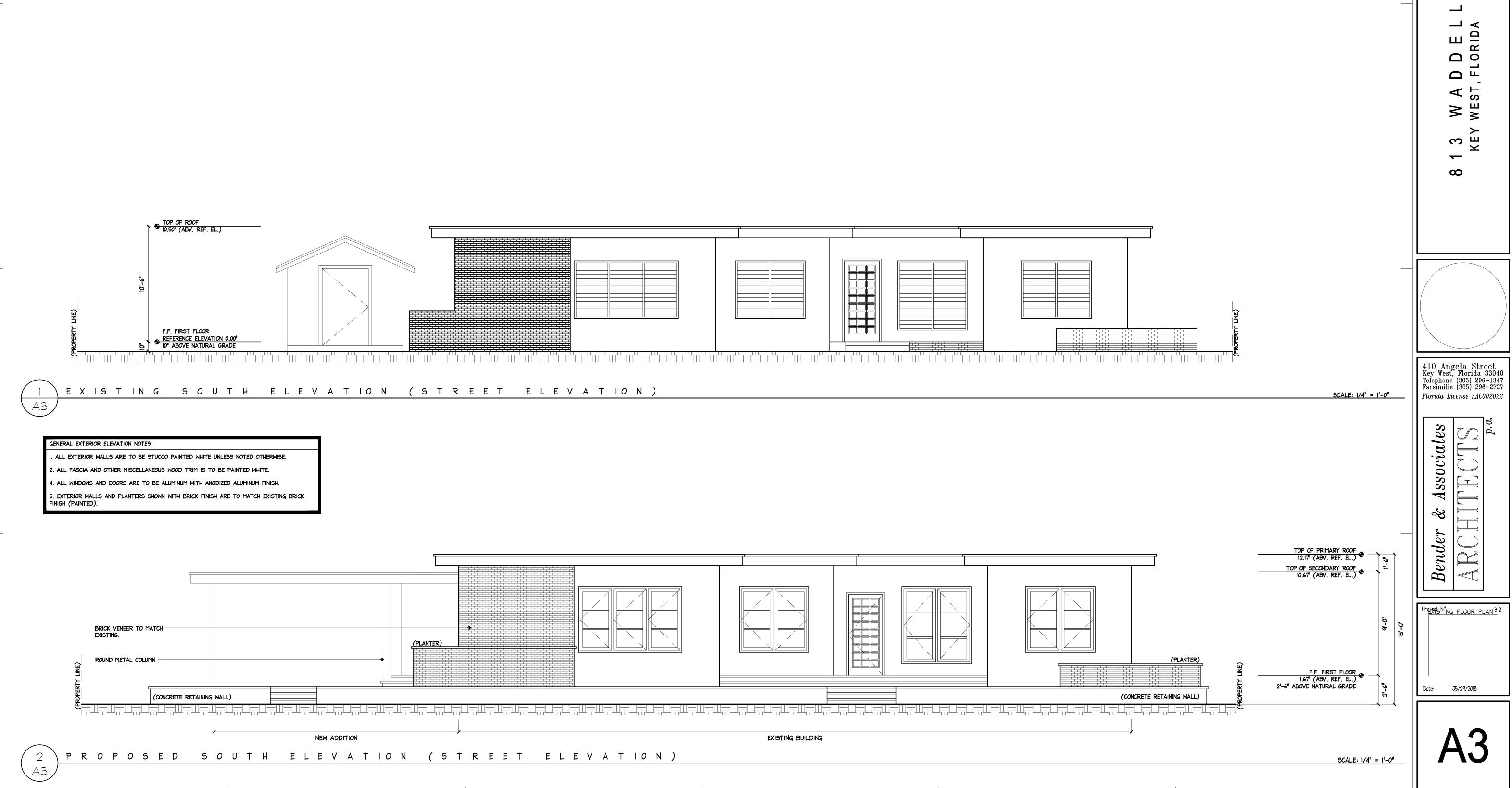
S E

Preists Hing FLOOR PLAN 1812

Date: 05/29/2018

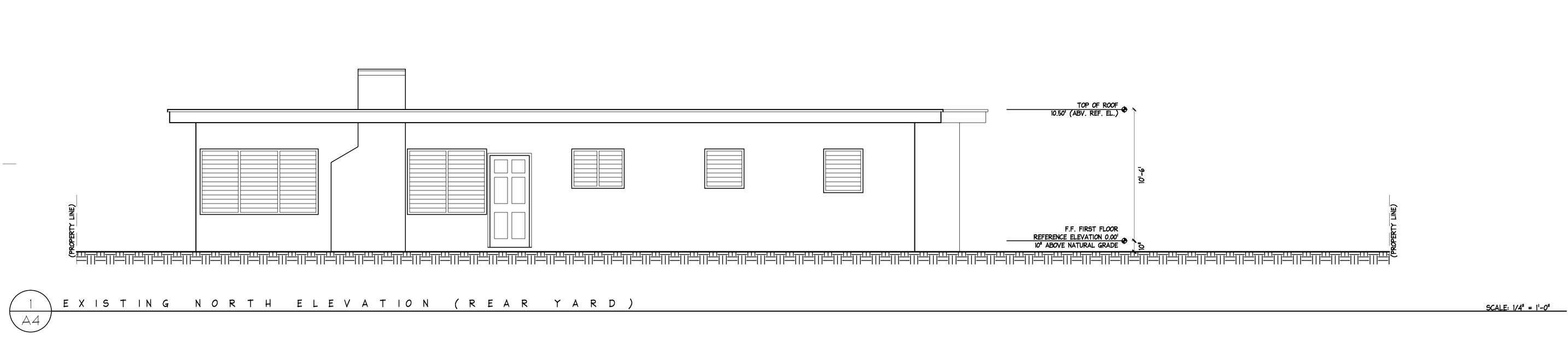
A2

PROPOSED FLOOR PLAN



Florida License AAC002022

Prejects N° ING FLOOR PLAN 1812



410 Angela Street Key West, Florida 33040

0

П

S E

 ∞

410 Angela Street Key West, Florida 33040 Telephone (305) 296-1347 Facsimilie (305) 296-2727 Florida License AAC002022

Bender & Associates

ARCHITECTS

Prejects N° FLOOR PLAN 1812

Date: 05/29/2018

SCALE: 1/4" = 1'-0"

A4

1. ALL EXTERIOR WALLS ARE TO BE STUCCO PAINTED WHITE UNLESS NOTED OTHERWISE.

2. ALL FASCIA AND OTHER MISCELLANEOUS WOOD TRIM IS TO BE PAINTED WHITE.

4. ALL WINDOWS AND DOORS ARE TO BE ALUMINUM WITH ANODIZED ALUMINUM FINISH.

5. EXTERIOR WALLS AND PLANTERS SHOWN WITH BRICK FINISH ARE TO MATCH EXISTING BRICK

GENERAL EXTERIOR ELEVATION NOTES

FINISH (PAINTED).

BRICK VENERS TO MATCH

TO GE REMAIN SMET

TO GE SECRETARY

TO HATCH

TO HATCH

TO GE SECRETARY

TO HATCH

TO HATCH

TO HATCH

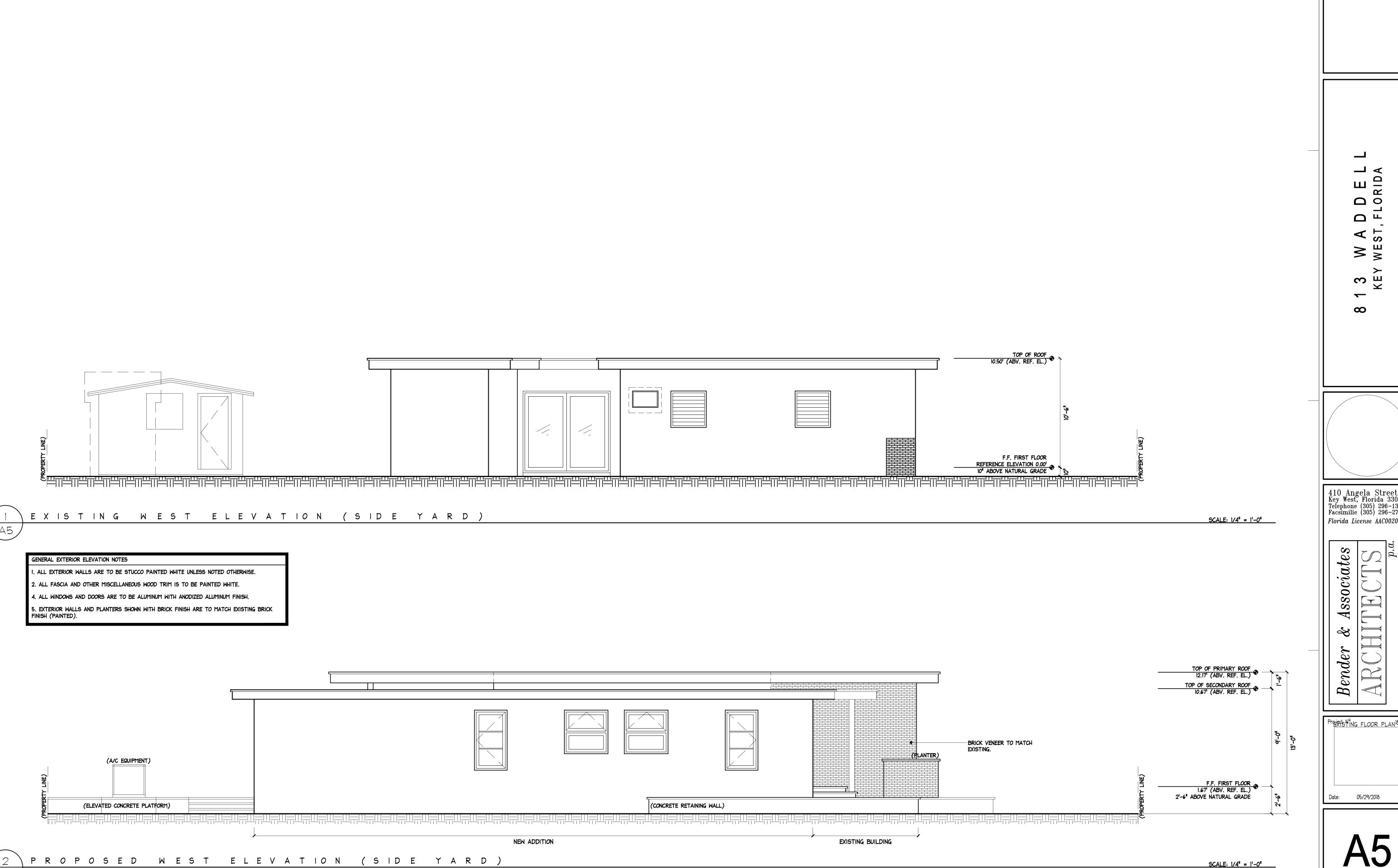
TO GE SECRETARY

TO HATCH

TO HA

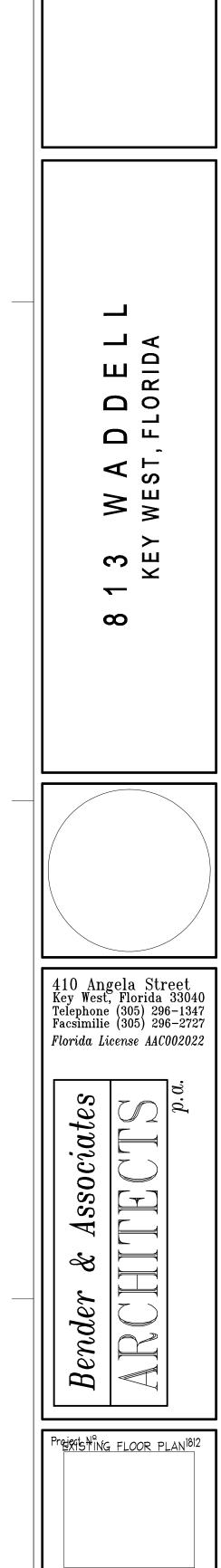
PROPOSED NORTH ELEVATION (REAR YARD)

 $\frac{2}{A4}$



410 Angela Street Key West, Florida 33040 Telephone (305) 296-1347 Facsimilie (305) 296-2727 Florida License AAC002022

Prejects HING FLOOR PLAN 1812



Date: 05/29/2018

TOP OF PRIMARY ROOF
12.17' (ABV. REF. EL.)

F.F. FIRST FLOOR

1.67' (ABV. REF. EL.)

2'-6" ABOVE NATURAL GRADE

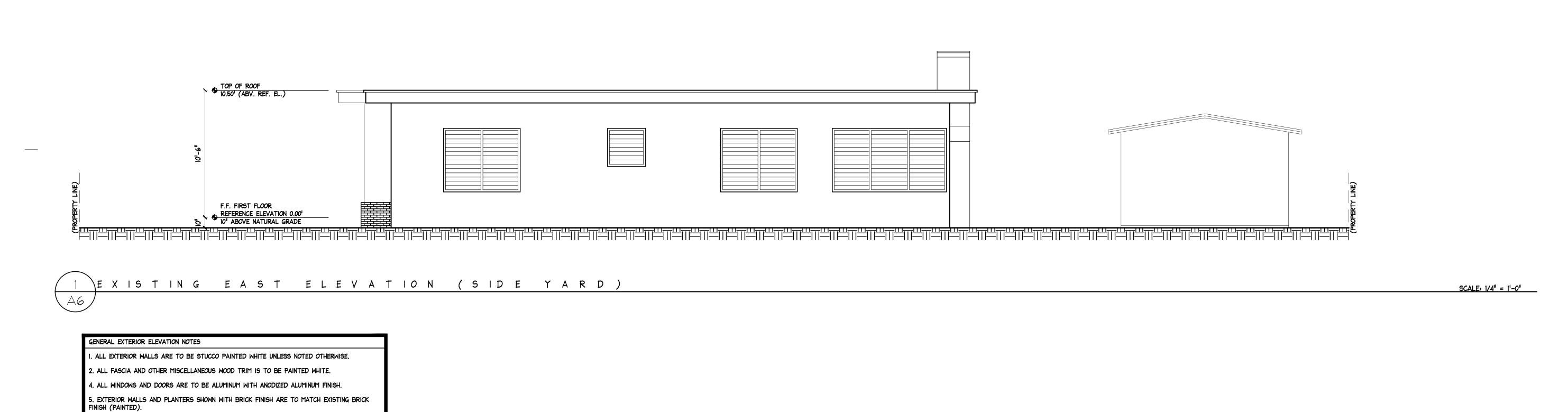
SCALE: 1/4" = 1'-0"

(A/C EQUIPMENT)

(CONCRETE RETAINING WALL)

ROUND METAL COLUMNS
TYP. SEE PLAN.

NEW ADDITION

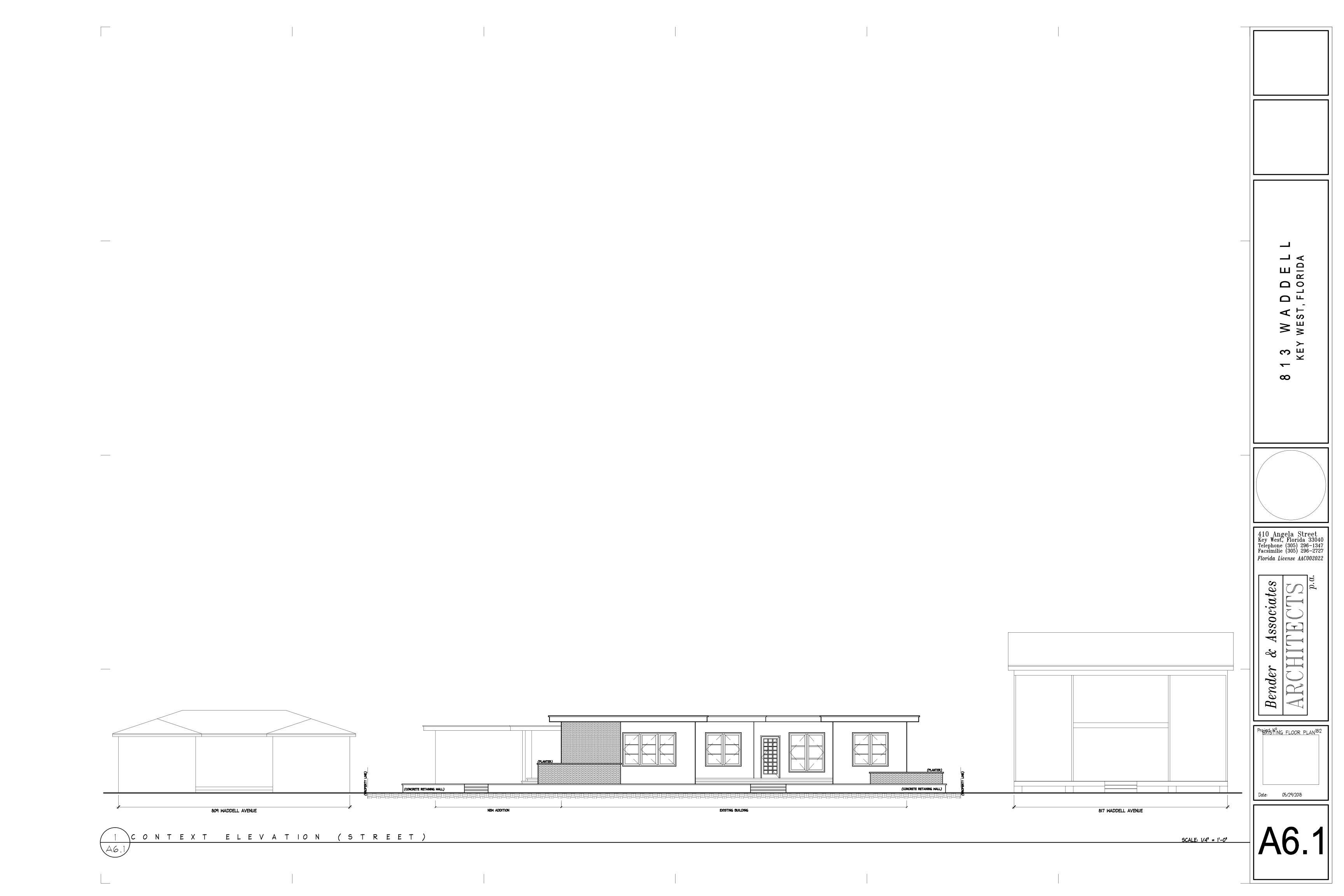


EXISTING BUILDING

(PLANTER)

(CONCRETE RETAINING WALL)

PROPOSED EAST ELEVATION (SIDE YARD)



410 Angela Street Key West, Florida 33040 Telephone (305) 296-1347 Facsimilie (305) 296-2727 Florida License AAC002022

SCALE: N.T.S.

SCALE: N.T.S.

Project № :

05/29/2018

HOTO OF EXISTING NORTH ELEVATION

PHOTO OF EXISTING NORTH ELEVATION

PHOTO OF EXISTING EAST ELEVATION

SCALE: N.T.S.





HOTO OF EXISTING WEST ELEVATION

, ...


Date: 05/29/2018

A8

PHOTO OF ADJACENT PROPERTY TO EAST SCA



1 PHOTO OF ADJACENT PROPERTY TO SOUTH SCALE: N.T.S.



3 P H

PHOTO OF ADJACENT PROPERTY TO WEST

SCALE: N.T.S.

Date: 05/29/2018







INTERIOR WATER DAMAGE

SCALE: N.T.S.

SCALE: N.T.S.

XTERIOR SPALLING



SCALE: N.T.S.





410 Angela Street
Key West, Florida 33040
Telephone (305) 296-1347
Facsimilie (305) 296-2727
Florida License AAC002022

 $\left\| \begin{array}{c|c} \textbf{Bender} & \& \ Assoc \\ \hline \\ A \mathbb{R} \mathbb{C} \mathbb{H} \mathbb{I} \mathbb{E} \mathbb{C} \end{array} \right\|$

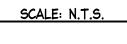
Project Nº : 1812

Date: 05/29/2018

A10

1 PROPOSED SOUTH ELEVATION (STREET ELEVATION)









410 Angela Street
Key West, Florida 33040
Telephone (305) 296-1347
Facsimilie (305) 296-2727
Florida License AAC002022

Project Nº : 1812

Date: 05/29/2018

A11

1 PROPOSED NORTH ELEVATION (REAR YARD)

The Historic Architectural Review Commission will hold a public hearing at 5:30 p.m., March 22, 2016 at Old City Hall, 510 Greene Street, Key West, Florida. The purpose of the hearing will be to consider a request for:

TWO NEW TWO-STORY FRAME SINGLE FAMILY HOMES.

NEW POOLS AND OPEN SIDE CABANAS. FENCES DECKS, AND

SITE IMPROVEMENTS. DEMOLITION OF EXISTING CBS

HOUSE. DEMOLITION OF TWO ACCESSORY STRUCTURES IN

BACK OF PROPERTY.

FOR-#813 WADDELL AVENUE UNITS A & B

Applicant – William Shepler, Architect

Application #H16-01-0008

If you wish to see the application or have any questions, you may visit the Planning Department during regular office hours at 3140 Flagler Avenue, call 305-809-3973 or visit our website at www.citvofkevwest-fl.gov.

THIS NOTICE CAN NOT BE REMOVED FROM THE SITE UNTIL HARC FINAL DETERMINATION

ADA ASSISTANCE: It is the policy of the City of Key West to comply with all requirements of the Americans with Disabilities Act (ADA). Please call the TTY number at 800-955-8771 or 800-955-8770 (Voice) or the ADA Coordinator at 305-809-3731 at least five business days in advance for sign language interpreters, assistive listening devices, or materials in accessible format.

HARC POSTING AFFIDAVIT

STATE OF FLORIDA: COUNTY OF MONROE:
BEFORE ME, the undersigned authority, personally appeared, who, first being duly sworn, on oath, depose and says that the following statements are true and correct to the best of his/her knowledge and belief:
1. That a legal notice for Public Notice of Hearing of the Historic Architectural Review Commission (HARC) was placed on the following address:
The property was posted to notice a public hearing before the Key West Historic Architectural Review Commission to be held on
The legal notice(s) is/are clearly visible from the public street adjacent to the property.
The Certificate of Appropriateness number for this legal notice is $\frac{18-03-0008}{1}$.
2. A photograph of that legal notice posted in the property is attached hereto.
Date: 6.21.18 Address: 410 A16E(A ST. City: 16EST AMM. State, Zip: FC 33040
The forgoing instrument was acknowledged before me on this 21^{21} day of 2018 .
By (Print name of Affiant) Who is personally known to me or has produced as identification and who did take an oath.
Print Name: Aun Lewis AYNLEWIS
Notary Public - State of Florida (seal) My Commission Expires: 5/2/2021 Bonded Thru Troy Fain Inducance 800-385-7019



PROPERTY APPRAISER INFORMATION



Disclaimer

The Monroe County Property Appraiser's office maintains data on property within the County solely for the purpose of fulfilling its responsibility to secure a just valuation for ad valorem tax purposes of all property within the County. The Monroe County Property Appraiser's office cannot guarantee its accuracy for any other purpose. Likewise, data provided regarding one tax year may not be applicable in prior or subsequent years. By requesting such data, you hereby understand and agree that the data is intended for ad valorem tax purposes only and should not be relied on for any other purpose.

By continuing into this site you assert that you have read and agree to the above statement.

Summary

 Parcel ID
 00037540-00000

 Account #
 1038288

 Property ID
 1038288

 Millage Group
 10KW

Location 813 WADDELL Ave, KEY WEST

Address

 Legal
 KW KW INVESTMENT CO SUB PB1-69 LOTS 15 16 SQR 11 TR 17 G50

 Description
 274/75 G46-168/69 ADD WESTERLY 5 FEET OF ALLEY OR2227-231/32

 OR2227-243/244 OR2263-429/433(RES NO 06-183) OR2404-2434/35

OR2445-2036/38 OR2476-1784/85P/R OR2606-2188/92 OR2606-

2199/203 OR2727-1287/88

(Note: Not to be used on legal documents)

Neighborhood 6131

Property Class SINGLE FAMILY RESID (0100)
Subdivision Key West Investment Co's Sub

Sec/Twp/Rng 05/68/25 Affordable No

Housing



Owner

813 WADDELL PROPERTIES LLC 727 Waddell Ave Key West FL 33040

Valuation

	2017	2016	2015	2014
+ Market Improvement Value	\$147,321	\$127,566	\$165,133	\$153,159
+ Market Misc Value	\$6,132	\$6,249	\$5,501	\$5,045
+ Market Land Value	\$731,850	\$822,366	\$768,792	\$557,144
= Just Market Value	\$885,303	\$956,181	\$939,426	\$715,348
= Total Assessed Value	\$885,303	\$956,181	\$746,522	\$678,657
- School Exempt Value	\$O	\$0	\$0	\$0
= School Taxable Value	\$885,303	\$956,181	\$939,426	\$715,348

Land

Land Use	Number of Units	Unit Type	Frontage	Depth
RESIDENTIAL DRY (010D)	10.500.00	Square Foot	105	100

Buildings

Building ID 2951 **Exterior Walls** C.B.S. 1954 Style Year Built **Building Type** S.F.R. - R1/R1 EffectiveYearBuilt 1954 Gross Sq Ft 2327 Foundation CONCRFTR Finished Sq Ft 2207 Roof Type FLAT OR SHED TAR & GRAVEL Roof Coverage Stories 1 Floor CONC ABOVE GRD AVERAGE Flooring Type Condition Perimeter 276 Heating Type NONE with 0% NONE Functional Obs 0 Bedrooms Economic Obs **Full Bathrooms** 2 Depreciation % 57 Interior Walls PLY Half Bathrooms 0 PLYWOOD PANEL 500 Grade Number of Fire PI

Code	Description	Sketch Area	Finished Area	Perimeter
FLA	FLOOR LIV AREA	2,207	2,207	0
OPF	OP PRCH FIN LL	39	0	0
PTO	PATIO	81	0	0
TOTAL		2,327	2,207	0

Yard Items

Description	Year Built	Roll Year	Quantity	Units	Grade
CH LINK FENCE	1964	1965	1	500 SF	1
UTILITY BLDG	1974	1975	1	247 SF	3
LC UTIL BLDG	1979	1980	1	105 SF	4
WALL AIR COND	1979	1980	1	2 UT	2
TILE PATIO	1981	1982	1	94 SF	4
WALL AIR COND	1990	1991	1	1UT	1
FENCES	2013	2014	1	420 SF	2

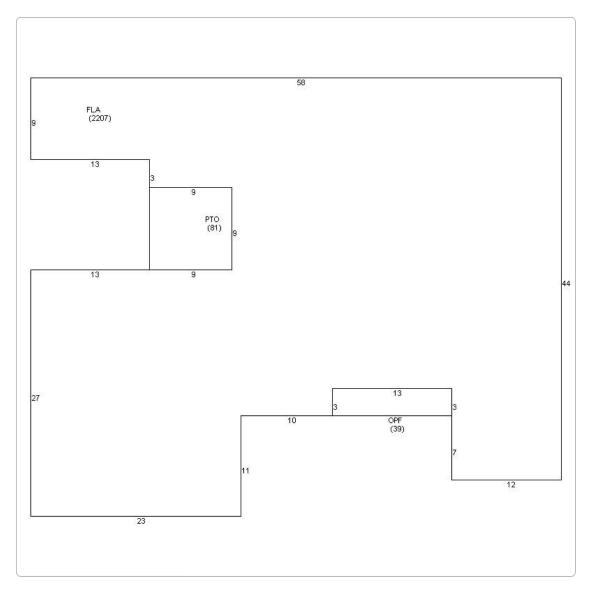
Sales

Sale Date	Sale Price	Instrument	Instrument Number	Deed Book	Deed Page	Sale Qualification	Vacant or Improved
3/3/2015	\$1,175,000	Warranty Deed		2727	1287	02 - Qualified	Improved
12/28/2012	\$406,300	Warranty Deed		2606	2188	98 - Unqualified	Improved
12/28/2012	\$406,300	Warranty Deed		2606	2199	98 - Unqualified	Improved
4/6/2010	\$100	Warranty Deed		2476	1784	19 - Unqualified	Improved
12/30/1996	\$100	Quit Claim Deed		2404	2434	J - Unqualified	Improved
12/30/1996	\$100	Quit Claim Deed		2445	2036	J - Unqualified	Improved

Permits

Number ♦	Date Issued	Date Completed ♦	Amount ♦	Permit Type	Notes ≑
15-0423	2/6/2015	3/29/2016	\$200	Residential	ELECTRICAL DEMOLITION, REMOVE WIRING.
13-0707	2/22/2013	4/8/2014	\$500	Residential	CAPP OFF SEWER LINE IN YARD, CAPP OFF WATER LINE FROM HOME AND INSTALL CONSTRUCTION HOSE BIB
13-0156	2/6/2013	4/8/2014	\$2,000	Residential	105 FT LONG PICKET FENCE 4 FT HIGH W/2 GATES 12 FT WIDE. PAINTED WHITE.
13-0254	1/25/2013	1/25/2013	\$1,000	Residential	AFTER THE FACT: ALL WORK TO BE DONE ON INSIDE. REMOVAL OF ROTTED BASEBOARD, DOORS & FRAMES, SHELVES, CABINETS, SHEETROCK PLYWOOD.
13-0303	1/25/2013	4/8/2014	\$500	Residential	DEMO., ELECTRICAL REMOVING OF INDOOR ELECTRICAL PANEL CLOTH ROMEX CONDUCTORS
9803006	10/2/1998		\$4,000	Residential	STORM DAMAGE
B941171	4/1/1994	12/1/1994	\$7,760		INSTAL ACCORDIAN SHUTTERS

Sketches (click to enlarge)



Photos





Мар



No data available for the following modules: Commercial Buildings, Mobile Home Buildings, Exemptions.

The Monroe County Property Appraiser's office maintains data on property within the County solely for the purpose of fulfilling its responsibility to secure a just valuation for ad valorem tax purposes of all property within the County. The Monroe County Property Appraiser's office cannot guarantee its accuracy for any other purpose. Likewise, data provided regarding one tax year may not be applicable in prior or subsequent years. By requesting such data, you hereby understand and agree that the

Last Data Upload: 6/20/2018 12:56:13 PM

Developed by