

Historic Architectural Review Commission Staff Report for Item 4

To: Chairman Bryan Green and Historic Architectural Review

Commission Members

From: Enid Torregrosa, MSHP

Historic Preservation Planner

Meeting Date: August 28, 2018

Applicant: Glenn Anderson, Owner, and Designer

Application Number: H18-03-0020

Address: #522 Simonton Street

Description of Work:

Demolition of one outer wall on rearmost one-story, demolition of one upstairs wall and partial demolition of roof on second floor rear structure. Demolition of one-story rear portion of the house and partial demolition of rear wall of main house.

Site Facts:

The main house located in the site is a contributing resource to the historic district. The two-story frame vernacular structure was build circa 1860. The unique and historic main house is comprised of two two-story attached houses and two one-story bump outs at the rear of each house. The main house has been abandoned and neglected for decades. A non-historic rear pergola is located at the rear yard. The rear of the house is visible as it faces Bahama Street; for decades, the lot abutting the rear yard is a parking lot.

Due to the severe state of decay and neglect, staff approved a Certificate of Appropriateness for the following maintenance work:

- 1. Window and shutters repairs and painting
- 2. Siding repair and painting
- 3. Repairs and stabilization to the left side porch. All new materials to match existing in size and profile.
- 4. Stabilization of right front porch with no reconstruction.
- 5. Installation of temporary gutter at top of the right side front porch.

In addition, the Commission approved the construction of a new one-story accessory structure at the rear yard during the April 24, 2018. In the last two meetings where the project has been presented, the Commission motioned to postpone the review of proposed plans for a rear addition, demolitions, and rear deck.

Staff has included as part of this report an overlay of the current survey provided by the applicant and the 1962 Sanborn map. We are also including aerial photographs of the house for better understanding of the building and roof forms, which are distinctive to the house.

Ordinance Cited on Review:

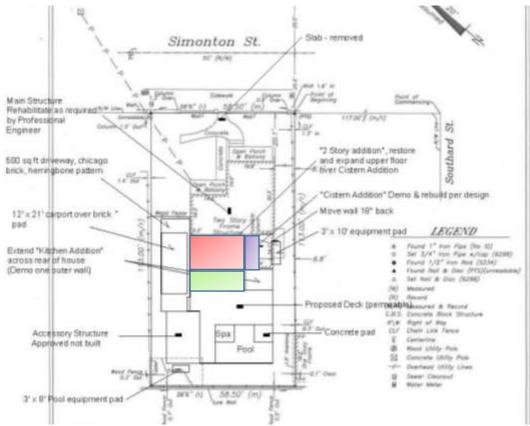
• Section 102-217 (3), demolition for contributing and historic structures of the Land Development Regulations.

Staff Analysis


The revised plan proposes the demolition of an existing rear one-story bump out structure located on the southwest corner of the house. By doing this, the new design includes the reconstruction of the structure, 18" setback from the current south elevation. The one-story structure will have a new second-story addition that will cover approximately 73.5 square feet or 47% of the structure. The revised design also proposes the demolition of a two-story south wall at the rear of the house in order to accommodate an open kitchen and living area on the first floor and the master bedroom on the second floor. According to the plans, the portions of the rear two-story shed roof are proposed to be demolished in order to accommodate a new shed roof.

The following depicts the 1962 Sanborn map and the proposed alterations with a color-coded key:

2-story addit	ion-restore and expand upper floor over pre 1962 Sanborn map Cistern
Addition-	
Kitchen add	ition – increase towards southwest-
Cistorn addi	tion – move wall 18" back-
Cisterii addi	uon – move wan 18 back-



Proposed Plan



Portion not included in the 1962 Sanborn map

The Land Development Regulations defines a historic building as "any building or structure which, in whole or in any structural part, was built 50 or more years prior to the current date, and which is located in the historic zoning districts of the city or has been designated as a historic building and/or structure."

The Land Development Regulations defines demolition as "the act or process of wrecking, destroying, moving or removing any building or structure, or any exterior or structural part thereof."

According to the Sanborn maps and aerial photographs it is evident that the two-story rear bump out and the westernmost one-story structure covered with a shed roof have been standing in the site for 50 years or more. The westernmost rear structure is depicted in the 1962 Sanborn map as an open porch. Also in the 1962 Sanborn map the one-story southernmost rear structure is depicted and is almost half or the width of what is currently on the site. Still, a cistern is shown on the location as the current structure is and it has been scratched-out from the Sanborn map drawing, making it questionable if the shed portion was expanded over the cistern as an enclosed structure. A cistern is still in the same location as the Sanborn map shows it. Aerial photographs depict a roofline on that portion of the site, even though heavy vegetation covered the area.

Based on all the information gathered and reviewed it is staff's opinion that the two-story rear bump out and the two one-story rear bump outs are historic. The building forms of the two-story and one-story northwest rear bump outs are evident in photographs dated 50 or more years old. The angle of all photographs reviewed makes it hard to see the one-story shed bump out rear structure located in the southern west portion of the house. The 1962 Sanborn maps depicts a one-story structure on the location that is half of the width of what stands today, but is not clear, due to the scratch on, if the structure extends over the cistern and a cistern is still located on the same spot where the maps depicts it. As a conservative measurement staff is reviewing also the rear one-story shed portion of the house located at the southwest corner as historic. According to the Lands Development Regulations, the project proposes partial demolition, complete demolition or complete demolition and reconstruction in several architectural elements of the rear portions of three historic portions of the house.

It is staff's opinion that the base of the review of the demolition request be on the criteria under Chapter 102 Section 218 of the LDR's. The criteria state the following:

- (a) The historic architectural review commission shall issue a certificate of appropriateness for an application for demolition:
 - (1) If the subject of the application is a contributing or historic building or structure, then it should not be demolished unless its condition is irrevocably compromised by extreme deterioration or it does not meet any of the criteria of section 102-125(1) through (9).

There is evidence that the portions of the walls on the rear of the house are compromised by extreme deterioration. The revised plans proposes reconstruction and or preservation of the three dimensional envelope with the exception of 73.5 square feet of a second story addition at the rear of the house.

The following is the criteria of section 102-125:

1 Embodies no distinctive characteristics of a type, period, or method of construction of aesthetic or historic significance in the city and is not a significant and distinguishable building entity whose components may lack individual distinction;

Staff opines that the structures in question have distinctive characteristics of a type and period, and are significant to the overall historic character of the building. Still the proposed amount of demolition is minimal and the proposed new second floor addition will not have an adverse effect in the historic fabric

2 Is not specifically associated with events that have made a significant contribution to local, state, or national history;

It is staff understanding that no significant events have ever happened in the structure that may have contributed to local, state, or national history.

Has no significant character, interest, or value as part of the development, heritage, or cultural characteristics of the city, state or nation, and is not associated with the life of a person significant in the past;

Although the building adds character and value to the site, the request demolition will minimally affect the form of the structure at its rear elevation. The proposed design includes a similar new shed roof that will have the same pitch of the existing one.

4 Is not the site of a historic event with a significant effect upon society;

Staff has no information to support this.

5 Does not exemplify the cultural, political, economic, social, or historic heritage of the city;

The structures in question are an example of the historic heritage of the city; this house not experience any exterior changes in decades and it is a great example of its kind.

6 Does not portray the environment in an era of history characterized by a distinctive architectural style;

The structures in question are an example of a distinctive architectural forms. These structures have acquired historic significance by their own. The proposed demolition and new addition will maintain the overall form of the rear elevation.

7 If a part of or related to a square, park, or other distinctive area, nevertheless should not be developed or preserved according to a plan based on the area's historic, cultural, natural, or architectural motif;

The structures in question are not part of a park or square in the city.

8 Does not have a unique location or singular physical characteristic which represents an established and familiar visual feature of its neighborhood or of the city, and does not exemplify the best remaining architectural type in a neighborhood; and

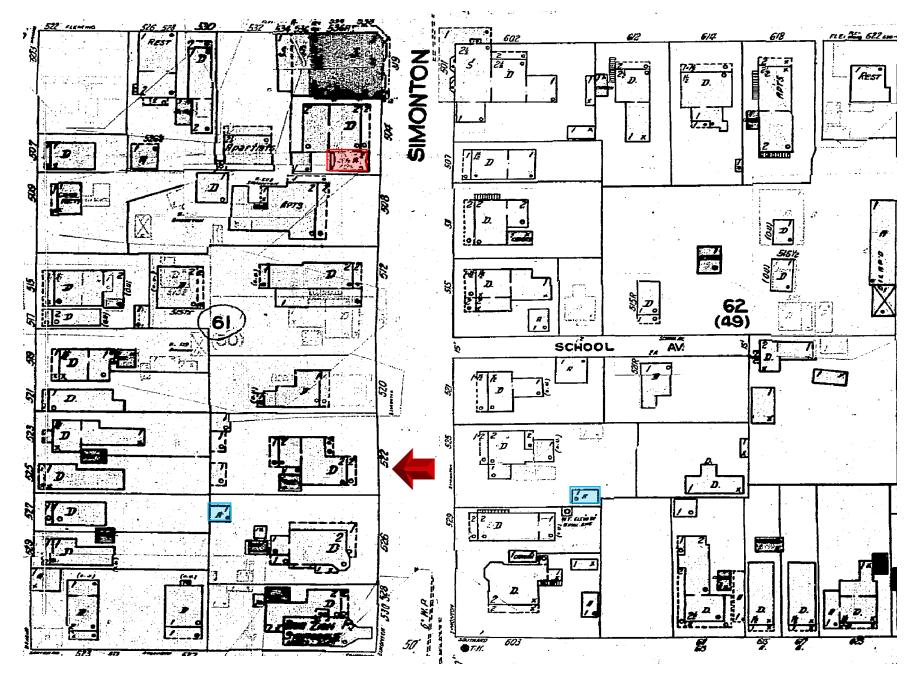
The building has three elevations that are exposed; the front façade, the north elevation, and the rear elevation, which faces Bahama Street. As expressed before, the building and roof forms have not changed in decades.

9 Has not yielded, and is not likely to yield, information important in history.

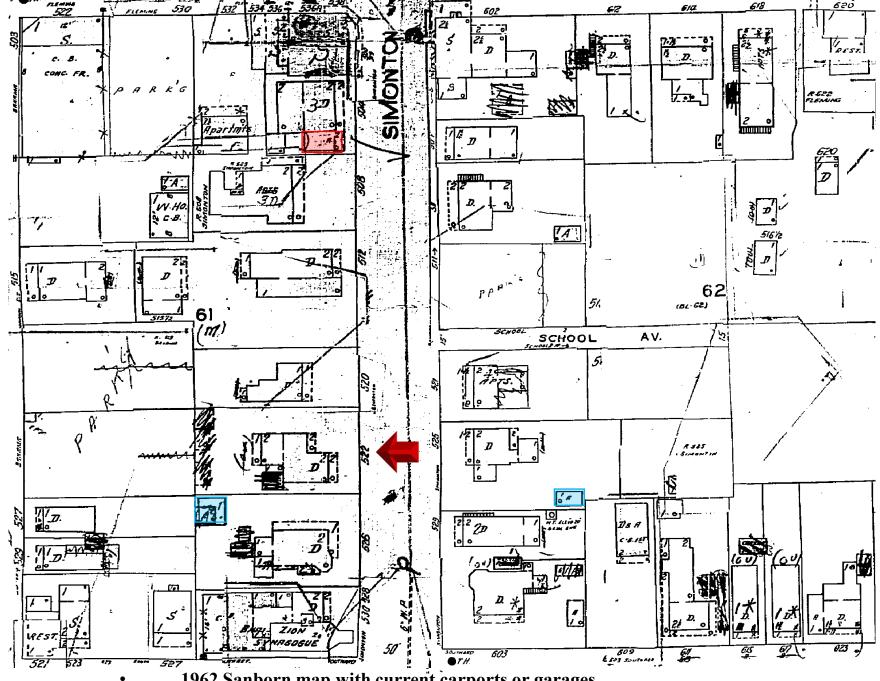
The structures in question yield important information in history, as the architectural form of the building and roof lines have not changed. These elements are significant and character defining features to the house.

It is staff's opinion that the request meets the cited guidelines and recommends to the Commission the consideration of demolition. The applicant reviewed the plans based on the recommendations given by the commissioners during the June meeting.

If the Commission finds that the design submitted as part of this requested demolition is appropriate to the site, and finds the demolition in compliance with the LDR's regulations, this will be the first of two required readings.

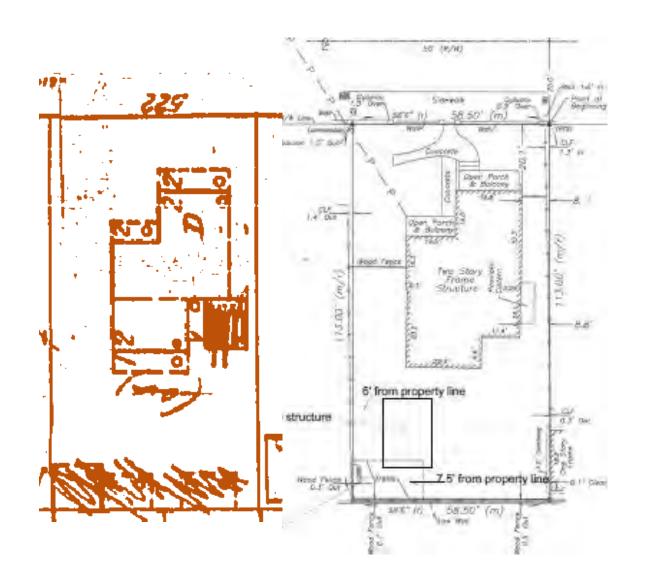


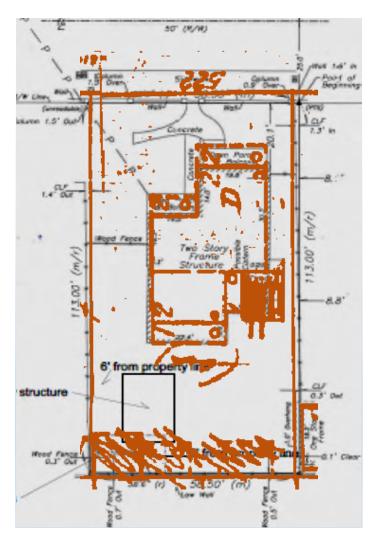
• 1948 Sanborn map with current carports or garages.



1962 Sanborn map with current carports or garages.

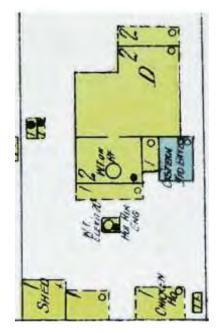
1962 Sanborn Map and Current Survey







Aerial photograph in the 1920s. Monroe County Library.



1912 Sanborn map



May 20, 1950. Monroe County Library.



APPLICATION

HARC MAJOR PROJECTS CERTIFICATE OF APPROPRIATENESS

\$400 NON-REFUNDABLE BASE APPLICATION FEE - OTHER FEES MAY BE APPLICABLE



City of Key West

1300 WHITE STREET KEY WEST, FLORIDA 33040

HARC COA # 418-03 000 20	REVISION #	TIZOUS
FLOOD ZONE	ZONING DISTRICT	BLDG PERMIT #

A PRE-APPLICATION MEETING WITH HARC STAFF IS REQUIRED PRIOR TO SUBMITTAL

ADDRESS OF PR	ROPOSED PROJECT:	522 Simonton St.			
NAME ON DEED:		Glenn R Anderson	PHONE NUMBER 571-2	PHONE NUMBER 571-213-1760	
OWNER'S MAILI	12 1 1 1 1 1 1 1 1 1 1 1 1 1 1 1 1 1 1	522 Simonton St.		erson82@yahoo.com	
APPLICANT NAM	An ol	Glenn R Anderson	PHONE NUMBER		
APPLICANT'S AD	DDRESS:	522 Simonton St.	EMAIL		
APPLICANT'S SIG	GNATURE:	ARC		DATE 7/30/18	
PERFORMANCE OF THE APPLICANT FUI CONTEMPLATED BY EXCEEDING THE SO WORK AND THE SUI PROJECT INCLUIPROJECT INVOLVEN	837.06: WHOEVER KNOWIN HIS OR HER OFFICIAL DUT RTHER HEREBY ACKNOWL THE APPLICANT AND THE COPE OF THE DESCRIPTION BMITTED PLANS, THE AFON DES: REPLACEMENT VES A CONTRIBUTING	GES TO AN APPROVED CERTIFICATE OF GLY MAKES A FALSE STATEMENT IN WRITIN BY SHALL BE GUILTY OF A MISDEMEANOR OF EDGES THAT THE SCOPE OF WORK AS DESCRIPTION OF WORK, AS DESCRIBED HEREIN, AND IF TREMENTIONED DESCRIPTION OF WORK SHALL OF WINDOWS RELOCATION OF STRUCTURE: YES X NO	G AND WITH THE INTENT TO MISLEAD A PUTTHE SECOND DEGREE PUNISHABLE PER SECRIBED IN THE APPLICATION SHALL BE THE SETHAT SHOULD FURTHER ACTION BE TAKETHERE IS CONFLICTING INFORMATION BET ALL BE CONTROLLING. FA STRUCTURE ELEVATION INVOLVES A HISTORIC STRUCTURE	JBLIC SERVANT IN THE SECTION 775.082 OR 775.083. E SCOPE OF WORK THAT IS SEN BY THE CITY FOR TWEEN THE DESCRIPTION OF	
		PTION INCLUDING MATERIALS, HEIGHT			
GENERAL:		ON AS REQUIRED BY PROF			
		D REAR STRUCTURES INC			
	2-STORY ADDI	Extending 1-STORY ADDITI	ON across rear of house, E	XPANSION OF	
	OF DECK, POO	FION approximately 5 feet ACL, Carport AND EQUIPMENT	PADS DEMOLITION OF	one OUTER	
	WALL ON REAF	R-MOST 1 STORY ADDITION	N. DEMOLITION OF ONE I	IPSTAIRS WALL	
MAIN BUILDING:	and partial demo	of roof ON 2 STORY ADDIT	ION, DEMOLITION OF 1-5	STORY ADDITION	
	and partial demo	of rear wall of main house.			
	0/000/19/19/19	A. C			
EMOLITION (PLE	EASE FILL OUT AND AT	TACH DEMOLITION APPENDIX):			

APPLICATIONS MUST BE SUBMITTED IN PERSON WITH HARD COPIES BY 3PM ON THE SCHEDULED DEADLINE *PLEASE SEND AN ELECTRONIC COPY OF ALL DOCUMENTS TO HARC@CITYOFKEYWEST-FL.GOV

ACCESSORY STRUCTURE(S):			
PAVERS:			FENCES:	
DECKS: 290 sq ft woo	od deck		PAINTING: White trim and siding. Shutte will be gray (matching existing)	
SITE (INCLUDING GRADING, FILL, TREES, ETC):			POOLS (INCLUDING EQUIPMENT):	
ACCESSORY EQUIPMENT (C		1.1	OTHER:	
AC units, water h mount gas tank (installed by Subu	to be permitted	and		
OFFICIAL USE ONLY:		HARC COI	MMISSION REVIEW E	EXPIRES ON:
EETING DATE: 05/23/2018	APPROVED _	NOT APPRO\	/EDDEFERRED FOR FUTURE CONSIDERATION	INITIAL A
EETING DATE:	APPROVED _	NOT APPROV	/EDDEFERRED FOR FUTURE CONSIDERATION	INIT
EASONS OR CONDITIONS:	APPROVED _	NOT APPROV	/EDDEFERRED FOR FUTURE CONSIDERATION	INITIAL:
TAFF DEVIEW COMMENTS:				
Main houses o	me histed	as 9	contributing resource. 6 15 for Rehabilitation. Ord who buting studences SECOND READING FOR DEMO:	wideline
de movition	nons, de	eks, so	15 por Rehabilitation. Ord	inance \$
RST READING FOR DEMO:	14.016	100	SECOND READING FOR DEMO:	
ARC STAFF SIGNATURE AND DATE	E:		HARC CHAIRPERSON SIGNATURE AND DATE:	

THIS APPLICATION MAY BE REVIEWED BY PLANNING DEPARTMENT STAFF.

HARC Certificate of Appropriateness: Demolition Appendix



HARC COA #	INITIAL & DATE
18.03.0020	
ZONING DISTRICT	BLDG PERMIT #

ADDRESS OF PROPOSED PROJECT:

522 Simonton St.

PROPERTY OWNER'S NAME:

Glenn R Anderson

APPLICANT NAME:

Glenn R Anderson

I hereby certify I am the owner of record and that the work shall conform to all applicable laws of this jurisdiction. By receiving a Certificate of Appropriateness, I realize that this project will require a Building Permit approval PRIOR to proceeding with the work outlined above and that a final inspection is required under this application. I also understand that any changes to an approved Certificate of Appropriateness must be submitted for review.

PROPERTY OWNER'S SIGNATURE

6/7/2018 Glenn R Anderson

DATE AND PRINT NAME

DETAILED PROJECT DESCRIPTION OF DEMOLITION

Demo of 1-story non-historic "Cistern Addition" (two outer walls, floor & roof) at rear of home.

Demo of three outer walls of 1-story non-historic "Kitchen Addition" at rear of home.

Demo of one upper, side facing, wall of historic "2-story" addition at rear of home.

CRITERIA FOR DEMOLITION OF CONTRIBUTING OR HISTORIC STRUCTURES:

Before any Certificate of Appropriateness may be issued for a demolition request, the Historic Architectural Review Commission must find that the following requirements are met (please review and comment on each criterion that applies);

- (1) If the subject of the application is a contributing or historic building or structure, then it should not be demolished unless its condition is irrevocably compromised by extreme deterioration or it does not meet any of the following criteria:
 - (a) The existing condition of the building or structure is irrevocably compromised by extreme deterioration.

The 2-story addition (as are the other two) is irrevocably compromised by extreme deterioration. We will need to rebuild the 2-story addition, as is typical of structures in this condition, and are asking to remove the one upstairs side-facing wall.

- (2) Or explain how the building or structure meets the criteria below:
 - (a) Embodies no distinctive characteristics of a type, period, or method of construction of aesthetic or historic significance in the city and is not a significant and distinguishable building entity whose components may lack individual distinction.

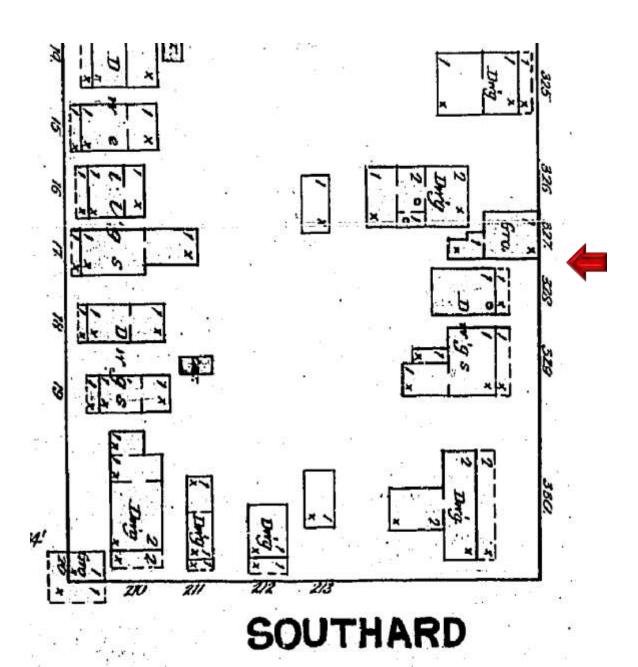
The 2 story addition is a shed style structure (as are the other two) of substandard construction. This style is not one of the styles mentioned in the guidelines. Nor are there any distinguishable characteristics on the addition that add the slightest distinction to the house. The siding on the 2 story addition as been changed since 1965 and, in general, the poor quality of construction of these shed style additions detract from the house.

Page 1 of 3

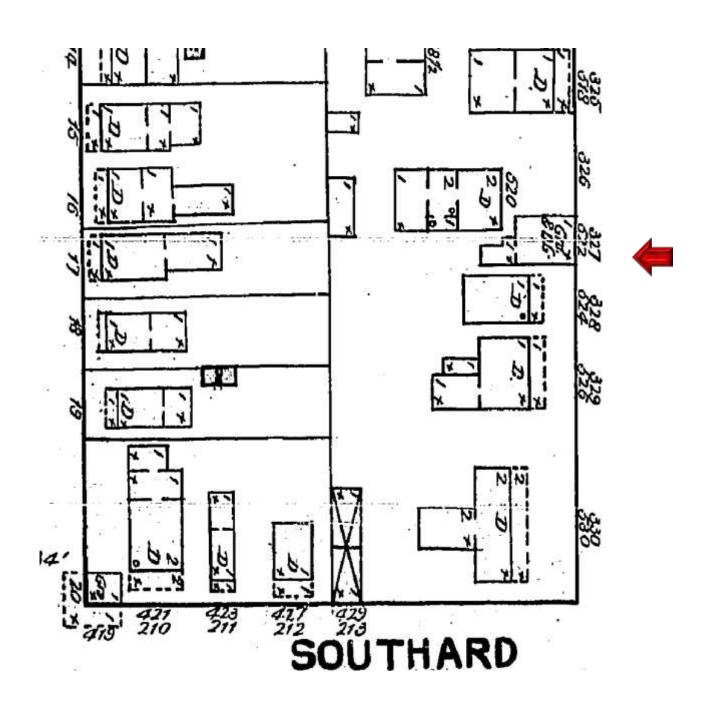
(b) Is not specifically associated with events that have made a significant contribution to local, state, or national history.
None what so ever.
(c) Has no significant character, interest, or value as part fo the development, heritage, or cultural characteristics of the city state or nation, and is not associated with the life of a person significant in the past.
None what so ever.
(d) la not the site of a historia quant with similificant effect upon positiv
(d) Is not the site of a historic event with significant effect upon society. None what so ever.
(e) Does not exemplify the cultural, political, economic, social, or historic heritage of the city.
None what so ever.
(f) Does not portray the environment in an era of history characterized by a distinctive architectural style.
None what so ever.
(g) If a part of or related to a square, park, or other distinctive area, nevertheless should not be developed or preserved according to a plan based on the area's historic, cultural, natural, or architectural motif.
N/A. (No.)
(h) Does not have a unique location or singular physical characteristic which represents an established and familiar visual

No. The side facing wall is in poor condition even though it was re-sided after
1965 (and thus possesses no exterior historic attributes.)
(i) Has not yielded, and is not likely to yield, information important in history. No.
CRITERIA FOR DEMOLITION OF NON-CONTRIBUTING OR NON-HISTORIC STRUCTURES:
ne following criteria will also be reviewed by the Historic Architectural Review Commission for proposed demolitions. The commission shall not issue a Certificate of Appropriateness that would result in the following conditions (please review and omment on each criterion that applies);
Removing buildings or structures that are important in defining the overall historic character of a district or neighborhood so that the aracter is diminished.
The one historic wall is an upstairs side facing wall. The neighborhood will not be diminished or destroyed with the removal of this wall.
Removing historic buildings or structures and thus destroying the historic relationship between buildings or structures and open space.
Mass, scale, open space nor relationships are not changing with the demo of
the one upstairs side facing wall.
Removing an historic building or structure in a complex; or removing a building facade; or removing a significant later addition that is
portant in defining the historic character of a site or the surrounding district or neighborhood. Not applicable. We are requesting to demo a side facing wall at the rear of the
house not a building or facade.
Removing buildings or structures that would otherwise qualify as contributing.
Only removing a wall not a building or structure.
The state of the s

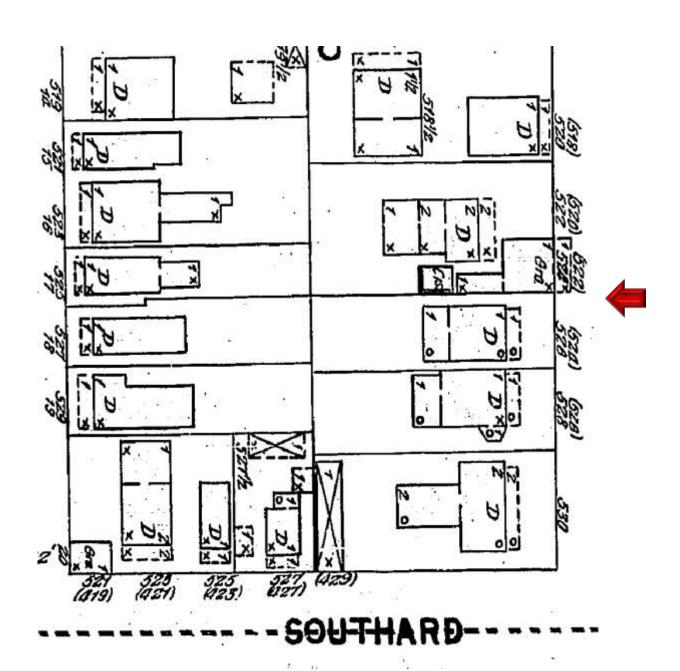
Nothing in this application is intended to alter the authority of the Building Official to condemn for demolition dangerous buildings,



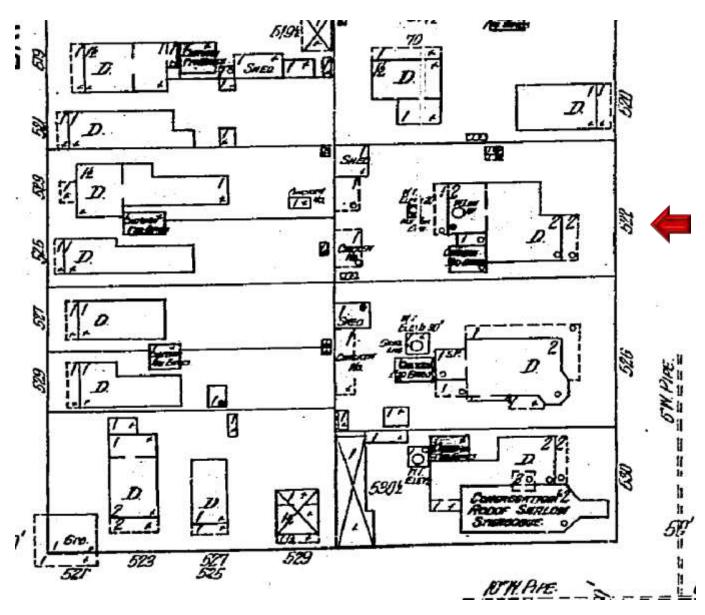
Sanborn Map 1889



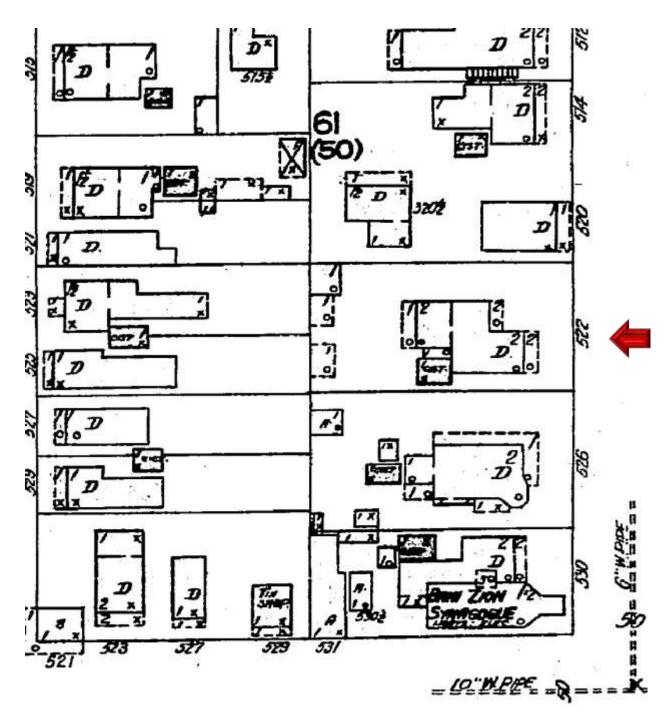
Sanborn Map 1892



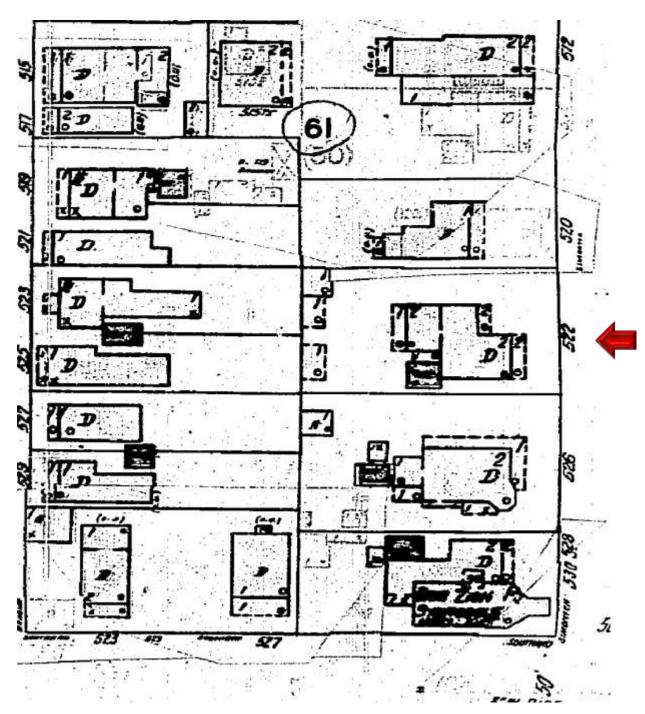
Sanborn Map 1899



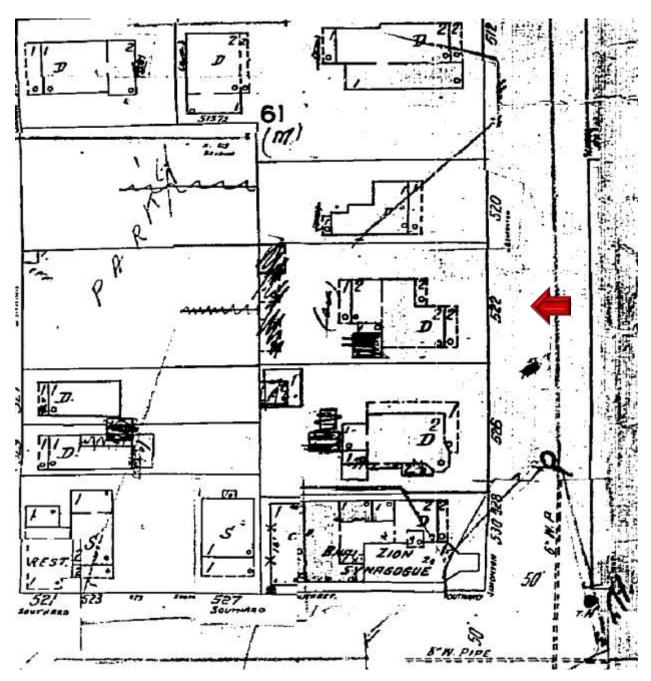
Sanborn Map 1912



Sanborn Map 1926



Sanborn Map 1948



Sanborn Map 1962

PROJECT PHOTOS



522 Simonton Street ca. 1965. Monroe County Library.















































































REVISED DESIGN

Address: 522 Simonton St. Key West FI 33040 Owner: Glenn R Anderson 305-922-2480

General Contractor/Builder: Kevin McChesney 305-304-6786

Parcel ID: 00009320-000000

Legal address:

KW PT LOT 1 SQR 50 G26-267 COUNTY JUDGES SERIES 3-M9 COUNTY JUDGES DOCKET 1-73-242 OR2097-797/798L/E OR2756-501LET/ADM

Flood Zone: X, Lowest adjacent grade elevation 12.4', Top of bottom floor 14.8'

All Elevations Based on NGVD1929 Datum

Zoning: Historic Neighborhood Commercial (HNC-1)

HARC: Yes

Project Description: Rehabilitation of main and attached rear structures including: general rehabilitation of structures, Extension of 1 story addition across rear of house, expansion of 2 story addition across rear of house. Addition of deck, carport, pool and equipment pads.

Coverage calculations:

Lot: 6610 s/f, Coverage limits Structure: 50% (3310 s/f) & Impervious: 60% (3966 s/f)

Existing & Approved Structure (house & assessory structure): 31.8% (2104 s/f) & Impervious: (+front walk) - 33.3% (2204 s/f)

Planned addition coverage change Structure (addition & carport): +372 sq ft. Impervious (+Pool, pads, carport pad -less carport): +750 s/f

New coverage calculations: Structure: 37.4% (2476 s/f) & Impervious: 48.8% (3226 s/f)

Rear yard (lot width x setback): $58.5' \times 15' = 877.5 \text{ sq ft}$

Maximum permitted coverage of rear yard =30% (263.3 sq ft) (includes structures, equipment pad but not pool or permeable decks)

Proposed rear yard coverage = Current: 120 sq ft. (13.7%), new: 144 sq ft (16.4%)

Mimimum Required Open Space = 35% (2313.5 sq ft)

Proposed open space (Lot - impervious - deck) = 44% (2914 sq ft)

Setbacks: Front yard - 5', Side 5', Rear - 5', Rear (attached structures) - 15'

General Engineering Notes:

- 1. All work shall comply with applicable codes.
- 2. This design is based on the 6th Edition (2017) Florida Building Code.
- 3. The Builder shall follow the manufacture specifications and recommendations when selecting the correct connector for the environment and wood type.
- 4. The Builder using these plans shall be responsible for the means, methods, techniques, sequences, procedures and all safety aspects of contruction.
- 5. The Builder shall check and verify all dimensions and elevations.
- 6. Existing underground utilities are not shown and Builder shall contact all utility companies prior to any excavation. Builder shall protect all utilities and shall be responsible for any damages at his
- 7. All lumber for structural members shall be pressure treated Southern Pine.
- 8. Exterior wall windows and doors must be certified and/or listed by an independent laboratory to be structurally capable of resisting a 180 mph wind load as determined by ASCE Standard 7-10 Minimum Design Loads for Building and Other Structures.
- 9. Connections: all connections and connectors for this project have been specified in this design and cannot be changed or substituted without written permission from the engineer of record. Connectors shall be installed as recommended and specified by the manufacturer.
- 10. Concrete shall be a mix designed by a recognized testing lab to achieve a strength of 4000 psi at 28 days with a plastic and workable mix. Concrete to be mixed, placed and cured according to ACI standards and specifications.
- 11. Reinforcing steel shall be ASTM A 615 Grade 60 deformed bars of new billet steel free from oil, scale and loose rust and placed in accordance with ACI standards and specifications.
- 12 Soil supporting concrete slabs on grade shall be compacted to a density of not less than 95 percent of the maximum density as determined by the Standard Proctor Method.

Boundary Survey Map of part of Lot 1, Square 50, Island of Key West Slab - removed Simonton St. 50' (R/W) Main Structure 58'6" (r) Rehabilitate as required R/W Line 117.00' (m/r) by Professional Engineer "2 Story addition", restore 500 sq ft driveway, chicago and expand upper floor over Cistern Addition brick, herringbone pattern "Cistern Addition" Demo & rebuild per design Move wall 18" back Wood Fence 12' x 21' carport over brick Two Story pad 3' x 10' equipment pad LEGEND Found 1" Iron Pipe (No ID) Extend "Kitchen Addition" Set 3/4" Iron Pipe w/cap (6298) across rear of house Found 1/2" Iron Rod (5234) (Demo one buter wall) Found Nail & Disc (PTS)(unreadable) Set Nail & Disc (6298) 11/27.4 Measured Proposed Deck (permeable) easured & Record C.B.S. Concrete Block Structure Right of Way o.3' out Concrete pad Chain Link Fence Accessory Structure Spa Centerline Approved not built Wood Utility Pole Pool Concrete Utility Pole Overhead Utility Lines Sewer Cleanout Water Meter 58.50' (m) 3' x 8' Pool equipment pad The legal description shown hereon was furnished by the client or their agent.
 This survey does not determine or imply ownership.
 Underground foundations and utilities were not located. 3. All angles are 90° (Measured & Record) unless otherwise noted. Street address: 522 Simonton Street, Key West, FL. This survey is not valid without the signature and the original raised seal of a Florida licensed surveyor and mapper. Lands shown hereon were not abstracted for rights-of-way, easements, ownership, or other instruments of record. North Arrow is assumed and based on the legal description. 8. Date of field work: January 5, 2018 Ownership of fences is undeterminable, unless otherwise noted. 10. Adjoiners are not furnished. BOUNDARY SURVEY OF: Pt. of Lot 1 in Square 50, according to Whitehead's map of Key West, situated in the City of Key West, County of Monroe and State of Florida: COMMENCING at a point on Simonton St. distant 117 ft. from the corner of Simonton and Southard Sts., and running thence along Simonton St. in a N.W. Ty direction 58 ft. and 6 inches; thence at right angles in a S.W. Ty direction 113 ft; thence at right angles in a S.E.'ly direction 58 ft. and 6 inches; thence at right angles in a N.E.'ly direction 113 ft. to the point of beginning on Simonton St. BOUNDARY SURVEY FOR: Glenn R. Anderson and Catherine M. Anderson; Robert Framarin; Spottswood Spottswood & Sterling, PLLC; Chicago Title Insurance Company; I HEREBY CERTIFY that this survey was made under my responsible charge and meets the Standard of Practice as set forth by the Florida Board of Professional Surveyors & Mappers in Chapter 5J-17, Florida Administrative Code, pursuant to Section 472.027, Florida Statutes J. LYNN O'FLYNN, Inc. J. LYNN O'FLYNN. THIS SURVEY Professional Surveyor & Mapper IS NOT J. Lynn GFlynn, PSM ASSIGNABLE Florida Reg. #6298 3430 Duck Ave., Key West, FL 33040 (305) 296-7422 FAX (305) 296-2244

January 9, 2018

Cover & Survey

Survey ಶ

stru St. abilitation of rear s 522 Simonton (

正 Owner: Glenn R Anderson 522 Simonton St Key West F Tel: 305-922-2480 Contractor: Keven McChesne Tel: 305-304-6786

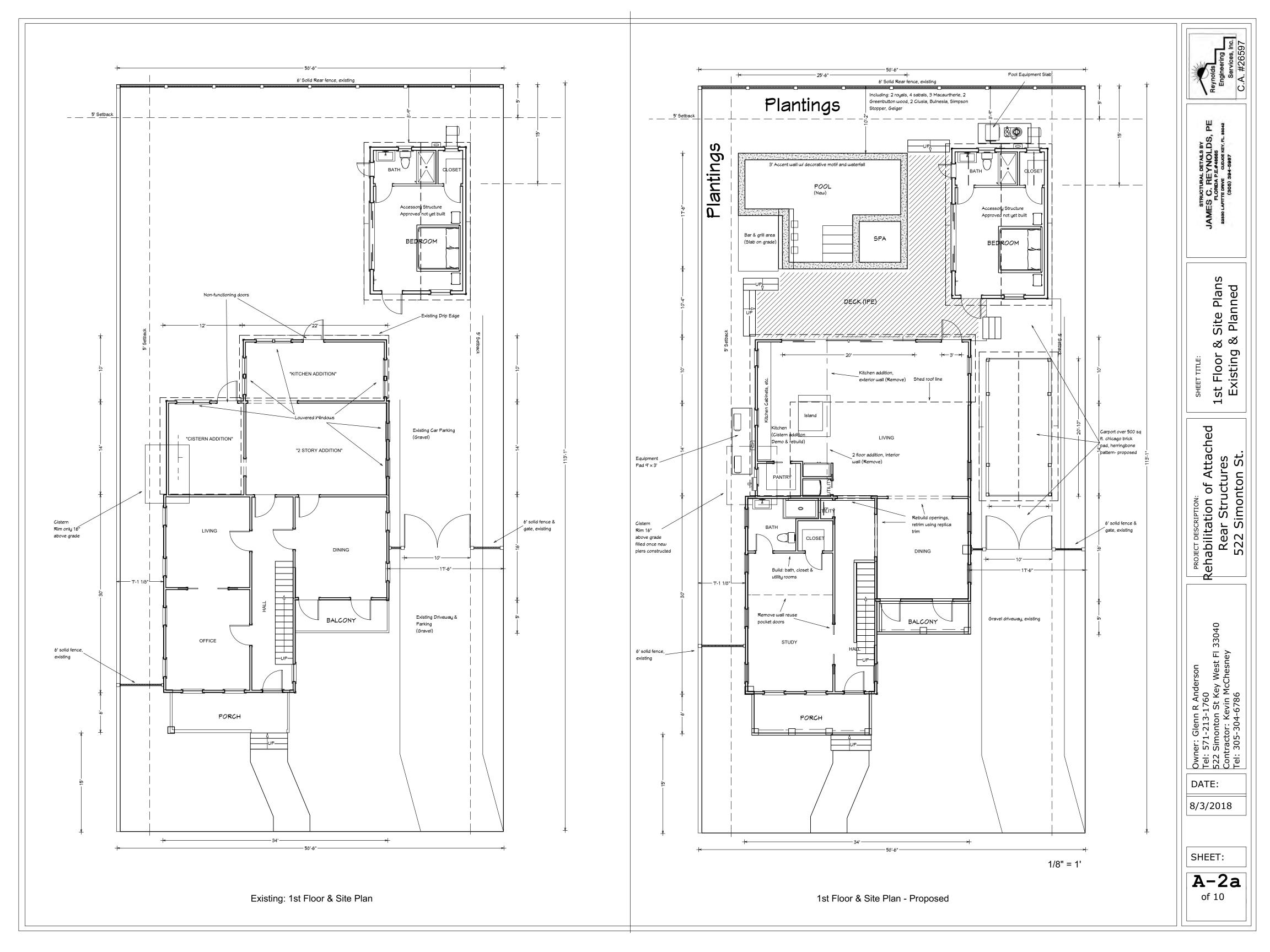
Reh

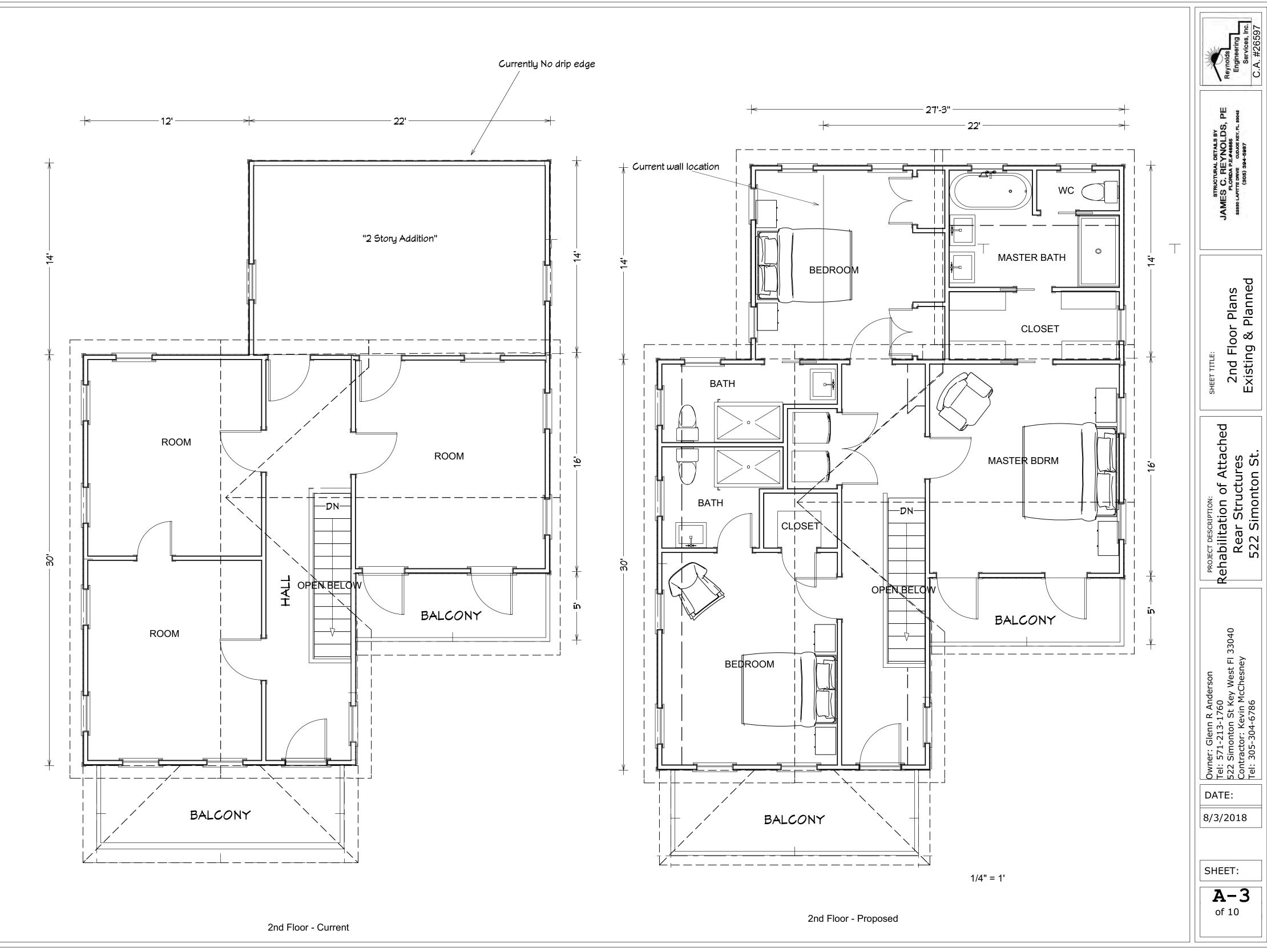
DATE:

7/31/2018

SHEET:

A-1of 10





Siding: 1 x 6 Cedar Lap siding (match existing) - White (match existing)

Trim: 5/4 x 4 Cedar (match existing) White (match existing) New Doors (rear elevation): metal, 3' glass panel door and 20' 6panel sliding, White

New Windows: wood double hung, White

Shutters (side windows only: Wood, Cedar, louvered (match existing), Gray (matching approved color)

Roofing: Metal shingle - Victorian Style, natural color where roofline is greater than 3/12, v-crimp on shed roofs

Carport: Pressure treated pine, white with Metal shingle (Victorian

style) Hand Railings: pressure treated pine, Natural (match existing) Deck: IPE wood natural color

FEMA:

Base Flood Elevation: X Zone Existing structure elvation: 14.8' Proposed Addition Elevation: 14.8' Lowest Adjacent grade: 12.4'

Front: Current & Approved



Front: Proposed



PE STRUCTURAL DETAILS BY
JAMES C. REYNOLDS, P
FLORIDA P.E.#46865
22330 LAFITTE DRIVE CUDJOE KEY, FL 330
(305) 394-5987

Front Elevations Existing & Planned

Rehabilitation of Attached
Rear Structures
522 Simonton St.

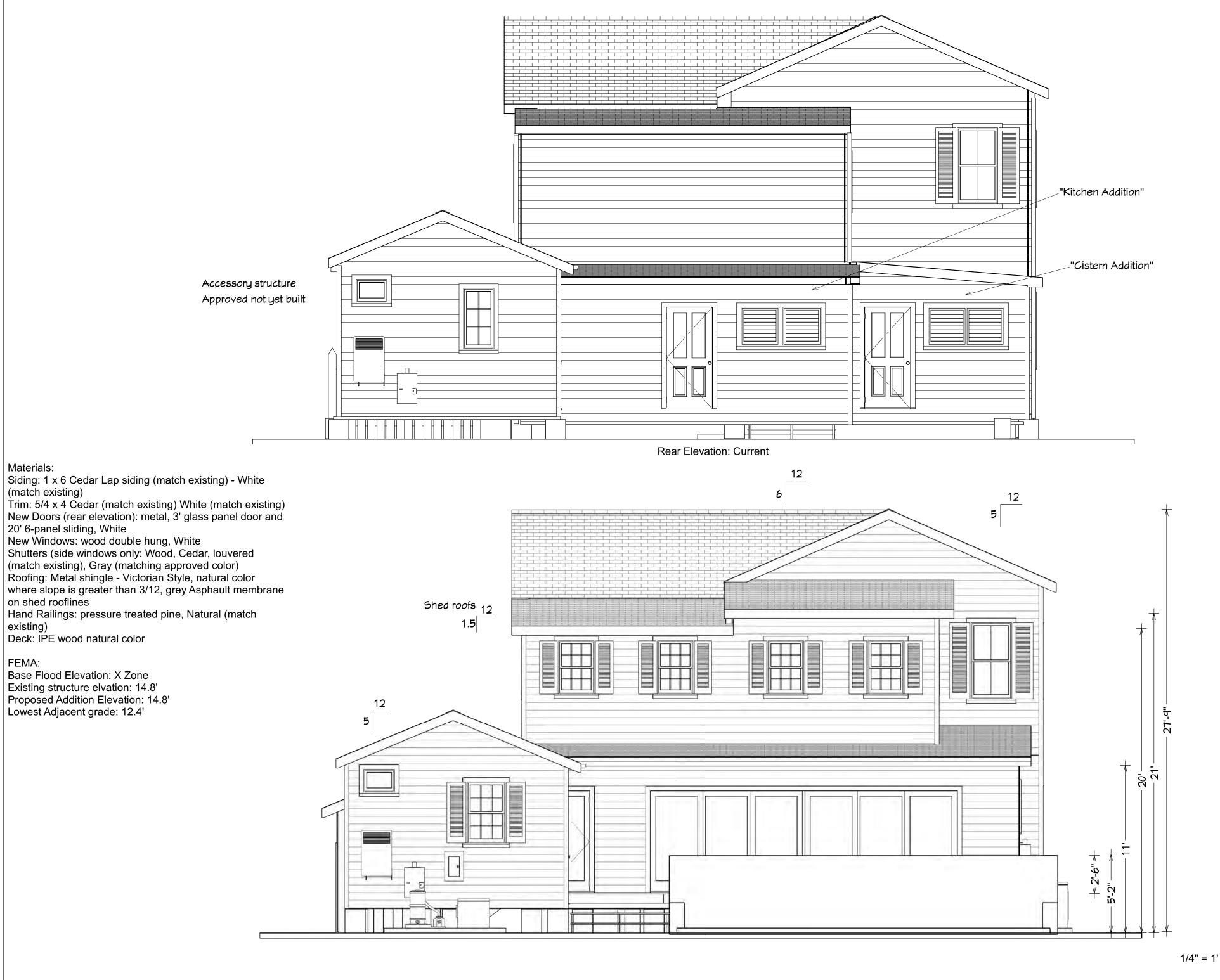
⊟ S Owner: Glenn R Anderson Tel: 571-213-1760 522 Simonton St Key West F Contractor: Kevin McChesner Tel: 305-304-6786

DATE:

8/1/2018

SHEET:

A-4 of 10



Reynolds
Engineering
Services, Inc.

STRUCTURAL DETAILS BY
JAMES C. REYNOLDS, F
FLORIDA P.E.#46685
22330 LAFITTE DRIVE CUDDE KEV. FL. 5300

Rear Elevations Existing & Planned

Rehabilitation of Attached
Rear Structures
522 Simonton St.

Owner: Glenn R Anderson Tel: 571-213-1760 522 Simonton St Key West Fl 33040 Contractor: Kevin McChesney Tel: 305-304-6786

DATE:

7/31/2018

SHEET:

A-5 of 10

Siding: 1 x 6 Cedar Lap siding (match existing) - White (match existing)

Trim: 5/4 x 4 Cedar (match existing) White (match existing)

New Doors (rear elevation): metal, 3' glass panel door and 20' 6-panel sliding, White

New Windows: wood, double hung, white

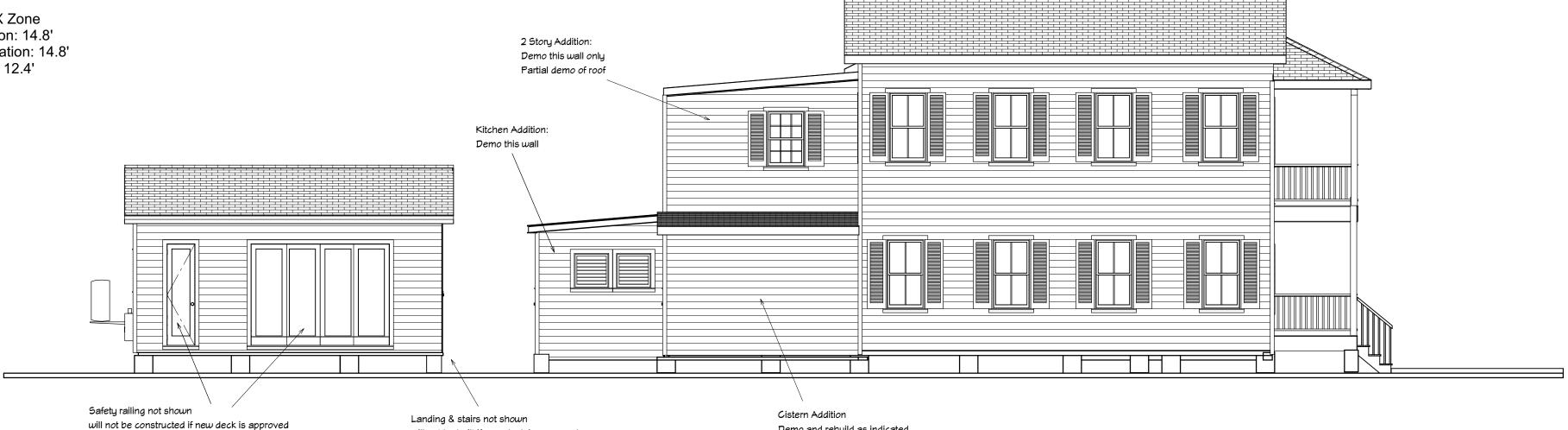
Shutters (side windows only: Wood, Cedar, louvered (match existing), Gray (matching approved color) Roofing: Metal shingle - Victorian Style, natural color on 3/12 or great roofs, v-crimp on shed rooflines

Hand Railings: pressure treated pine, Natural (match existing)

Deck: IPE wood natural color

FEMA:

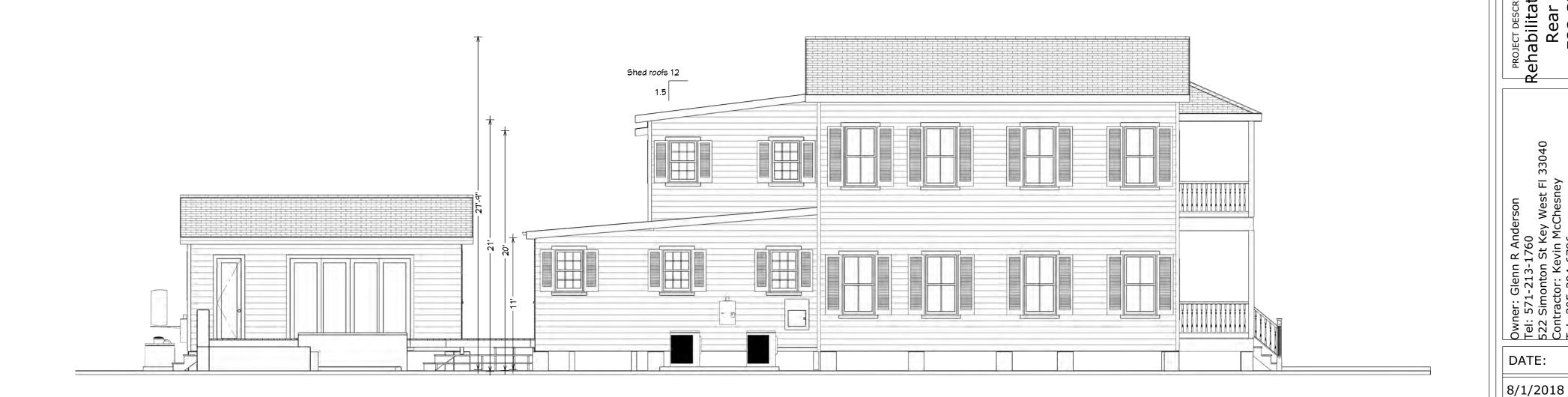
Base Flood Elevation: X Zone Existing structure elvation: 14.8' Proposed Addition Elevation: 14.8' Lowest Adjacent grade: 12.4'



Left Side, current & approved

will not be built if new deck is approved

Demo and rebuild as indicated



1/6" = 1'

Left Side Elevations Existing & Planned

Rehabilitation of Attached
Rear Structures
522 Simonton St.

⊟ S Owner: Glenn R Anderson Tel: 571-213-1760 522 Simonton St Key West F Contractor: Kevin McChesner Tel: 305-304-6786

SHEET:

A-6 of 10

Materials:

Siding: 1 x 6 Cedar Lap siding (match existing) - White (match existing) Trim: 5/4 x 4 Cedar (match existing) White (match existing)

New Doors (rear elevation): metal, 3' glass panel door and 20' 6-panel sliding, White

New Windows: wood, double hung, White

Shutters (side windows only: Wood, Cedar, louvered (match existing), Gray (matching approved color) Roofing: Metal shingle - Victorian Style, natural color on 3/12 or greater roof, v-crimp on shed rooflines

Hand Railings: pressure treated pine, Natural (match existing)

Deck: IPE wood natural color

FEMA:

Base Flood Elevation: X Zone Existing structure elvation: 14.8' Proposed Addition Elevation: 14.8' Lowest Adjacent grade: 12.4'

Right side, Current & Approved



Right Side Elevations Existing & Planned

Rehabilitation of Attached
Rear Structures
522 Simonton St.

FI 33040 ey Owner: Glenn R Anderson Tel: 571-213-1760 522 Simonton St Key West F Contractor: Kevin McChesney Tel: 305-304-6786

DATE:

7/31/2018

SHEET:

A-7 of 10

Right - proposed

Heron House 516 Simonton (Adjacent Property)

1 car garage




508 & 504 Simonton (Carports)



Marquesa Hotel Simonton (12 car garage)



522 Simonton (proposed carport)



500 Block Simonton



524 Simonton (accessory structure/ former garage?)



526 Simonton (Adjacent Property) 2 car garage

Reynolds Engineering Services, Inc.

STRUCTURAL DETAILS BY
AMES C. REYNOLDS, PE
FLORIDA PE#48886
22330 LAFITE BINE CUDOS KEY, FL 33042

Simonton 500 bloc qaraqes & carport

Rehabilitation of Attach Rear Structures 522 Simonton St.

wner: Glenn R Anderson el: 571-213-1760 22 Simonton St Key West Fl 3304 ontractor: Kevin McChesney

DATE:

8/1/2018

SHEET:

A-8 of 10

The Historic Architectural Review Commission will hold a public meeting at <u>5:30 p.m.</u>, <u>August 28, 2018 at City</u> <u>Hall, 1300 White Street</u>, Key West, Florida. The purpose of the hearing will be to consider a request for:

REHABILITATION AS REQUIRED BY PROFESSIONAL ENGINEER OF MAIN HOUSE AND ATTACHED REAR STRUCTURES INCLUDING: GENERAL REHABILITATION OF STRUCTURES, EXTENDING ONE-STORY REAR ACROSS REAR OF HOUSE, EXPANSION OF SECOND- STORY REAR APPROXIMATELY FIVE FEET. ADDITION OF DECK, CARPORT, POOL AND EQUIPMENT PADS. DEMOLITION OF ONE OUTER WALL ON REARMOST ONE-STORY, DEMOLITION OF ONE UPSTAIRS WALL AND PARTIAL DEMOLITION OF ROOF ON SECOND FLOOR REAR STRUCTURE. DEMOLITION OF ONE-STORY REAR PORTION OF THE HOUSE AND PARTIAL DEMOLITION OF REAR WALL OF MAIN HOUSE.

#522 SIMONTON STREET

Applicant – Glenn Anderson Application #18-03-0020

If you wish to see the application or have any questions, you may visit the Planning Department during regular office hours at 1300 White Street, call 305-809-3973 or visit our website at www.citvofkeywest-fl.gov.

ADA ASSISTANCE: It is the policy of the City of Key West to comply with all requirements of the Americans with Disabilities Act (ADA). Please call the TTY number at 800-955-8771 or 800-955-8770 (Voice) or the ADA Coordinator at 305-809-3811 at least five business days in advance for sign language interpreters, assistive listening devices, or materials in accessible format.

THIS NOTICE CAN NOT BE REMOVED FROM THE SITE UNTIL HARC FINAL DETERMINATION

HARC POSTING AFFIDAVIT

		ority, personally appeared, who, first bein	g duly sworn, on oath,
	nd says that the following nowledge and belief:	statements are true and	correct to the best of
Rev	t a legal notice for Public iew Commission (HARC) w 522 Simonton St.	Notice of Hearing of the vas placed on the following	Historic Architectural address: on the
	th day ofAugust	, 2018	on the
This	legal notice(s) contained	an area of at least 8.5"x11	".
Arch	property was posted to no nitectural Review Commiss 8	tice a public hearing before sion to be held on _Augus	the Key West Historic t 28th,
	legal notice(s) is/are clear perty.	rly visible from the public s	treet adjacent to the
The	Certificate of Appropriater	ness number for this legal r	notice is 18-03-0020
		icas number for this legal i	lotice is 16-05-0020.
		ice posted in the property	
	notograph of that legal not		
	notograph of that legal not	Signed Name of Affiant:	
	notograph of that legal not	Signed Name of Affiant: Date: _8/15/2018	is attached hereto.
	notograph of that legal not	Signed Name of Affiant: Date: _8/15/2018Address: 522 Simonton St	is attached hereto.
	notograph of that legal not	Signed Name of Affiant: Date: _8/15/2018 Address: 522 Simonton St	is attached hereto.
	notograph of that legal not	Signed Name of Affiant: Date: _8/15/2018Address: 522 Simonton St	is attached hereto.
	notograph of that legal not	Signed Name of Affiant: Date: _8/15/2018 Address: 522 Simonton St	is attached hereto.
2. A ph	notograph of that legal not	Signed Name of Affiant: Date: _8/15/2018 Address: 522 Simonton Story: Key West State, Zip: _FI, 33040	is attached hereto.
2. A ph	notograph of that legal not	Signed Name of Affiant: Date: _8/15/2018 Address: 522 Simonton Story: Key West State, Zip: _FI, 33040	is attached hereto.
2. A ph The forgoi	ng instrument was acknow	Signed Name of Affiant: Date: _8/15/2018 Address: 522 Simonton Story: Key West State, Zip: _Fl, 33040 vledged before me on this	is attached hereto.
The forgoi	ng instrument was acknow 20/8 name of Affiant)	Signed Name of Affiant: Date: _8/15/2018 Address: 522 Simonton St City: Key West State, Zip: _Fl, 33040 vledged before me on this	is attached hereto.
The forgoi	ng instrument was acknow	Signed Name of Affiant: Date: _8/15/2018 Address: 522 Simonton St City: Key West State, Zip: _Fl, 33040 vledged before me on this uced	is attached hereto.
The forgoi Aujus By (Print n personally identificati	ng instrument was acknow , 20/8 name of Affiant), 20/8 known to me or has produon and who did take an oa	Signed Name of Affiant: Date: _8/15/2018 Address: 522 Simonton St City: Key West State, Zip: _Fl, 33040 vledged before me on this uced	is attached hereto.
The forgoi By (Print n personally identificati	ng instrument was acknow , 20/8 name of Affiant)	Signed Name of Affiant: Date: _8/15/2018 Address: 522 Simonton St City: Key West State, Zip: _Fl, 33040 vledged before me on this uced	day of who is as
The forgoi August By (Print ri personally identificati NOTARY I Sign Name	ng instrument was acknow , 20/8 name of Affiant)	Signed Name of Affiant: Date: _8/15/2018 Address: 522 Simonton St City: Key West State, Zip: _Fl, 33040 vledged before me on this uced	day of GERZALE R. CURRY HILL Commission # GG 174753 Expires May 11, 2022
The forgoi August By (Print ri personally identificati NOTARY I Sign Name	ng instrument was acknown, 20/8 name of Affiant), 20/8 known to me or has produced on and who did take an oace of the control of the	Signed Name of Affiant: Date: _8/15/2018 Address: 522 Simonton St City: Key West State, Zip: _FI, 33040 vledged before me on this uced ath.	day of GERZALE R. CURRY HILL Commission # GG 174753
The forgoi August By (Print ri personally identificati NOTARY I Sign Name	ng instrument was acknow , 20/8 name of Affiant)	Signed Name of Affiant: Date: _8/15/2018 Address: 522 Simonton St City: Key West State, Zip: _FI, 33040 vledged before me on this uced ath. Florida (seal)	day of GERZALE R. CURRY HILL Commission # GG 174753 Expires May 11, 2022



PROPERTY APPRAISER INFORMATION



Disclaimer

The Monroe County Property Appraiser's office maintains data on property within the County solely for the purpose of fulfilling its responsibility to secure a just valuation for ad valorem tax purposes of all property within the County. The Monroe County Property Appraiser's office cannot guarantee its accuracy for any other purpose. Likewise, data provided regarding one tax year may not be applicable in prior or subsequent years. By requesting such data, you hereby understand and agree that the data is intended for ad valorem tax purposes only and should not be relied on for any other purpose.

By continuing into this site you assert that you have read and agree to the above statement.

Summary

00009320-000000 Parcel ID Account # 1009571

Property ID 1009571 Millage Group 10KW

522 SIMONTON St, KEY WEST Location

Address

KW PT LOT 1 SQR 50 G26-267 COUNTY JUDGES SERIES 3-M9 Legal Description COUNTY JUDGES DOCKET 1-73-242 OR2097-797/798L/E

OR2756-501LET/ADM OR2890-1632/33

(Note: Not to be used on legal documents)

Neighborhood 6108

SINGLE FAMILY RESID (0100) **Property Class**

Subdivision

Sec/Twp/Rng 06/68/25 Affordable

Housing



Owner

ANDERSON CATHERINE M ANDERSON GLENN R 522 Simonton St 522 Simonton St Key West FL 33040 Key West FL 33040

Valuation

	2017	2016	2015	2014
+ Market Improvement Value	\$85,687	\$78,960	\$189,112	\$191,418
+ Market Misc Value	\$1,231	\$1,231	\$1,072	\$974
+ Market Land Value	\$639,504	\$567,849	\$573,960	\$535,696
= Just Market Value	\$726,422	\$648,040	\$764,144	\$728,088
= Total Assessed Value	\$712,844	\$648,040	\$738,212	\$671,102
- School Exempt Value	\$0	\$0	\$0	\$0
= School Tavable Value	\$726.422	\$648.040	\$764 144	\$728 088

Land

Land Use	Number of Units	Unit Type	Frontage	Depth
RESIDENTIAL DRY (010D)	6.610.00	Square Foot	0	0

1

550

Buildings

Building ID Exterior Walls ABOVE AVERAGE WOOD 658 2 STORY ELEV FOUNDATION Style Year Built 1928

Building Type S.F.R. - R1/R1 EffectiveYearBuilt 1928 Gross Sq Ft WD CONC PADS 3036 Foundation Finished Sq Ft Roof Type GABLE/HIP 2652 2 Floor **Roof Coverage** METAL Stories CONC S/B GRND Condition **POOR** Flooring Type Perimeter 332 **Heating Type** NONE with 0% NONE **Functional Obs** 90 Bedrooms

Economic Obs Full Bathrooms Depreciation % 81 Half Bathrooms WALL BD/WD WAL Interior Walls Grade Number of Fire PI

Code	Description	Sketch Area	Finished Area	Perimeter
OPX	EXC OPEN PORCH	216	0	0
FLA	FLOOR LIV AREA	2,652	2,652	0

Code	Description	Sketch Area	Finished Area	Perimeter
OPF	OP PRCH FIN LL	84	0	0
OUF	OP PRCH FIN UL	84	0	0
TOTAL		3.036	2,652	0

Yard Items

Description	Year Built	Roll Year	Quantity	Units	Grade
FENCES	1944	1945	1	165 SF	3
FENCES	1994	1995	1	342 SF	2

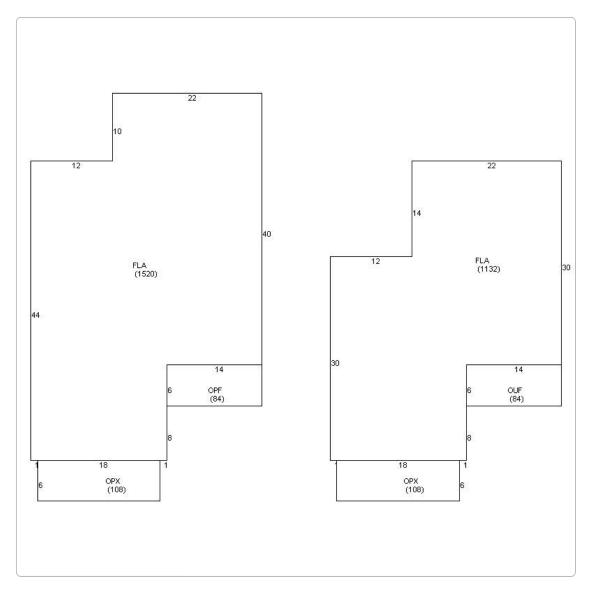
Sales

Sale Date	Sale Price	Instrument	Instrument Number	Deed Book	Deed Page	Sale Qualification	Vacant or Improved
2/6/2018	\$1,300,000	Warranty Deed	2154210	2890	1632	03 - Qualified	Improved
5/19/2015	\$0	Other		2756	501	11 - Unqualified	Improved
3/24/2005	\$850,000	Warranty Deed		2097	797	O - Unqualified	Improved

Permits

Number ♦	Date Issued ♦	Date Completed ♦	Amount ♦	Permit Type ◆	Notes ♦
0200479	2/25/2002	10/3/2002	\$13,000		NEW V-CRIMP ROOF
A951413	4/1/1995	8/1/1995	\$1,200		57 LF WOOD FENCE

Sketches (click to enlarge)



Photos



Map



No data available for the following modules: Commercial Buildings, Mobile Home Buildings, Exemptions.

The Monroe County Property Appraiser's office maintains data on property within the County solely for the purpose of fulfilling its responsibility to secure a just valuation for ad valorem tax purposes of all property within the County. The Monroe County Property Appraiser's office cannot guarantee its accuracy for any other purpose. Likewise, data provided regarding one tax year may not be applicable in prior or subsequent years. By requesting such data, you hereby understand and agree that the

Last Data Upload: 4/18/2018 2:56:09 AM

