

Historic Architectural Review Commission Staff Report for Item 12

To: Acting Chairman Richard McChesney and Historic Architectural

Review Commission Members

From: Kelly Perkins

HARC Assistant Planner

Meeting Date: September 27, 2018

Applicant: Albert Hall IV

Application Number: H18-0005

Address: #819 White Street

Description of Work:

Demolition of existing additions, decks, sheds and roof deck.

Site Facts:

This property contains two buildings that first appear on the 1948 Sanborn map -819 White Street and 1202 Pine Street. Neither are listed as contributing resources in the survey. In recent years, these two structures have had a myriad of alterations, including a current connection between the two buildings and a roof deck.

Ordinances Cited in Review:

Sec. 102-217 (2): Demolition of non-historic or non-contributing buildings.

Sec. 102-218 (a): Criteria for demolition of a historic or contributing building.

Sec. 102-218 (b): Criteria for demolitions.

Staff Analysis

This Certificate of Appropriateness proposes the demolition of a side addition of a historic, but non-contributing building. The addition shows up as part of the original building in the 1948

Sanborn map, making it historic. Staff feels that the side addition does not meet the criteria listed in Sec. 102-218, and therefore can be considered for demolition:

- (1) The side does not embody distinctive characteristics and is not significant and distinguished entity.
- (2) The side is not specifically associated with events that have made a significant contribution to local, state, or national history;
- (3) The side does not have significant character, interest, or value as part of the development, heritage, or cultural characteristics of the city, state or nation, and is not associated with the life of a person significant in the past;
- (4) The side to be demolished is not the site of a historic event with a significant effect upon society;
- (5) The side does not exemplify the cultural, political, economic, social, or historic heritage of the city;
- (6) The side does not portray the environment in an era of history characterized by a distinctive architectural style;
- (7) The side is not related to a square, park, or other distinctive area.
- (8) The side does not have a unique location or singular physical characteristic which represents an established and familiar visual feature of its neighborhood or of the city and does not exemplify the best remaining architectural type in a neighborhood.
- 9) The side has not yielded, and is not likely to yield, information important in history.

Since this element is historic, two readings are required for demolition.

Staff believes the other additions are not historic, as they do not appear in the Sanborn maps or historic photographs, and therefore, meets the following criteria:

- (1) The demolition will not diminish the overall historic character of a district or neighborhood;
- (2) Nor will it destroy the historic relationship between buildings or structures and open space.
- (3) This demolition will affect the front building façade, but the project proposes to restore the front porch to a more appropriate form.
- (4) Staff does not believe elements that are proposed to be demolished will qualify as contributing as set forth in Sec. 1021-62(3).

Therefore, this request can be considered for demolition. As these elements are not historic, only one reading is required for demolition.

APPLICATION

HARC MAJOR PROJECTS CERTIFICATE OF APPROPRIATENESS

\$400 NON-REFUNDABLE BASE APPLICATION FEE - OTHER FEES MAY BE APPLICABLE



City of Key West 1300 WHITE STREET

KEY WEST, FLORIDA 33040

HARC COA #	REVISION #	INITIAL & DATE		
FLOOD ZONE	ZONING DISTRICT	BLDG PERMIT #		

A PRE-APPLICATION MEETING WITH HARC STAFF IS REQUIRED PRIOR TO SUBMITTAL

ADDRESS OF PROPOSED PROJECT:	219 White	
NAME ON DEED:	Albert Hall IV	PHONE NUMBER 316. 8541
OWNER'S MAILING ADDRESS:	1204 Pine St Key	west EMAIL ANGLERS a gwi, net
APPLICANT NAME:	Erglbert Hall	IV PHONE NUMBER 396-7396
APPLICANT'S ADDRESS:	1204 Pmi ST	EATher eciconstruction agr
APPLICANT'S SIGNATURE:	allest Helles	DATE 8/27/18
ANY PERSON THAT MAKES CHAN	GES TO AN APPROVED CERTIFICATE OFA	PPROPRIATENESS MUST SUBMIT A NEW APPLICATION.
CONTEMPLATED BY THE APPLICANT AND TH EXCEEDING THE SCOPE OF THE DESCRIPTION	E CITY. THE APPLICANT FURTHER STIPULATES THE ON OF WORK, AS DESCRIBED HEREIN, AND IF THE DREMENTIONED DESCRIPTION OF WORK SHALL B	BED IN THE APPLICATION SHALL BE THE SCOPE OF WORK THAT IS HAT SHOULD FURTHER ACTION BE TAKEN BY THE CITY FOR RE IS CONFLICTING INFORMATION BETWEEN THE DESCRIPTION OF E CONTROLLING. STRUCTURE ELEVATION OF A STRUCTURE IVOLVES A HISTORIC STRUCTURE: YES NO
PROJECT INVOLVES A STRUCTURE TH	HAT IS INDIVIDUALLY LISTED ON THE NATIO	ONAL REGISTER: YES NO
DETAILED PROJECT DESCR	IPTION INCLUDING MATERIALS, HEIGHT, D	DIMENSIONS, SQUARE FOOTAGE, LOCATION, ETC.
GENERAL: Remove Uxu Incluse for an Inth hardle I Build uncapered	string decks & sheds addition. Remove ap. Replace all Of the certer ple	Detween two units and all seding neplacing juridous Edoors of perty & Covered Side prich
replace su	ling whardie la	p, replace all aindows
DEMOLITION (PLEASE FILL OUT AND A	ATTACH DEMOLITION APPENDIX):	
		PECEIVED
	Page 1 of 2	AUG 2 7 2018 WY: WY CIM

APPLICATIONS MUST BE SUBMITTED IN PERSON WITH HARD COPIES BY 3PM ON THE SCHEDULED DEADLINE PLEASE SEND AN ELECTRONIC COPY OF ALL DOCUMENTS TO HARC@CITYOFKEYWEST-FL.GOV

ACCESSORY STRUCTURE	(S): 2/2			
PAVERS: Brek	Rovers		FENCES: Existing	
DECKS: Wood	Deck		PAINTING: With with	White my
SITE (INCLUDING GRADING, FILL, TREES, ETC):			POOLS (INCLUDING EQUIPMENT):	
Tree's, plan	its, mulch		Nh	
ACCESSORY EQUIPMENT	GAS, A/C, VENTS, ETC	2.):	OTHER:	
OFFICIAL USE ONLY:		HARC COM	MMISSION REVIEW	EXPIRES ON:
MEETING DATE:	APPROVED	NOT APPROV	/EDDEFERRED FOR FUTURE CONSIDERATIO	INITIAL:
MEETING DATE:	APPROVED			INITIAL:
MEETING DATE:	APPROVEDNOT APPROVEDDEFERRED FOR FUTURE CONSIDERATION		INITIAL:	
REASONS OR CONDITIONS:				
STAFF REVIEW COMMENTS:				

THIS APPLICATION MAY BE REVIEWED BY PLANNING DEPARTMENT STAFF.

SECOND READING FOR DEMO:

HARC CHAIRPERSON SIGNATURE AND DATE:

FIRST READING FOR DEMO:

HARC STAFF SIGNATURE AND DATE:

HARC Certificate of Appropriateness: Demolition Appendix



City of Key West

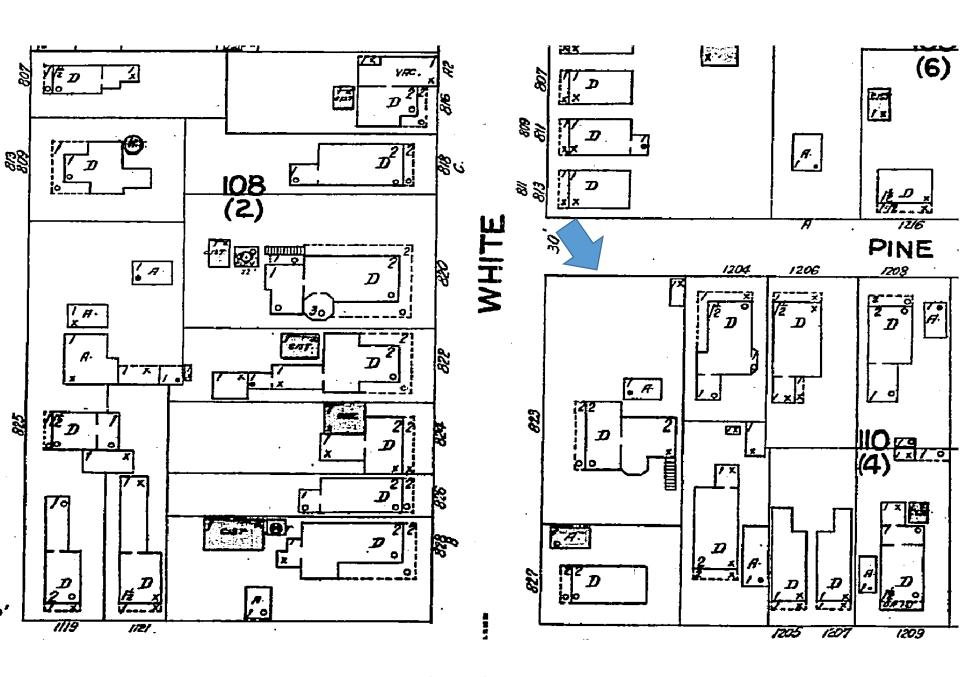
INITIAL & DATE
BLDG PERMIT #

1300 WH	HITE STREET	Z	ONING DISTRICT	BLDG PERMIT #
KEY WES	T, FLORIDA 33040			
WEST FLORIDA	, , , , , , , , , , , , , , , , , , , ,	_		-5
ADDRESS OF PROPOSED PROJECT:	819 White	9		
PROPERTY OWNER'S NAME:	Alhord Hall	0 (V		
APPLICANT NAME:	Albert Hal	IIV		
I hereby certify I am the owner of record Appropriateness, I realize that this projection is required under this apparent the submitted for review.	ct will require a Building Permit appi	roval PRIOR to proces	eding with the work o	outlined above and that a
PROPERTY OWNER'S SIGNATURE	ME	Alber	it Hilly	DATE AND PRINT NAME
	DETAILED PROJECT DESCR	DIPTION OF DEMOLI	TIÓN	. /
Names Call Ward	DETAILED PROJECT DESCRIPTION OF A LAND	vata lant	n Demin	a Ul SINIVIO
Deniul all private	100 200015 10 1	Wirs Gifte	1. Dona	West 12 Williams
i Millioury St	ed Demo Dec	KA ON FOR	Disicle/fry	v street Sia
Claria Cencilet II	ackney & slav)	row au	u sue o	eno sing
CRITERIA	FOR DEMOLITION OF CONTRI	BUTING OR HISTOR	C STRUCTURES:	
Before any Certificate of Appropria must find that the following require				
(1) If the subject of the application is a irrevocably compromised by extreme of	contributing or historic building or deterioration or it does not meet ar	structure, then it shound of the following crite	ld not be demolished eria:	unless its condition is
(a) The existing condition	n of the building or structure is irrev	vocably compromised	by extreme deteriorat	tion.
(2) Or explain how the building or structure	cture meets the criteria below:			
(a) Embodies no distincti	ve characteristics of a type, period nt and distinguishable building ent	d, or method of constru tity whose components	iction of aesthetic or I may lack individual	historic significance in the distinction.

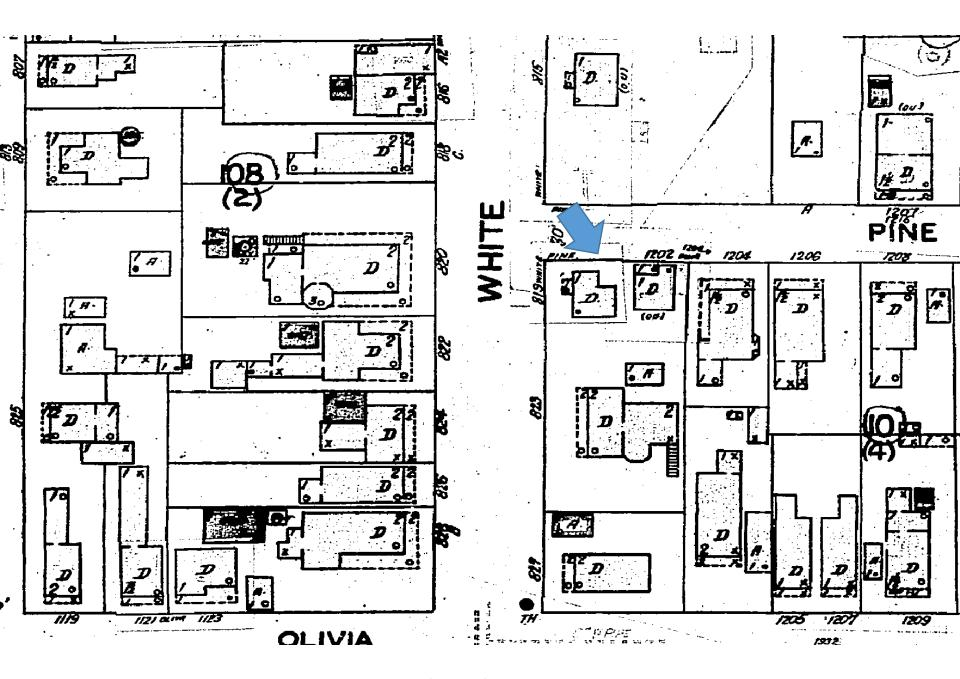
(b) Is not specifically associated with events that have made a significant contribution to local, state, or national history
All work where is set for almo is non-pis
(c) Has no significant character, interest, or value as part fo the development, heritage, or cultural characteristics of the state or nation, and is not associated with the life of a person significant in the past.
(d) Is not the site of a historic event with significant effect upon society.
(e) Does not exemplify the cultural, political, economic, social, or historic heritage of the city.
(f) Does not portray the environment in an era of history characterized by a distinctive architectural style.
(g) If a part of or related to a square, park, or other distinctive area, nevertheless should not be developed or preserved according to a plan based on the area's historic, cultural, natural, or architectural motif.
(h) Does not have a unique location or singular physical characteristic which represents an established and familiar vis

Nothing in this application is intended to alter the authority of the Building Official to condemn for demolition dangerous buildings,

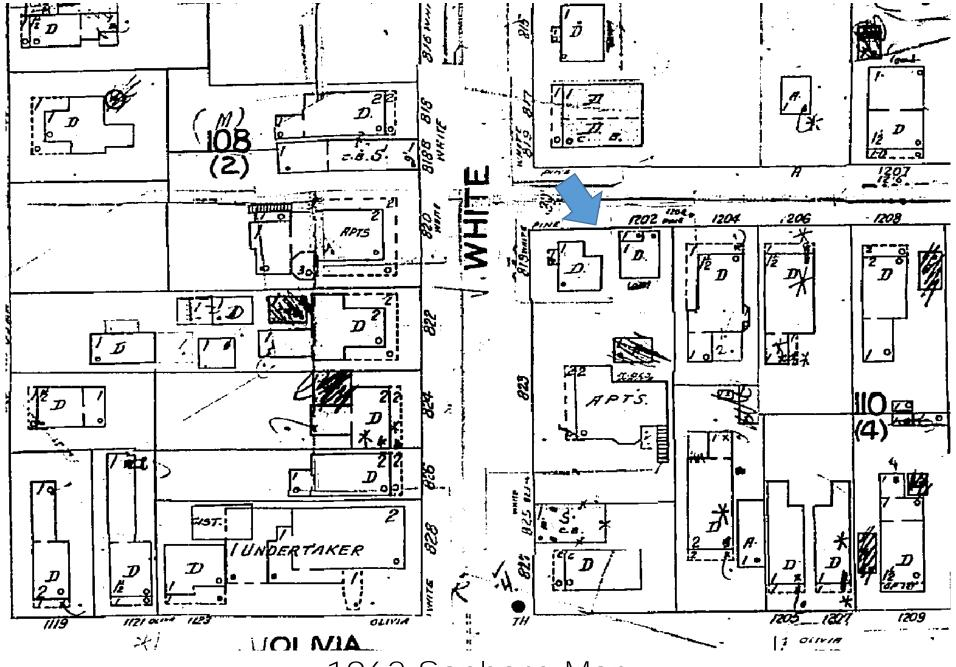
Nothing in this application is intended to alter the authority of the Building Official to condemn for demolition dangerous building as provided in Section 102-218 of the Land Development Regulations and Chapter 14 of the Code of Ordinances.
N/a
(i) Has not yielded, and is not likely to yield, information important in history.
n/a
CRITERIA FOR DEMOLITION OF NON-CONTRIBUTING OR NON-HISTORIC STRUCTURES:
The following criteria will also be reviewed by the Historic Architectural Review Commission for proposed demolitions. The Commission shall not issue a Certificate of Appropriateness that would result in the following conditions (please review and comment on each criterion that applies);
(1) Removing buildings or structures that are important in defining the overall historic character of a district or neighborhood so that the character is diminished. Security of the character of a district or neighborhood so that the character is diminished. New York of the character of a district or neighborhood so that the character is diminished.
(2) Removing historic buildings or structures and thus destroying the historic relationship between buildings or structures and open space.
n/a
(3) Removing an historic building or structure in a complex; or removing a building facade; or removing a significant later addition that is important in defining the historic character of a site or the surrounding district or neighborhood.
n/a
(4) Removing buildings or structures that would otherwise qualify as contributing.
$r \nearrow \alpha$



1926 Sanborn Map



1948 Sanborn Map



1962 Sanborn Map

PROJECT PHOTOS



819 White Street. Property Appraiser's Photograph, c.1965. Monroe County Public Library.



1202 Pine Street. Property Appraiser's Photograph, c.1965. Monroe County Public Library.















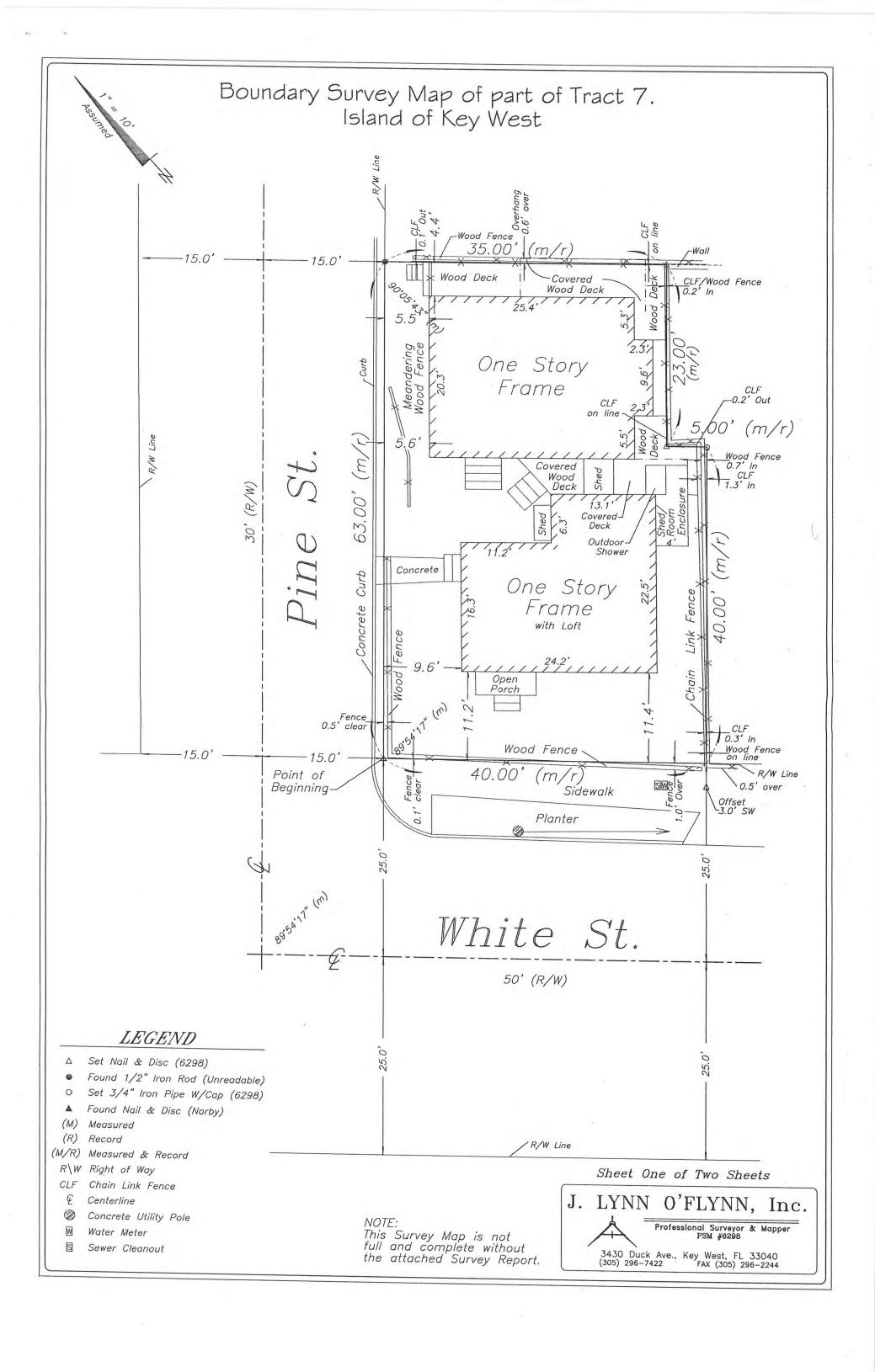












Boundary Survey Report of part of Tract 7. Island of Key West

NOTES:

1. The legal descriptions shown hereon were furnished by the client or their agent.

2. Underground foundations and utilities were not located.

3. All angles are 90° (Measured & Record) unless otherwise noted.

4. Street address: 819 White Street, Key West, FL.

5. This survey is not valid without the signature and the original raised seal of a Florida licensed surveyor and mapper.

6. Lands shown hereon were not abstracted for rights-of-way, easements, ownership, or other instruments of record.

7. North Arrow is assumed and based on the legal description. 8. All concrete and bricking is not shown.

9. Date of field work: April 6, 2018.
10. This Survey Report is not full and complete without the attached Survey Map.

11. The ownership of fences is undeterminable unless otherwise noted.

BOUNDARY SURVEY OF: In the City of Key West, and known as Part of Tract Seven (7) according to Plat or map of the Island of Key West, delineated in February, 1829, but more particularly described by metes and bounds as follows: Commencing at the corner of Pine and White Streets, and running thence along White Street in a Southeasterly direction Forty (40) feet; thence at right angles in a Northeasterly direction Forty (40) feet; thence at right angles in a Northwesterly direction Five (5) feet; thence at right angles in a Northeasterly direction Twenty-three (23) feet; thence at right angles in a Northwesterly direction Thirty-five (35) feet; thence at right angles in a Southwesterly direction Sixty-three (63) feet; back to the point of beginning.

BOUNDARY SURVEY FOR:

Albert Hall, IV; Richard M. Klitenick, PA; Old Republic National Title Insurance Company;

I HEREBY CERTIFY that this survey was made under my responsible charge and meets the Standard of Practice as set forth by the Florida Board of Professional Surveyors & Mappers in Chapter 5J-17, Florida Administrative Code, pursuant to Section 472.027, Florida Statutes.

OFLYNN, INC.

Florida Reg. #6298

April 13, 2018

Sheet Two of Two Sheets

J. LYNN O'FLYNN, Inc.

Professional Surveyor & Mapper PSM #6298


3430 Duck Ave., Key West, FL 33040 (305) 296-7422 FAX (305) 296-2244

THIS SURVEY IS NOT ASSIGNABLE

PROPOSED DESIGN

HARC APPLICATION PLANS FOR 819 White St and 1202 Pine St







LOCATION MAP:

PROJECT LOCATION:
819 WHITE ST AND 1202 PINE ST,
KEY WEST, FL 33040

CLIENT: BUD HALL





ARTIBUS DESIGN



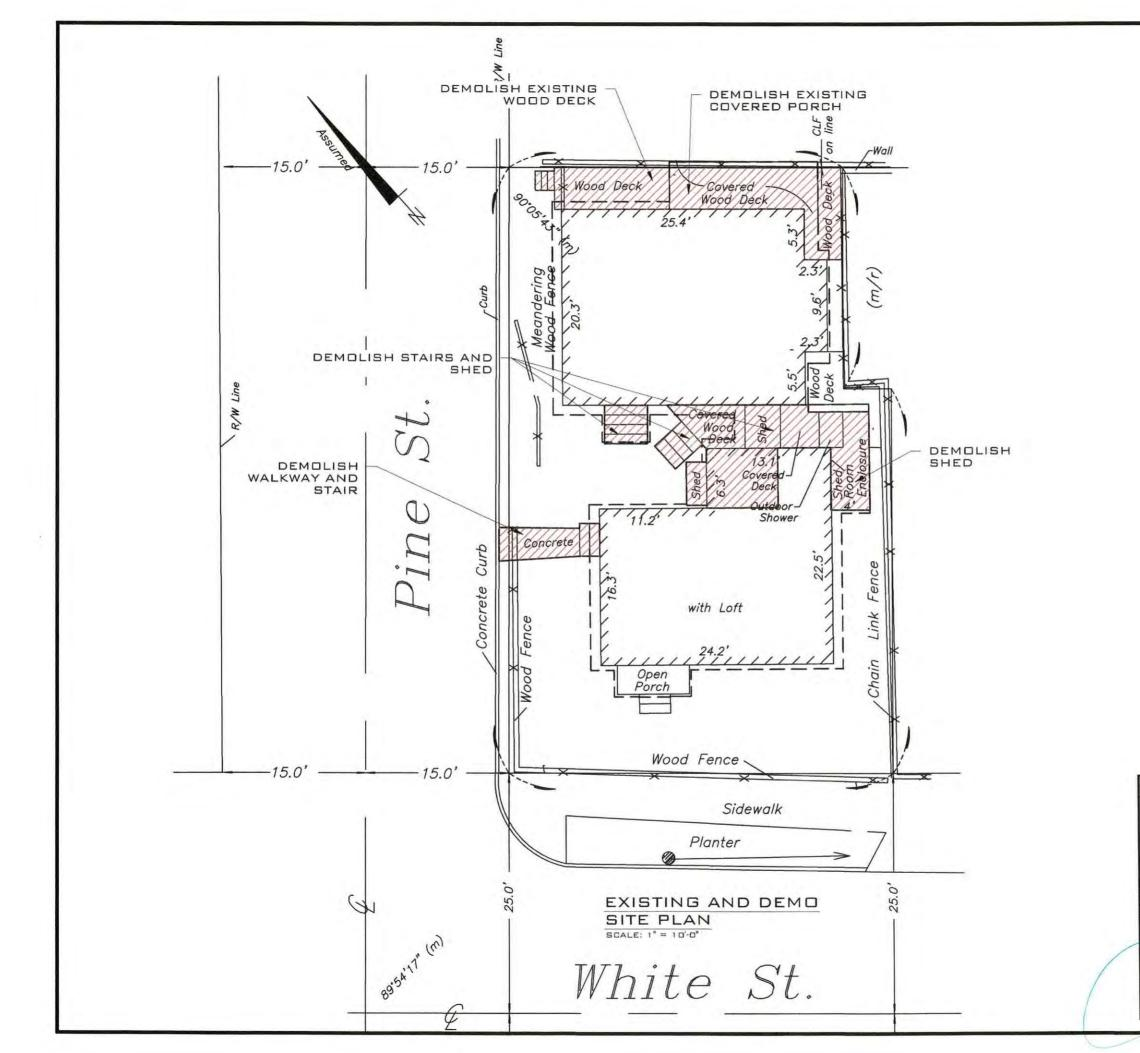
3706 N. ROOSEVELT BLVD SUITE I-208 KEY WEST, FL 33040 (305) 304-3512 www.ARTIBUSDESIGN.COM CA # 30835

PROJECT: 819 WHITE ST/ 1202 PINE ST

BUD HALL

B19 WHITE ST/1202 PINE ST KEY WEST, FL 33040

COVER



REV: DESCRIPTION: BY: DATE:



ARTIBUS DESIGN
3706 N. RODSEVELT BLVD
SUITE 1-208
KEY WEST, FL 33040
(305) 304-3512
WWW.ARTIBUSDESIGN.COM
CA # 30835

BUD HALL

THIS DRAWING IS NOT VALID WITHOUT THE SIGNATURE AND DRIGINAL SEAL

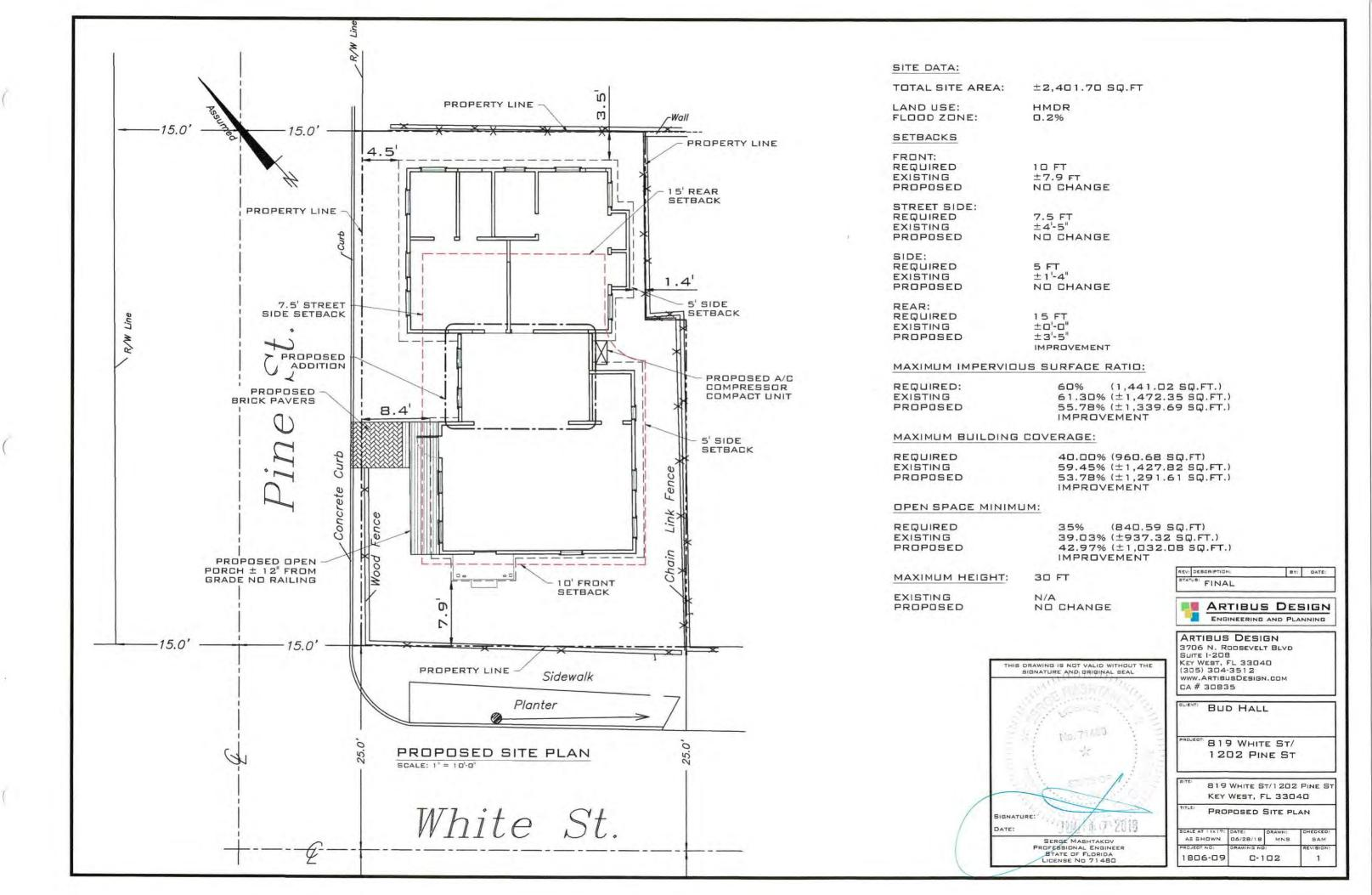
The Mines

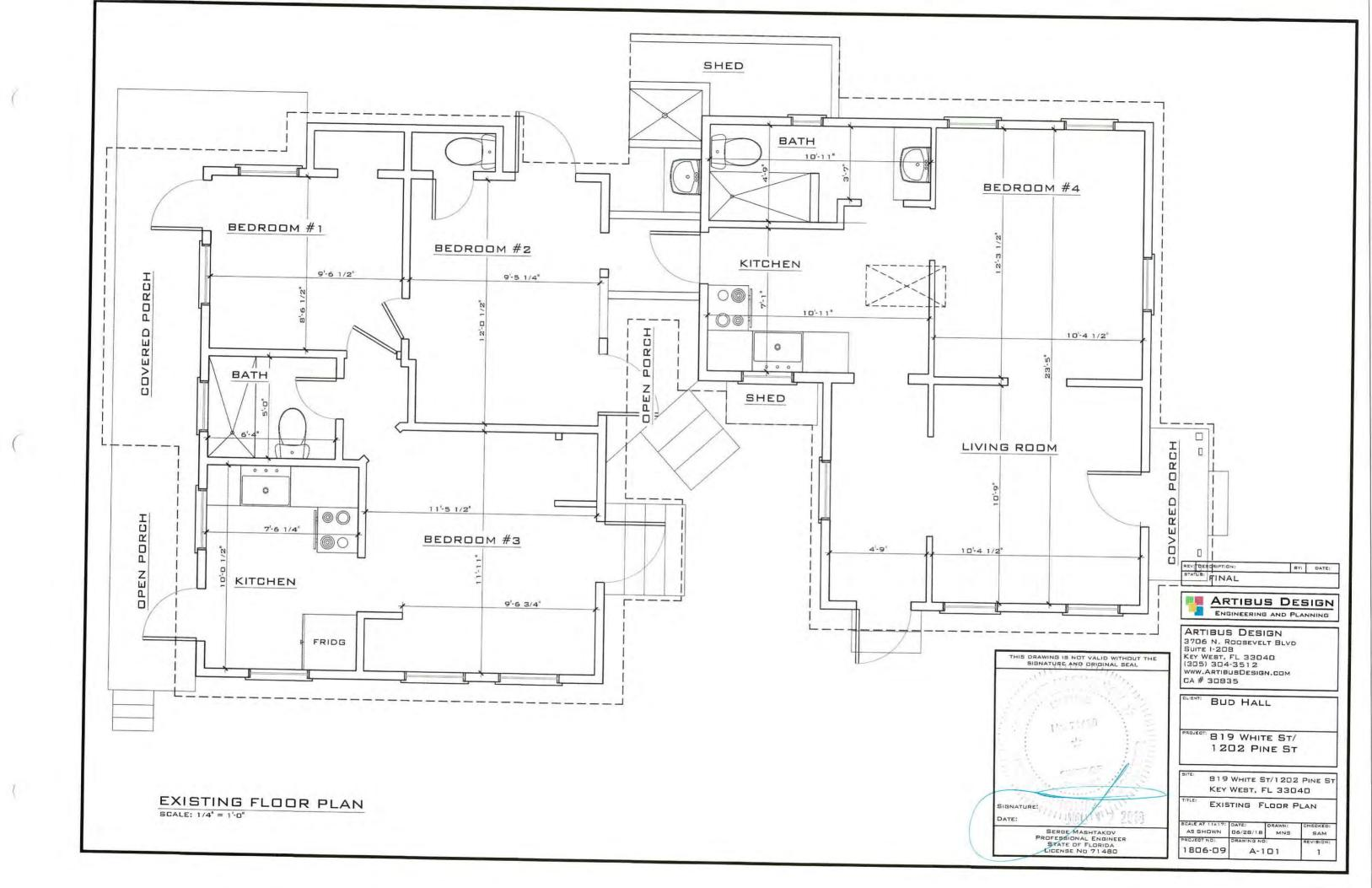
SERGE MASHTAKOV PROFESSIONAL ENGINEER STATE OF FLORIDA LICENSE NO 71480 1202 PINE ST

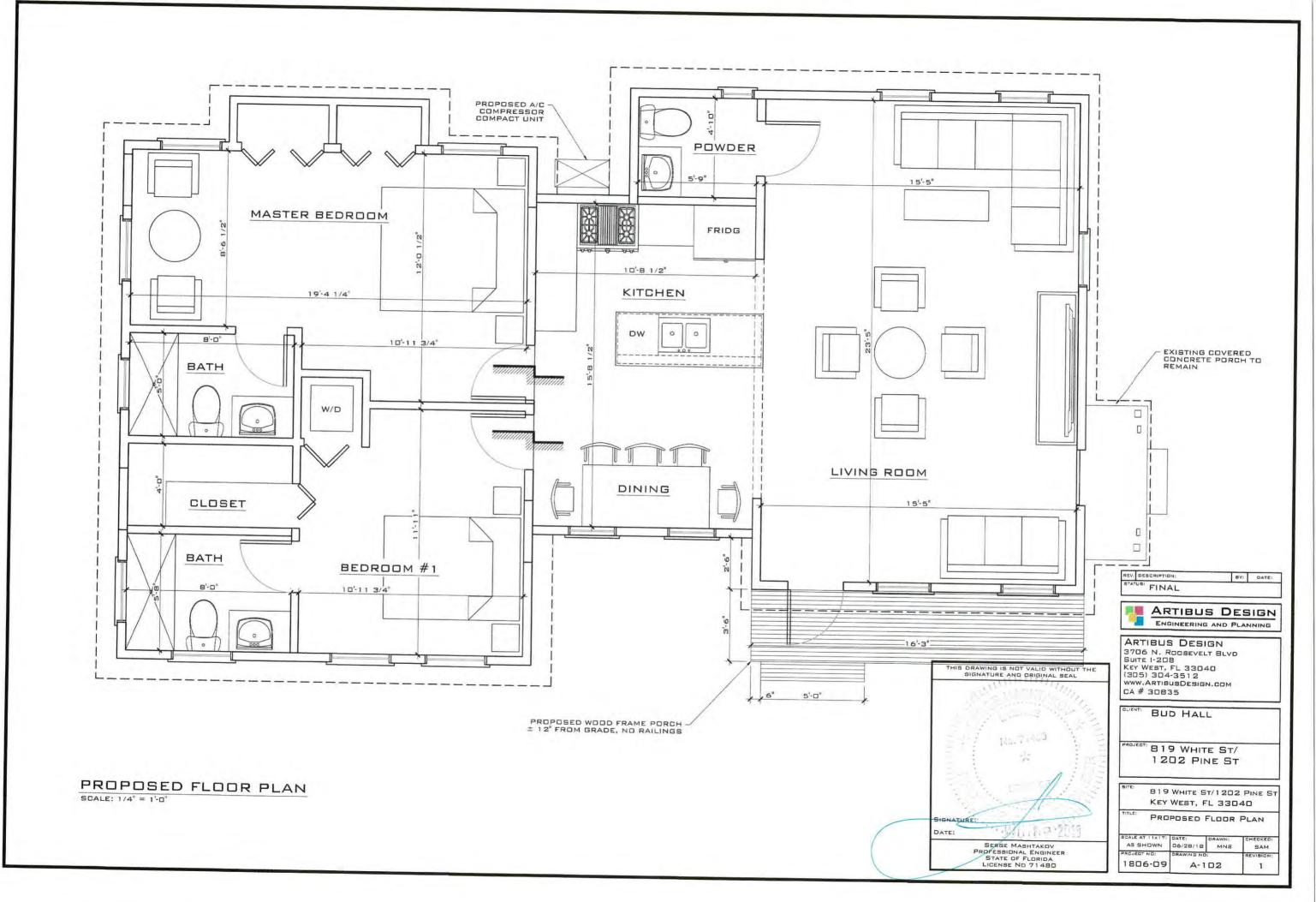
819 WHITE ST/1202 PINE ST KEY WEST, FL 33040

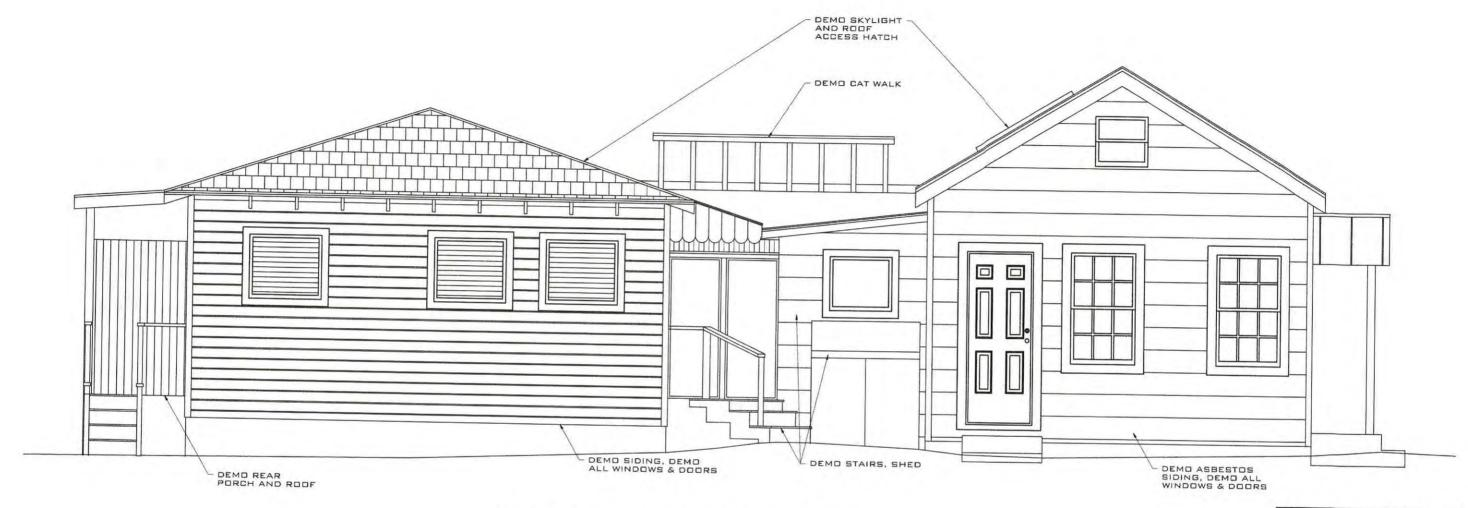
EXISTING SITE PLAN

SCALE AT 11X17: DATE: DRAWN: CHECKED:
AS SHOWN 06/21/18 MNS SAM
PROJECT NO: DRAWING NO: REVISION:
1806-09 C-101 1










EXISTING STREET SIDE ELEVATION

SCALE: 1/4" = 1'-0"



BEATUS: FINAL BY: DATE:



ARTIBUS DESIGN
3706 N. RODSEVELT BLVD
SUITE I-208
KEY WEST, FL 33040
(305) 304-3512
www.ARTIBUSDESIGN.COM CA # 30835

BUD HALL

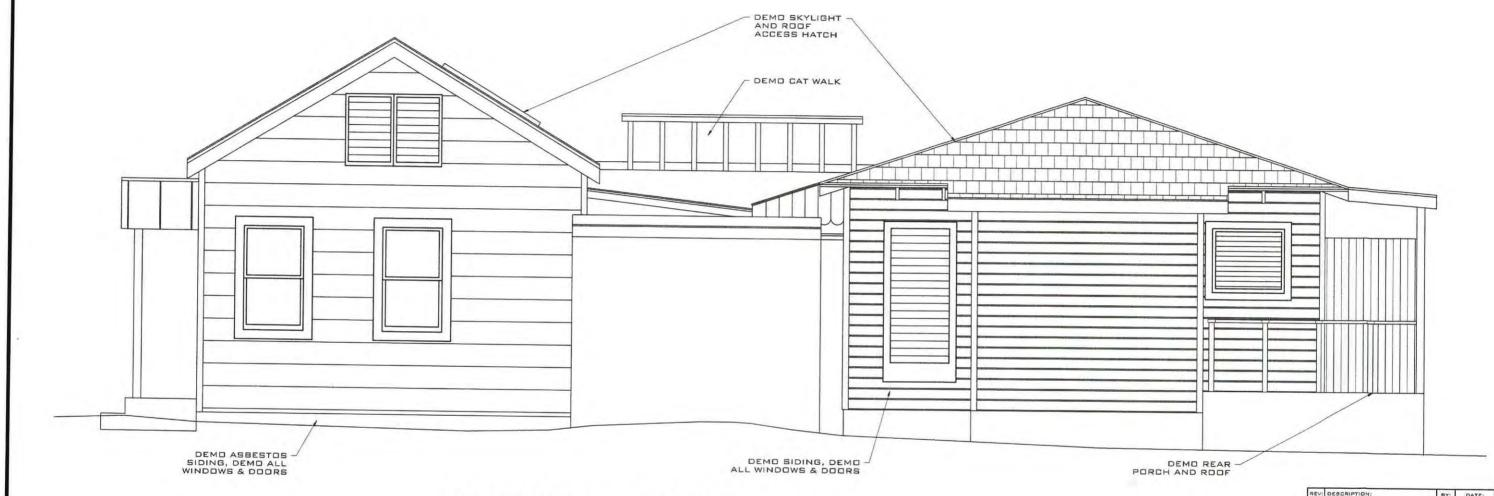
B19 WHITE ST/ 1202 PINE ST

819 WHITE ST/1 202 PINE ST KEY WEST, FL 33040

EXISTING STREET SIDE ELEVATION

AS SHOWN 06/28/18 MNS SAM ROJECT NO: DRAWING NO 1806-09 A-103 1





EXISTING SIDE ELEVATION

SCALE: 1/4" = 1'-0"



REV:	DESCRIPTION:	BY:	DATE
STAT	FINAL		



ARTIBUS DESIGN
3706 N. RODSEVELT BLVD
SUITE I-208
KEY WEST, FL 33040
(305) 304-3512
www.ARTIBUSDESIGN.COM
CA # 30835

BUD HALL

1 202 PINE ST

819 WHITE ST/1202 PINE ST KEY WEST, FL 33040

EXISTING SIDE ELEVATION

ELEVATION

SCALE AT 11X17: DATE: DRAWN: DHECKED:
AS SHOWN D6/28/18 MNS SAM
PROJECT NO: DRAW/NG NO: REVISION:
1806-09 A-105 1



PROPOSED SIDE ELEVATION

SCALE: 1/4" = 1'-0"

THIS DRAWING IS NOT VALID WITHOUT THE SIGNATURE AND ORIGINAL SEAL

SIGNATURE:
DATE:

SERGE MASHTAKOV PROFESSIONAL ENGINEER STATE OF FLORIDA LICENSE NO 71 480 REV: DEBORIPTION: BY: DATE:



ARTIBUS DESIGN
3706 N. RODSEVELT BLVD
SUITE 1-208
KEY WEST, FL 33040
(305) 304-3512
WWW.ARTIBUSDESIGN.COM
CA # 30835

BUD HALL

PROJECT: B19 WHITE ST/ 1202 PINE ST

819 WHITE ST/1202 PINE ST KEY WEST, FL 33040

PROPOSED SIDE



EXISTING FRONT ELEVATION SCALE: 1/4" = 1'-0"



PROPOSED FRONT ELEVATION

SCALE: 1/4" = 1'-0"

REV: DESCRIPTION: BY: DATE: STATUS: FINAL



ARTIBUS DESIGN

3706 N. RODSEVELT BLVD SUITE I-208 KEY WEST, FL 33040 (305) 304-3512 www.ARTIBUSDESIGN.COM CA # 30835

BUD HALL

SIGNATURE:

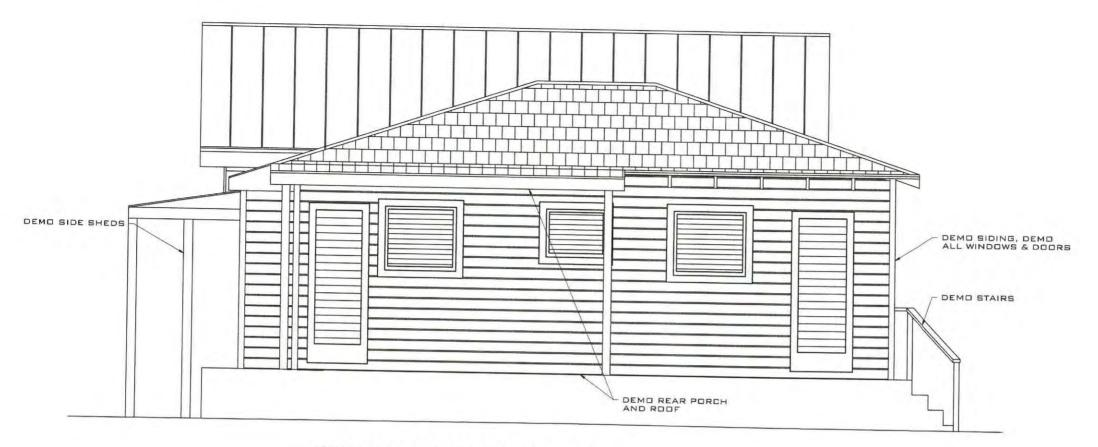
SERGE MASHTAKOV PROFESSIONAL ENGINEER STATE OF FLORIDA LICENSE NO 71480

PROJECT: 819 WHITE ST/ 1202 PINE ST

819 WHITE ST/1202 PINE ST KEY WEST, FL 33040

EXISTING/PROPOSED FRONT ELEVATION

SAM AS SHOWN D6/28/18 MNS 1806-09 A-107 1



EXISTING REAR ELEVATION

SCALE: 1/4" = 1'-0"



REV: DESCRIPTION: BY: DATE: STATUS: FINAL



ARTIBUS DESIGN ARTIBUS DESIGN
3706 N. RODSEVELT BLVD
SUITE I-208
KEY WEST, FL 33040
(305) 304-3512
WWW.ARTIBUSDESIGN.COM CA # 30835


BUD HALL

819 WHITE ST/ 1202 PINE ST


B19 WHITE ST/1202 PINE ST KEY WEST, FL 33040

EXISTING/PROPOSED REAR ELEVATION

AS SHOWN 06/28/18 MNS SAM 1806-09 A-108










STREET SIDE PHOTO



The Historic Architectural Review Commission will hold a public hearing <u>at 5:30 p.m., September 27, 2018 at Key West City Hall, 1300 White Street</u>, Key West, Florida. The purpose of the hearing will be to consider a request for:

RENOVATION OF EXISTING STRUCTURES AND NEW ADDITION. DEMOLITION OF EXISTING ADDITIONS, DECKS, SHEDS, AND ROOF DECK.

FOR #819 WHITE STREET

Applicant – Albert Hall IV

Application #H2018-0005

If you wish to see the application or have any questions, you may visit the Planning Department during regular office hours at 1300 White Street, call 305-809-3975 or visit our website at www.cityofkeywest-fl.gov.

THIS NOTICE CAN NOT BE REMOVED FROM THE SITE UNTIL HARC FINAL DETERMINATION

ADA ASSISTANCE: It is the policy of the City of Key West to comply with all requirements of the Americans with Disabilities Act (ADA). Please call the TTY number at 800-955-8771 or 800-955-8770 (Voice) or the ADA Coordinator at 305-809-3731 at least five business days in advance for sign language interpreters, assistive listening devices, or materials in accessible format.

PROPERTY APPRAISER INFORMATION



Disclaimer

The Monroe County Property Appraiser's office maintains data on property within the County solely for the purpose of fulfilling its responsibility to secure a just valuation for ad valorem tax purposes of all property within the County. The Monroe County Property Appraiser's office cannot guarantee its accuracy for any other purpose. Likewise, data provided regarding one tax year may not be applicable in prior or subsequent years. By requesting such data, you hereby understand and agree that the data is intended for ad valorem tax purposes only and should not be relied on for any other purpose.

By continuing into this site you assert that you have read and agree to the above statement.

Summary

Parcel ID 00024890-000000
Account # 1025674
Property ID 1025674
Millage Group 10KW

Location Address 819 WHITE St, KEY WEST

Legal KW W C MALONEY DIAGRAM PB1-22 PT LOT 1 SQR 4 TR 7 D2-209 OR162-577/78

Description OR503-682 OR1873-768/769 OR2901-2316/17

(Note: Not to be used on legal documents)

Neighborhood 628

Property Class MULTI FAMILY LESS THAN 10 UNITS (0800)

Subdivision

Sec/Twp/Rng 05/68/25 Affordable No

Housing



Owner

HALL IV ALBERT 1204 Pine St Key West FL 33040

Valuation

	2018	2017	2016	2015
+ Market Improvement Value	\$84,387	\$160,796	\$140,677	\$139,147
+ Market Misc Value	\$721	\$265	\$265	\$231
+ Market Land Value	\$287,186	\$332,832	\$305,044	\$276,969
= Just Market Value	\$372,294	\$493,893	\$445,986	\$416,347
= Total Assessed Value	\$372,294	\$372,759	\$338,872	\$308,066
- School Exempt Value	\$0	\$0	\$0	\$0
= School Taxable Value	\$372,294	\$493,893	\$445,986	\$416,347

Land

Land Use	Number of Units	Unit Type	Frontage	Depth
MULTI RES DRY (080D)	2,405.00	Square Foot	40	63

Buildings

Building ID 1926 **Exterior Walls WD FRAME** 1 STORY ELEV FOUNDATION Year Built Style 1938 **Building Type** M.F. - R3 / R3 **EffectiveYearBuilt** 1975 1780 Foundation **CONCR FTR** Gross Sq Ft Finished Sq Ft 998 Roof Type GABLE/HIP MIN/PAINT CONC Stories 2 Floor Roof Coverage Condition **AVERAGE** Flooring Type CONC S/B GRND NONE with 0% NONE Perimeter 188 **Heating Type Functional Obs** 0 **Bedrooms Full Bathrooms Economic Obs** 0 3 Depreciation % 42 Half Bathrooms 0 Interior Walls WALL BD/WD WAL Grade 400 Number of Fire Pl

Code	Description	Sketch Area	Finished Area	Perimeter
FAT	FINISHED ATTIC	384	0	80
FLA	FLOOR LIV AREA	998	998	188
OPU	OP PR UNFIN LL	44	0	30
OUU	OP PR UNFIN UL	144	0	48
OPF	OP PRCH FIN LL	175	0	124

1 of 4 9/20/2018, 2:14 PM

Code	Description	Sketch Area	Finished Area	Perimeter
SBF	UTIL FIN BLK	35	0	24
TOTAL		1,780	998	494

Yard Items

Description	Year Built	Roll Year	Quantity	Units	Grade
FENCES	1992	1993	1	408 SF	2

Sales

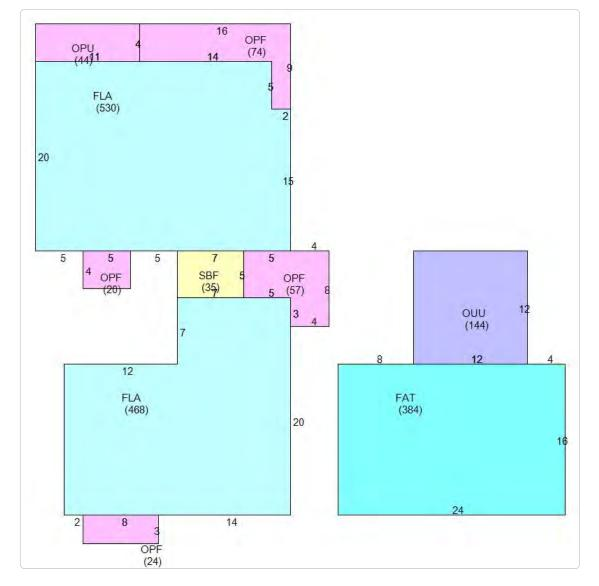
Sale Date	Sale Price	Instrument	Instrument Number	Deed Book	Deed Page	Sale Qualification	Vacant or Improved
4/16/2018	\$493,900	Warranty Deed	2164893	2901	2316	37 - Unqualified	Improved
2/1/1972	\$7,000	Conversion Code		503	682	Q - Qualified	Improved

Permits

Notes ≑	Permit Type	Amount	Date Completed	Date Issued	Number ♦
DEMO INTERIOR KITCHEN, BATHROOMS, AND SUB FLOOR, CONDUCT EXPLORATORY OF CONCTRETE FOOTES	Residential	\$2,000		5/8/2018	18-1943
RISER & SERVICE REPAIR HURRICANE DENNIS DAMAGE	Residential	\$500	12/31/2005	7/12/2005	05-2891
INSTALL NEW METER & BOX	Residential	\$1,200	12/31/1998	1/12/1998	9800088

Sketches (click to enlarge)

2 of 4 9/20/2018, 2:14 PM



Photos





3 of 4 9/20/2018, 2:14 PM

Мар



TRIM Notice

Trim Notice

2018 Notices Only

 $\textbf{No data available for the following modules:} \ Commercial \ Buildings, \ Mobile \ Home \ Buildings, \ Exemptions.$

The Monroe County Property Appraiser's office maintains data on property within the County solely for the purpose of fulfilling its responsibility to secure a just valuation for ad valorem tax purposes of all property within the County. The Monroe County Property Appraiser's office cannot guarantee its accuracy for any other purpose. Likewise, data provided regarding one tax year may not be applicable in prior or subsequent years. By requesting such data, you hereby understand and agree that the

Developed by

Schneider

Last Data Upload: 9/20/2018, 2:30:17 AM

4 of 4