





Application Fee: \$1,150.00 / After-the-Fact: \$2,150.00

(includes \$100.00 advertising/noticing fee and \$50.00 fire review fee)

Please complete this application and attach all required documents. This will help staff process your request quickly and obtain necessary information without delay. If you have any questions, please call 305-809-3720.

PROPERTY DESCRIPTION: Site Address: 1124 Truman Ave
Zoning District: Real Estate (RE) #: 00032360-000000
Property located within the Historic District?
APPLICANT: Owner Authorized Representative Name: Trepanier & Associates, Inc.
Mailing Address: 1421 1st Street Unit 101
City: Key West State: FL Zip: 33040
Home/Mobile Phone: Office: 305-293-8983 Fax: 305-293-8748
Email: lori@owentrepanier.com
PROPERTY OWNER: (if different than above) Name: Land 10031, LLC c/o Uphoff Investments, LLC Mailing Address: 4900 W Hundred Rd. Chester, VA 23831-1623
City:
Home/Mobile Phone:C/O305-293-8983 Office:O305-293-8983 Fax:
Email:c/o lori@owentrepanier.com
Description of Proposed Construction, Development, and Use: Renovate existing structure and create an interior connection between the main building and the existing restroom structure, renovate the restroom structure into storage and build
new ADA-accessible restrooms inside the main building.
·List and describe the specific variance(s) being requested: Rear yard variance of 13.62 ft from the 15ft (required) to the 1.38' (existing)
and proposed) to allow an interior connection between the Dion's main
building and the existing restroom structure.
Are there any easements, deed restrictions or other encumbrances attached to the property? Yes No None known

City of Key	√ West •	Application	for Variance
-------------	----------	-------------	--------------

Will any work be within the dripline (canopy) of any tree on or off the property? If yes, provide date of landscape approval, and attach a copy of such approval.	□ Yes	ĭ No
Is this variance request for habitable space pursuant to Section 122-1078?	□ Yes	ĭ No

Please fill out the relevant Site Data in the table below. For Building Coverage, Impervious Surface, Open Space and F.A.R. provide square footages and percentages.

Site Data Table							
	Code Requirement	Existing	Proposed	Variance Request			
Zoning							
Flood Zone							
Size of Site							
Height							
Front Setback							
Side Setback							
Side Setback	C	lee At	tacho	7			
Street Side Setback	2	ee Au	Lacile	u			
Rear Setback							
F.A.R							
Building Coverage							
Impervious Surface							
Parking							
Handicap Parking							
Bicycle Parking							
Open Space/ Landscaping							
Number and type of units							
Consumption Area or							
Number of seats							

This application is reviewed pursuant to Section 90-391 through 90-397 of the City of Key West Land Development Regulations (LDRs). The City's LDRs can be found in the Code of Ordinances online at http://www.municode.com/Library/FL/Key_West under Subpart B.

^{*}Please note, variances are reviewed as quasi-judicial hearings, and it is improper for the owner or applicant to speak to a Planning Board member or City Commissioner about the hearing.

1124 Truman Avenue Variance

Site Data	Permitted/ Required	Existing	Proposed	Compliance
Zoning	HNC-1	HNC-1	HNC-1	Conditional Use
Flood Zone	×	×	×	Complies
Height	35 ft	<35 ft	35 ft	Complies
Site Size ¹	> 4,000 sq. ft.	15,201 sq. ft.	15,201 sq. ft.	Complies
Density:	16 u/ac	0	0	Complies
Floor Area Ratio	7	7 4 ~ COZ C) /0ZF	4000 00 000	Complies
Iotal	0.1	17 % (2,702 sq. II.)	10% (2,000 sq. II.)	
Building Coverage	50% (7,600.5 sq. ft.)	28% (4,300 sq. ft.)	29% (4,460 sq. ft.)	Complies
Impervious Surface	60% (9,120.6 sq. ft.)	%26~	%26~	No Change
Open Space	20% (3,040.2 sq. ft.)	~3%	~3%	No Change
Landscape	20% (3,040.2 sq. ft.)	~3%	~3%	No Change
Setback - Front	5 ft.	5 ft.	5 ft.	Complies
Setback - Side	5 ft.	2.05 ft.	2.05 ft.	No Change
Setback – Street Side	7.5 ft.	7.5 ft.	7.5 ft.	Complies
ر امر مالی م				Variance
Selback - Real	15 ft.	1.3 ft.	1.3 ft.	Requested
Consumption Area	N/A	0	90 sq. ft.	Complies
Parking:				
auto	o	6	6	No Change
Handicap	_	_	1	No Change
bicycle	2.25	0	9	Complies

Standards for Considering Variances

Before any variance may be granted, the Planning Board and/or Board of Adjustment must find all of the following requirements are met:

- 1. Existence of special conditions or circumstances. That special conditions and circumstances exist which are peculiar to the land, structure or building involved and which are not applicable to other land, structures or buildings in the same zoning district.
 - The existing structure was constructed in 1969 to replace a former gas station. Special conditions exist due to the nature of the business; as a gas station is typically designed with the primary structure at the rear of the site allowing for vehicular traffic to flow through the front of the property. This site layout requires a variance to the rear setback to allow the construction of a small addition that will connect the accessory structure (currently used as bathrooms) to the primary structure. Bathrooms will be relocated inside and made ADA compliant. The accessory structure will become part of the principle structure requiring a variance to the rear setback.
- 2. Conditions not created by applicant. That the special conditions and circumstances do not result from the action or negligence of the applicant.
 - Conditions were not created by the applicant; the owner purchased the property "as-is" with the principle structure constructed in 1969 with a rear setback of 1.38 ft. Special conditions exist that are not a result from the action or negligence of the applicant. The applicant seeks to recognize the existing setbacks to allow the accessory structure to be incorporated into the principle structure and allow ADA accessible restrooms to be constructed inside the main building.
- 3. Special privileges not conferred. That granting the variance(s) requested will not confer upon the applicant any special privileges denied by the land development regulations to other lands, buildings or structures in the same zoning district.
 - No special privileges will be conferred by granting this variance given the specialized form of the site being reflective to its function.
- 4. Hardship conditions exist. That literal interpretation of the provisions of the land development regulations would deprive the applicant of rights commonly enjoyed by other properties in this same zoning district under the terms of this ordinance and would work unnecessary and undue hardship on the applicant.
 - <u>Hardship conditions exist; literal interpretation of the land development code creates a hardship as the LDRs do not take into consideration the specialized layout required for public fueling service stations.</u>
- 5. Only minimum variance(s) granted. That the variance(s) granted is/are the minimum variance(s) that will make possible the reasonable use of the land, building or structure.
 - The request is the minimum required to make possible reasonable use of the structure by allowing for a 134 sq. ft. addition to connect the primary and secondary structures. This will allow for a better design and will relocate the exterior bathrooms to the interior where they will be enlarged to comply with ADA requirements.

6. Not injurious to the public welfare. That granting of the variance(s) will be in harmony with the general intent and purpose of the land development regulations and that such variances will not be injurious to the area involved or otherwise detrimental to the public interest or welfare.

Granting of the variance would not be injurious to the public welfarae, but rather allows for a redesign of the restaurant/retail store to provide safer, accessible ADA bathrooms.

The variance will be in harmony with the general intent and purpose of the land development regulations by allowing for the continued reasonable use of the land and structure.

7. Existing nonconforming uses of other property shall not be considered as the basis for approval. That no other nonconforming use of neighboring lands, structures, or buildings in the same district, and that no other permitted use of lands, structures or buildings in other districts shall be considered grounds for the issuance of a variance.

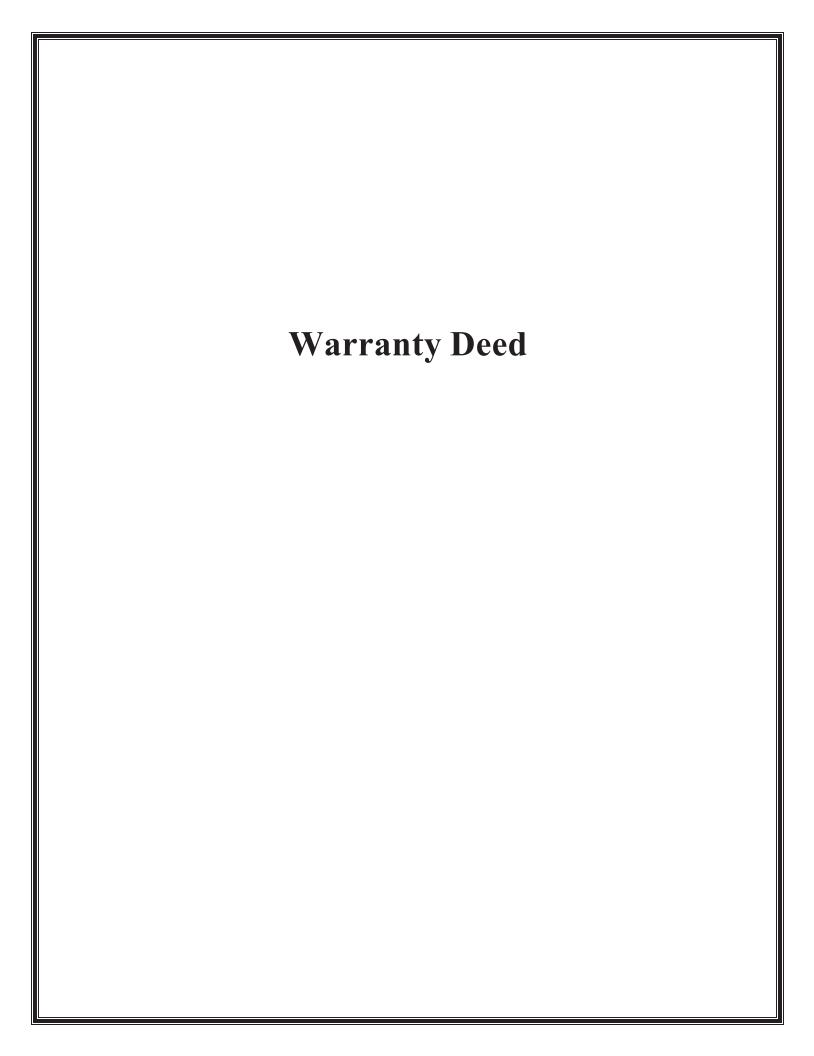
Existing nonconforming uses of other property are not considered in this application as the basis or grounds for the variance request.

The Planning Board and/or Board of Adjustment shall make factual findings regarding the following:

- That the standards established in Section 90-395 have been met by the applicant for a variance.
- That the applicant has demonstrated a "good neighbor policy" by contacting or attempting to contact all noticed property owners who have objected to the variance application, and by addressing the objections expressed by these neighbors. Please describe how you have addressed the "good neighbor policy."

REQUIRED SUBMITTALS: All of the following must be submitted in order to have a complete application. Please submit one paper copy and one electronic copy of all materials.

- 🛛 Correct application fee. Check may be payable to "City of Key West."
- ☑ Notarized verification form signed by property owner or the authorized representative.
- 🖄 Notarized authorization form signed by property owner, if applicant is not the owner.
- △ Copy of recorded warranty deed
- ☑ Property record card
- △ Signed and sealed survey
- 🛎 Site plan (plans MUST be signed and sealed by an Engineer or Architect)



Doc# 2063429 02/11/2016 11:08AM Filed & Recorded in Official Records of MONROE COUNTY AMY HEAVILIN

This Instrument prepared by & return to

Name:

Frances C. Lowe, Esq.

Guilday, Schwartz, Simpson, West, Hatch & Lowe, P.A.

Address:

68 A Feli Way

Crawfordville, Florida 32327

02/11/2016 11:08AM DEED DOC STAMP CL: Krys \$145,250.00

NOTE TO RECORDER: A DUPLICATE COUNTERPART OF THIS GENERAL WARRANTY DEED IS BEING RECORDED IN MIAMI-DADE COUNTY, FLORIDA. ALL DOCUMENTARY STAMP TAXES DUE IN CONNECTION WITH THE SALE OF REAL PROPERTY HEREIN ARE BEING PAID WITH THIS MONROE COUNTY RECORDATION.

GENERAL WARRANTY DEED

Doc# 2063429 Bk# 2781 Pg# 1779

Parties and Addresses

1.01. This General Warranty Deed (this "Deed") is made by and between Dion Commercial Properties, LLC, a Florida limited liability company, (the "Grantor"), whose principle business address is 638 United Street, Key West, Florida 33040, and LAND 10031, LLC as to a 11.077% interest, LAND 2708, LLC as to a 8.451% interest, LAND 113, LLC as to a 13.353% interest, LAND 1701, LLC as to a 11.077% interest, LAND 8601, LLC as to a 8.226% interest, LAND 7009, LLC as to a 9.644% interest, LAND 2421, LLC as to a 9.611% interest, LAND 4027, LLC as to a 13.410% interest, and LAND 8351, LLC as to a 15.151% interest, in Common among all of the aforelisted LLC's, all Virginia limited liability companies qualified to do business in Florida, (collectively the "Grantees"), whose principal business address is 4900 West Hundred Road, Chester, Virginia 23831.

Granting Clause

2.01. Grantor grants and conveys ownership of the property described below to Grantees, along with all of its rights and appurtenances, including any right, title, and interest of Grantor in adjacent streets, alleys, and rights-of-way.

Description of Property

- 3.01. The property consists of all the parcels of land and other structures on the land in the Counties of Miami-Dade and Monroe, of the State of Florida; (the "Property").
- 3.02. The legal description of the Property is described on Exhibit A attached to and incorporated herein.

Covenants by Grantor

- 5.01. Grantor makes the following covenants with Grantee:
 - (1) That Grantor is lawfully seized of the Property described in this Deed.
 - (2) That Grantor has the right to convey the Property described in this Deed to Grantee.
 - (3) That the Property is free from all former mortgages, judgments, executions, and all other encumbrances.
 - (4) That Grantor will warrant generally the Property conveyed by this Deed, so that Grantees will remain in peaceful ownership of the Property.
 - (5) That Grantees shall have quiet possession of the Property, and Grantees will not be disturbed in possession of or removed from the Property by persons who have claims against the Property.
 - (6) That Grantor will execute any further assurances as may be reasonably required by Grantees, to correct any defect in the title.

Exceptions, Reservations, and Restrictions

6.01. The conveyance of this Property is made subject to the exceptions, reservations and restrictions listed and outlined on **Exhibit B** attached hereto and incorporated herein.

Page 1 of 12
Dion Commercial Properties

Parties Bound by This Deed

7.01. The covenants made in this Deed are legally binding on Grantor and all who lawfully succeed to Grantor's rights and responsibilities, including Grantor's heirs, personal representatives, successors in interest, and assigns. These covenants may be enforced by Grantees and all future owners of the Property, including Grantees' heirs, personal representatives, successors in interest, and assigns.

IN WITNESS WHEREOF, Grantor has signed and sealed this General Warranty Deed on DION COMMERCIAL PROPERTIES, LLC, a Florida limited liability company By: Dion Partnership, Ltd., as Managing Member of Dion Commercial Properties, LLC By: Larry Dion Corporation, as General Partner of DionPartnership Ltd. By: Suzanne D. BANKS, as President STATE OF FLORIDA COUNTY OF MONYUE The foregoing instrument was acknowledged before me this 8 day of February, 2016, by SUZANNE D. BANKS, President of Larry Dion Corporation, General Partner of Dion Padnership, Ltd., managing member of Dion Commercial Properties, LLC, a Florida limited liability company, who is personally known to me or has produced \times as identification. personally known to me or has produced_ Jami E Musgrove

Lani E Musgrove LANI E. MUSGROVE Commission # FF 089665 Expires June 4, 2018
Bonded Thru Topy Fain Insurance 800 My Commission Expires: __

Doc# 2063429 Bk# 2781 Pg# 1781

EXHIBIT A LEGAL DESCRIPTION

The land referred to herein below is situated in the County of Miami-Dade, State of Florida, and is described as follows:

434 SW 1st Avenue, Homestead, Florida (Parcel ID: 10-7813-005-0020)

Lot 3, Brown's Re-Subdivision, according to the Map or Plat thereof as recorded in Plat Book 6, Page 60, of the Public Records of Miami-Dade County, Florida.

1500 North Krome Avenue, Homestead, Florida (Parcel ID: 10-7812-006-0011)

The East 145.00 feet of the South 250.00 feet of Block 1, of DOWNER PALMS DIVISION NO. 2, according to the Plat thereof, as recorded in Plat Book 14 at Page 28, of the Public Records of Miami-Dade County, Florida, being more particularly described as follows:

Beginning at the intersection of the South line of said Block 1 with a line that is 145.00 feet West of and parallel with the East line of said Block 1; thence run N90°00'00"E along the South line of said Block 1 for 119.91 feet to a point of curve; thence run Northeasterly along a circular curve concave to the Northwest having for its elements a radius of 25.00 feet and a central angle of 90°12'00" for an arc distance of 39.36 feet to a point of tangency with the East line of said Block 1; thence run N00°12'00"W along the East line of said Block 1 for 124.91 feet to a point; thence run N90°00'00"W for 145.00 feet to a point; thence run S00°12'00"E for 150.00 feet to the Point of Beginning.

16 North Krome Avenue, Florida City, Florida (Parcel IDs: 16-7824-000-0670; 16-7824-000-0761; 16-7824-000-0764)

From the Southeast corner of Section 24, Township 57 South, Range 38 East, Miami-Dade County, Florida, run North 50 feet and West 40 feet, for a Point of Beginning;

Thence run North along the West line of Krome Avenue, Florida City, as shown and designated on the Plat of INDUSTRIAL ADDITION NO. 2, according to the plat thereof, as recorded in Plat Book 30 at Page 80 of the Public Records of Miami-Dade County, Florida; a distance of 200 feet; thence run West parallel to the North line of Palm Avenue, a distance of 100 feet; thence run South, parallel to Krome Avenue, a distance of 40 feet; thence run West parallel to the North line of Palm Avenue, a distance of 100.36 feet; thence run South, parallel to Krome Avenue, a distance of 160 feet; thence run East along the North line of Palm Avenue, a distance of 200.36 feet to the Point of Beginning.

26917-29 S. Dixie Highway, Naranja, Florida (Parcel ID: 30-6933-006-0190)

Lots 6, 7, 8 and 9, Block 12, NARANJA PARK, SECOND ADDITION, according to the Plat thereof as recorded in Plat Book 60, at Page 67, of the Public Records of Miami-Dade County, Florida.

5 NE 15th Street, Homestead, Florida (Parcel ID: 10-7907-021-0580)

All of Lots 1 and 2 less the North 100 feet thereof and all of Lot 3 less the North 100 feet and East 15 feet thereof and also all of Lot 16 less the East 15 feet thereof and all of Lots 17 and 18, and all of Block 16, of DOWNER PALMS DIVISION NO. 1, according to the Plat thereof recorded in Plat Book 14, at Page 27, of the Public Records of Miami-Dade County, Florida, more particularly described as follows: Begin at a point on the West line of Lot 1, Block 16 of Downer Palms Division No. 1, according to the Plat thereof recorded in Plat Book 14, Page 27, of the Public Records of Miami-Dade County, Florida; said point being 100 feet South of, as measured at right angles to, the North line of said Lot 1 and its prolongation Westerly, thence run due South along the West line of Lots 1 and 18, Block 16, of said Downer Palms Division No. 1 for a distance 144.70 feet to the beginning of a tangential circular curve; thence run in a Southeasterly and Easterly direction along said curve having a radius of 25 feet through a

Page 3 of 12
Dion Commercial Properties

central angle of 90 degrees 00 minutes 15 seconds for an arc distance of 39.27 feet to the end of said curve; thence run North 89 degrees 59 minutes 45 seconds East along the South line of Lots 18, 17 and 16 Block 16 of said Downer Palms Division No. 1 for a distance of 111.13 feet to a point 15 feet West of, as measured at right angles to, the East line of Lot 16 Block 16 of said Downer Palms Division No. 1, thence run due North along a line parallel to and 15 feet West of, as measured at right angles to, the East line of Lot 16 Block 16 of said Downer Palms Division No. 1, for a distance of 169.70 feet to a point; said point being 100 feet South of, as measured at right angles to, the North line of Lots 1, 2 and 3, Block 16 of said Downer Palms Division No. 1, thence run South 89 degrees 59 minutes 45 seconds West along a line parallel to and 100 feet South of, as measured at right angles to, the North line of Lots 1, 2 and 3, Block 16 of said Downer Palms Division No. 1, for a distance of 136.13 feet to the Point of Beginning.

777 Homestead Boulevard, Homestead, Florida (Parcel ID: 10-7918-000-0220)

All that part of the South 208.71 feet of the West 208.71 feet of Tract 14, Block 3, Section 18, Township 57 South, Range 39 East, of MIAMI LAND DEVELOPMENT COMPANY SUBDIVISION according to the plat thereof recorded in Plat Book 5, at Page 10 of the Public Records of Miami-Dade County, Florida, lying East of the right-of-way of State Road No. 5 as shown on the plat thereof recorded in Plat Book 60 at Page 36, Sheet 3, of the Public Records of Miami-Dade County, Florida, more particularly described as follows:

Commencing at the S.W. corner of said Tract 14, being also the S.W. corner of the SE 1/4 of the SW 1/4 of SW 1/4 of Section 18; thence run East a distance of 63.36 feet along the South boundary of said Section 18 to the point of intersection with the arc of a curve, said point being the Point of Beginning of the Tract of land hereinafter described; thence run East along the South line of said Section 18, being also the South line of said Tract 14, a distance of 145.35 feet to a point; thence run N. 0°35′00″ W. along a line that is parallel, to the West boundary of said Tract 14 and parallel to the West boundary of SE 1/4 of the SW 1/4 of the SW 1/4 of said Section 18 a distance of 208.71 feet to a point; thence run West along a line that is parallel to the South boundary of said Section 18 and parallel to the South boundary of said Tract 14 a distance of 128.79 feet to the point of intersection with a circular curve, said curve being the Easterly Right-of-Way Line of State Road No. 5; thence run Southwesterly 209.21 feet along the arc of said curve having a radius of 3761.83 feet, and a central angle of 3°11′11″, and a chord bearing of S 3°26′44″ W to the Point of Beginning.

444 SW 1st Avenue, Homestead, Florida (Parcel ID: 10-7813-005-0040)

Lot 5, Brown's Re-Subdivision, according to the Map or Plat thereof as recorded in Plat Book 6, Page 60, of the Public Records of Miami-Dade County, Florida.

412 South Flagler Avenue, Homestead, Florida (Parcel ID: 10-7813-048-0010 and 10-7813-048-0020) and 458 South Flagler Avenue, Homestead, Florida (10-7813-048-0031)

Lots 1 through 6 inclusive of NELSON'S ADDITION TO HOMESTEAD, FLA., according to the Plat thereof, as recorded in Plat Book 1, at Page 94, of the Public Records of Dade County, Florida, less the area bounded by the North line of said Lot 1, and bounded by the Easterly line of said Lot 1, and bounded by a 15 foot radius arc, concave to the Southwest, said arc being tangent to both of the last described lines.

457 South Flagler Avenue, Homestead, Florida (Parcel ID: 10-7813-005-0050)

Lot 6 of Brown's Re-subdivision, according to the map or plat thereof, recorded in Plat Book 6, Page 60, of the Public Records of Dade County, Florida.

467 South Flagler Avenue, Homestead, Florida (Parcel ID: 10-7813-005-0030)

Lot 4, Brown's Re-Subdivision, according to the Map or Plat thereof as recorded in Plat Book 6, Page 60, of the Public Records of Miami-Dade County, Florida.

The land referred to herein below is situated in the County of Monroe, State of Florida, and is described as follows:

1409 Overseas Highway, Marathon, Florida (Parcel ID: 00326840-000000) 1415 Overseas Highway, Marathon, Florida (Parcel ID: 00326820-000000) 1417-1421 Overseas Highway, Marathon, Florida (Parcel ID: 00326810-000000)

Lots 3, 4, 5, and 6, Block 2, PARRISH SUBDIVISION, according to the plat thereof recorded in Plat Book 2, Page 18, of the Public Records of Monroe County, Florida.

451 Overseas Highway, Big Coppitt Key, FL (Parcel ID: 00121470-000000)

A parcel of land in a part of Government Lots 2 and 3, all in Section 22 Township 67 South, Range 26 East on BIG COPPITT KEY, Monroe County, Florida, and being more particularly described by metes and bounds as follows: Commencing at the intersection of the South line of Government Lot 3, Section 22, Township 67 South, Range 26 East, and the West line of Government Lot 2, Section 22, Township 67 South, Range 26 East, bear West along the South line of Government Lot 3 a distance of 15 feet to a point; thence at right angles bear North 101.2' to a point of intersection with the South property line of Lot 1 of Big Coppitt Subdivision according to a Survey by C. G. Bailey, Registered Surveyor, dated September 1, 1958; thence at right angles bear East along said South property line of Lot 1 of Big Coppitt Subdivision a distance of 60' to a point; thence at right angles bear South a distance of 7' to a point; thence bear East 45 degrees South to a point of intersection with a line running North from the Northerly right of way line of U.S. Highway No. 1, 105' East of and parallel to the West line of Government Lot 2, Section 22, Township 67 South, Range 26 East; thence bear South along said parallel line of the intersection with the Northerly right of way line of U.S. Highway No. 1; thence bear Westerly along the Northerly right of way line of U.S. Highway No. 1 to a point of intersection with the West line of Government Lot 2, Section 22, Township 67 South, Range 26 East; thence bear North along said West line of Government Lot 2, 119.94 feet back to the point of beginning.

Together with the Grant of Easement and Joint Use Agreement, dated April 27, 2015, and recorded on April 29, 2015 in Official Records Book 2737, Page 2103, Public Records of Monroe County, Florida.

Tract A, Big Coppitt Key, Florida (Parcel ID: 00151010-000000)

Tract "A", Amended Plat of COPPITT SUBDIVISION, located in Government Lot 5, Section 22, Township 67 South, Range 26 East, BIG COPPITT KEY, according to the plat thereof, recorded in Plat Book 4, Page 50, of the Public Records of Monroe County, Florida.

Lot 1, Gulfview, Big Coppitt Key, Florida (Parcel ID: 00153330-000000)

Lot 1 of GULF VIEW, according to the Plat thereof recorded in Plat Book 3, at Page 17 of the Public Records of Monroe County, Florida, said property being on Big Coppitt Key, together with improvements thereon.

Lot 2, Gulfview, Big Coppitt Key, Florida (Parcel ID: 00153340-000000)

Lot 2 of GULF VIEW, according to the Plat thereof recorded in Plat Book 3, at Page 17 of the Public Records of Monroe County, Florida, said property being on Big Coppitt Key, together with improvements thereon.

3228 Flagler Ave, Key West, Florida (Parcel ID: 00069040-000000)

In RIVIERA SHORES SUBDIVISION, a subdivision of a part of the City of Key West, according to plat thereof recorded in Plat Book 3, Page 148, Public Records of Monroe County, Florida;

Begin at the Northeast corner of Block 2 of said subdivision, thence run in a Southwesterly direction along the Southeasterly right-of-way line of Flagler Avenue a distance of 100 feet;

thence at a right angle and in a Southeasterly direction a distance of 120 feet to the Northwesterly right-of-way line of Riviera Drive; thence at a right angle and in a Northeasterly direction along the said Northwesterly right-of-way of Riviera Drive a distance of 100 feet to the corner of the intersection of the said Riviera Drive with Riviera Street; thence at a right angle and in a Northwesterly direction along the Southwesterly right-of-way line of Riviera Street a distance of 120 feet to the point of beginning.

Doc# 2063429 Bk# 2781 Pg# 1784

6203 Overseas Hwy, Marathon, Florida (Parcel ID: 00338730-000600)

A part of Tract 10 of EDMONDS ACREAGE TRACTS as recorded in Plat Book 2, Page 100, of the Public Records of Monroe County, Florida, and being more fully described as follows: From a point formed by the intersection of the West line of Government Lot 1, Section 11, Township 66 South, Range 32 East, and the Southerly boundary line of U.S. Highway No. 1, run Northeasterly along the Southerly boundary line of the said U.S. Highway No. 1 a distance of 498.1 feet to the point of beginning. From said point of beginning run due South a distance of 156.04 feet to a point; thence due West a distance of 104.44 feet to a point; thence due North a distance of 126.75 feet to a point; thence Northeasterly along the Southerly right-of-way line of U.S. Highway No. 1 a distance of 108.47 feet to the point of beginning.

6209 Overseas Highway, Marathon, Florida (Parcel ID: 00339960-000000)

Lots 1, 2, 3, and 4, inclusive in Block "C", SHERYL SUBDIVISION NO. 2, according to the Plat thereof as recorded in Plat Book 4, Page 43, of the Public Records of Monroe County, Florida; less that part of Lots 3 and 4 of Block C of SHERYL SUBDIVISION NO. 2 according to the Plat thereof as recorded in Plat Book 4 at Page 43 of the Public Records of Monroe County, Florida, being more particularly described as follows: Begin at the Northeast corner of said Lot 4; thence run S 0° 30'48" E, along the East line of said Lot 4, for 21.07 feet; thence run N 67° 31'05" W, through said Lots 4 and 3, for 32.46 feet to the point of intersection with the North line of said Lot 3; thence run N 73° 48'17" E along the North lines of said Lots 3 and 4, for 31.04 feet to the Point of Beginning.

81644 Overseas Hwy, Islamorada, Florida (Parcel ID: 00095130-000000)

On the Island of Upper Matecumbe, being a part of Government Lot 1, Section 32, Township 63 South, Range 37 East, according to a plat thereof made by George L. McDonald, C.E., recorded in Plat Book 1, Page 41, Public Records of Monroe County, Florida, as more particularly described as follows:

Commencing at a point on the Northwest side of the right of way of the Florida East Coast Railway Company, and now known as the Overseas Highway Road right of way, where the said land joins the Southwest boundary line of the Hugh Matheson property, and a/k/a Cephas Pinder property, and run thence along said Overseas Highway Road right of way in a Southwesterly direction 242 feet for a point of beginning; thence along said right of way in a Southwesterly direction 150 feet; thence at right angles in a Northwesterly direction 100 feet; thence at right angles in a Southeasterly direction 100 feet back to the point of beginning and out to said Overseas Highway right of way.

1127 (1124) Truman Avenue, Key West, Florida (Parcel ID: 00032360-000000)

On the Island of KEY WEST and being part of Tract 13, according to William A. Whitehead's Map of said Island, delineated in February, 829, more particularly described as follows:

Lots 1 and 2 and the Easterly 36 feet 11 inches of Lot 3, all in Block 1 of Tract 13, according to Gwynn's Diagram recorded in Deed Book "O", Page 195, Public Records of Monroe County, Florida.

24996 Overseas Highway, Summerland Key, Florida (Parcel ID: 00188900-000000)

Lot 1, Block 1, SUMMERLAND KEY COVE SUBDIVISION, according to the Plat thereof recorded in Plat Book 4, Page 35, of the Public Records of Monroe County, Florida.

Page 6 of 12 Dion Commercial Properties

3700 N. Roosevelt Blvd, Key West, Florida (Parcel ID: 00066080-000000)

A parcel of land on the ISLAND OF KEY WEST, Monroe County, Florida and is part of Parcel No. 3 according to "PLAT OF SURVEY (on two sheets) part of lands formerly owned by Key West Improvement, Inc." as recorded in Plat Book 4, Page 69, Monroe County Official Records and more particularly described as follows:

From the intersection of the West line of said Parcel #3 and the Southerly right-of-way (curb) line of Roosevelt Boulevard go North 84 degrees 14 minutes 40 seconds East along said Southerly right-of-way (curb) line a distance of 266.89 feet to a point which point is the point of beginning;

thence continue North 84 degrees 14 minutes 40 seconds East along said Southerly right-of-way (curb) line a distance of 150 feet to a point, thence South 05 degrees 45 minutes 20 seconds East a distance of 224.82 feet to a point; thence South 84 degrees 14 minutes 40 seconds West a distance of 150 feet to a point; thence North 05 degrees 45 minutes 20 seconds West a distance of 224.82 feet back to the point of beginning.

Less and except the property granted to the State of Florida Department of Transportation, described in Official Records Book 2593, Page 957, of the Public Records of Monroe County, Florida.

Doc# 2063429 Bk# 2781 Pg# 1785

EXHIBIT B EXCEPTIONS, RESERVATIONS and RESTRICTIONS

The land referred to herein below is situated in the County of Miami-Dade, State of Florida:

434 SW 1st Avenue, Homestead, Florida (Parcel ID: 10-7813-005-0020)

- 1. Ordinance Number 2006-06-26 recorded in Book 25166, Page 63.
- 2. Terms and conditions of any existing unrecorded lease(s), and all rights of lessee(s) and any parties claiming through the lessee(s) under the lease(s).

1500 North Krome Avenue, Homestead, Florida (Parcel ID: 10-7812-006-0011)

- Oil, gas and mineral reservations contained in Deed from Board of Commissioners of Everglades Drainage District, recorded in Deed Book 2476, Page 69; as affected by: Instrument, recorded in Book 958, Page 570.
- 2. Oil, gas and mineral reservations contained in that certain Special Warranty Deed, recorded in Book 14290, Page 997.
- Oil, gas and mineral reservations contained in that certain Special Warranty Deed, recorded in Book 18409, Page 3281.
- 4. Any claim that the Title is subject to a trust or lien created under The Perishable Agricultural Commodities Act (7 U.S.C. §§499a, et seq.) or the Poultry and Stockyards Act (7 U.S.C. §§181 et seq.) or under similar state laws.

16 North Krome Avenue, Florida City, Florida (Parcel ID: 16-7824-000-0670; 16-7824-000-0761; 16-7824-000-0764)

1. Any claim that the Title is subject to a trust or lien created under The Perishable Agricultural Commodities Act (7 U.S.C. §§499a, et seq.) or the Poultry and Stockyards Act (7 U.S.C. §§181 et seq.) or under similar state laws.

26917-29 S. Dixie Highway, Naranja, Florida (Parcel ID: 30-6933-006-0190)

- Restrictions as shown on the plat of NARANJA PARK, SECOND ADDITION, as recorded in Plat Book 60, Page(s) 67, including, but not limited to, provisions for the following: Wells and the re-subdivision of Lots, but deleting any covenant, condition or restriction indicating a preference, limitation or discrimination based on race, color, religion, sex, handicap, familial status or national origin to the extent such covenants, conditions or restrictions violate 42 USC 3604(c).
- 2. Terms and provisions contained in Unity of Title, recorded in Book 11082, Page 806.
- 3. Grant of Easement granted to John Van Rachmuth, recorded in Book 13200, Page 3622.
- 4. Covenant Running With The Land in favor of Metropolitan Dade County, recorded in Book 13656, Page 3897, but deleting any covenant, condition or restriction indicating a preference, limitation or discrimination based on race, color, religion, sex, handicap, familial status or national origin to the extent such covenants, conditions or restrictions violate 42 USC 3604(c).
- Covenant Running With The Land in favor of Metropolitan Dade County, recorded in Book 14311, Page 1666, but deleting any covenant, condition or restriction indicating a preference, limitation or discrimination based on race, color, religion, sex, handicap, familial status or national origin to the extent such covenants, conditions or restrictions violate 42 USC 3604(c).
- 6. Restrictions as set forth in Book 25754, Page 2274.
- 7. Agreement for Water and Sanitary Sewage Facilities recorded in Book 26655, Page 1434.
- 8. Covenant in favor of Miami-Dade County recorded in Book 26655, Page 1429.
- 9. Terms and conditions of the Unity of Title recorded in Book 26655, Page 1425.
- 10. Declaration of Covenants, Conditions and Restrictions recorded in Book 4339, Page 365, but deleting and covenant, condition or restriction indicating a preference, limitation or discrimination based on race, color, religion, sex, handicap, familial status or national origin to the extent such covenants, conditions or restrictions violate 42 USC 3604(c).

Page 8 of 12
Dion Commercial Properties

- 11. Terms and conditions of any existing unrecorded lease(s), and all rights of lessee(s) and any parties claiming through the lessee(s) under the lease(s).
- 12. Any claim that the Title is subject to a trust or lien created under The Perishable Agricultural Commodities Act (7 U.S.C. §§499a, et seq.) or the Poultry and Stockyards Act (7 U.S.C. §§181 et seq.) or under similar state laws.

Doc# 2063429 Bk# 2781 Pg# 1787

5 NE 15th Street, Homestead, Florida (Parcel ID: 10-7907-021-0580)

- 1. Ordinance No. 85-12-111 recorded in Book 12780, Page 877.
- 2. Any claim that the Title is subject to a trust or lien created under The Perishable Agricultural Commodities Act (7 U.S.C. §§499a, et seq.) or the Poultry and Stockyards Act (7 U.S.C. §§181 et seq.) or under similar state laws.

777 Homestead Boulevard, Homestead, Florida (Parcel ID: 10-7918-000-0220)

- 1. Covenant Running with the Land recorded in Book 26748, Page 2068.
- 2. Order of Taking by City of Homestead recorded in Book 28978, Page 717.
- 3. Terms and conditions of any existing unrecorded lease(s), and all rights of lessee(s) and any parties claiming through the lessee(s) under the lease(s).
- 4. Any claim that the Title is subject to a trust or lien created under The Perishable Agricultural Commodities Act (7 U.S.C. §§499a, et seq.) or the Poultry and Stockyards Act (7 U.S.C. §§181 et seq.) or under similar state laws.

444 SW 1st Avenue, Homestead, Florida (Parcel ID: 10-7813-005-0040)

- Reservations contained in Deed from Board of Commissioners of Everglades Drainage District, filed in Deed Book 3071, Page 301.
- Reservations unto the State of Florida for oil, gas, minerals, fissionable materials and 200 foot State Road Right of Way as contained in Deed recorded in Deed Book 3071, Page 304. Note: The right of entry and exploration has been released pursuant to S270.11, F.S.
- 3. Ordinance Number 2006-06-26 recorded in Book 25166, Page 63.

412 South Flagler Avenue, Homestead, Florida (Parcel ID: 10-7813-048-0010 and 10-7813-048-0020) and 458 South Flagler Avenue, Homestead, Florida (10-7813-048-0031)

- Covenant running with the land in favor of Metropolitan Dade County, recorded in Book 12438, Page 1998, but deleting any covenant, condition or restriction indicating a preference, limitation or discrimination based on race, color, religion, sex, handicap, familial status or national origin to the extent such covenants, conditions or restrictions violate 42 USC 3604(c).
- 2. Ordinance Number 2006-06-26 recorded in Book 25166, Page 63

457 South Flagler Avenue, Homestead, Florida (Parcel ID: 10-7813-005-0050)

- 1. Reservations unto the State of Florida for oil, gas, minerals, fissionable materials and 200 foot State Road Right of Way as contained in Deed recorded in Deed Book 2847, Page 65. Note: The right of entry and exploration has been released pursuant to S270.11, F.S.
- 2. Ordinance Number 2006-06-26 recorded in Book 25166, Page 63.

467 South Flagler Avenue, Homestead, Florida (Parcel ID: 10-7813-005-0030)

- Reservations contained in Deed from Board of Commissioners of Everglades Drainage District, filed in Deed Book 3071, Page 306.
- 2. Ordinance Number 82-04-26 recorded in Book 11443, Page 1720
- Reservations unto the State of Florida for oil, gas, minerals, fissionable materials and 200 foot State Road Right of Way as contained in Deed recorded in Deed Book 3071, Page 308. Note: The right of entry and exploration has been released pursuant to \$270.11, F.S.
- 4. Ordinance Number 2006-06-26 recorded in Book 25166, Page 63.

The land referred to herein below is situated in the County of Monroe, State of Florida:

1409 Overseas Highway, Marathon, Florida (Parcel ID: 00326840-000000)
1415 Overseas Highway, Marathon, Florida (Parcel ID: 00326820-000000)
1417-1421 Overseas Highway, Marathon, Florida (Parcel ID: 00326810-000000)

- 1. Sewer Lateral Wastewater Easement recorded in Book 2647, Page 1290.
- 2. Planning Commission Resolution No. PC01-05-05 recorded in Book 1706, Page 189.
- 3. Any claim that the Title is subject to a trust or lien created under The Perishable Agricultural Commodities Act (7 U.S.C. §§499a, et seq.) or the Poultry and Stockyards Act (7 U.S.C. §§181 et seq.) or under similar state laws.

451 Overseas Highway, Big Coppitt Key, FL (Parcel ID: 00121470-000000)

- 1. Easement according to instrument recorded in Book 457, Page 758.
- 2. Easement according to instrument recorded in Book 457, Page 759.
- 3. Terms and provisions contained in Instrument, recorded in Book 668, Page 43.
- 4. Terms and provisions contained in Instrument, recorded in Book 787, Page 234.
- Notice of Environmental Resource or Surface Water Management Permit recorded in Book 2460, Page 131.
- 6. Any claim that the Title is subject to a trust or lien created under The Perishable Agricultural Commodities Act (7 U.S.C. §§499a, et seq.) or the Poultry and Stockyards Act (7 U.S.C. §§181 et seq.) or under similar state laws.

Tract A, Big Coppitt Key, Florida (Parcel ID: 00151010-000000)

- 1. Easement, according to instrument recorded in Book 390, Page 946.
- 2. Easement, according to instrument recorded in Book 457, Page 758.
- 3. Easement, according to instrument recorded in Book 457, Page 759.
- 4. Terms and provisions contained in Instrument, recorded in Book 668, Page 43.
- 5. Terms and provisions contained in Instrument, recorded in Book 787, Page 234.
- Notice of Environmental Resource or Surface Water Management Permit recorded in Book 2460, Page 131.

Lot 1, Gulfview, Big Coppitt Key, Florida (Parcel ID: 00153330-000000)

- 1. Easement, according to instrument recorded in Book 457, Page 758.
- 2. Easement, according to instrument recorded in Book 457, Page 759.
- 3. Terms and provisions contained in Instrument, recorded in Book 668, Page 43.
- 4. Terms and provisions contained in Instrument, recorded in Book 787, Page 234.
- 5. Grant of Easement and Joint Use Agreement recorded in Book 2737, Page 2103.
- Notice of Environmental Resource or Surface Water management Permit recorded in Book 2460, Page 131.

Lot 2, Gulfview, Big Coppitt Key, Florida (Parcel ID: 00153340-000000)

- 1. Easement, according to instrument recorded in Book 457, Page 758.
- 2. Easement, according to instrument recorded in Book 457, Page 759.
- 3. Terms and provisions contained in Instrument, recorded in Book 668, Page 43.
- 4. Terms and provisions contained in Instrument, recorded in Book 787, Page 234.

3228 Flagler Ave, Key West, Florida (Parcel ID: 00069040-000000)

- Declaration of Covenants, Conditions and Restrictions recorded in Book 69, Page 381, but deleting any covenant, condition or restriction indicating a preference, limitation or discrimination based on race, color, religion, sex, handicap, familial status or national origin to the extent such covenants, conditions or restrictions violate 42 USC 3604(c).
- 2. Any claim that the Title is subject to a trust or lien created under The Perishable Agricultural Commodities Act (7 U.S.C. §§499a, et seq.) or the Poultry and Stockyards Act (7 U.S.C. §§181 et seq.) or under similar state laws.

Page 10 of 12
Dion Commercial Properties

 Terms and conditions of any existing unrecorded lease(s), and all rights of lessee(s) and any parties claiming through the lessee(s) under the lease(s).

6203 Overseas Hwy, Marathon, Florida (Parcel ID: 00338730-000600)

1. Any claim that the Title is subject to a trust or lien created under The Perishable Agricultural Commodities Act (7 U.S.C. §§499a, et seq.) or the Poultry and Stockyards Act (7 U.S.C. §§181 et seq.) or under similar state laws

| Doct 2063429 | Ref 2781 | Pg# 1789 | 1789 | 1789 | 1789 | 1789 | 1789 | 1789 | 1789 | 1789 | 1789 | 1789 | 1789 | 1789 | 1789 | 1789 | 1789 | 1789 | 1789 | 1789 | 1789 | 1789 | 1789 | 1789 | 1789 | 1789 | 1789 | 1789 | 1789 | 1789 | 1789 | 1789 | 1789 | 1789 | 1789 | 1789 | 1789 | 1789 | 1789 | 1789 | 1789 | 1789 | 1789 | 1789 | 1789 | 1789 | 1789 | 1789 | 1789 | 1789 | 1789 | 1789 | 1789 | 1789 | 1789 | 1789 | 1789 | 1789 | 1789 | 1789 | 1789 | 1789 | 1789 | 1789 | 1789 | 1789 | 1789 | 1789 | 1789 | 1789 | 1789 | 1789 | 1789 | 1789 | 1789 | 1789 | 1789 | 1789 | 1789 | 1789 | 1789 | 1789 | 1789 | 1789 | 1789 | 1789 | 1789 | 1789 | 1789 | 1789 | 1789 | 1789 | 1789 | 1789 | 1789 | 1789 | 1789 | 1789 | 1789 | 1789 | 1789 | 1789 | 1789 | 1789 | 1789 | 1789 | 1789 | 1789 | 1789 | 1789 | 1789 | 1789 | 1789 | 1789 | 1789 | 1789 | 1789 | 1789 | 1789 | 1789 | 1789 | 1789 | 1789 | 1789 | 1789 | 1789 | 1789 | 1789 | 1789 | 1789 | 1789 | 1789 | 1789 | 1789 | 1789 | 1789 | 1789 | 1789 | 1789 | 1789 | 1789 | 1789 | 1789 | 1789 | 1789 | 1789 | 1789 | 1789 | 1789 | 1789 | 1789 | 1789 | 1789 | 1789 | 1789 | 1789 | 1789 | 1789 | 1789 | 1789 | 1789 | 1789 | 1789 | 1789 | 1789 | 1789 | 1789 | 1789 | 1789 | 1789 | 1789 | 1789 | 1789 | 1789 | 1789 | 1789 | 1789 | 1789 | 1789 | 1789 | 1789 | 1789 | 1789 | 1789 | 1789 | 1789 | 1789 | 1789 | 1789 | 1789 | 1789 | 1789 | 1789 | 1789 | 1789 | 1789 | 1789 | 1789 | 1789 | 1789 | 1789 | 1789 | 1789 | 1789 | 1789 | 1789 | 1789 | 1789 | 1789 | 1789 | 1789 | 1789 | 1789 | 1789 | 1789 | 1789 | 1789 | 1789 | 1789 | 1789 | 1789 | 1789 | 1789 | 1789 | 1789 | 1789 | 1789 | 1789 | 1789 | 1789 | 1789 | 1789 | 1789 | 1789 | 1789 | 1789 | 1789 | 1789 | 1789 | 1789 | 1789 | 1789 | 1789 | 1789 | 1789 | 1789 | 1789 | 1789 | 1789 | 1789 | 1789 | 1789 | 1789 | 1789 | 1789 | 1789

6209 Overseas Highway, Marathon, Florida (Parcel ID: 00339960-000000)

- 1. Terms and provisions contained in Instrument, recorded in Book 668, Page 43.
- 2. Deed to State Road Department, recorded in Book 368, Page 630.
- 3. Terms and conditions of Settlement Agreement, recorded in Book 1383, Page 1790.
- 4. Declaration of Covenants, Conditions and Restrictions recorded in Book 121, Page 304, but deleting any covenant, condition or restriction indicating a preference, limitation or discrimination based on race, color, religion, sex, handicap, familial status or national origin to the extent such covenants, conditions or restrictions violate 42 USC 3604(c).
- 5. Terms and conditions of any existing unrecorded lease(s), and all rights of lessee(s) and any parties claiming through the lessee(s) under the lease(s).

81644 Overseas Hwy, Islamorada, Florida (Parcel ID: 00095130-000000)

 Any claim that the Title is subject to a trust or lien created under The Perishable Agricultural Commodities Act (7 U.S.C. §§499a, et seq.) or the Poultry and Stockyards Act (7 U.S.C. §§181 et seq.) or under similar state laws.

1127 (1124) Truman Avenue, Key West, Florida (Parcel ID: 00032360-000000)

- Subject to Restrictions imposed on property lying within the Historical Preservation Area
 of the City of Key West. Subject premises are within this area as stated in Executive Office
 of the Governor Administration Commission Chapter 27F-15 Land Planning Boundary
 and Principles for Guiding Development For the City of Key West recorded in OR Book
 901, Page 201.
- City of Key West Area of Critical State Concern, Rule 27F-15, of the Florida Administrative Code, adopted by the Administration Commission pursuant to Section 380.05 F.S. on February 7, 1984, effective February 28, 1994, recorded in Book 906, Page 200-208, of the Public Records of Monroe County, Florida.
- Subject to City Ordinance No. 81-43 and Amendment 82-5 thereof, which provides for the assessment and collection of waste in the City of Key West, Monroe County, Florida.
- 4. Any claim that the Title is subject to a trust or lien created under The Perishable Agricultural Commodities Act (7 U.S.C. §§499a, et seq.) or the Poultry and Stockyards Act (7 U.S.C. §§181 et seq.) or under similar state laws.

24996 Overseas Highway, Summerland Key, Florida (Parcel ID: 00188900-000000)

- Declaration of Covenants, Conditions and Restrictions recorded in Book 110, Page 497, but deleting any covenant, condition or restriction indicating a preference, limitation or discrimination based on race, color, religion, sex, handicap, familial status or national origin to the extent such covenants, conditions or restrictions violate 42 USC 3604(c).
- 2. Resolution No. 197-2012 recorded in Book 2588, Page 739.
- 3. Any claim that the Title is subject to a trust or lien created under The Perishable Agricultural Commodities Act (7 U.S.C. §§499a, et seq.) or the Poultry and Stockyards Act (7 U.S.C. §§181 et seq.) or under similar state laws.

3700 N. Roosevelt Blvd, Key West, Florida (Parcel ID: 00066080-000000)

- 1. Terms and conditions of the Right of Entry Agreement recorded in Book 1414, Page 2192.
- 2. The fact, as disclosed by that certain document or documents recorded in Book 1414, Page 2192, that some violation of the environmental protection laws may have occurred, which may affect the land.
- 3. Terms and Conditions as set forth in Deed recorded in Book 2593, Page 957.
- 4. Easement recorded in Book 93, Page 562.
- 5. Any claim that the Title is subject to a trust or lien created under The Perishable Agricultural Commodities Act (7 U.S.C. §§499a, et seq.) or the Poultry and Stockyards Act (7 U.S.C. §§181 et seq.) or under similar state laws.

Doc# 2063429 Bk# 2781 Pg# 1790

MONROE COUNTY OFFICIAL RECORDS

Property Record Card	

qPublic.net Monroe County, FL

Summary

Parcel ID 00032360-000000 1033146 Account # Property ID 1033146 10KW

Millage Group

1124 TRUMAN Ave, KEY WEST Location Address

Legal Description

KW GWYNN SUB 0-195 ALL LOTS 1-2 AND THE NELY 36 FT 11 INCHES OF LOT 3 SQR 1 TR 13 OR414-297/302 OR415-336/338 OR417-572/577 OR826-2357/2362

OR1913-1673/74 OR2781-1779/90 (Note: Not to be used on legal documents)

Neighborhood 32080

Property Class

SERVICE STATION (2600)

Subdivision Sec/Twp/Rng

05/68/25 Affordable No

Housing



Owner

LAND 10031 LLC 4900 W Hundred Rd Chester VA 23831

LAND 2708 LLC

LAND 1701 LLC

LAND 7009 LLC

LAND 4027 LLC

LAND 8601 LLC

LAND 8351 LLC

LAND 2421 LLC

LAND 113 LLC

Valuation

	2017	2016	2015	2014
+ Market Improvement Value	\$291,623	\$299,489	\$314,874	\$314,874
+ Market Misc Value	\$46,656	\$47,090	\$22,483	\$20,440
+ Market Land Value	\$1,033,668	\$582,369	\$514,803	\$514,803
= Just Market Value	\$1,371,947	\$928,948	\$852,160	\$850,117
= Total Assessed Value	\$1,371,947	\$928,948	\$852,160	\$850,117
- School Exempt Value	\$0	\$0	\$0	\$0
= School Taxable Value	\$1,371,947	\$928,948	\$852,160	\$850,117

Land

Land Use	Number of Units	Unit Type	Frontage	Depth	
(2600)	15,201.00	Square Foot	103	148	

Commercial Buildings

1 STY STORE-B / 11B Style

Gross Sq Ft 4,519 Finished Sq Ft 2,584 Perimiter 0 Stories Interior Walls **Exterior Walls** C.B.S. Quality 400 () Roof Type

Roof Material

Exterior Wall1 C.B.S.

Exterior Wall2 Foundation Interior Finish **Ground Floor Area** Floor Cover **Full Bathrooms** Half Bathrooms 0 **Heating Type** Year Built 1969 Year Remodeled

Effective Year Built 1995

Code	Description	Sketch Area	Finished Area	Perimeter
CAN	CANOPY	1,598	0	0
DUF	FIN DET UTILIT	98	0	0

Code	Description	Sketch Area	Finished Area	Perimeter
FLA	FLOOR LIV AREA	2,584	2,584	0
OPU	OP PR UNFIN LL	239	0	0
TOTAL		4 519	2 584	0

Yard Items

Description	Year Built	Roll Year	Quantity	Units	Grade
FENCES	1975	1976	1	201 SF	3
PATIO	1971	1972	1	10000 SF	2
FENCES	2012	2013	1	1470 SF	2

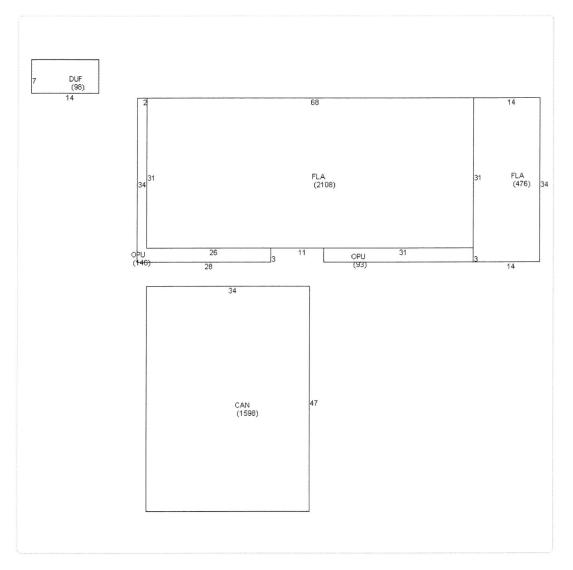
Sales

Sale Date	Sale Price	Instrument	Instrument Number	Deed Book	Deed Page	Sale Qualification	Vacant or Improved
2/8/2016	\$20,750,000	Warranty Deed		2781	1779	37 - Unqualified	Improved

Permits

Notes ≑	Permit Type	Amount	Date Completed	Date Issued	Number
REMOVE & REPLACE ROTTEN WOOD FACIA	Commercial	\$1,900		1/20/2016	16-0228
REMOVE 17.5LF OF ALUMINUM STORE FRONT AND REPLACE WITH CMV WALL (ALUMINUM STORE FRONT, GLASS EXTERIOR WALL)	Commercial	\$25,850	4/6/2016	2/10/2014	13-4465
WIRE NEW COOLER DOORS VIA EXISTING WIRING. DOORS INSTALLED BY OTHERS.	Commercial	\$1,000	4/6/2016	10/17/2013	13-4460
DISCONNECT AND RECONNECT ELECTRICAL SIGN, TWO SETS OF ILLUMINATED CHANNEL LETTERS.	Commercial	\$500	4/6/2016	10/15/2013	13-4281
INSTALL VINYL STICK ON WHITE PANELS ON FRONT OF STORE AND TWO SETS OF ILLUMINATED CHANNEL LETTERS WITH TRIMARK	Commercial	\$2,700	4/6/2016	10/15/2013	13-4284
FUEL DISPENSER REPLACEMENT	Commercial	\$300		2/15/2006	06-0701
ELECTRIC FOR ID SIGN	Commercial	\$300	9/27/2006	1/15/2006	05-5812
SEWER LINING - 52'	Commercial	\$2,150	11/9/2004	4/12/2004	04-1140
SEWER LINING - 46'	Commercial	\$2,250	11/8/2004	4/12/2004	04-1157
CHANGEOUT HOOD	Commercial	\$4,800	11/29/1999	3/11/1999	9900883
SECURITY ALARM SYSTEM	Commercial	\$555	12/31/1998	4/30/1998	9801109
REPLACE DISPENSER PANS	Commercial	\$2,000	12/31/1998	4/13/1998	9801096
SIGN	Commercial	\$8,000	8/1/1996	6/1/1996	9602313
PAINTING	Commercial	\$1	8/1/1996	2/1/1996	9600919

Sketches (click to enlarge)



Photos





Map




No data available for the following modules: Buildings, Mobile Home Buildings, Exemptions.

The Monroe County Property Appraiser's office maintains data on property within the County solely for the purpose of fulfilling its responsibility to secure a just valuation for ad valorem tax purposes of all property within the County. The Monroe County Property Appraiser's office cannot guarantee its accuracy for any other purpose. Likewise, data provided regarding one tax year may not be applicable in prior or subsequent years. By requesting such data, you hereby understand and agree that the

Last Data Upload: 5/1/2018, 5:06:53 AM



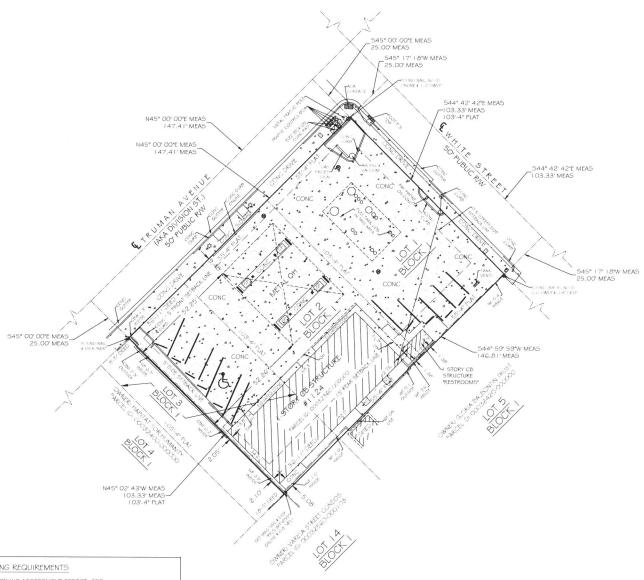


ALTA / NSPS LAND TITLE SURVEY



LOCATION MAP - NTS SEC. 05-T685-R25E

ASSUMED



ZONING REQUIREMENTS

WITH REFERENCE TO THE GRS GROUP'S ZONING ASSESSMENT REPORT, FOR: I 124 Truman Avenue, Key West, Fl; Final Report (revised); Dated: April 8, 2016, Site# 23096

Building Setback Requirements:
 A Front: 5 Feet; No accessory structures
 b. Street Side: 7.5 Feet; No accessory structures
 c. Side: 5 Feet; No accessory structures
 d. Rean: 15 Feet; 5 Feet for accessory structures and no more than 30% of yard.

nong responsivements:

A Parking Space Formula: Offices: Retail Stores and Service Establishments: I Space per 300 Square Feet
of Gross Floor Area (2632/300=9)

b. Parking Spaces Required: 9 Total Parking Spaces
- Exching Parking Spaces: 9 Total Parking Spaces

10 20

*VERIFY ORIGINAL SCALE OF 2"

TOTAL AREA = 15.200.95 SQFT ± 0.35 ACRES±

Ç.

SYMBOL LEGEND

TITLE REVIEW NOTES

WITH REFERENCE TO THE FIRST AMERICAN TITLE INSURANCE COMPANY COMMITMENT FOR TITLE INSURANCE, CUSTOMER REFERENCE NO. 15-1283, FIRST AMERICAN FILE NO. 1056-3482606, EFFECTIVE DATE: DECEMBER 10, 2015 AT 8:00 AM, I HERBY CERTIFY AS FOLLOWS:

I. FART II:
ems, encombrances, adverse claims or other matters, if any, created, first appearing in the public records or attaching subsequent to the effective date but prior to the date the insured acquires for value of record the estate or interest or mortgage thereon covered by this Commitment. — NOT A SURVEY MATTER, unterests, or claims of parties in prosessions of the land not shown by the public records. — NOT A SURVEY MATTER and output of the land not shown by the public records. — NOT A SURVEY MATTER and output of the land of shown by the public records. — NOT A SURVEY MATTER.

Achieved, in the processing of the land of the land of the land of the land output of the land. — DEPICTED ON a science of the land o

Any depote as to the boundaries caused by a change in the location of any water body within or adjacent to the land prince to Date of Policy, and any adverse claim to all or part of the land that is, at Date of Policy, and any adverse claim to all or part of the land that is, at Date of Policy, and any adverse claim to all or part of the land that is, at Date of Policy, and any adverse claim to all or part of the land that is, at Date of Policy, and any adverse claim to all or part of the land that is, at Date of Policy, and any adverse claim to all or part of the land that is an appropriate property of the land that is a part of the

NOT A SURVEY MATTER
 Any claim that the Title is subject to a trust or lien created under The Perchabbe Agricultural Commodates Act (7 U.S.C. \$4480s. rd. 5c., c) inder the Pointry and Stockyards Act (7 U.S.C. \$4180s. rd. 7c.).
 Any claim that the Title is subject to a trust or lien created under The Perchabbe Agricultural Commodates Act (7 U.S.C. \$4480s. rd. 7c.).
 Subject to Restrictions imprised on property lying within the Historical Preservation Area of the Gity of Key West. Subject premises are within this area as stated in Executive Office of the Givernor Administration Commission Chapter 27F-15 Land Flaming Disordary and Timosples for Giuding Development for the City of Key West recorded in Blook 906, Page 200.
 DOCUMENT AFFECTS SUBJECT PROPERTY BUT NOT A SURVEY MATTER.
 Gity of Key West Area of Critical State Concern, Rule 27F-15, of the Florida Administrative Code, adopted by the Administration Commission pursuant to Section 380,05 F.S. on February 7, 1984, effective February 28, 1994, recorded in Book 906, Page 200 208, of the Public Records of Monroe County, Florida. DOCUMENT AFFECTS SUBJECT PROPERTY BUT NOT A SURVEY MATTER.

Subject to City Ordinance No. 81-43 and Amendment 82.5 thereof, which provides for the assessment and collection of waste in the City of Key West, Monroe County, Florida. DOCUMENT AFFECTS SUBJECT PROPERTY BUT NOT A SURVEY MATTER.

LEGAL DESCRIPTION

"PARCEL 10" - WITH REFERENCE TO THE FIRST AMERICAN TITLE INSURANCE COMPANY EXHIBIT A, CUSTOMER REFERENCE NO.15-1283. FIRST AMERICAN FILE NO. 1056-348260G, EFFECTIVE DATE; DECEMBER 10, 2015 AT 8:00 AM:

On the Island of KEY WEST and being part of Tract 13, according to William A. Whitehead's Map of said Island, delineated in February, 829, more particularly described as follows: Lots I and 2 and the Easterly 36 feet 11 inches of Lot 3, all in Block | of Tract 13, according to Gwynn's Diagram recorded in Deed Book "O". Page 195, Public Records of Monroe County, Flonds.

SURVEYOR NOTES

SURVEYOR NOTES

BEARING BASE: ALL BEARINGS ARE BASED ON NAS'000'00" ASSUMED ALONG THE CENTERLINE OF TRUMAN AVENUE.

ALL ANGLES DEPICTED ARE 90 DEGREES UNLESS OTHERWISE INDICATED.

ALL UNITS ARE SHOWN IN SURVEY PET.

ADDRESS: 1124 TRUMAN AVENUE. REP WEST, FL 33040.

FLOOD ZONE CLASSIFICATION. COMMUNITY NOT: 120166; MAP NOT: 12087C-1516K; MAP DATE: 02-18-05; FIRM REVISION DATE: 06-05-15; FLOOD ZONE CLASSIFICATION. COMMUNITY NOT: 120166; MAP NOT: 12087C-1516K; MAP DATE: 02-18-05; FIRM REVISION DATE: 06-05-15; FLOOD ZONE S-SHADED BASE ELEVATION: NA

THE CURRENT ZONNS CLASSIFICATION AND BUILDING SCHACK REQUIREMENTS, HEIGHT AND FLOOR SPACE AREA RESTRICTIONS AS SIT TORTH IN THAT CLASSIFICATION. OF THE SUBJICT REPORTEY AND INDICATED ON THE SURVEY, REPERINGON FLE SAD REPORT SHOWING SHOULD SUPPLIED TO FLOORIDA KE'S SURVEYING BY THE CLIENT ANDOR THER ACOUNT.

SOURAE FOOTAGE OF DETEROIS PROTESTING OF SURVEYING BY THE CLIENT ANDOR THER ACOUNT.

SOURAE FOOTAGE OF DETEROIS PROTESTING OF SURVEYING SHOULD SHEET SHOW THE SUBJUDING SHOULD SHEET SHOULD SHEET SHOULD SHEET SHOULD SHEET SHOULD SHEET ADON'T THE ADJACENT GRADE. MEASURED ON THE NORTHWASTERN SIDE OF THE BUILDING SHEET SHOULD SHEET SHOULD SHEET ADON'T THE ADJACENT GRADE. MEASURED ON THE NORTHWASTERN SIDE OF THE BUILDING SHEET SHOULD SHEET SHEET SHOULD SHEET SHEET SHOULD SHEET SHOULD SHEET SHOULD SHEET SHEET SHOULD SHE SUBJECT REPORTENT SHOW ON THE SHERING SPACE.

THE LOCALION OF UTILITIES SHISHING ON ONE SERVICION FOR SUBJECT REPORTENT SHOWN ON THE SHERWEY SHOULD SHEET SHEET OR SHE WAS NO OBSERVED EVEN EXCELDED SHEET OR SHE WAS NO OBSERVED EVEN EXCELDED SHEET OR SHE WAS NO OBSERVED EVEN EXCELDED SHEET OR SHE WAS CONSTRUCTION OR REPAIRS AT THE TIME OF THE SHREY.

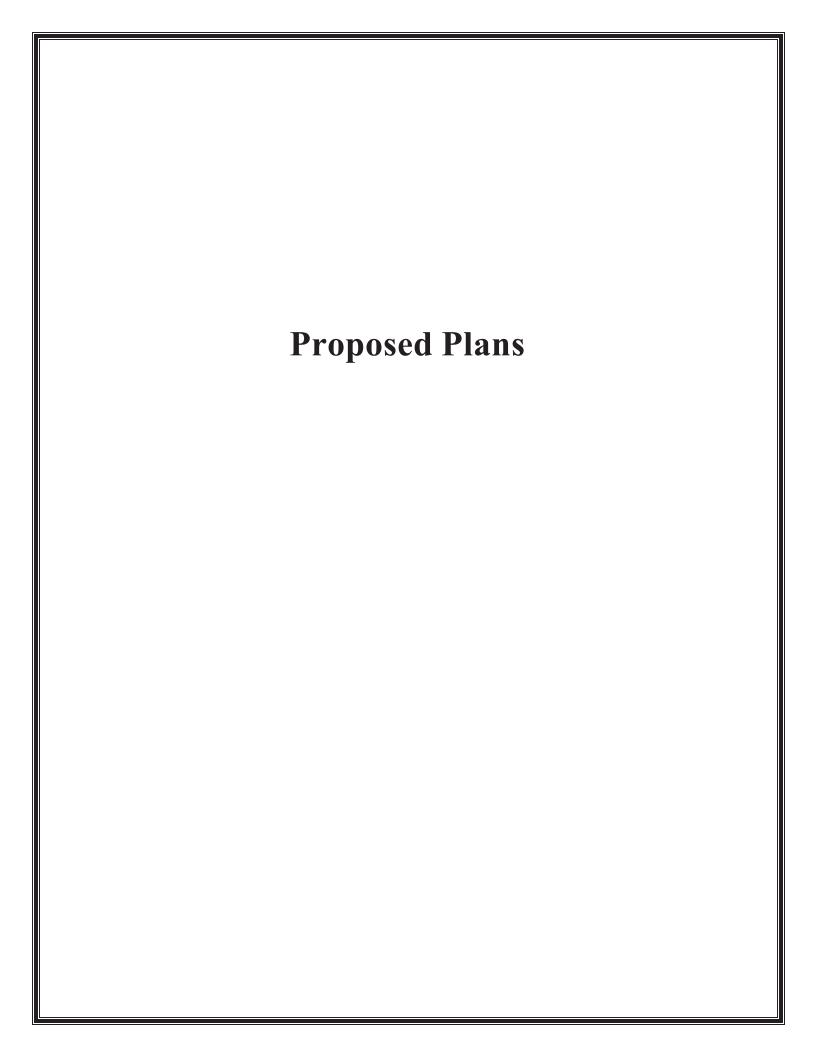
IT THERE WAS NO OBSERVED EVEN EXCELDED SHE SHE AS SOLD WAS CONTRIBUT

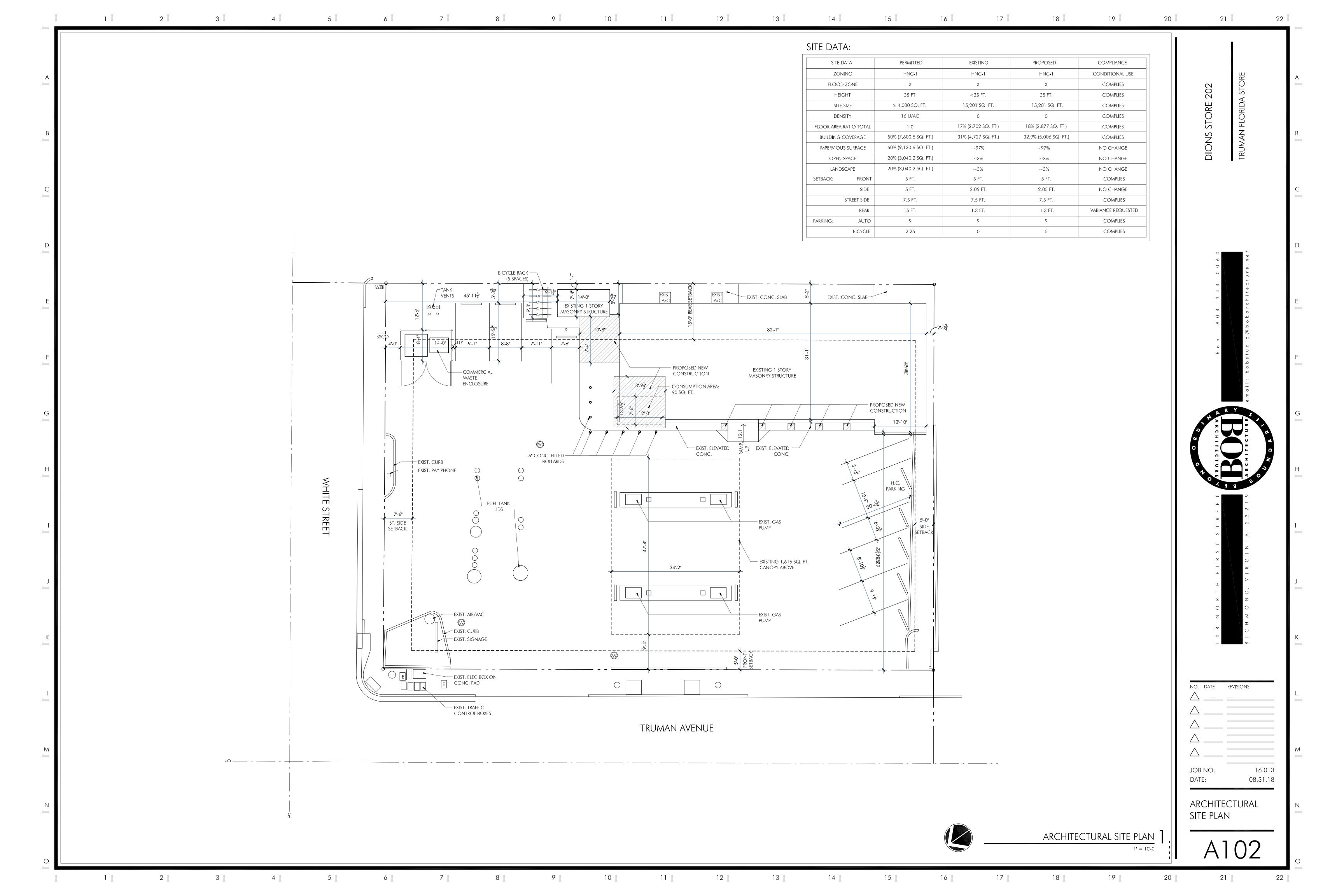
THIS IS TO CERTIFY THAT THIS MAP OR PLAT AND THE SURVEY ON WHICH IT IS BASED WERE MADE IN ACCORDANCE WITH THE 2016 MIRINALM STANDARD DETAIL REQUIREMENTS FOR ALTA LINES IS AND THE SURVEY'S JOINTY ESTANDARD DETAIL ADDITED BY ALTA AND MISTS, AND INCLUDES IT THIS SURVEY'S JOINTY ESTANDARD MICHIES AND INCLUDES IT THIS SURVEY AND THE PIET OF THE PIET OF THE SURVEY AND THE PIET OF THE

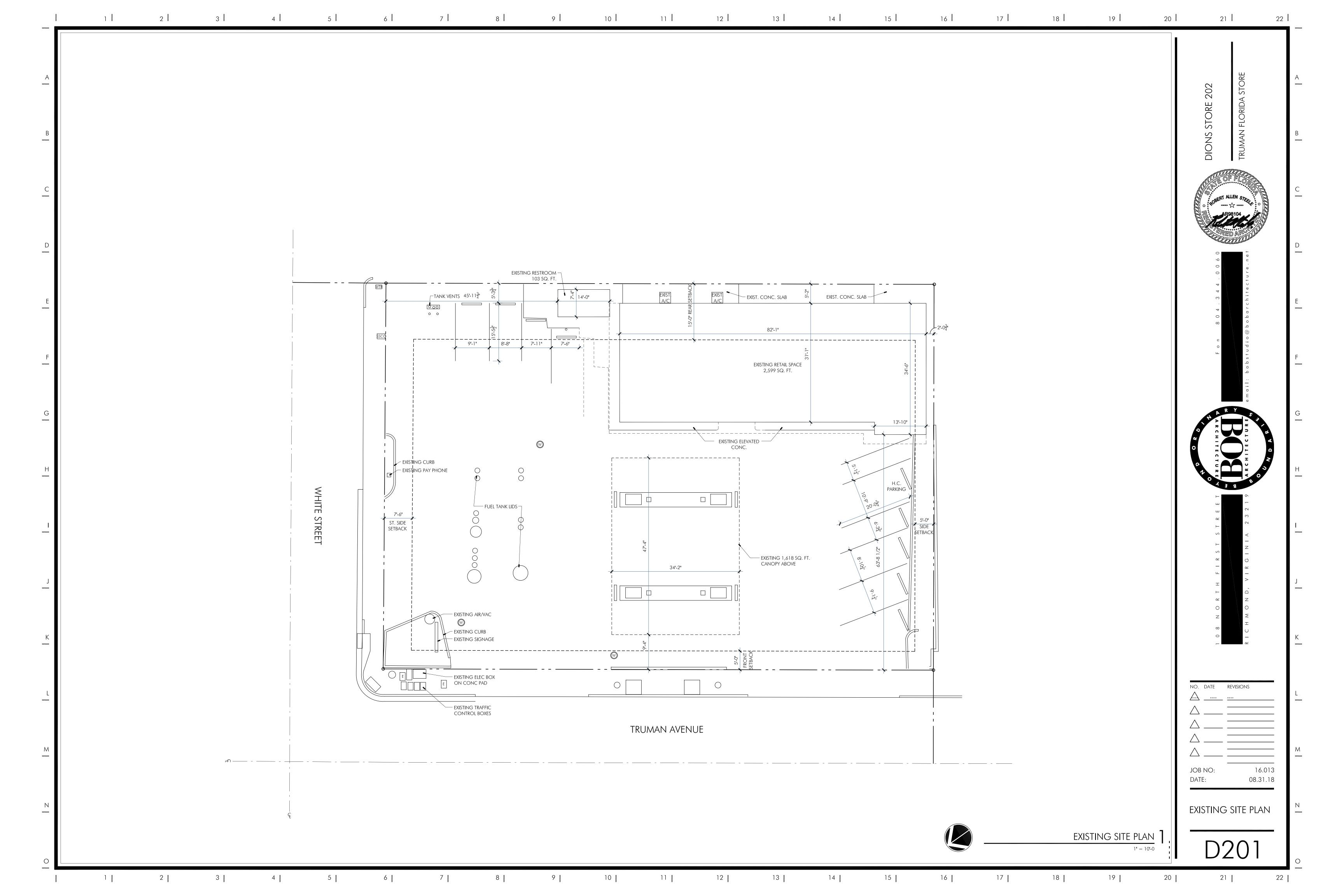
DATE OF MAP: MARCH 31, 2016.

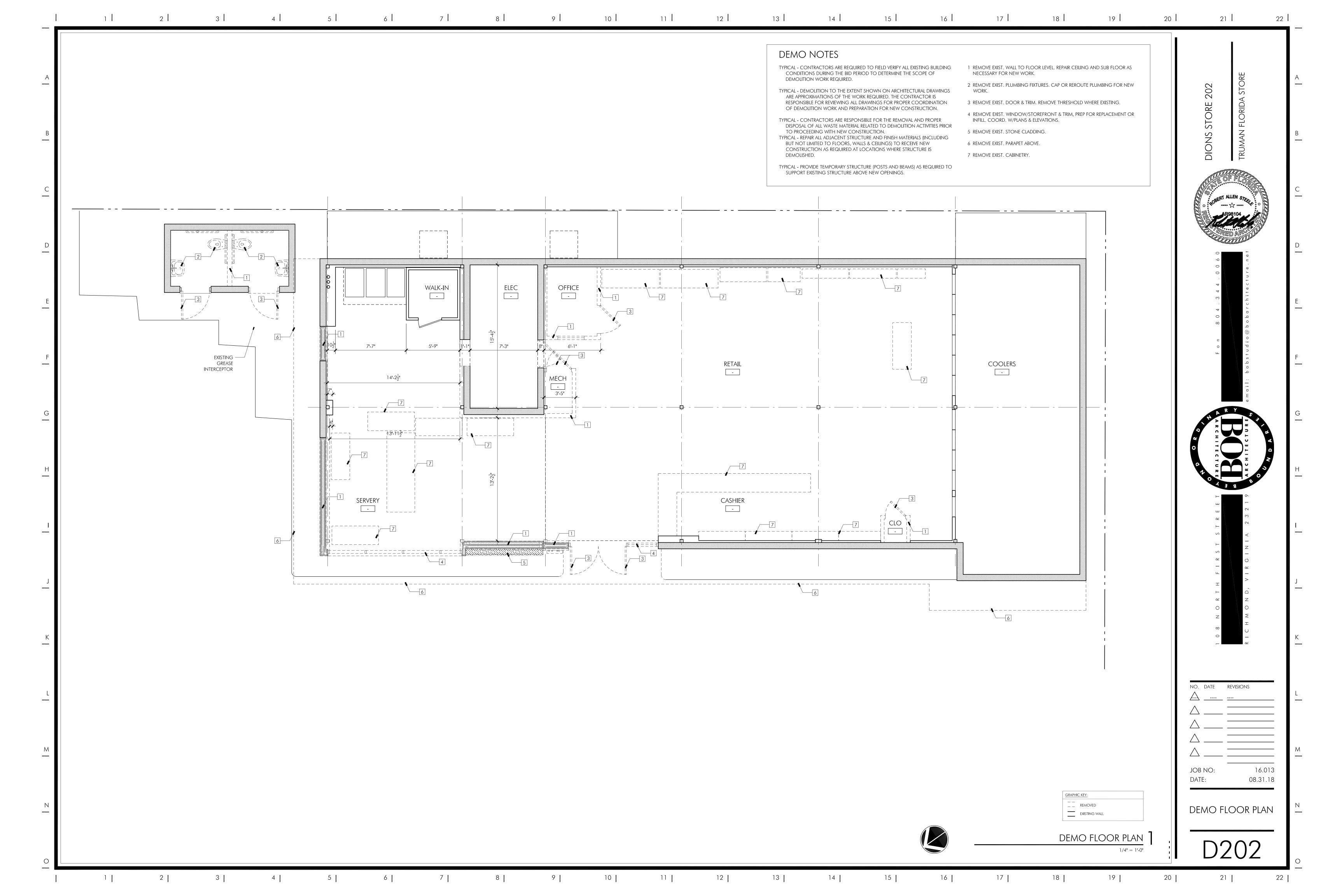


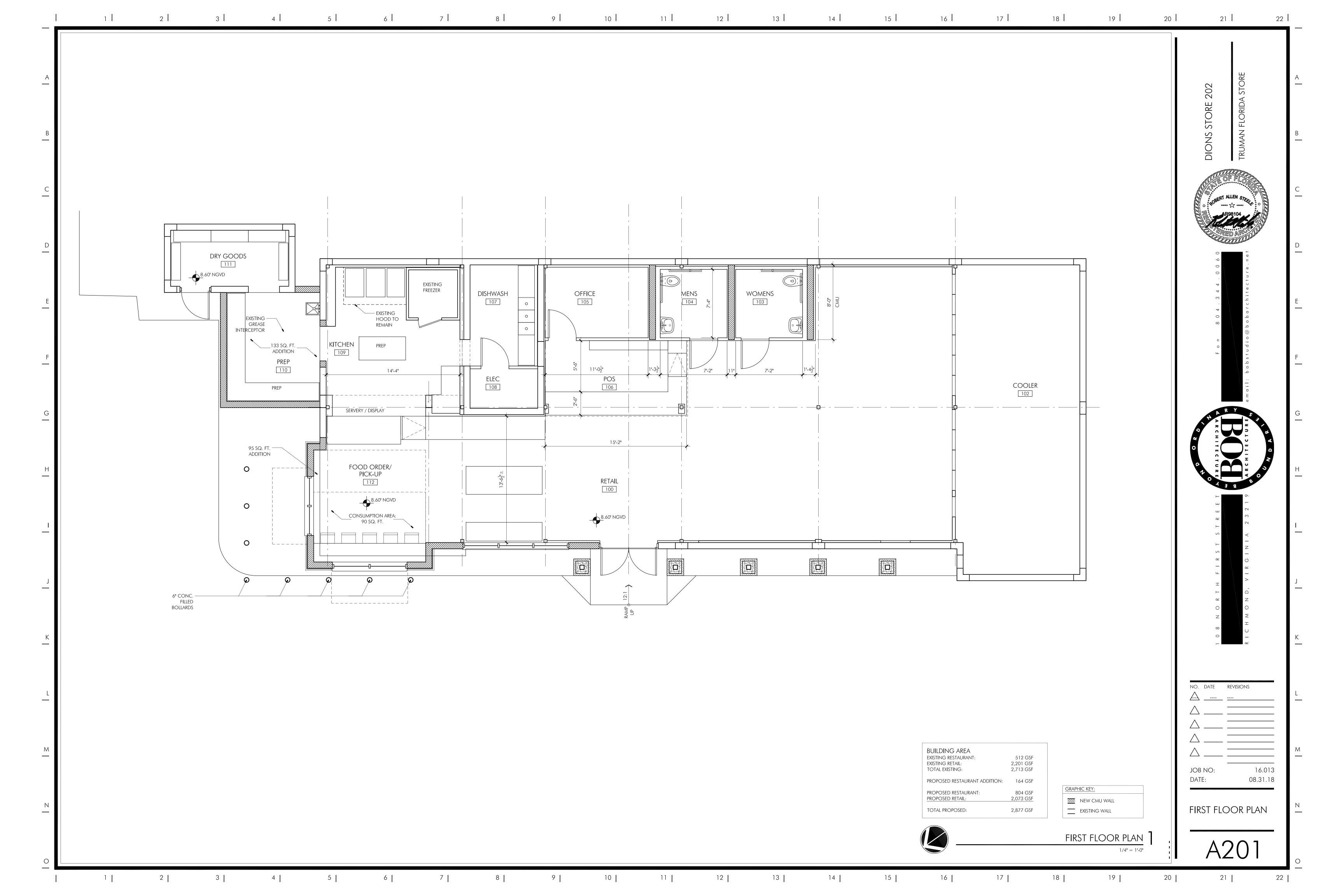


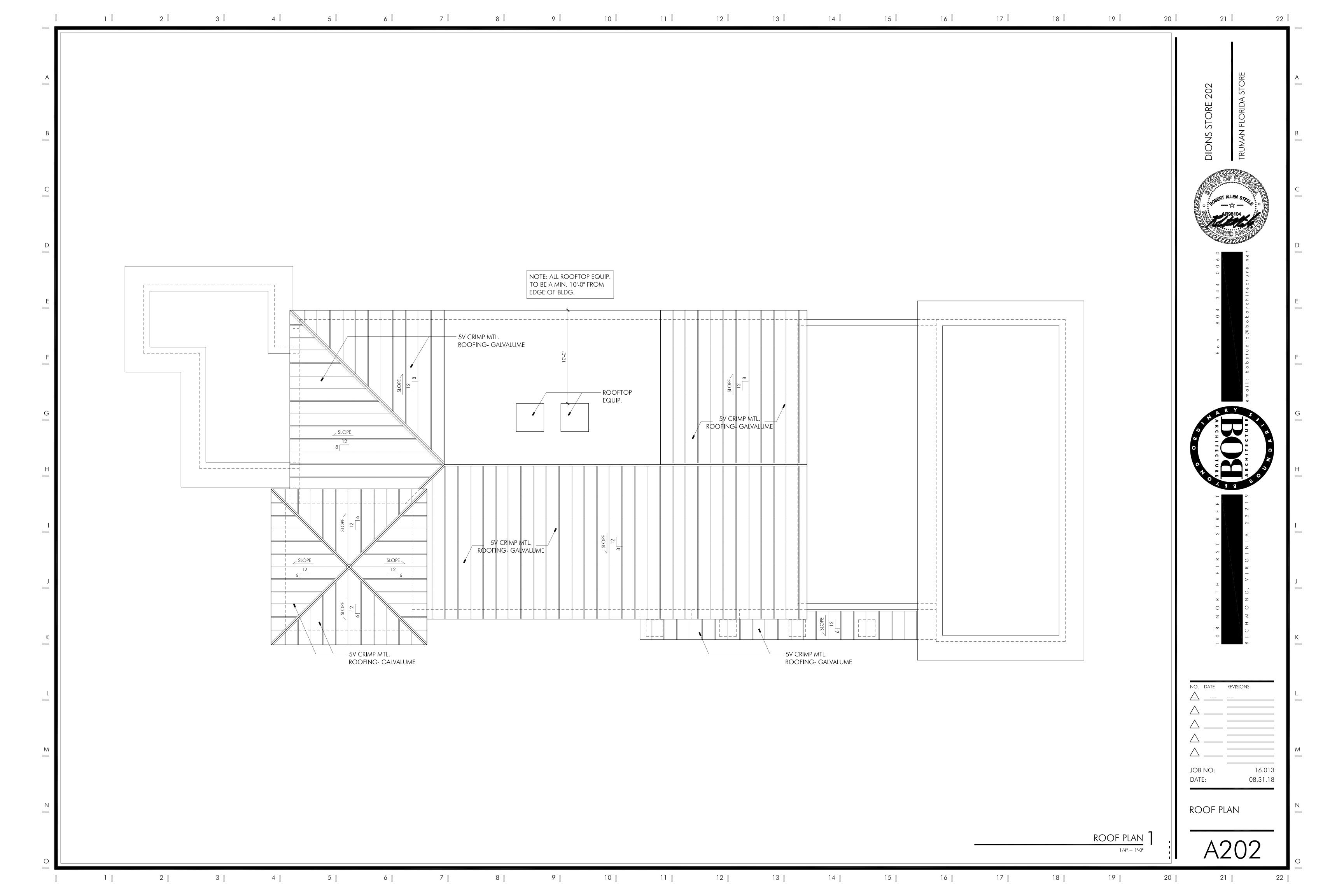


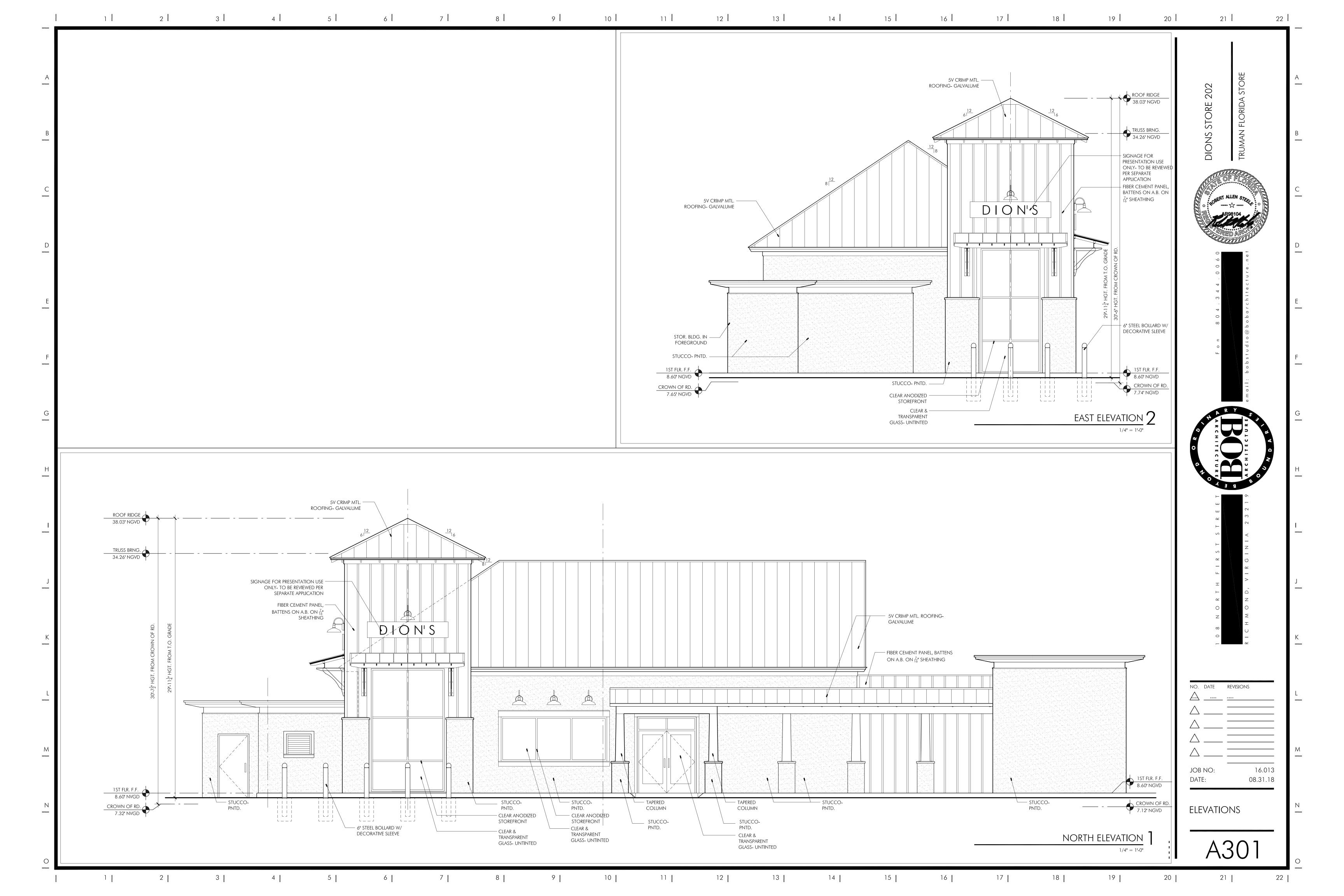


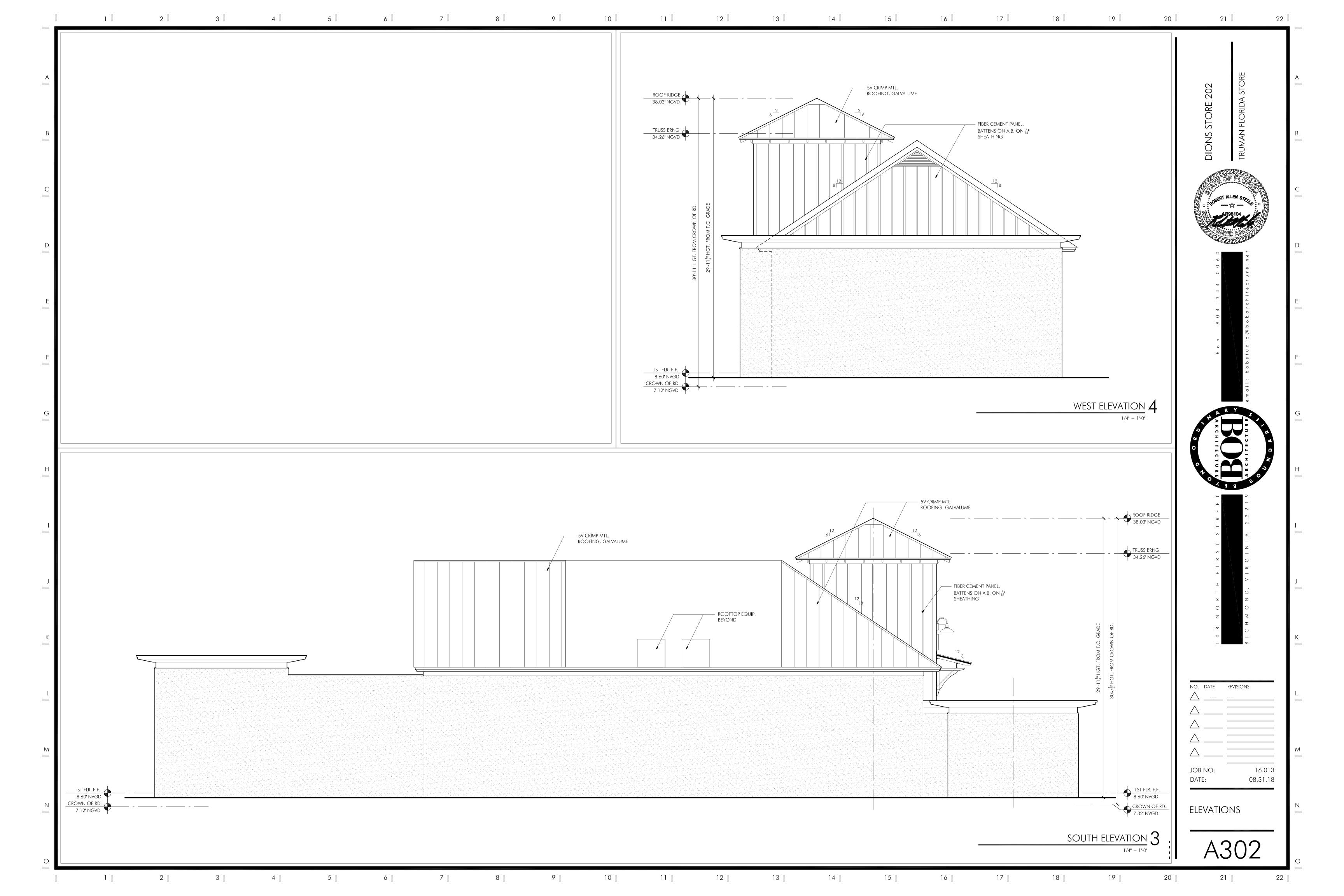


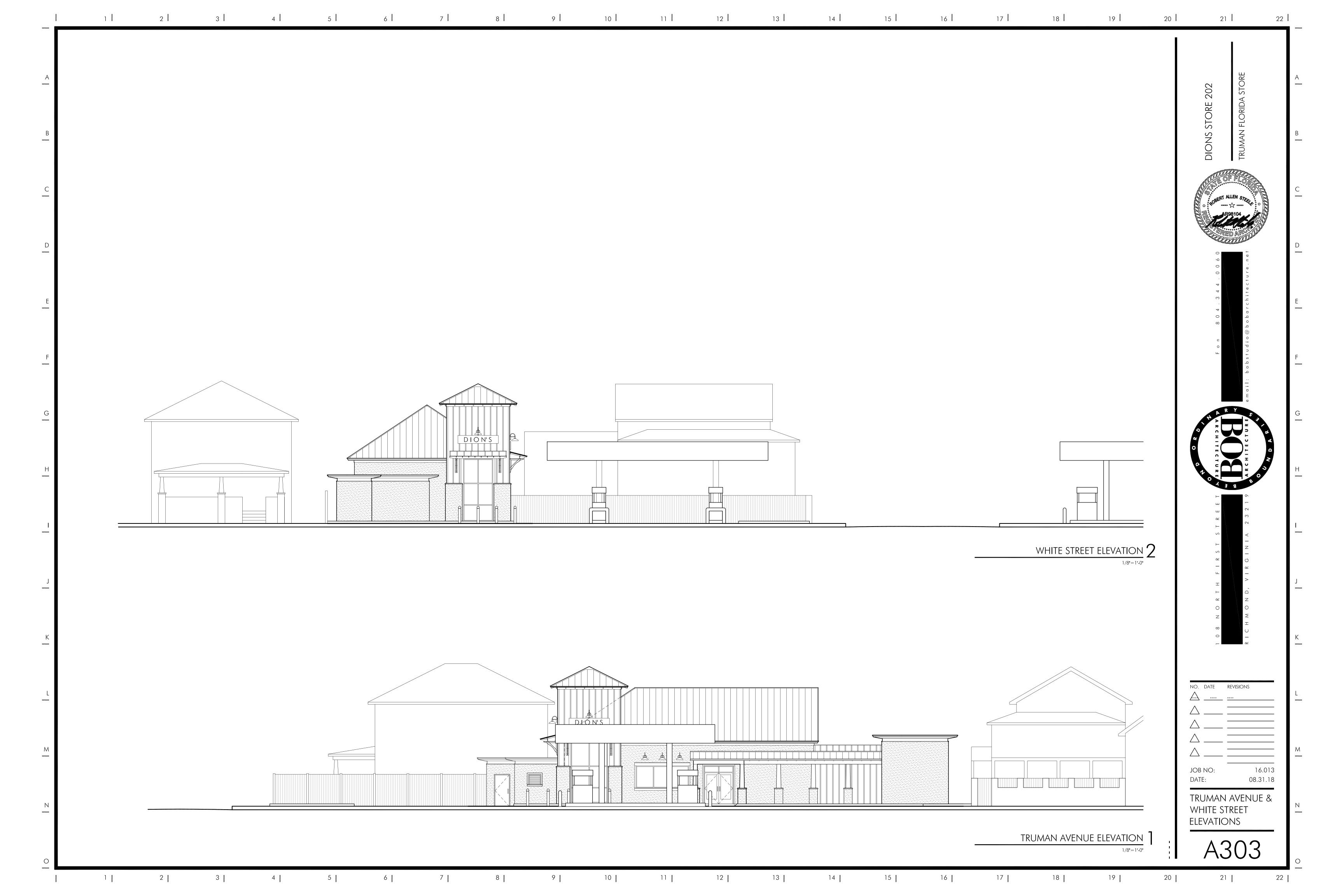















City of Key West Planning Department

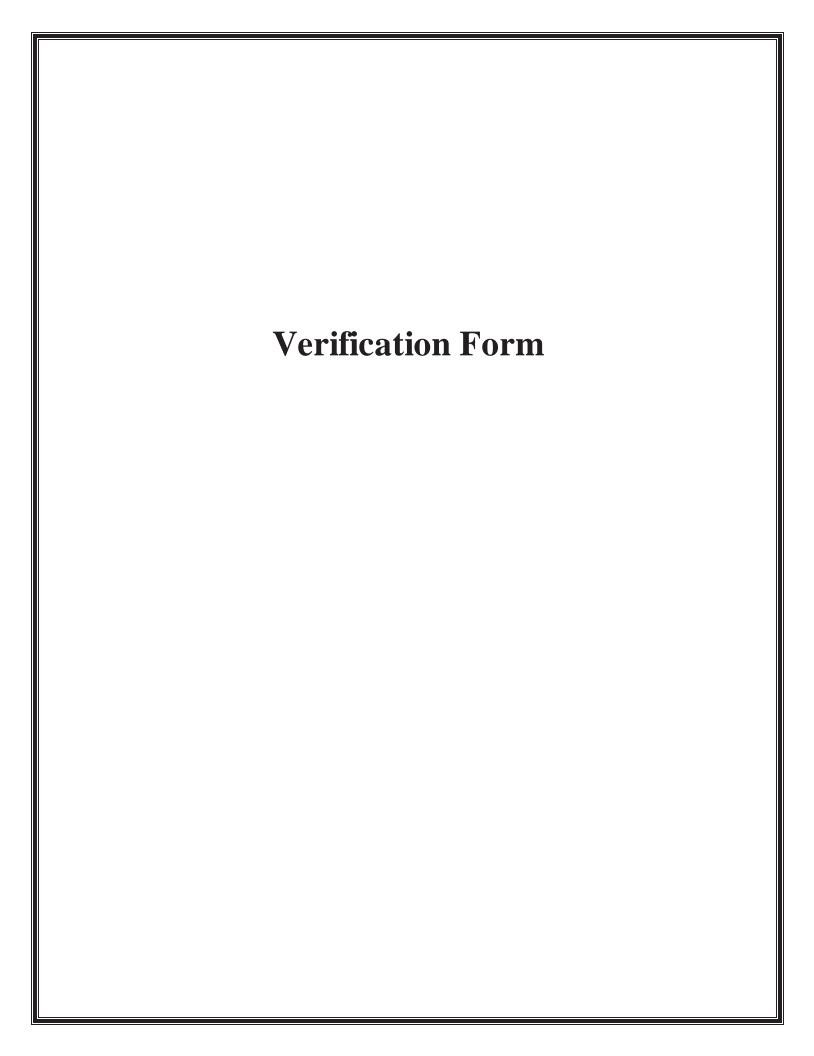


Authorization Form

(Where Owner is a Business Entity)

Please complete this form if someone other than the owner is representing the property owner in this matter.

, John Cary	as
Please Print Name of person with authoria	ty to execute documents on behalf of entity
Managing Member	Land 7009, llc; Land 2421, llc; Land 10031, llc; Land 2708, llc; Land 113, llc; Land 1701, llc; Land 8601, llc; f
Name of office (President, Managing Member)	Name of owner from deed
authorize Trepanier & Associates, In	IC.
Please Print Name	
to be the representative for this application and act on	my/our behalf before the City of Key West.
Duny	
Signature of person with authority to exec	tute documents on behalf on entity owner
Subscribed and sworn to (or affirmed) before me on t	his 5/3/18
by JOHN CARL Name of person with authority to execut	te documents on behalf on entity owner
He/She is personally known to me or has presented _	as identification.
Notary's Signature and Seal Jodith Katherine Simons Name of Acknowledger typed, printed or stamped	JUDITH KATHERINE SIMONS Notary Public - State of Florida My, Comm. Expires Jan 25, 2019 Commission # FF 165107 Bonded through National Notary Assn.
Commission Number, if any	




City of Key West Planning Department



Verification Form

(Where Authorized Representative is an Entity)

Owen Trepanier, in my capacity	President
(print name)	(print position; president, managing member)
of Trepanier & Associates, Inc.	
(print name of entity serving as .	Authorized Representative)
being duly sworn, depose and say that I am the Au the deed), for the following property identified as the	uthorized Representative of the Owner (as appears one subject matter of this application:
1124 Truman Ave	
Street Address of	of subject property
application, are true and correct to the best of my	s, plans and any other attached data which make up the knowledge and belief. In the event the City or the herein which proves to be untrue or incorrect, any l be subject to revocation.
Subscribed and sworn to (or affirmed) before me on	this 23Rd MAJ 2018 by
Owen Trepanier	dat
Name of Authorized Representative	
He Shevis personally known to me or has presented	as identification.
Notary's Signature and Seal Notary's Signature and Seal Name of Acknowledger typed, printed or stamped	Alvina Covington COMMISSION #FF913801 EXPIRES: August 27, 2019 www.AARONNOTARY.COM
Commission Number, if any	



Detail by Entity Name

Foreign Limited Liability Company UPHOFF INVESTMENTS, LLC

Filing Information

 Document Number
 M16000000506

 FEI/EIN Number
 81-0635109

 Date Filed
 01/20/2016

State VA
Status ACTIVE

Principal Address

4900 WEST HUNDRED ROAD CHESTER, VA 23831

Mailing Address

4900 WEST HUNDRED ROAD CHESTER, VA 23831

Registered Agent Name & Address

Cary, John 638 United St Key West, FL 33040

Name Changed: 11/16/2017

Address Changed: 11/16/2017

Authorized Person(s) Detail

Name & Address

Title MBR

UPHOFF, STEVEN M 4900 WEST HUNDRED ROAD CHESTER, VA 23831

Title Authorized Member

Cary, John 638 United St Key West, FL 33040

Annual Reports

Report Year	Filed Date
2017	01/27/2017
2017	11/16/2017
2018	04/18/2018

Document Images

04/18/2018 -- ANNUAL REPORT View image in PDF format

11/16/2017 -- AMENDED ANNUAL REPORT View image in PDF format

Detail by Entity Name

Foreign Limited Liability Company LAND 10031, LLC

Filing Information

Document Number

M16000000458

FEI/EIN Number

81-0635109

Date Filed

01/19/2016

State

VA

Status

ACTIVE

Principal Address

4900 WEST HUNDRED ROAD

CHESTER, VA 23831

Mailing Address

4900 WEST HUNDRED ROAD

CHESTER, VA 23831

Registered Agent Name & Address

Uphoff Investments, LLC

638 United St

Key West, FL 33040

Name Changed: 04/18/2018

Address Changed: 04/18/2018

Authorized Person(s) Detail

Name & Address

Title MBR

UPHOFF INVESTMENTS, LLC 4900 WEST HUNDRED ROAD

CHESTER, VA 23831

Annual Reports

Report Year

Filed Date

2017

04/24/2017

2018

04/18/2018

Document Images

04/18/2018 -- ANNUAL REPORT

View image in PDF format

04/24/2017 -- ANNUAL REPORT

View image in PDF format

01/19/2016 -- Foreign Limited

View image in PDF format

Florida Department of State, Division of Corporations