

Historic Architectural Review Commission Staff Report for Item 7

To: Chairman Bryan Green and Historic Architectural Review

Commission Members

From: Kelly Perkins

HARC Assistant Planner

Meeting Date: November 27, 2018

Applicant: William Rowan

Application Number: H18-0010

Address: #627 Caroline Street

Description of Work:

Removal of enclosing walls at front porch. Demolition of attached garage.

Site Facts:

The two-story, wood frame structure is listed as a contributing resource in the survey, and it first appears on the 1889 Sanborn map. The structure has a one-story addition that does not show on any of the Sanborn maps. By the 1960s, the first-floor porch was enclosed and expanded, although the original openings are still visible from the interior. A garage structure was constructed right next to the house.

This project was approved at the October 23, 2018 HARC Commission meeting.

Ordinances Cited in Review:

Sec. 102-218 (a): Criteria for demolition of a historic or contributing building.

Sec. 102-218 (b): Criteria for demolitions.

Staff Analysis

This is the second reading for a Certificate of Appropriateness to demolish a historic garage and the removal of historic walls from the front of the house. These elements were added much later

after the house was built and were not appropriate to begin with, as they obscure character defining features of the structure. Therefore, staff does not feel that they meet any of the criteria listed in Sec. 102-218, and therefore can be considered for demolition:

- (1) The walls and garage do not embody distinctive characteristics and are not significant and distinguished entity. Staff feels that their components lack individual distinction.
- (2) The walls and garage are not specifically associated with events that have made a significant contribution to local, state, or national history;
- (3) The walls and garage have no significant character, interest, or value as part of the development, heritage, or cultural characteristics of the city, state or nation, and are not associated with the life of a person significant in the past;
- (4) The walls and garage to be demolished are not the site of a historic event with a significant effect upon society;
- (5) The walls and garage do not exemplify the cultural, political, economic, social, or historic heritage of the city;
- (6) The walls and garage do not portray the environment in an era of history characterized by a distinctive architectural style;
- (7) The walls and garage are not related to a square, park, or other distinctive area.
- (8) The walls and garage do not have a unique location or singular physical characteristic which represents an established and familiar visual feature of its neighborhood or of the city, and do not exemplify the best remaining architectural type in a neighborhood; and
- (9) The walls and garage have not yielded, and are not likely to yield, information important in history.

This will be the final reading for this request.

APPLICATION

HARC MAJOR PROJECTS CERTIFICATE OF APPROPRIATENESS

\$400 NON-REFUNDABLE BASE APPLICATION FEE - OTHER FEES MAY BE APPLICABLE



City of Key West 1300 WHITE STREET KEY WEST, FLORIDA 33040

2018-0010	REVISION #	INITIAL & DATE
FLOOD ZONE	ZONING DISTRICT	BLDG PERMIT #

A PRE-APPLICATION MEETING WITH HARC STAFF IS REQUIRED PRIOR TO SUBMITTAL

ADDRESS OF PROPOSED PROJECT:	G27 CAROLINE ST.	
NAME ON DEED:	SANTINI SALVATORI	PHONE NUMBER 33 6 07 99 77 43
OWNER'S MAILING ADDRESS:	GOT CAROLINE ST	CAFFE ROMA WAYADOO
	KEY WEST, FL.	
APPLICANT NAME:	BRION OLSON ASTOC.	PHONE NUMBER 305.206.3784
APPLICANT'S ADDRESS:	321 PEACON LANE	EMAIL I rowand amail com
	HEY WEST, - FL.	
APPLICANT'S SIGNATURE:	Minsk	DATE 95/18
ANY PERSON THAT MAKES CHAN	GES TO AN APPROVED CERTIFICATE OF APPRO	PRIATENESS MUST SUBMIT A NEW APPLICATION.
CONTEMPLATED BY THE APPLICANT AND THE EXCEEDING THE SCOPE OF THE DESCRIPTION WORK AND THE SUBMITTED PLANS, THE AFOUR PROJECT INCLUDES: REPLACEMENT PROJECT INVOLVES A CONTRIBUTING	E CITY. THE APPLICANT FURTHER STIPULATES THAT SHED OF WORK, AS DESCRIBED HEREIN, AND IF THERE IS CORREMENTIONED DESCRIPTION OF WORK SHALL BE CONTROL OF WINDOWS RELOCATION OF A STRUCTURE.	CONFLICTING INFORMATION BETWEEN THE DESCRIPTION OF TROLLING. JCTURE ELEVATION OF A STRUCTURE //ES A HISTORIC STRUCTURE: YES NO
	PTION INCLUDING MATERIALS, HEIGHT, DIMENS	
HISTORIC TWO ST		
MAIN BUILDING: COMPLETE	IN DESTROE /HISTORICA	duy) THE ENCLOSED FORCH
		-) HISTORIC EXTERIOR WP. DOOR
		PEAR . (APPROX. 100 SF.)
	LCONEY AT REAR INCL. 5	
DEMOLITION (PLEASE FILL OUT AND A		
	ED PORCH (APPROX. 16	SO S.F.) RECEIVED
	Page 1 of 2	SEP 2 5 2018 W.W.

APPLICATIONS MUST BE SUBMITTED IN PERSON WITH HARD COPIES BY 3PM ON THE SCHEDULED DEADLINE PLEASE SEND AN ELECTRONIC COPY OF ALL DOCUMENTS TO HARC@CITYOFKEYWEST-FL.GOV

REMOVE ATTACHED GAR	266
REMOVE REAR APOISION	(APPROX. 230 S.F.) SINGLE STORY
ACCESSORY STRUCTURE(S):	
CONSTRUCTING DETACHE	D SINGLE STORY WID STRUCTURE (1805
	S CARPORT (APPROX. 180 SF.)
PAVERS:	FENCES: REPAIR FRONT HISTORIC AND
WITHIN LANDSCAPE FLAN	NEW G'WOOD FENDING ALL SIDES
	AND REDR, WITH GATES
DECKS:	PAINTING: ENTIRE PROJECT
CONSTRUCTING NEW WOOD DECK	
(APPROX. 450 S.F.)	
SITE (INCLUDING GRADING, FILL, TREES, ETC):	POOLS (INCLUDING EQUIPMENT):
HEW LANDSCAPING THROUGHOUT	NEW 14×20' SWIMMING POOL
ACCESSORY EQUIPMENT (GAS, A/C, VENTS, ETC.):	OTHER:
POOL HEATER	
AIC CONDINGERS	

OFFICIAL USE ONLY:	ONLY: HARC COMM		SSION REVIEW	EXPIRES ON:	
MEETING DATE:	APPROVED _	NOT APPROVED	DEFERRED FOR FUTURE CONSIDERATION	INITIAL:	
MEETING DATE:	APPROVED	NOT APPROVED	DEFERRED FOR FUTURE CONSIDERATION	INITIAL:	
MEETING DATE:	APPROVED	NOT APPROVED	DEFERRED FOR FUTURE CONSIDERATION	INITIAL:	
REASONS OR CONDITIONS:					
CTACE DEVIEW COMMENTS.					
STAFF REVIEW COMMENTS:					
STAFF REVIEW COMMENTS:					
STAFF REVIEW COMMENTS:	27.3				
		-	COND READING FOR DEMO:		

THIS APPLICATION MAY BE REVIEWED BY PLANNING DEPARTMENT STAFF.

627 HARC Application

Interior, exterior remodel of historic two story home, including removing approx. 160sf. of existing closed porch and replacing with historic open porch. Repairing 19 historic wood windows. Repairing 4 historic exterior wood doors. Removing garage and replacing with carport. Removing existing approx. 230sf. single story addition at rear. Adding approx. 100sf. single story addition at rear. Construction of detached single story wood framed 180sf. master suite at rear of property. New 14x20 swimming pool. Approx. 450sf. of wood deck. Second story balcony at rear. 5 new glass sliding doors at rear of house. New landscaping through out. New 6ft. tall wood fence, with gates.

HARC Certificate of Appropriateness: Demolition Appendix



HARC COA #	INITIAL & DATE
ZONING DISTRICT	BLDG PERMIT #

ADDRESS	OF	PROPOSED	PROJECT:
---------	----	----------	----------

627 CAROLINE ST.

PROPERTY OWNER'S NAME:

SANTINI SALVATORI

APPLICANT NAME:

AN OLSON (WM. ROWAN ARCHITECTURE

submitted for review.	
final inspection is required under this application. I also understand that any changes to an approved Certificate of Appropriateness m	ust be
Appropriateness, I realize that this project will require a Building Permit approval PRIOR to proceeding with the work outlined above a	nd that a
I hereby certify I am the owner of record and that the work shall conform to all applicable laws of this jurisdiction. By receiving a Certificate	of

PROPERTY OWNER'S SIGNATURE

DATE AND PRINT NAME

DETAILED PROJECT DESCRIPTION OF DEMOLITION

REMOVING APPROX. LODGE, OF EXISTING CLOSED PORCH

REMOVING ATTACHED GARAGE

REMOVING 230 SF. SINGLE STORY ADDITION AT REAR

CRITERIA FOR DEMOLITION OF CONTRIBUTING OR HISTORIC STRUCTURES:

Before any Certificate of Appropriateness may be issued for a demolition request, the Historic Architectural Review Commission must find that the following requirements are met (please review and comment on each criterion that applies);

- (1) If the subject of the application is a contributing or historic building or structure, then it should not be demolished unless its condition is irrevocably compromised by extreme deterioration or it does not meet any of the following criteria:
 - (a) The existing condition of the building or structure is irrevocably compromised by extreme deterioration.

THE REAR ADDITION IS IN EDETRIORATION AND IS NOT HISTORIC

- (2) Or explain how the building or structure meets the criteria below:
 - (a) Embodies no distinctive characteristics of a type, period, or method of construction of aesthetic or historic significance in the city and is not a significant and distinguishable building entity whose components may lack individual distinction.

ENCLOSED FRONT PORCH AND GARDOE EMBODY NO DISTINCTIVE

CHARATERISTICS.

SEP 2 5 2018

BY: M.M.

(1	b) Is not specifically associated with events that have made a significant contribution to local, state, or national history
	NONE OF DEMOUSTION PROPOSED HAS ANY SIGNIFICA
	YALVE OR CONTRADUTION TO THE STRUCTURES
	HISTORIC PERIOD OF CONCERN
	c) Has no significant character, interest, or value as part fo the development, heritage, or cultural characteristics of the tate or nation, and is not associated with the life of a person significant in the past.
	None
(0	d) Is not the site of a historic event with significant effect upon society.
	HO
(6	e) Does not exemplify the cultural, political, economic, social, or historic heritage of the city.
	Но
(f)) Does not portray the environment in an era of history characterized by a distinctive architectural style.
	NO
(g	If a part of or related to a square, park, or other distinctive area, nevertheless should not be developed or preserved.
ac	ccording to a plan based on the area's historic, cultural, natural, or architectural motif.
	HO .
(h	Does not have a unique location or singular physical characteristic which represents an established and familiar vis

Nothing in this application is intended to alter the authority of the Building Official to condemn for demolition dangerous buildings,

as provia	ed in Section 102-218 of the Land Development Regulations and Chapter 14 of the Code of Ordinances.
	10
(i) Ha:	s not yielded, and is not likely to yield, information important in history.
	₩
	CRITERIA FOR DEMOLITION OF NON-CONTRIBUTING OR NON-HISTORIC STRUCTURES:
ommission shal	teria will also be reviewed by the Historic Architectural Review Commission for proposed demolitions. The I not issue a Certificate of Appropriateness that would result in the following conditions (please review and criterion that applies);
) Removing build naracter is diminis	ings or structures that are important in defining the overall historic character of a district or neighborhood so that the hed.
NOT	APPLICABLE
?) Removing histor	ric buildings or structures and thus destroying the historic relationship between buildings or structures and open space.
NOT	APPLICATIVE
The second secon	storic building or structure in a complex; or removing a building facade; or removing a significant later addition that is g the historic character of a site or the surrounding district or neighborhood.
NOT	APPLICABLE
	ngs or structures that would otherwise qualify as contributing.
NOT	APPLICABLE



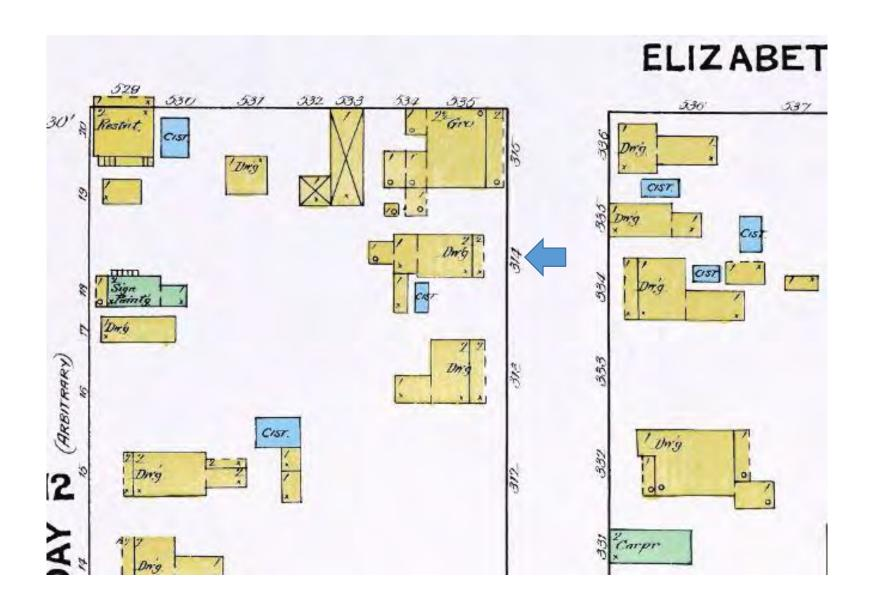
CERTIFICATE OF APPROPRIATENESS PRE-APPLICATION FORM FOR PROJECTS TO BE REVIEWED BY COMMISSION

This form must be submitted with your application

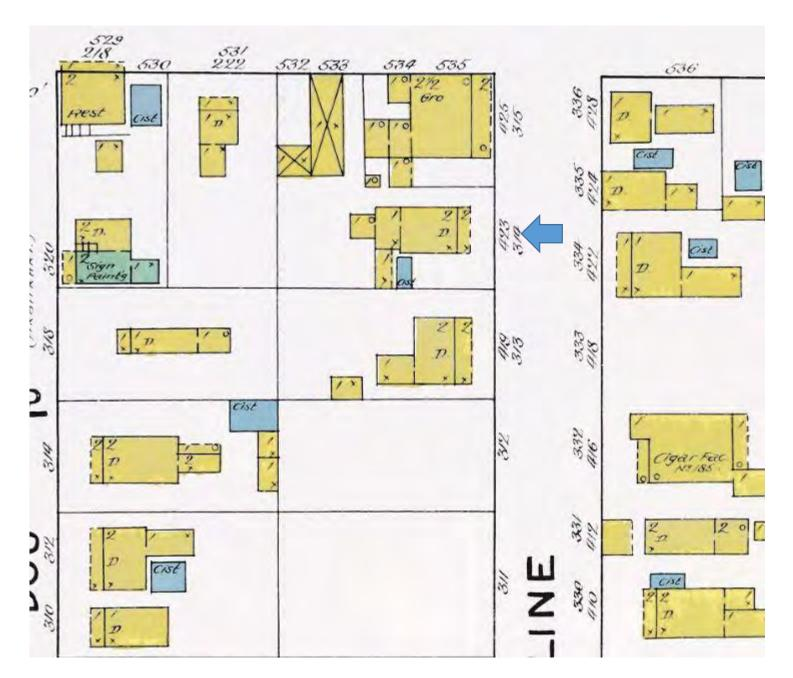
Application Type	Current Fees	Code
Major Projects Base Fee- Commission review projects		
Plus the Following Schedule if The Project Proposes:	\$400.00	H2
Demolition of non-historic or non-contributing structures	\$100.00	H4
Demolition of historic or contributing structures	\$200.00	HA
Relocation of a structure on its current site	\$200.00	НВ
Relocation of a structure on another site	\$300.00	HC
Request of non-contributing value	\$300.00	HD
Nomination for contributing resource or review a nomination for the National Register of Historic Places	\$150.00	HE
Mural Projects	\$100.00	HG
Verification Letter for Historic Status	\$400.00	Н9
Economic Hardship Application Fee		
Residential Owner with Homestead	\$15.00	HJ
Residential Owner without Homestead	\$50.00	HK
All Commercial properties	\$100.00	HL
All Fees Will Be Double For All After The Fact Projects	\$ x2	HF

TOTAL OF APPLICATION FEE: \$ 600.00

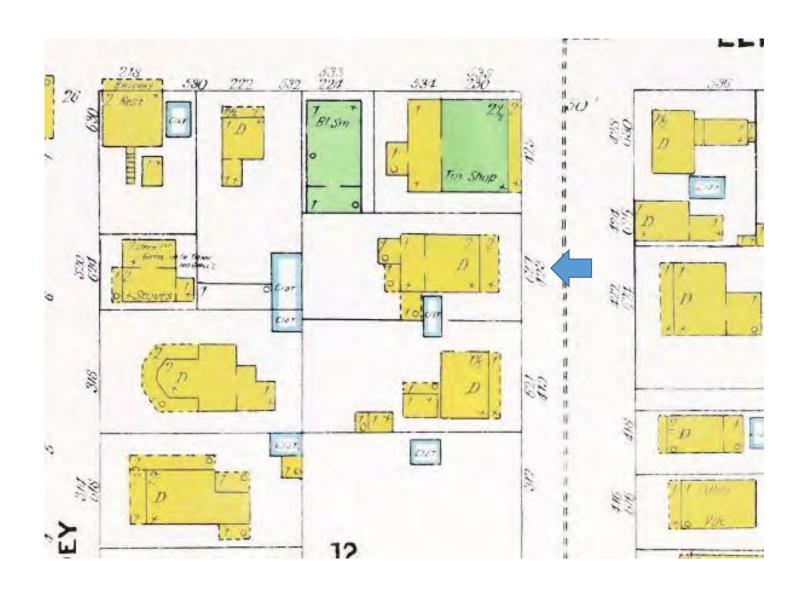
Project Address: 627 (avolive	
omments:	
ate of Pre-Application Meeting:	MECEIVEN



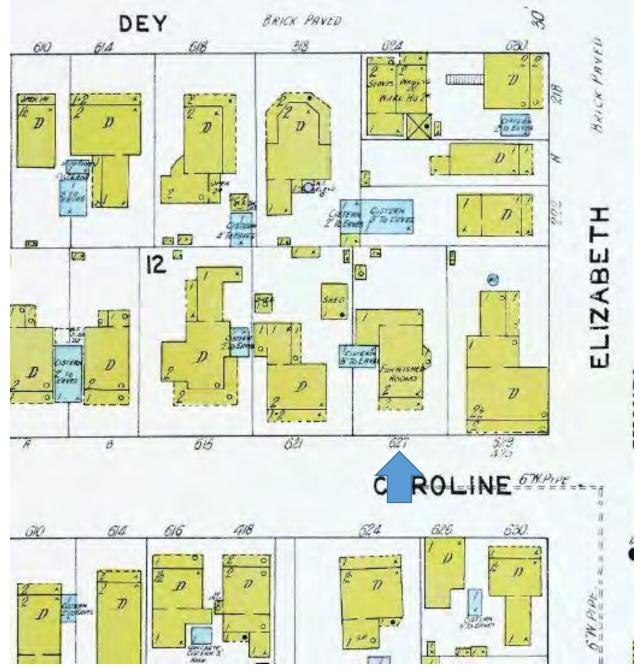
1889 Sanborn Map



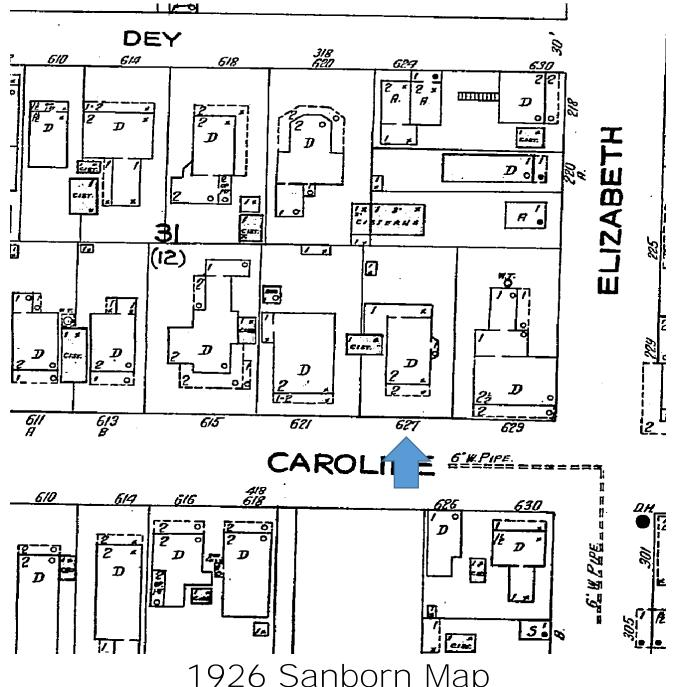
1892 Sanborn Map



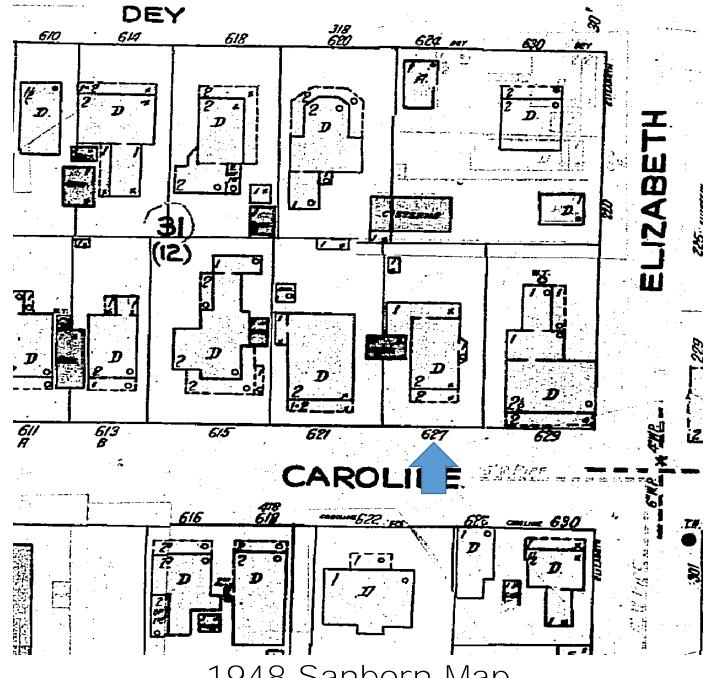
1899 Sanborn Map



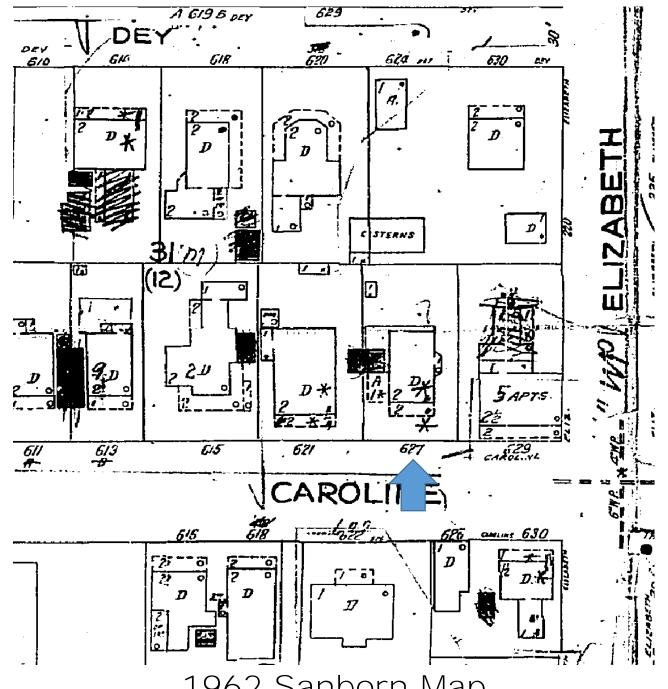
1912 Sanborn Map



1926 Sanborn Map



1948 Sanborn Map



1962 Sanborn Map

PROJECT PHOTOS




Property Appraiser's Photograph, c.1965. Monroe County Public Library.




Undated photo of 629 Caroline Street. The open porch of 629 Caroline Street can be seen. Monroe County Public Library.



































PROPOSED DESIGN

FLOOD: AE-6

EXISTING

6.50'

5.34'

35% 1,549 S.F.

28.42'

27.8'

50% 2,167 S.F.

41% 2,372 S.F.

4,541 S.F.

ZONE: HMDR

ALLOWED

6,000 S.F. MIN.

NOTE: All angles are 90°00'00" unless otherwise described

NOTE A: 49.50' deeded per O.R. Book 2806, Page 1516. All deed information found at Monroe County Property Appraiser's web site.

NOTE B: 44.95' calculated per O.R. Book 2806, Page 1516, and is 5.30' less out of the 50.25' from said property's deed. All deed information found at Monroe County Property Appraiser's web site.

MONUMENTATION:

 \triangle = FPK \triangle = SPK, P.L.S. No. 27 \bigcirc = FIB/FIP \bigcirc = SIB, 1/2"

34% 1,816 S.F.

30'

52% 1,589 S.F. MIN.

47% 2,270 S.F.

LOCATION MAP

627 CAROLINE STREET

PROPOSED

10.45'

7.20'

5.34

32.8'

27.8'

2,270 S.F.

50.25'd. 44.95'm.&d.(See Note B)

P.O.C. LESS 50.25'd. concrete sidewalk 49.50'm.&d.(See Note A)

4,541 S.F.

00000850-000000

PROJECT DATA

RE NO.

SETBACKS:

LOT SIZE

FRONT

SIDE

SIDE

REAR

BUILDING COVERAGE

5.30' m.&d.₇

IMPERVIOUS AREA ** MAX. **

BUILDING HEIGHT

OPEN SPACE

RESIDENTIAL REMODEL

627 CAROLINE STREET KEY WEST, FLORIDA 33040

GENERAL NOTES

All work shall comply with the Florida Building Code, latest edition, and all applicable laws, codes and ordinances of the city, county, and the state of Florida. In the city of Key West, applicable Codes forming the basis of this: BUILDING: Florida Building Code, 2017 6th edition ELECTRICAL: National Electrical Code, 2017 PLUMBING: Florida Building Code (Plumbing), 2017 MECHANICAL: Florida Building Code (Mech.), 2017 LP Gas Code, 2017 edition (NFPA 58)

This project is designed in accordance with A.S.C.E. 7-16 to resist wind loads 180 mph (gusts) (Exposure C)

	SHEET INDEX
NO.	DESCRIPTION
	COVER - SURVEY, NOTES, WIND PRESSURES
2	FLOOR PLAN (EXISTING, DEMO NOTES) FIRST AND SECOND FLOOR
3	ELEVATIONS (EXISITNG, DEMO NOTES)
4	FLOOR PLAN (PROPOSED) FIRST AND SECOND FLOOR
5	ELEVATIONS (PROPOSED)

The information below was calculated using the provisions of the 2017 Florida Building Code.

Floor and Roof Live Loads					
Attics:	20 psf w/ storage, 10 psf w/o storage				
Habitable Attics, Bedroom:	30 psf				
All Other Rooms:	40 psf				
Garage:	40 psf				
Roofs:	20 psf				

1							
Wind Design Data							
Ultimate V	Vind Speed:	180 mph	Nominal Wind	Speed:	139 mph		
Risk Categ	gory:	II	Wind Exposure	C			
Enclosure	Classification:	Enclosed	End Zone Widt	h:	4.00 ft.		
Internal Pr	ressure Coeffic	ient:	0.18 +/-				
	Roof Zone 1:	81 9	+45.4 psf max.,	-72.0 ps	sf min.		
ndi	Roof Zone 2:		+45.4 psf max.,	-125.4	psf min.		
outs and Des	Roof Zone 3:		+45.4 psf max.,	-185.4	psf min.		
nponents dding Des Pressures	Roof at Zone	2 Overhang	gs:	-146.7	psf min.		
Components and Cladding Design Pressures	Roof at Zone	3 Overhang	gs:	-246.8	psf min.		
Col	Wall Zone 4:		+78.7 psf max.,	-85.3 ps	sf min.		
	Wall Zone 5:		+78.7 psf max.,	-105.3	psf min.		
The Illtimate Wind Speed was used to determine the above Component							

The Ultimate Wind Speed was used to determine the above Component and Cladding Design Pressures.

All exterior glazed openings shall be protected from wind-borne debris as per Section 1609.1.2 of the code.

The site of this building is not subject to special topographic wind effects as per Section 1609.1.1.1 of the code.





STREETSCAPE *AFTER*

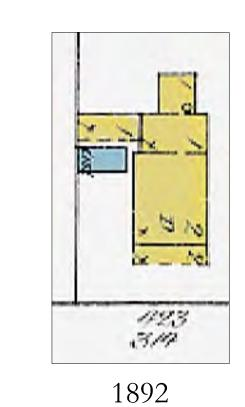


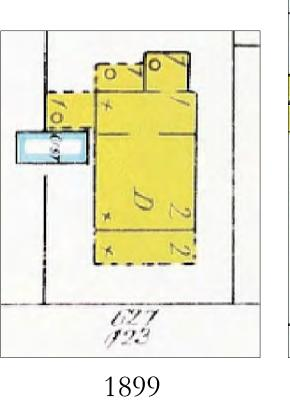
FRONT OF HOUSE (CAROLINE STREET)

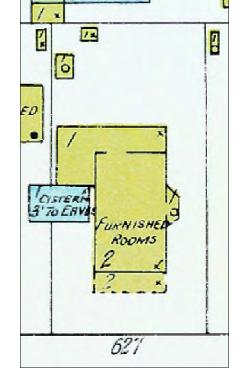


BACK OF HOUSE









1912

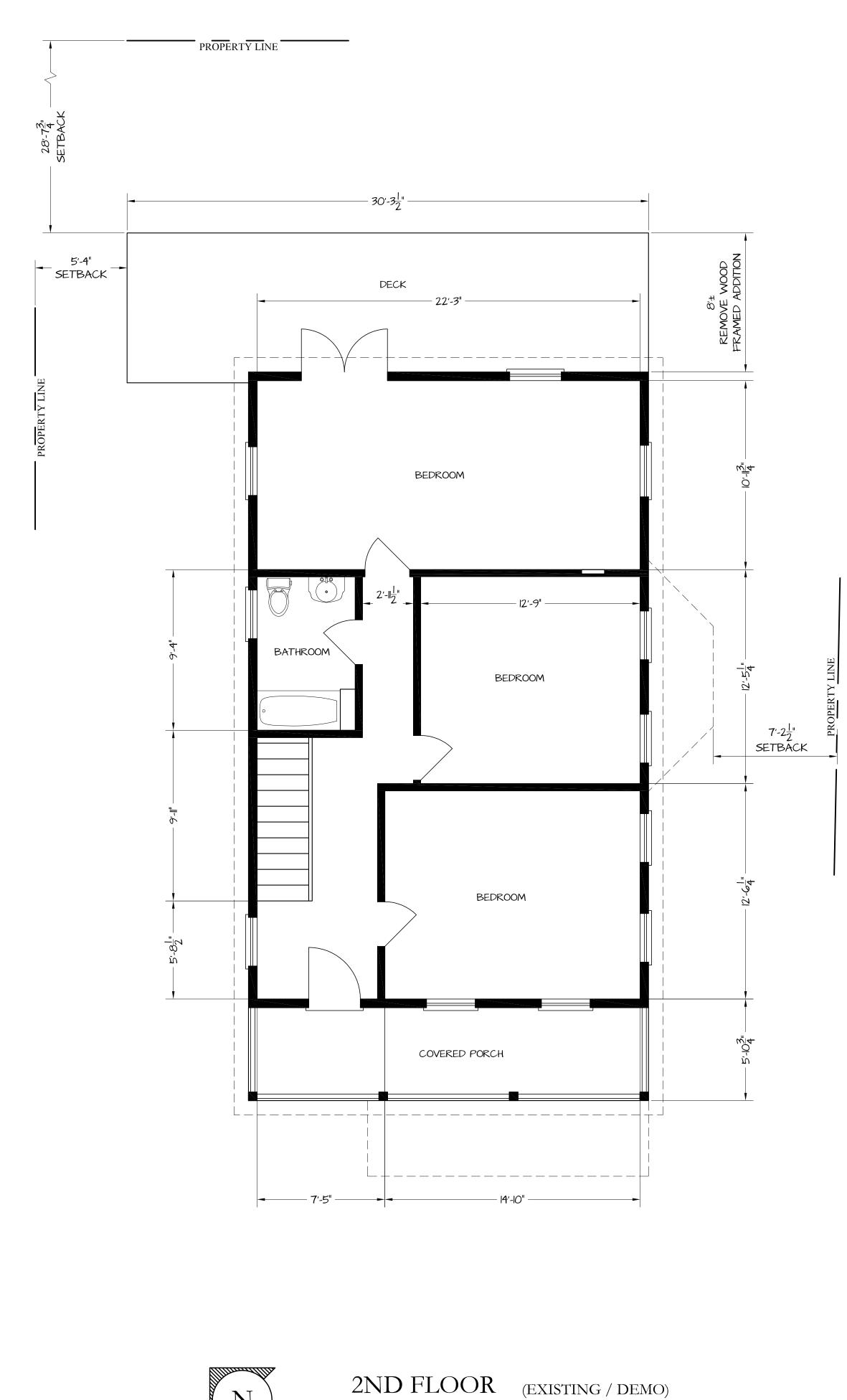
SURVEY

HISTORIC PHOTOS

LLIAM ROWA ARCHITECTURE

PROJECT NO :

OF 6



I. If Demolition commences prior to permit, GC shall obtain demo permits. 2. Furnish all labor and materials as required to complete demolition and removal of all items as indicated.

3. Provide strict control of job cleaning and prevent dust and debris from emanating from demolition area. Keep area clean.

4. If any questions arise as to the removal of any material, clarify the point in question with the architect or owner before proceeding.

5. At completion of demolition work the construction areas shall be left in "broom clean" condition. All debris and misc. material shall be moved to waste area provided by the

6. Debris removal must be performed in accordance with owner and building management requirements and procedures.

7. Carefully remove all existing light fixtures and lenses (where demolition is note) and store for future use. Before indicated reinstallation, inspect each fixture and repair or replace parts as required. All relocated fixtures shall be in full operating order. All tubes and/or ballasts not reused shall be disposed of in a proper manner.

8. In partitions to be removed, remove all outlets, stitches, wires, etc. to their source as required. Retain thermostats for reuse.

9. Contractor shall be responsible for patching and/or repairing any damage caused by him or his subcontractors to existing construction. Refinish to match existing adjacent finish or as noted herein. 10. No existing smoke detector, public address speaker, fire alarm box or similar device, including the associated wiring shall be damaged during demolition and subsequent construction. Relocation of smoke detectors, public address speakers and fire alarm

equipment, necessitated by new construction shall be accomplished as a first priority, and per the plans. No active smoke detector shall be covered or otherwise removed or used for other than its intended purpose. II. Remove all interior doors U.N.O.

DEMOLITION NOTES

12. Removal of any equipment, cabling, switches, and conduit pertaining to data/communications and telephone shall be verified with telephone companies or service owner data/communications representative as required to prevent new construction

13. Carefully remove windows and doors as noted in plans for possible reuse. 14. Demolition is not necessarily limited to what is shown on the drawings. The intent is

to indicate the general scope of demolition required to complete the work in accordance with the contract drawings.

15. Remove all bathroom fixtures in all bathrooms.

16. Remove existing power panel at exterior. 17. Shore or support header at exterior window and wall removal on North side of residence.

18. Contractor to coordinate with owner for reuse of existing millwork.

19. Verify with Architect or Engineer before removal of any structural support not shown in drawings

UTILITY

DINING ROOM

LIVING ROOM

SCREEN PORCH

1ST FLOOR

1/4" = 1'-0"

PROPERTY LINE

CAROLINE STREET

(EXISTING / DEMO)

_ _ _ _ _ _ _ _ _

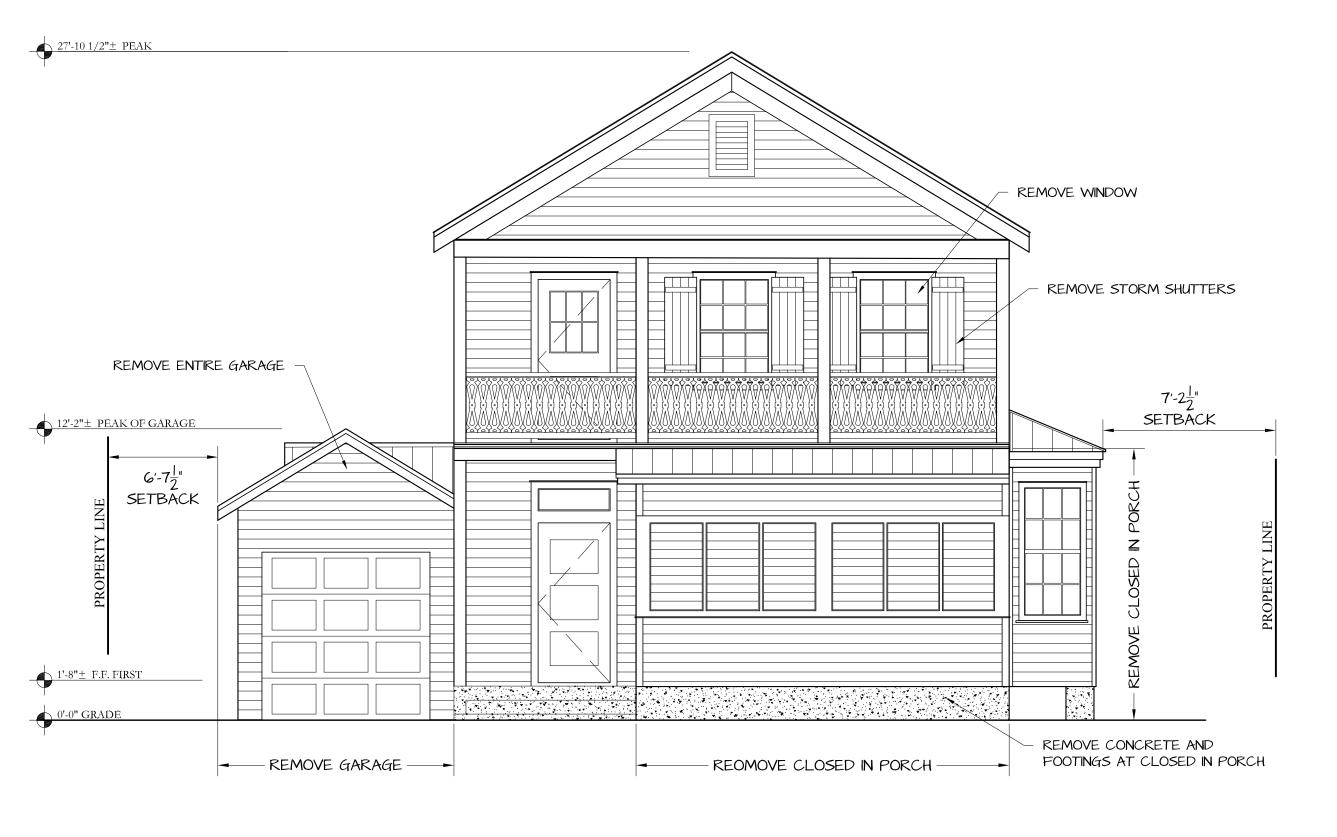
KITCHEN

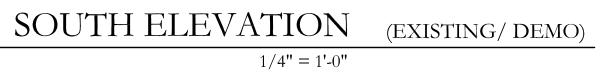
CISTERN

GARAGE

6'-6" SETBACK

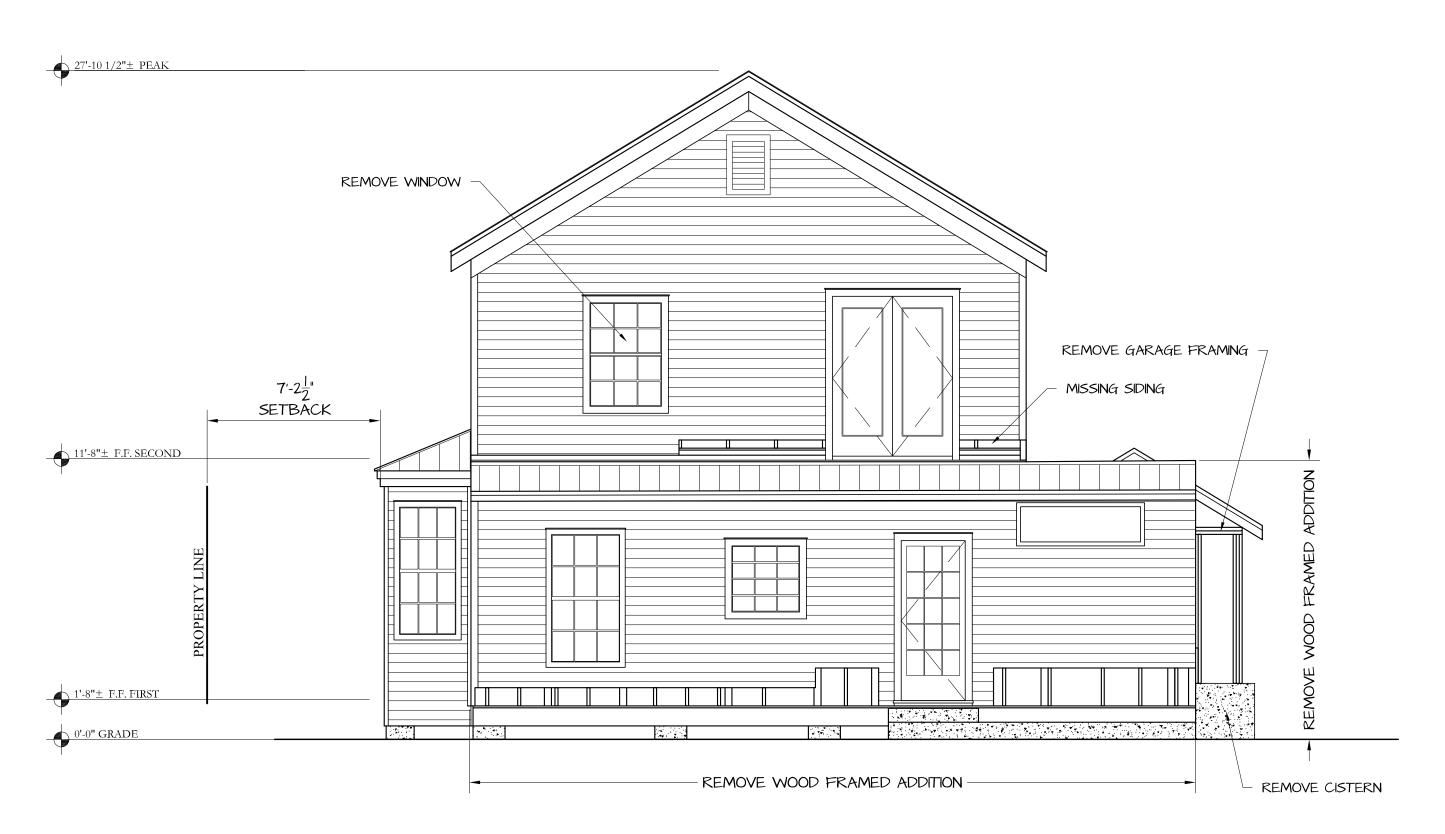
3 OF 6 EXISTING ELEVATIONS

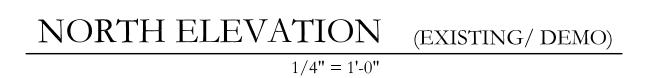




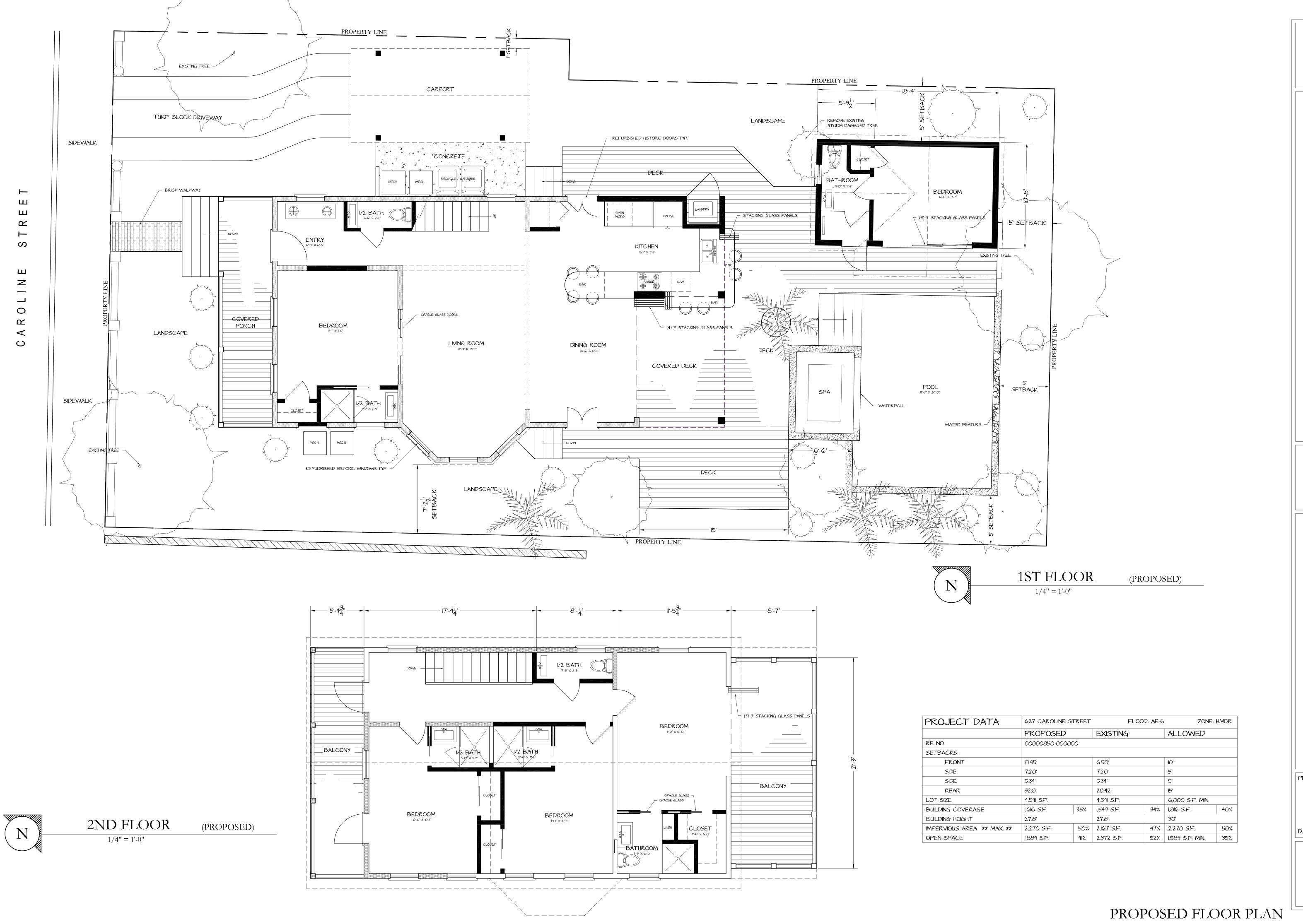


EAST ELEVATION (EXISTING/ DEMO) 1/4" = 1'-0"









RESIDENTIAL REMODEL

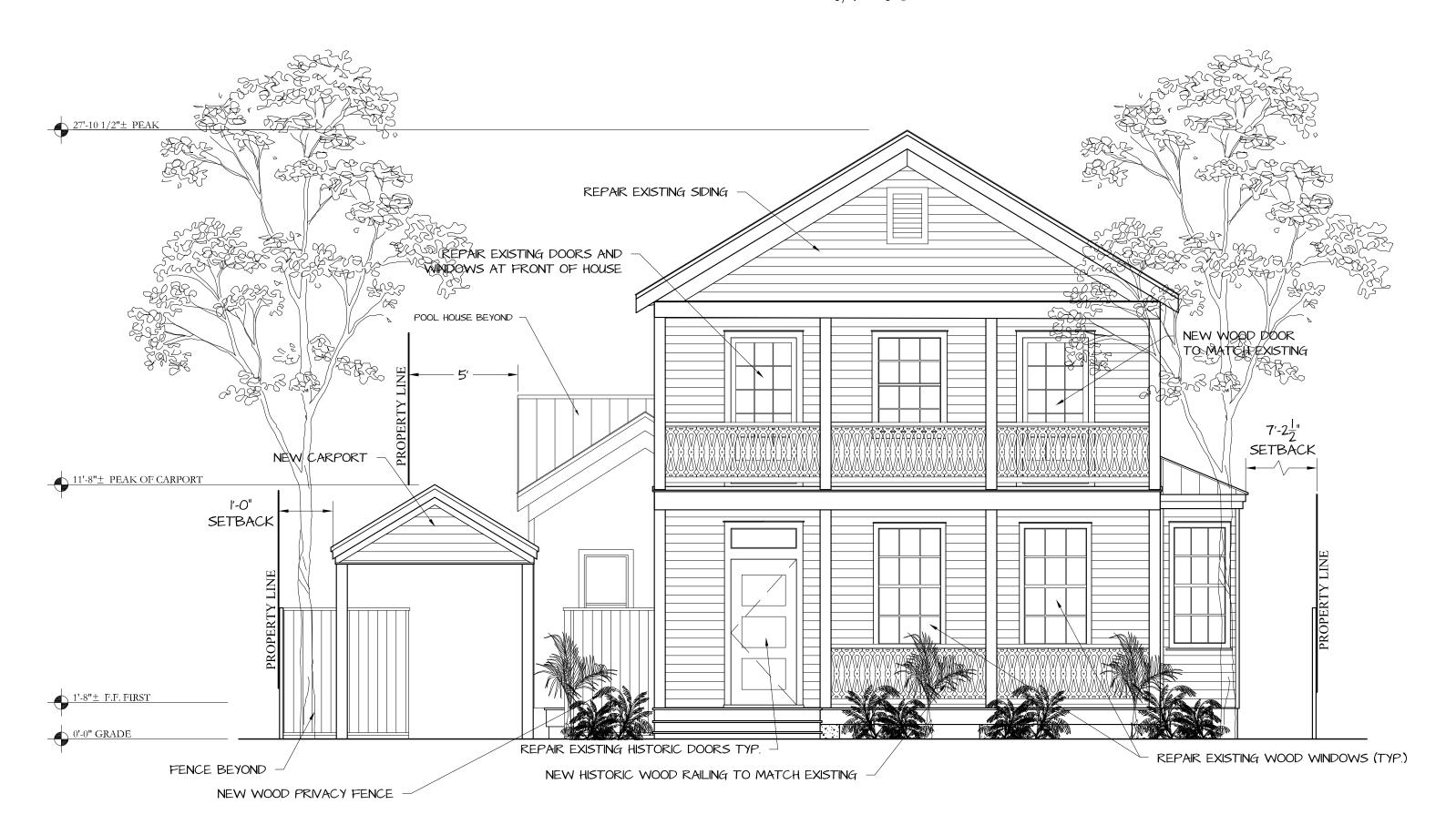
I L L I A M ROWA N ARCHITECTURE

PROJECT NO:

DATE: 9-24-18

4 OF 6

EAST ELEVATION (PROPOSED) 1/4" = 1'-0"



SOUTH ELEVATION (PROPOSED)

1/4" = 1'-0"

RESIDENTIAL REMODEL

W I L L I A M ROWA N

321 PEACON LANE

KEY WEST, FLORIDA

DATE: 9-24-18

PROJECT NO :

5 OF 6





NORTH ELEVATION (PROPOSED)

1/4" = 1'-0"

LLIAM ROWA N ARCHITECTURE

PROJECT NO :

DATE: 9-24-18

6 OF 6

REMODEI

RESIDENTIAL

The Historic Architectural Review Commission will hold a public hearing at 5:30 p.m., October 23, 2018 at Key West City Hall, 1300 White Street, Key West, Florida. The purpose of the hearing will be to consider a request for:

RENOVATIONS OF MAIN HOUSE INCLUDING FRONT PORCH.
NEW ONE-STORY REAR ADDITION WITH DECK. NEW ONESTORY ACCESSORY STRUCTURE, POOL, SPA, DECK, FENCING,
AND NEW CARPORT. REMOVAL OF ENCLOSING WALLS AT
FRONT PORCH. DEMOLITION OF ATTACHED GARAGE AND
REAR ONE-STORY ADDITION.

FOR #627 CAROLINE STREET

Applicant - William Rowan

Application #H2018-0010

If you wish to see the application or have any questions, you may visit the Planning Department during regular office hours at 1300 White Street, call 305-809-3975 or visit our website at www.cityofkeywest-fl.gov.

THIS NOTICE CAN NOT BE REMOVED FROM THE SITE UNTIL HARC FINAL DETERMINATION

ADA ASSISTANCE: It is the policy of the City of Key West to comply with all requirements of the Americans with Disabilities Act (ADA). Please call the TTY number at 800-955-8771 or 800-955-8770 (Voice) or the ADA Coordinator at 305-809-3731 at least five business days in advance for sign language interpreters, assistive listening devices, or materials in accessible format.

PROPERTY APPRAISER INFORMATION



Disclaimer

The Monroe County Property Appraiser's office maintains data on property within the County solely for the purpose of fulfilling its responsibility to secure a just valuation for ad valorem tax purposes of all property within the County. The Monroe County Property Appraiser's office cannot guarantee its accuracy for any other purpose. Likewise, data provided regarding one tax year may not be applicable in prior or subsequent years. By requesting such data, you hereby understand and agree that the data is intended for ad valorem tax purposes only and should not be relied on for any other purpose.

By continuing into this site you assert that you have read and agree to the above statement.

Summary

Parcel ID 00000850-000000
Account # 1000868
Property ID 1000868
Millage Group 12KW

Location 627 CAROLINE St, KEY WEST

Address

 Legal
 KW PT LOT 1 SQR 12 OR210-556/57 OR553-1036 PROB NO

 Description
 86-30-CP-23 PROB NO 86-168-CP-10 OR983-277/279

OR1807-1339/40R/S OR2725-252/53 OR2899-811/816

(Note: Not to be used on legal documents) 6108

SINGLE FAMILY RESID (0100)

Neighborhood

Property Class

Subdivision

Sec/Twp/Rng 06/68/25 Affordable No

Housing



Owner

KWRH LLC 817 Duval St Key West FL 33040

Valuation

	2017	2016	2015	2014
+ Market Improvement Value	\$263,813	\$228,677	\$223,133	\$221,604
+ Market Misc Value	\$2,584	\$3,216	\$3,073	\$3,044
+ Market Land Value	\$531,134	\$473,421	\$476,206	\$444,459
= Just Market Value	\$797,531	\$705,314	\$702,412	\$669,107
= Total Assessed Value	\$775,845	\$705,314	\$696,579	\$633,254
- School Exempt Value	\$O	\$0	\$0	\$0
= School Taxable Value	\$797.531	\$705.314	\$702,412	\$669.107

Land

Land Use	Number of Units	Unit Type	Frontage	Depth
RESIDENTIAL DRY (010D)	4.541.00	Square Foot	49.5	96

Buildings

Building ID

Style2 STORY ELEV FOUNDATIONBuilding TypeS.F.R. - R1/R1Gross Sq Ft2888Finished Sq Ft2230Stories2 FloorConditionAVERAGEPerimeter308

Functional Obs 0 Economic Obs 0 Depreciation % 38

Interior Walls WALL BD/WD WAL

WD FRAME **Exterior Walls** Year Built 1938 **EffectiveYearBuilt** 1981 Foundation CONC BLOCK Roof Type GABLE/HIP **Roof Coverage** MFTAI CONC S/B GRND Flooring Type **Heating Type** NONE with 0% NONE Bedrooms

Full Bathrooms 2 Half Bathrooms 0 Grade 550 Number of Fire PI 0

 Code
 Description
 Sketch Area
 Finished Area
 Perimeter

 OPX
 EXC OPEN PORCH
 120
 0
 58

 FLA
 FLOOR LIV AREA
 2,230
 2,230
 308

Code	Description	Sketch Area	Finished Area	Perimeter
GBF	GAR FIN BLOCK	144	0	50
OUU	OP PR UNFIN UL	346	0	92
OPF	OP PRCH FIN LL	48	0	28
TOTAL		2,888	2,230	536

Yard Items

Description	Year Built	Roll Year	Quantity	Units	Grade	
FENCES	1986	1987	1	136 SF	5	
AIR COND	2003	2004	1	2 UT	1	

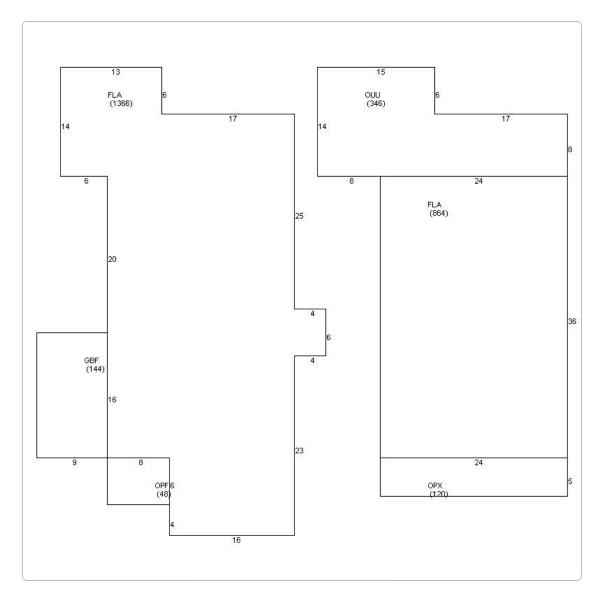
Sales

Sale Date	Sale Price	Instrument	Instrument Number	Deed Book	Deed Page	Sale Qualification	Vacant or Improved
3/29/2018	\$850,000	Warranty Deed	2162479	2899	811	37 - Unqualified	Improved
8/20/2014	\$0	Warranty Deed		2725	252	11 - Unqualified	Improved
6/1/1986	\$130,000	Warranty Deed		983	277	Q - Qualified	Improved
2/1/1973	\$28,000	Conversion Code		553	1036	Q - Qualified	Improved

Permits

Number ♦	Date Issued 🕏	Date Completed 🕏	Amount ♦ Permit Type ♦	Notes ♦
17-4693	12/27/2017		\$2,359	IRMA DMG-80LF OF 6'H FENCE 300SF OF DECKING 80SF OF SIDING
03-1520	4/25/2003	7/21/2003	\$2,000	PAINTED HOUSE
03-0725	3/27/2003	7/21/2003	\$10,200	ELECTRIC FOR (2) CENTRAL

Sketches (click to enlarge)



Photos



Мар



No data available for the following modules: Commercial Buildings, Mobile Home Buildings, Exemptions.

The Monroe County Property Appraiser's office maintains data on property within the County solely for the purpose of fulfilling its responsibility to secure a just valuation for ad valorem tax purposes of all property within the County. The Monroe County $Property\ Appraiser's\ office\ cannot\ guarantee\ its\ accuracy\ for\ any\ other\ purpose.\ Likewise,\ data\ provided\ regarding\ one\ tax\ year\ property\ property$ $may \ not \ be \ applicable \ in \ prior \ or \ subsequent \ years. \ By \ requesting \ such \ data, you \ hereby \ understand \ and \ agree \ that \ the$

Last Data Upload: 5/7/2018 5:24:54 PM

Developed by The Schneider Corporation