Key West Citizen 3420 Northside Dr Key West, FL 33040

Inquiry Number: 5514948.2s

December 18, 2018

The EDR Radius Map™ Report with GeoCheck®



TABLE OF CONTENTS

SECTION	PAGE
Executive Summary	ES1
Overview Map.	2
Detail Map.	3
Map Findings Summary	4
Map Findings.	8
Orphan Summary	98
Government Records Searched/Data Currency Tracking	GR-1
GEOCHECK ADDENDUM	
Physical Setting Source Addendum	A-1
Physical Setting Source Summary	A-2
Physical Setting SSURGO Soil Map.	A-5
Physical Setting Source Map.	A-9
Physical Setting Source Map Findings.	A-11
Physical Setting Source Records Searched	PSGR-1

Thank you for your business.Please contact EDR at 1-800-352-0050 with any questions or comments.

Disclaimer - Copyright and Trademark Notice

This Report contains certain information obtained from a variety of public and other sources reasonably available to Environmental Data Resources, Inc. It cannot be concluded from this Report that coverage information for the target and surrounding properties does not exist from other sources. NO WARRANTY EXPRESSED OR IMPLIED, IS MADE WHATSOEVER IN CONNECTION WITH THIS REPORT. ENVIRONMENTAL DATA RESOURCES, INC. SPECIFICALLY DISCLAIMS THE MAKING OF ANY SUCH WARRANTIES, INCLUDING WITHOUT LIMITATION, MERCHANTABILITY OR FITNESS FOR A PARTICULAR USE OR PURPOSE. ALL RISK IS ASSUMED BY THE USER. IN NO EVENT SHALL ENVIRONMENTAL DATA RESOURCES, INC. BE LIABLE TO ANYONE, WHETHER ARISING OUT OF ERRORS OR OMISSIONS, NEGLIGENCE, ACCIDENT OR ANY OTHER CAUSE, FOR ANY LOSS OF DAMAGE, INCLUDING, WITHOUT LIMITATION, SPECIAL, INCIDENTAL, CONSEQUENTIAL, OR EXEMPLARY DAMAGES. ANY LIABILITY ON THE PART OF ENVIRONMENTAL DATA RESOURCES, INC. IS STRICTLY LIMITED TO A REFUND OF THE AMOUNT PAID FOR THIS REPORT. Purchaser accepts this Report "AS IS". Any analyses, estimates, ratings, environmental risk levels or risk codes provided in this Report are provided for illustrative purposes only, and are not intended to provide, nor should they be interpreted as providing any facts regarding, or prediction or forecast of, any environmental risk for any property. Only a Phase I Environmental Site Assessment performed by an environmental professional can provide information regarding the environmental risk for any property. Additionally, the information provided in this Report is not to be construed as legal advice.

Copyright 2018 by Environmental Data Resources, Inc. All rights reserved. Reproduction in any media or format, in whole or in part, of any report or map of Environmental Data Resources, Inc., or its affiliates, is prohibited without prior written permission.

EDR and its logos (including Sanborn and Sanborn Map) are trademarks of Environmental Data Resources, Inc. or its affiliates. All other trademarks used herein are the property of their respective owners.

A search of available environmental records was conducted by Environmental Data Resources, Inc (EDR). The report was designed to assist parties seeking to meet the search requirements of EPA's Standards and Practices for All Appropriate Inquiries (40 CFR Part 312), the ASTM Standard Practice for Environmental Site Assessments (E 1527-13), the ASTM Standard Practice for Environmental Site Assessments for Forestland or Rural Property (E 2247-16), the ASTM Standard Practice for Limited Environmental Due Diligence: Transaction Screen Process (E 1528-14) or custom requirements developed for the evaluation of environmental risk associated with a parcel of real estate.

TARGET PROPERTY INFORMATION

ADDRESS

3420 NORTHSIDE DR KEY WEST, FL 33040

COORDINATES

Latitude (North): 24.5693450 - 24° 34′ 9.64″ Longitude (West): 81.7617700 - 81° 45′ 42.37″

Universal Tranverse Mercator: Zone 17 UTM X (Meters): 422861.4 UTM Y (Meters): 2717320.8

Elevation: 1 ft. above sea level

USGS TOPOGRAPHIC MAP ASSOCIATED WITH TARGET PROPERTY

Target Property Map: 5656373 KEY WEST, FL

Version Date: 2012

East Map: 5655612 BOCA CHICA KEY, FL

Version Date: 2012

AERIAL PHOTOGRAPHY IN THIS REPORT

Portions of Photo from: 20151124 Source: USDA

MAPPED SITES SUMMARY

Target Property Address: 3420 NORTHSIDE DR KEY WEST, FL 33040

Click on Map ID to see full detail.

MAP ID	SITE NAME	ADDRESS		RELATIVE ELEVATION	DIST (ft. & mi.) DIRECTION
A1	THE CITIZEN	3420 NORTHSIDE DR	RCRA NonGen / NLR		TP
A2	THE CITIZEN	3420 NORTHSIDE DR	FINDS, ECHO		TP
3	KEY WEST CITY-WWTP	TRUMBO POINT ANNEX F	AST	Higher	631, 0.120, WSW
B4	ROYAL FURNITURE	3326 N ROOSEVELT BLV	RCRA NonGen / NLR	Lower	743, 0.141, NW
B5	WINN DIXIE STORES IN	3316 N ROOSEVELT BLV	AST	Lower	799, 0.151, WNW
B6	PUBLIX SUPER MARKET	3316 N ROOSEVELT BLV	AST	Lower	799, 0.151, WNW
B7	PUBLIX STORE #0500	3316 N ROOSEVELT BLV	RCRA-CESQG	Lower	799, 0.151, WNW
8	BAYSIDE INN	3444 N ROOSEVELT AVE	LUST, UST, AST, CLEANUP SITES, DWM CONTAM	Lower	818, 0.155, NNE
C9	SEARS	3202 N ROOSEVELT BLV	RCRA-CESQG, FINDS, ECHO	Lower	1055, 0.200, West
C10	SEARS #2215	3202 N ROOSEVELT BLV	LUST, UST, CLEANUP SITES, DWM CONTAM, RESP PA	RTY,.Lower	1055, 0.200, West
C11	SEARS ROEBUCK & CO	3202 N ROOSEVELT BLV	RCRA-CESQG	Lower	1055, 0.200, West
C12	AAA DRY CLEANERS	3228 N ROOSEVELT BLV	RCRA NonGen / NLR, FINDS, ECHO	Lower	1055, 0.200, West
13	MORRISON SALES SERVI	3500 N ROOSEVELT BLV	RCRA-CESQG, FINDS, ECHO	Lower	1115, 0.211, NE
C14	RITE AID #2145	3300 N ROOSEVELT BLV	RCRA NonGen / NLR, FINDS, ECHO	Lower	1158, 0.219, West
15	FORMER NAS ZONE G -	NAS KEY WEST	INST CONTROL, DWM CONTAM	Higher	1220, 0.231, South
16	DION C STORE LLC #21	3700 N ROOSEVELT BLV	LUST, UST, CLEANUP SITES, DWM CONTAM, Financial	. Lower	1549, 0.293, ENE
17	FORMER POINCIANA ELE	1212 14TH STREET	CLEANUP SITES, RESP PARTY, UIC	Higher	2080, 0.394, SSW
18	DION C STORES LLC#20	3228 FLAGLER AVE	LUST, UST, CLEANUP SITES, DWM CONTAM, Financial	. Higher	2469, 0.468, South
19	CIRCLE K #2708815	3032 N ROOSEVELT BLV	LUST, UST, DWM CONTAM, Financial Assurance	Higher	2472, 0.468, WSW
20	HERTZ RENT A CAR	3840 N ROOSEVELT BLV	LUST, UST, AST, ASBESTOS, Financial Assurance,	Higher	2477, 0.469, ENE
21	WICKER'S FIELD DDMS	FLAGLER BETWEEN KENN	SWF/LF	Lower	2491, 0.472, SSW

TARGET PROPERTY SEARCH RESULTS

The target property was identified in the following records. For more information on this property see page 8 of the attached EDR Radius Map report:

Site	Database(s)	EPA ID
THE CITIZEN 3420 NORTHSIDE DR KEY WEST, FL 33040	RCRA NonGen / NLR EPA ID:: FLR000215483	FLR000215483
THE CITIZEN 3420 NORTHSIDE DR	FINDS Registry ID:: 110064674598	N/A
KEY WEST, FL 33040	ECHO Registry ID: 110064674598	

DATABASES WITH NO MAPPED SITES

No mapped sites were found in EDR's search of available ("reasonably ascertainable ") government records either on the target property or within the search radius around the target property for the following databases:

STANDARD ENVIRONMENTAL RECORDS

Federal NPL site list	
NPL Proposed NPL NPL LIENS.	Proposed National Priority List Sites
Federal Delisted NPL site lis	st
Delisted NPL	National Priority List Deletions
Federal CERCLIS list	
	Federal Facility Site Information listing Superfund Enterprise Management System
Federal CERCLIS NFRAP si	te list
SEMS-ARCHIVE	Superfund Enterprise Management System Archive
Federal RCRA CORRACTS (facilities list
CORRACTO	O S A S B
CORRACTS	Corrective Action Report
Federal RCRA non-CORRAC	CTS TSD facilities list
RCRA-TSDF	RCRA - Treatment, Storage and Disposal

Federal RCRA generators lis	st
	RCRA - Large Quantity Generators RCRA - Small Quantity Generators
Federal institutional controls	s / engineering controls registries
US ENG CONTROLS	Land Use Control Information System Engineering Controls Sites List Sites with Institutional Controls
Federal ERNS list	
ERNS	Emergency Response Notification System
State- and tribal - equivalent	CERCLIS
SHWS	Florida's State-Funded Action Sites
State and tribal leaking store	age tank lists
LASTINDIAN LUST	Leaking Aboveground Storage Tank Listing Leaking Underground Storage Tanks on Indian Land
State and tribal registered st	torage tank lists
FF TANKS	Underground Storage Tanks on Indian Land
State and tribal institutional	control / engineering control registries
ENG CONTROLS	Institutional Controls Registry
State and tribal voluntary cle	eanup sites
VCPINDIAN VCP	Voluntary Cleanup Sites Voluntary Cleanup Priority Listing
State and tribal Brownfields	sites
BROWNFIELDS	Brownfields Sites Database
ADDITIONAL ENVIRONMENTAL	RECORDS
Local Brownfield lists	
US BROWNFIELDS	A Listing of Brownfields Sites

ODI....... Open Dump Inventory IHS OPEN DUMPS...... Open Dumps on Indian Land

Local Lists of Hazardous waste / Contaminated Sites

US HIST CDL Delisted National Clandestine Laboratory Register

PRIORITYCLEANERS...... Priority Ranking List

FI Sites..... Sites List

US CDL...... National Clandestine Laboratory Register

Local Land Records

LIENS 2..... CERCLA Lien Information

Records of Emergency Release Reports

HMIRS..... Hazardous Materials Information Reporting System

Other Ascertainable Records

FUDS Formerly Used Defense Sites DOD Department of Defense Sites

SCRD DRYCLEANERS...... State Coalition for Remediation of Drycleaners Listing

US FIN ASSUR..... Financial Assurance Information

EPA WATCH LIST..... EPA WATCH LIST

TSCA..... Toxic Substances Control Act

TRIS...... Toxic Chemical Release Inventory System

RAATS...... RCRA Administrative Action Tracking System

ICIS...... Integrated Compliance Information System

Act)/TSCA (Toxic Substances Control Act)

MLTS....... Material Licensing Tracking System COAL ASH DOE...... Steam-Electric Plant Operation Data

COAL ASH EPA..... Coal Combustion Residues Surface Impoundments List

PCB TRANSFORMER...... PCB Transformer Registration Database

RADINFO...... Radiation Information Database

HIST FTTS..... FIFRA/TSCA Tracking System Administrative Case Listing

DOT OPS..... Incident and Accident Data

CONSENT..... Superfund (CERCLA) Consent Decrees

INDIAN RESERV..... Indian Reservations

FUSRAP..... Formerly Utilized Sites Remedial Action Program

UMTRA..... Uranium Mill Tailings Sites

LEAD SMELTERS..... Lead Smelter Sites

US AIRS...... Aerometric Information Retrieval System Facility Subsystem

US MINES...... Mines Master Index File ABANDONED MINES..... Abandoned Mines

UXO...... Unexploded Ordnance Sites

DOCKET HWC..... Hazardous Waste Compliance Docket Listing FUELS PROGRAM..... EPA Fuels Program Registered Listing

AIRS..... Permitted Facilities Listing

ASBESTOS..... ASBESTOS

CLEANUP SITES..... DEP Cleanup Sites - Contamination Locator Map Listing

DEDB _____ Ethylene Dibromide Database Results

DRYCLEANERS...... Drycleaning Facilities

Financial Assurance Information Listing

FL Cattle Dip. Vats..... Cattle Dipping Vats

SITE INV SITES..... Site Investigation Section Sites Listing

TIER 2..... Tier 2 Facility Listing

UIC...... Underground Injection Wells Database Listing NPDES...... Wastewater Facility Regulation Database

EDR HIGH RISK HISTORICAL RECORDS

EDR Exclusive Records

EDR MGP...... EDR Proprietary Manufactured Gas Plants
EDR Hist Auto..... EDR Exclusive Historical Auto Stations
EDR Hist Cleaner... EDR Exclusive Historical Cleaners

EDR RECOVERED GOVERNMENT ARCHIVES

Exclusive Recovered Govt. Archives

RGA HWS	Recovered Government Archive State Hazardous Waste Facilities List
RGA LF	Recovered Government Archive Solid Waste Facilities List
RGA LUST	Recovered Government Archive Leaking Underground Storage Tank

SURROUNDING SITES: SEARCH RESULTS

Surrounding sites were identified in the following databases.

Elevations have been determined from the USGS Digital Elevation Model and should be evaluated on a relative (not an absolute) basis. Relative elevation information between sites of close proximity should be field verified. Sites with an elevation equal to or higher than the target property have been differentiated below from sites with an elevation lower than the target property.

Page numbers and map identification numbers refer to the EDR Radius Map report where detailed data on individual sites can be reviewed.

Sites listed in bold italics are in multiple databases.

Unmappable (orphan) sites are not considered in the foregoing analysis.

STANDARD ENVIRONMENTAL RECORDS

Federal RCRA generators list

RCRA-CESQG: RCRAInfo is EPA's comprehensive information system, providing access to data supporting the Resource Conservation and Recovery Act (RCRA) of 1976 and the Hazardous and Solid Waste Amendments (HSWA) of 1984. The database includes selective information on sites which generate, transport, store, treat and/or dispose of hazardous waste as defined by the Resource Conservation and Recovery Act (RCRA). Conditionally exempt small quantity generators (CESQGs) generate less than 100 kg of hazardous waste, or less than 1 kg of acutely hazardous waste per month.

A review of the RCRA-CESQG list, as provided by EDR, and dated 03/01/2018 has revealed that there are 4 RCRA-CESQG sites within approximately 0.25 miles of the target property.

Lower Elevation	Address	Direction / Distance	Map ID	Page
PUBLIX STORE #0500 EPA ID:: FLR000196006	3316 N ROOSEVELT BLV	WNW 1/8 - 1/4 (0.151 mi.)	B7	14
SEARS EPA ID:: FLD984259465	3202 N ROOSEVELT BLV	W 1/8 - 1/4 (0.200 mi.)	C9	21
SEARS ROEBUCK & CO EPA ID:: FLTMP8901798	3202 N ROOSEVELT BLV	W 1/8 - 1/4 (0.200 mi.)	C11	35
MORRISON SALES SERVI EPA ID:: FLD092242213	3500 N ROOSEVELT BLV	NE 1/8 - 1/4 (0.211 mi.)	13	39

State and tribal landfill and/or solid waste disposal site lists

SWF/LF: The Solid Waste Facilities/Landfill Sites records typically contain an inventory of solid waste disposal facilities or landfills in a particular state. The data come from the Department of Environmental Protection's Facility Directory (Solid Waste Facilities).

A review of the SWF/LF list, as provided by EDR, has revealed that there is 1 SWF/LF site within approximately 0.5 miles of the target property.

Lower Elevation	Address	Direction / Distance	Map ID	Page
WICKER'S FIELD DDMS	FLAGLER BETWEEN KENN	SSW 1/4 - 1/2 (0.472 mi.)	21	96
Database: SWF/LF, Date of Govern	ment Version: 07/16/2018			
Facility-Site Id: 98407				

State and tribal leaking storage tank lists

Class Status: INACTIVE (I)

LUST: The Leaking Underground Storage Tank Incident Reports contain an inventory of reported leaking underground storage tank incidents. The data come from the Department of Environmental Protection's PCTO1--Petroleum Contamination Detail Report.

A review of the LUST list, as provided by EDR, and dated 10/16/2018 has revealed that there are 6 LUST sites within approximately 0.5 miles of the target property.

Equal/Higher Elevation	Address	Direction / Distance	Map ID	Page
DION C STORES LLC#20 Facility Status: OPEN	3228 FLAGLER AVE	S 1/4 - 1/2 (0.468 mi.)	18	62
Facility-Site Id: 8511705				

Discharge Cleanup Status: ANTD - APPROVED - NO TASK LEVEL DATA

Discharge Cleanup Status: SA - SA ONGOING

Discharge Cleanup Status: PNTD - PARTIAL ELIGIBILITY - NO TASK LEVEL DATA

CIRCLE K #2708815 3032 N ROOSEVELT BLV WSW 1/4 - 1/2 (0.468 mi.) 19 75

Facility Status: OPEN Facility-Site Id: 8842365

Discharge Cleanup Status: SA - SA ONGOING Discharge Cleanup Status: RA - RA ONGOING

HERTZ RENT A CAR 3840 N ROOSEVELT BLV ENE 1/4 - 1/2 (0.469 mi.) 20 90

Facility Status: CLOSED Facility-Site Id: 8511674

Discharge Cleanup Status: NFA - NFA COMPLETE

Lower Elevation	Address	Direction / Distance	мар ір	Page
BAYSIDE INN Facility Status: CLOSED Facility-Site Id: 9102775 Discharge Cleanup Status: RA - RA	3444 N ROOSEVELT AVE	NNE 1/8 - 1/4 (0.155 mi.)	8	15
SEARS #2215 Facility Status: CLOSED Facility-Site Id: 8628217 Discharge Cleanup Status: SA - SA	3202 N ROOSEVELT BLV ONGOING	W 1/8 - 1/4 (0.200 mi.)	C10	23
DION C STORE LLC #21	3700 N ROOSEVELT BLV	ENE 1/4 - 1/2 (0.293 mi.)	16	45

Facility Status: OPEN Facility-Site Id: 8511639

Discharge Cleanup Status: PNTD - PARTIAL ELIGIBILITY - NO TASK LEVEL DATA

Discharge Cleanup Status: RA - RA ONGOING

State and tribal registered storage tank lists

UST: The Underground Storage Tank database contains registered USTs. Shortly after the September 11 event, the DEP was instructed to remove the detail about some of the storage tank facilities in the state from their reports. Federal-owned facilities and bulk storage facilities are included in that set.

A review of the UST list, as provided by EDR, has revealed that there are 2 UST sites within approximately 0.25 miles of the target property.

Lower Elevation	Address	Direction / Distance	Map ID	Page
BAYSIDE INN	3444 N ROOSEVELT AVE	NNE 1/8 - 1/4 (0.155 mi.)	8	15
Database: UST, Date of Governm	ent Version: 10/16/2018			
Tank Status: B				
Facility-Site Id: 9102775				
Facility Status: CLOSED				
SEARS #2215	3202 N ROOSEVELT BLV	W 1/8 - 1/4 (0.200 mi.)	C10	23
Database: UST, Date of Governm	ent Version: 10/16/2018			
Tank Status: B				

Facility-Site Id: 8628217
Facility Status: CLOSED

AST: Shortly after the Sept 11 event, the DEP was instructed to remove the detail about some of the storage tank facilities in the state from their reports. Federal-owned facilities and bulk storage facilities are included in that set.

A review of the AST list, as provided by EDR, has revealed that there are 4 AST sites within approximately 0.25 miles of the target property.

Equal/Higher Elevation	Address	Direction / Distance	Map ID	Page
KEY WEST CITY-WWTP Database: AST, Date of Government Facility-Site Id: 9201025 Facility Status: OPEN Facility Status: OPEN	TRUMBO POINT ANNEX F nt Version: 10/16/2018	WSW 0 - 1/8 (0.120 mi.)	3	9
Lower Elevation	Address	Direction / Distance	Map ID	Page
WINN DIXIE STORES IN Database: AST, Date of Government Facility-Site Id: 9300642 Facility Status: CLOSED Facility Status: CLOSED	3316 N ROOSEVELT BLV nt Version: 10/16/2018	WNW 1/8 - 1/4 (0.151 mi.)	B5	12
PUBLIX SUPER MARKET Database: AST, Date of Government Facility-Site Id: 9808299 Facility Status: OPEN Facility Status: OPEN	3316 N ROOSEVELT BLV nt Version: 10/16/2018	WNW 1/8 - 1/4 (0.151 mi.)	B6	13
BAYSIDE INN Database: AST, Date of Government Facility-Site Id: 9102775 Facility Status: CLOSED	3444 N ROOSEVELT AVE nt Version: 10/16/2018	NNE 1/8 - 1/4 (0.155 mi.)	8	15

State and tribal institutional control / engineering control registries

INST CONTROL: The registry is a database of all contaminated sites in the state of Florida which are subject to institutional and engineering controls.

A review of the INST CONTROL list, as provided by EDR, and dated 10/01/2018 has revealed that there is 1 INST CONTROL site within approximately 0.5 miles of the target property.

Equal/Higher Elevation	Address	Direction / Distance	Map ID	Page
FORMER NAS ZONE G -	NAS KEY WEST	S 1/8 - 1/4 (0.231 mi.)	15	44
Facility-Site Id: DOD_9_3289				

ADDITIONAL ENVIRONMENTAL RECORDS

Other Ascertainable Records

Facility Status: CLOSED

RCRA NonGen / NLR: RCRAInfo is EPA's comprehensive information system, providing access to data supporting the Resource Conservation and Recovery Act (RCRA) of 1976 and the Hazardous and Solid Waste Amendments (HSWA) of 1984. The database includes selective information on sites which generate, transport, store, treat and/or dispose of hazardous waste as defined by the Resource Conservation and Recovery Act (RCRA). Non-Generators do not presently generate hazardous waste.

A review of the RCRA NonGen / NLR list, as provided by EDR, and dated 03/01/2018 has revealed that there are 3 RCRA NonGen / NLR sites within approximately 0.25 miles of the target property.

Lower Elevation	Address	Direction / Distance	Map ID	Page
ROYAL FURNITURE EPA ID:: FLR000170142	3326 N ROOSEVELT BLV	NW 1/8 - 1/4 (0.141 mi.)	B4	11
AAA DRY CLEANERS EPA ID:: FLD984231233	3228 N ROOSEVELT BLV	W 1/8 - 1/4 (0.200 mi.)	C12	36
RITE AID #2145	3300 N ROOSEVELT BLV	W 1/8 - 1/4 (0.219 mi.)	C14	42

DWM CONTAM: A listing of active or known sites. The listing includes sites that need cleanup but are not actively being working on because the agency currently does not have funding (primarily petroleum and drycleaning).

A review of the DWM CONTAM list, as provided by EDR, and dated 09/30/2017 has revealed that there are 6 DWM CONTAM sites within approximately 0.5 miles of the target property.

Equal/Higher Elevation	Address	Direction / Distance	Map ID	Page
FORMER NAS ZONE G - DION C STORES LLC#20 Program Site Id: 8511705	NAS KEY WEST 3228 FLAGLER AVE	S 1/8 - 1/4 (0.231 mi.) S 1/4 - 1/2 (0.468 mi.)	15 18	44 62
CIRCLE K #2708815 Program Site Id: 8842365	3032 N ROOSEVELT BLV	WSW 1/4 - 1/2 (0.468 mi.)	19	75
Lower Elevation	Address	Direction / Distance	Map ID	Page
BAYSIDE INN Program Site Id: 9102775	3444 N ROOSEVELT AVE	NNE 1/8 - 1/4 (0.155 mi.)	8	15
SEARS #2215 Program Site Id: 8628217	3202 N ROOSEVELT BLV	W 1/8 - 1/4 (0.200 mi.)	C10	23
DION C STORE LLC #21 Program Site Id: 8511639	3700 N ROOSEVELT BLV	ENE 1/4 - 1/2 (0.293 mi.)	16	45

RESP PARTY: Open, inactive and closed responsible party sites

A review of the RESP PARTY list, as provided by EDR, and dated 10/01/2018 has revealed that there are 2 RESP PARTY sites within approximately 0.5 miles of the target property.

Equal/Higher Elevation	Address	Direction / Distance	Map ID	Page	
FORMER POINCIANA ELE Site Status: OPEN 1212 14TH STREET		SSW 1/4 - 1/2 (0.394 mi.)	17	60	
Lower Elevation	Address	Direction / Distance	Map ID	Page	
SEARS #2215	3202 N ROOSEVELT BLV	W 1/8 - 1/4 (0.200 mi.)	C10	23	

Site Status: OPEN

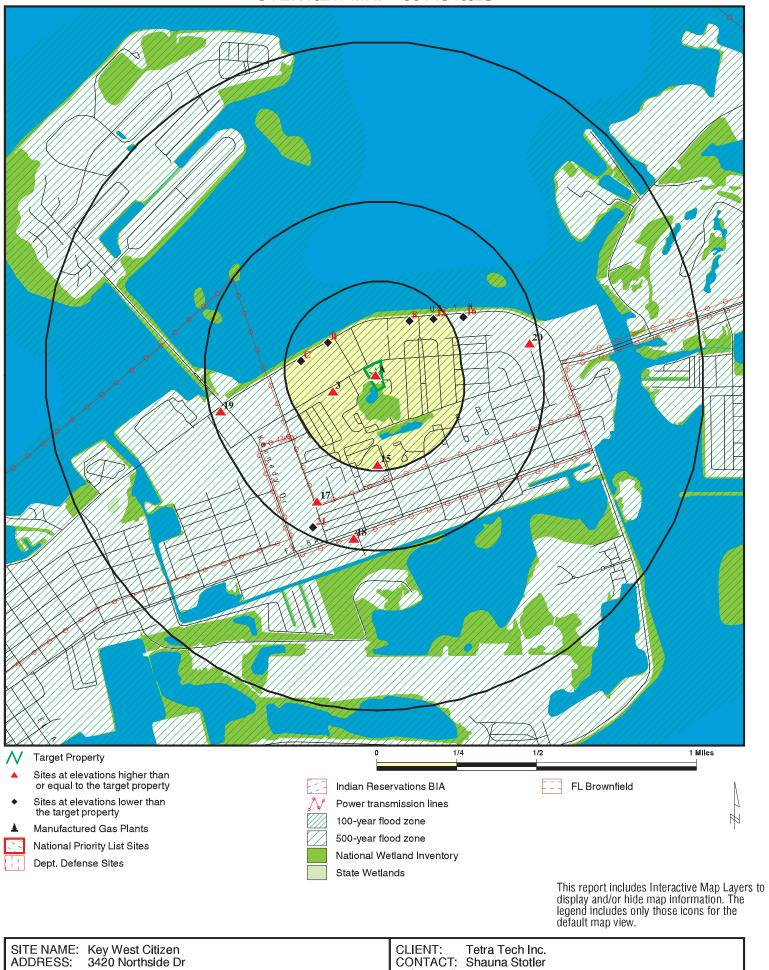
Due to poor or inadequate address information, the following sites were not mapped. Count: 2 records.

Site Name Database(s)

EVERGLADES NATL PK-FT JEFFERSON CUDJOE KEY SANITARY LANDFILL

LUST, FF TANKS

OVERVIEW MAP - 5514948.2S



Key West FL 33040

24.569345 / 81.76177

LAT/LONG:

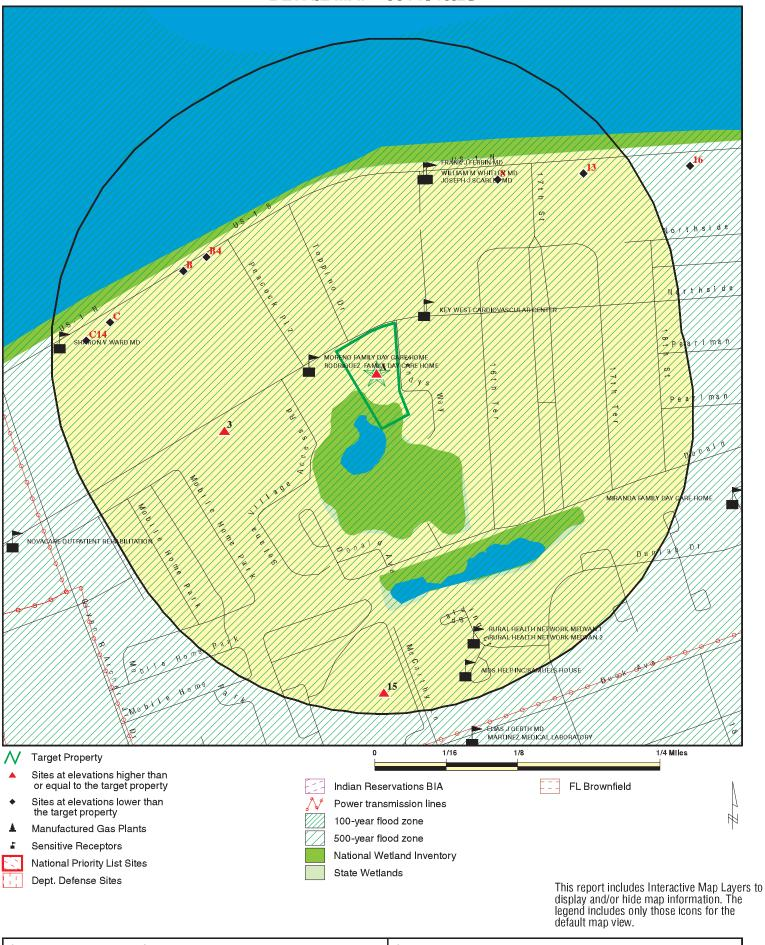
December 18, 2018 10:43 am

Copyright © 2018 EDR, Inc. © 2015 TomTom Rel. 2015.

INQUIRY#: 5514948.2s

DATE:

DETAIL MAP - 5514948.2S



SITE NAME: Key West Citizen

ADDRESS: 3420 Northside Dr

Key West FL 33040

LAT/LONG: 24.569345 / 81.76177

CLIENT: Tetra Tech Inc.

CONTACT: Shauna Stotler

INQUIRY #: 5514948.2s

DATE: December 18, 2018 10:47 am

Database	Search Distance (Miles)	Target Property	< 1/8	1/8 - 1/4	1/4 - 1/2	1/2 - 1	> 1	Total Plotted
STANDARD ENVIRONMEN	TAL RECORDS							
Federal NPL site list								
NPL Proposed NPL NPL LIENS	1.000 1.000 1.000		0 0 0	0 0 0	0 0 0	0 0 0	NR NR NR	0 0 0
Federal Delisted NPL sit	te list							
Delisted NPL	1.000		0	0	0	0	NR	0
Federal CERCLIS list								
FEDERAL FACILITY SEMS	0.500 0.500		0 0	0 0	0 0	NR NR	NR NR	0 0
Federal CERCLIS NFRA	P site list							
SEMS-ARCHIVE	0.500		0	0	0	NR	NR	0
Federal RCRA CORRAC	TS facilities lis	t						
CORRACTS	1.000		0	0	0	0	NR	0
Federal RCRA non-COR	RACTS TSD fa	cilities list						
RCRA-TSDF	0.500		0	0	0	NR	NR	0
Federal RCRA generator	rs list							
RCRA-LQG RCRA-SQG RCRA-CESQG	0.250 0.250 0.250		0 0 0	0 0 4	NR NR NR	NR NR NR	NR NR NR	0 0 4
Federal institutional cor engineering controls re								
LUCIS US ENG CONTROLS US INST CONTROL	0.500 0.500 0.500		0 0 0	0 0 0	0 0 0	NR NR NR	NR NR NR	0 0 0
Federal ERNS list								
ERNS	TP		NR	NR	NR	NR	NR	0
State- and tribal - equiva	alent CERCLIS							
SHWS	1.000		0	0	0	0	NR	0
State and tribal landfill a solid waste disposal site								
SWF/LF	0.500		0	0	1	NR	NR	1
State and tribal leaking	storage tank lis	sts						
LUST LAST INDIAN LUST	0.500 0.500 0.500		0 0 0	2 0 0	4 0 0	NR NR NR	NR NR NR	6 0 0
State and tribal register	ed storage tank	k lists						
FEMA UST	0.250		0	0	NR	NR	NR	0

Database	Search Distance (Miles)	Target Property	< 1/8	1/8 - 1/4	1/4 - 1/2	1/2 - 1	<u>> 1</u>	Total Plotted
FF TANKS UST AST INDIAN UST TANKS	0.250 0.250 0.250 0.250 0.250		0 0 1 0	0 2 3 0	NR NR NR NR NR	NR NR NR NR NR	NR NR NR NR NR	0 2 4 0
State and tribal institution control / engineering co		s						
ENG CONTROLS INST CONTROL	0.500 0.500		0 0	0 1	0 0	NR NR	NR NR	0 1
State and tribal voluntar	ry cleanup site	es						
VCP INDIAN VCP	0.500 0.500		0 0	0 0	0 0	NR NR	NR NR	0 0
State and tribal Brownfi	elds sites							
BROWNFIELDS	0.500		0	0	0	NR	NR	0
ADDITIONAL ENVIRONME	NTAL RECORDS	<u>s</u>						
Local Brownfield lists								
US BROWNFIELDS	0.500		0	0	0	NR	NR	0
Local Lists of Landfill / S Waste Disposal Sites	Solid							
SWRCY INDIAN ODI DEBRIS REGION 9 ODI IHS OPEN DUMPS	0.500 0.500 0.500 0.500 0.500		0 0 0 0	0 0 0 0	0 0 0 0	NR NR NR NR NR	NR NR NR NR NR	0 0 0 0
Local Lists of Hazardou Contaminated Sites	s waste /							
US HIST CDL PRIORITYCLEANERS FI Sites US CDL	TP 0.500 1.000 TP		NR 0 0 NR	NR 0 0 NR	NR 0 0 NR	NR NR 0 NR	NR NR NR NR	0 0 0 0
Local Land Records								
LIENS 2	TP		NR	NR	NR	NR	NR	0
Records of Emergency	Release Repo	rts						
HMIRS SPILLS SPILLS 90 SPILLS 80	TP TP TP TP		NR NR NR NR	NR NR NR NR	NR NR NR NR	NR NR NR NR	NR NR NR NR	0 0 0
Other Ascertainable Red	cords							
RCRA NonGen / NLR FUDS	0.250 1.000	1	0	3 0	NR 0	NR 0	NR NR	4 0

Database	Search Distance (Miles)	Target Property	< 1/8	1/8 - 1/4	1/4 - 1/2	1/2 - 1	> 1	Total Plotted
DOD SCRD DRYCLEANERS US FIN ASSUR EPA WATCH LIST 2020 COR ACTION TSCA TRIS SSTS ROD RMP RAATS PRP PADS ICIS FTTS MLTS COAL ASH DOE COAL ASH EPA PCB TRANSFORMER RADINFO HIST FTTS DOT OPS CONSENT INDIAN RESERV FUSRAP UMTRA LEAD SMELTERS US AIRS US MINES ABANDONED MINES FINDS ECHO UXO DOCKET HWC FUELS PROGRAM AIRS ASBESTOS CLEANUP SITES DEDB DRYCLEANERS DWM CONTAM Financial Assurance FL Cattle Dip. Vats RESP PARTY SITE INV SITES TIER 2 UIC NPDES EDR HIGH RISK HISTORICA EDR Exclusive Records		1 1	0 0 RR O RR RR O RR RR RR R RR O RR RR O O O O O RR O O RR O O O RR O O O O O RR RR	0 0 RR 0 RRR 0 RRR RR RR 0 RRR RR 0 0 0 0 0 RR 0 0 RR 0 RR 0 RR 0 0 3 R 0 1 0 RR RR RR RR RR 0 0 0 0 0 RR 0 0 RR 0 RR 0 RR 0 8 RR 0 1 0 RR 0 0 0 0 0 RR RR	0 0 R R R R R R R R R R R R R R R R R R	0 K K K K K K K K K K K K K K K K K K K	**************************************	000000000000000000000000000000000000000
EDR MGP	1.000		0	0	0	0	NR	0

Database	Search Distance (Miles)	Target Property	< 1/8	1/8 - 1/4	1/4 - 1/2	1/2 - 1	> 1	Total Plotted
EDR Hist Auto EDR Hist Cleaner	0.125 0.125		0	NR NR	NR NR	NR NR	NR NR	0
EDR RECOVERED GOV	-	/ES						
RGA HWS RGA LF RGA LUST	TP TP TP		NR NR NR	NR NR NR	NR NR NR	NR NR NR	NR NR NR	0 0 0
- Totals		3	1	19	9	0	0	32

NOTES:

TP = Target Property

NR = Not Requested at this Search Distance

Sites may be listed in more than one database

Map ID MAP FINDINGS

Direction Distance

Distance Elevation Site EDR ID Number

EDR ID Number

EPA ID Number

A1 THE CITIZEN RCRA NonGen / NLR 1018155522
Target 3420 NORTHSIDE DR FLR000215483

Target 3420 NORTHSIDE DR Property KEY WEST, FL 33040

Site 1 of 2 in cluster A

Actual: RCRA NonGen / NLR:

1 ft. Date form received by agency: 05/22/2015
Facility name: THE CITIZEN

Facility address: 3420 NORTHSIDE DR

KEY WEST, FL 33040-4254

EPA ID: FLR000215483
Mailing address: NORTHSIDE DR

KEY WEST, FL 33040-4254

Contact: NON NOTIFIER
Contact address: BLAIR STONE ROAD

TALLAHASSEE, FL 32399-2400

Contact country: US

Contact telephone: 850-245-8707
Contact email: Not reported
EPA Region: 04
Land type: Private

Classification: Non-Generator

Description: Handler: Non-Generators do not presently generate hazardous waste

Handler Activities Summary:

U.S. importer of hazardous waste: No Mixed waste (haz. and radioactive): No Recycler of hazardous waste: No Transporter of hazardous waste: No Treater, storer or disposer of HW: No Underground injection activity: No On-site burner exemption: No Furnace exemption: No Used oil fuel burner: No Used oil processor: No User oil refiner: No Used oil fuel marketer to burner: No Used oil Specification marketer: No Used oil transfer facility: No Used oil transporter: No

Violation Status: No violations found

Evaluation Action Summary:

Evaluation date: 05/22/2015

Evaluation: COMPLIANCE EVALUATION INSPECTION ON-SITE

Area of violation: Not reported
Date achieved compliance: Not reported
Evaluation lead agency: State

Map ID MAP FINDINGS

Direction Distance

Elevation Site Database(s) EPA ID Number

A2 THE CITIZEN FINDS 1018124063
Target 3420 NORTHSIDE DR ECHO N/A

Property KEY WEST, FL 33040

Site 2 of 2 in cluster A

Actual: 1 ft.

FINDS:

Registry ID: 110064674598

Environmental Interest/Information System

RCRAInfo is a national information system that supports the Resource Conservation and Recovery Act (RCRA) program through the tracking of events and activities related to facilities that generate, transport, and treat, store, or dispose of hazardous waste. RCRAInfo allows RCRA

program staff to track the notification, permit, compliance, and

corrective action activities required under RCRA.

<u>Click this hyperlink</u> while viewing on your computer to access additional FINDS: detail in the EDR Site Report.

ECHO:

Envid: 1018124063 Registry ID: 110064674598

DFR URL: http://echo.epa.gov/detailed-facility-report?fid=110064674598

3 KEY WEST CITY-WWTP AST
WSW TRUMBO POINT ANNEX FLEMING KEY
< 1/8 KEY WEST, FL 33040

< 1/8 0.120 mi. 631 ft.

1 ft.

Relative: AST:

HigherFacility ID:9201025Actual:Facility Status:OPEN

Type Description: Local Government Facility Phone: (305) 292-5100

DEP Contractor Own: P

Region: STATE Positioning Method: AGPS

Lat/Long (dms): 24 34 7 / 81 45 50

Owner:

Owner Id: 41801

Owner Name: KEY WEST CITY
Owner Address: PO BOX 4998

Owner Address 2: OPERATIONS MGMT INTL
Owner City,St,Zip: KEY WEST, FL 33041
Owner Contact: DAVID FERNANDEZ
Owner Phone: (305) 293-6409

Tank ld: 4

Status: In service
Status Date: 01-JAN-1997
Install Date: 01-JAN-1997

Substance: Diesel-emergen generator Content Description: Emerg Generator Diesel

Gallons: 10000

A100131461

N/A

Direction Distance

EDR ID Number Elevation Site Database(s) **EPA ID Number**

KEY WEST CITY-WWTP (Continued)

Tank Location: **ABOVEGROUND**

Construction:

Tank Id:

Construction Category: **Primary Construction**

Construction Description: Steel

Tank Id:

Construction Category: Secondary Containment

Construction Description: Double wall

Tank Id:

Construction Category: Overfill/Spill

Construction Description: Spill containment bucket

Tank Id:

Construction Category: Overfill/Spill

Construction Description: Level gauges/alarms

Monitoring:

Tank ID:

Monitoring Description: Monitor dbl wall tank space

Piping:

Tank ID:

Piping Category: Miscellaneous Attributes Piping Description: Abv, no soil contact

Tank ID: 4

Piping Category: **Primary Construction** Piping Description: Steel/galvanized metal

Tank Id:

Status: Unmaintained 18-AUG-1997 Status Date: Install Date: 01-MAR-1989 Substance: Fuel oil-on site heat Content Description: Fuel Oil - Onsite Heat

Gallons: 6000

Tank Location: **ABOVEGROUND**

Tank Id:

Status: Unmaintained Status Date: 18-AUG-1997 01-MAR-1989 Install Date: Substance: Fuel oil-on site heat Content Description: Fuel Oil - Onsite Heat

6000 Gallons:

ABOVEGROUND Tank Location:

Tank Id: Status: Removed Status Date: 18-AUG-1997 01-MAR-1989 Install Date:

Substance: Diesel-generator, pump Generator/Pump Diesel Content Description:

A100131461

Map ID MAP FINDINGS

Direction Distance

Elevation Site Database(s) EPA ID Number

KEY WEST CITY-WWTP (Continued) A100131461

Gallons: 600

Tank Location: ABOVEGROUND

Click here for Florida Oculus:

B4 ROYAL FURNITURE RCRA NonGen / NLR 1014389131
NW 3326 N ROOSEVELT BLVD FLR000170142

NW 3326 N ROOSEVELT BLVD 1/8-1/4 KEY WEST, FL 33040

0.141 mi.

743 ft. Site 1 of 4 in cluster B

Relative: RCRA NonGen / NLR:

Lower Date form received by agency: 10/06/2010

Actual: Facility name: ROYAL FURNITURE 0 ft. Facility address: 3326 N ROOSEVELT

Facility address: 3326 N ROOSEVELT BLVD KEY WEST, FL 33040-4115

EPA ID: FLR000170142
Mailing address: N ROOSEVELT BLVD

KEY WEST, FL 33040-4115

Contact: NON NOTIFIER
Contact address: BLAIR STONE ROAD

TALLAHASSEE, FL 32399-2400

Contact country: US

Contact telephone: 850-245-8707
Contact email: Not reported
EPA Region: 04
Land type: Private

Land type: Private
Classification: Non-Generator

Description: Handler: Non-Generators do not presently generate hazardous waste

Handler Activities Summary:

U.S. importer of hazardous waste: No Mixed waste (haz. and radioactive): No Recycler of hazardous waste: No Transporter of hazardous waste: No Treater, storer or disposer of HW: No Underground injection activity: No On-site burner exemption: Nο Furnace exemption: No Used oil fuel burner: No Used oil processor: No User oil refiner: No Used oil fuel marketer to burner: No Used oil Specification marketer: No Used oil transfer facility: No Used oil transporter: No

Facility Has Received Notices of Violations:

Regulation violated: 62-737.400(5)

Area of violation: State Statute or Regulation

Date violation determined: 10/06/2010
Date achieved compliance: 10/12/2010
Violation lead agency: State

Enforcement action: Not reported Enforcement action date: Not reported Enf. disposition status: Not reported

Direction Distance

EDR ID Number Elevation Site Database(s) **EPA ID Number**

ROYAL FURNITURE (Continued)

1014389131

AST

A100131571

N/A

Enf. disp. status date: Not reported Not reported Enforcement lead agency: Not reported Proposed penalty amount: Final penalty amount: Not reported Paid penalty amount: Not reported

Regulation violated: 62-737.400(5)(b)1. Area of violation: State Statute or Regulation Date violation determined: 10/06/2010

Date achieved compliance: 10/12/2010 Violation lead agency: State Enforcement action: Not reported Enforcement action date: Not reported Enf. disposition status: Not reported Enf. disp. status date: Not reported Enforcement lead agency: Not reported Proposed penalty amount: Not reported Final penalty amount: Not reported Paid penalty amount: Not reported

Evaluation Action Summary:

Evaluation date: 10/06/2010

Evaluation: COMPLIANCE EVALUATION INSPECTION ON-SITE

Area of violation: State Statute or Regulation

Date achieved compliance: 10/12/2010 Evaluation lead agency: State

B5 WINN DIXIE STORES INC WNW 3316 N ROOSEVELT BLVD 1/8-1/4 KEY WEST, FL 33040

0.151 mi.

799 ft. Site 2 of 4 in cluster B

AST: Relative:

Lower Facility ID: 9300642 Facility Status: CLOSED Actual: 0 ft.

Type Description: Fuel user/Non-retail Facility Phone: (305) 783-2787

DEP Contractor Own: P

STATE Region: Positioning Method: **UNVR**

Lat/Long (dms): 24 33 47 / 81 45 51

Owner:

Owner Id: 24198

Owner Name: WINN DIXIE STORES INC Owner Address: 1141 SW 18TH AVE

Owner Address 2: Not reported

Owner City, St, Zip: POMPANO BEACH, FL 33069

Owner Contact: **GENE GUERTIN** Owner Phone: (305) 783-2787

Tank Id:

Status: Removed Status Date: 30-NOV-1993 Install Date: 01-JUL-1980

Diesel-emergen generator Substance: Content Description: **Emerg Generator Diesel**

Direction Distance

EDR ID Number Elevation Site Database(s) **EPA ID Number**

WINN DIXIE STORES INC (Continued)

Gallons: 1000

ABOVEGROUND Tank Location:

Click here for Florida Oculus:

В6 **PUBLIX SUPER MARKET #500** AST A100379707 WNW 3316 N ROOSEVELT BLVD N/A

1/8-1/4 0.151 mi.

Site 3 of 4 in cluster B 799 ft.

Relative:

Lower Facility ID: 9808299 OPEN Facility Status: Actual:

KEY WEST, FL 33040

Fuel user/Non-retail Type Description: 0 ft. Facility Phone: (305) 296-2225

DEP Contractor Own: C

Region: STATE Not reported Positioning Method: Lat/Long (dms): Not reported

Owner:

Owner Id: 25164

Owner Name: PUBLIX SUPER MARKETS INC - ENVIRONMENTAL

Owner Address: **PO BOX 407**

ATTN: STORAGE TANK REGIS Owner Address 2:

Owner City,St,Zip: LAKELAND, FL 33802 Owner Contact: MICHAEL HEWETT Owner Phone: (863) 499-5418

Tank Id:

Removed Status: 01-AUG-2013 Status Date: Install Date: 01-JUL-2006

Substance: Diesel-emergen generator Content Description: **Emerg Generator Diesel**

Gallons: 1000

ABOVEGROUND Tank Location:

Tank Id: 2

Status: In service Status Date: 01-AUG-2013 01-AUG-2013 Install Date:

Substance: Diesel-emergen generator Content Description: **Emerg Generator Diesel**

Gallons: 2250

Tank Location: **ABOVEGROUND**

Construction:

Tank Id:

Primary Construction Construction Category:

Construction Description: Steel

Tank Id:

Construction Category: Secondary Containment

Construction Description: Double wall A100131571

Direction Distance

EDR ID Number Elevation Site Database(s) **EPA ID Number**

PUBLIX SUPER MARKET #500 (Continued)

A100379707

Tank Id:

Overfill/Spill Construction Category:

Spill containment bucket Construction Description:

Tank Id:

Construction Category: Overfill/Spill Construction Description: Level gauges/alarms

Monitoring:

Tank ID:

Monitoring Description: Visual inspection of ASTs

Tank ID:

Monitoring Description: Monitor dbl wall tank space

Tank ID:

Monitoring Description: Continuous electronic sensing

Piping:

Tank ID:

Piping Category: Miscellaneous Attributes Piping Description: Suction piping system

Tank ID:

Piping Category: Miscellaneous Attributes Piping Description: Abv, no soil contact

Click here for Florida Oculus:

B7 PUBLIX STORE #0500 RCRA-CESQG 1015753300 WNW 3316 N ROOSEVELT BLVD FLR000196006

1/8-1/4 0.151 mi.

799 ft. Site 4 of 4 in cluster B

KEY WEST, FL 33040

Relative: RCRA-CESQG:

Lower Date form received by agency: 11/13/2012

PUBLIX STORE #0500 Facility name: Actual: Facility address: 3316 N ROOSEVELT BLVD 0 ft. KEY WEST, FL 33040-4115

EPA ID: FLR000196006 Mailing address: N ROOSEVELT BLVD KEY WEST, FL 33040-4115

Contact: NON NOTIFIER Contact address: **BLAIR STONE ROAD**

TALLAHASSEE, FL 32399-2400

Contact country: US

Contact telephone: 850-245-8707 Contact email: Not reported EPA Region: 04 Land type: Private

Classification: Conditionally Exempt Small Quantity Generator

Description: Handler: generates 100 kg or less of hazardous waste per calendar

month, and accumulates 1000 kg or less of hazardous waste at any time; or generates 1 kg or less of acutely hazardous waste per calendar month, and accumulates at any time: 1 kg or less of acutely hazardous

MAP FINDINGS Map ID Direction

Distance

Elevation Site Database(s) **EPA ID Number**

PUBLIX STORE #0500 (Continued)

1015753300

EDR ID Number

waste; or 100 kg or less of any residue or contaminated soil, waste or other debris resulting from the cleanup of a spill, into or on any land or water, of acutely hazardous waste, or generates 100 kg or less of any residue or contaminated soil, waste or other debris resulting from the cleanup of a spill, into or on any land or water, of acutely hazardous waste during any calendar month, and accumulates at any time: 1 kg or less of acutely hazardous waste; or 100 kg or less of any residue or contaminated soil, waste or other debris resulting from the cleanup of a spill, into or on any land or water, of acutely hazardous waste

Handler Activities Summary:

U.S. importer of hazardous waste: No Mixed waste (haz. and radioactive): No Recycler of hazardous waste: No Transporter of hazardous waste: No Treater, storer or disposer of HW: No Underground injection activity: No On-site burner exemption: No Furnace exemption: No Used oil fuel burner: Nο Used oil processor: No User oil refiner: No Used oil fuel marketer to burner: No Used oil Specification marketer: No Used oil transfer facility: Nο Used oil transporter: No

Waste code: D001

IGNITABLE HAZARDOUS WASTES ARE THOSE WASTES WHICH HAVE A FLASHPOINT OF Waste name:

LESS THAN 140 DEGREES FAHRENHEIT AS DETERMINED BY A PENSKY-MARTENS CLOSED CUP FLASH POINT TESTER. ANOTHER METHOD OF DETERMINING THE FLASH POINT OF A WASTE IS TO REVIEW THE MATERIAL SAFETY DATA SHEET, WHICH CAN BE OBTAINED FROM THE MANUFACTURER OR DISTRIBUTOR OF THE MATERIAL. LACQUER THINNER IS AN EXAMPLE OF A COMMONLY USED SOLVENT

WHICH WOULD BE CONSIDERED AS IGNITABLE HAZARDOUS WASTE.

Violation Status: No violations found

Evaluation Action Summary:

Evaluation date: 11/08/2012

COMPLIANCE ASSISTANCE VISIT Evaluation:

Area of violation: Not reported Date achieved compliance: Not reported Evaluation lead agency: State

BAYSIDE INN 8 LUST U001378602 NNE

3444 N ROOSEVELT AVE UST N/A 1/8-1/4

KEY WEST, FL 33040 **AST**

0.155 mi. **CLEANUP SITES DWM CONTAM** 818 ft.

Relative: LUST:

Lower STATE Region: Facility Id: 9102775 Actual: Facility Status: CLOSED 0 ft.

C - Fuel user/Non-retail Facility Type:

Facility Phone: (305)296-7593 Map ID MAP FINDINGS

Direction Distance

Elevation Site Database(s) EPA ID Number

BAYSIDE INN (Continued) U001378602

Facility Cleanup Rank: 11086
District: South District

Lat/Long (dms): 24 34 17.86 / 81 45 37.22

Section: Not reported
Township: Not reported
Range: Not reported
Feature: Not reported
Method: UNVR
Datum: 0
Score: 9

Score Effective Date: 09/30/2003

Score When Ranked: 9

Operator: CASA MAGNA MGMNT INC

Name Update: Not reported Address Update: Not reported

Petroleum Cleanup PCT Facility Score:

Facility Cleanup Status: ONGO - ONGOING Contact: JERRY WODA

Contact Company: CASA MAGNA MANAGEMENT INVESTMENT

Contact Address: 1500 NW 62ND ST

Contact City/State/Zip: FORT LAUDERDALE, FL 33309

Phone: (305)296-7593

 Bad Address Ind:
 Y

 State:
 FL

 Zip:
 33040

 Score:
 9

Score Effective Date: 30-SEP-03 Related Party ID: 3542

Primary RP Role: ACCOUNT OWNER

RP Begin Date: 09/17/1991
RP Zip: Not reported
RP Extension: Not reported

Discharge Cleanup Summary:

Discharge Date: 10/12/1990 PCT Discharge Combined: Not reported

Cleanup Required: R - CLEANUP REQUIRED

Discharge Cleanup Status: RA - RA ONGOING

Disch Cleanup Status Date: 05/09/2018
Cleanup Work Status: ACTIVE

Information Source: A - ABANDONED TANK RESTORATION

Other Source Description:

Eligibility Indicator:

Site Manager:

Site Mgr End Date:

Not reported

E - ELIGIBLE

WILSON_MJ

Not reported

Tank Office: PCTM5 - PETROLEUM CLEANUP TEAM 5

Petroleum Cleanup Program Eligibility:

Facility ID: 9102775
Discharge Date: 12-OCT-90
Pct Discharge Combined With: Not reported

Cleanup Required: R - CLEANUP REQUIRED Discharge Cleanup Status: RA - RA ONGOING

Disch Cleanup Status Date: 05/09/2018
Cleanup Work Status: ACTIVE

Information Source: A - ABANDONED TANK RESTORATION

Other Source Description: Not reported

Map ID MAP FINDINGS

Direction Distance

Elevation Site Database(s) EPA ID Number

BAYSIDE INN (Continued) U001378602

Application Received Date: 16-SEP-91

Cleanup Program: A - ABANDONED TANK RESTORATION PROGRAM

Eligibility Status: 13-NOV-91
Elig Status Date: 13-NOV-91
Letter Of Intent Date: 09/16/1991
Redetermined: No
Inspection Date: 10/28/1991

Inspection Date: 10/28/1991
Site Manager: WILSON_MJ
Site Mgr End Date: Not reported

Tank Office: PCTM5 - PETROLEUM CLEANUP TEAM 5

Deductible Amount: 500
Deductible Paid To Date: 0
Co-Pay Amount: 0
Co-Pay Paid To Date: 0

Cap Amount: Not reported

Contaminated Media:

Discharge Date: 10/12/1990
Pct Discharge Combined With: Not reported

Cleanup Required: R - CLEANUP REQUIRED Discharge Cleanup Status: RA - RA ONGOING

Disch Cleanup Status Date: 05/09/2018
Cleanup Work Status: ACTIVE

Information Source: A - ABANDONED TANK RESTORATION

Other Source Description:

Elig Indicator:

Site Manager:

Site Mgr End Date:

Not reported

WILSON_MJ

Not reported

Tank Office: PCTM5 - PETROLEUM CLEANUP TEAM

Contaminated Drinking Wells: 0
Contaminated Monitoring Well: Yes
Contaminated Soil: Yes
Contaminated Surface Water: No
Contaminated Ground Water: Yes

Pollutant: A - Leaded Gas
Pollutant Other Description: Not reported
Gallons Discharged: Not reported

Task Information:

District: SD
Facility ID: 9102775
Facility Status: CLOSED

Facility Type: C - Fuel user/Non-retail -

County: MONROE
County ID: 44
Cleanup Eligibility Status: E

Source Effective Date: Not reported Discharge Date: 10-12-1990

Cleanup Required: R - CLEANUP REQUIRED Discharge Cleanup Status: RA - RA ONGOING

Disch Cleanup Status Date: 05-09-2018

SRC Action Type:

SRC Submit Date: Not reported SRC Review Date: Not reported

SRC Completion Status:

SRC Issue Date: Not reported SRC Comment: Not reported Cleanup Work Status: ACTIVE

Direction Distance

EDR ID Number Elevation Site Database(s) **EPA ID Number**

BAYSIDE INN (Continued) U001378602

Site Mgr: WILSON_MJ Site Mgr End Date: Not reported Tank Office: PCTM5 - Team 5 SR Task ID: Not reported

SR Cleanup Responsible:

SR Funding Eligibility Type:

SR Actual Cost: Not reported SR Completion Date: Not reported SR Payment Date: Not reported SR Oral Date: Not reported SR Written Date: Not reported SR Soil Removal: Not reported SR Free Product Removal: Not reported SR Soil Tonnage Removed: Not reported SR Soil Treatment: Not reported SR Other Treatment: Not reported SR Alternate Proc Received Date: Not reported SR Alternate Procedure Status: Not reported SR Alternate Procedure Status Date: Not reported SR Alternate Procedure Comments: Not reported SA Task ID: 44244

SA Cleanup Responsible: SA Funding Eligibility Type:

SA Actual Cost: Not reported SA Completion Date: Not reported SA Payment Date: Not reported RAP Task ID: Not reported

RAP Cleanup Responsible ID: RAP Funding Eligibility Type:

RAP Actual Cost: Not reported RAP Completion Date: Not reported **RAP Payment Date:** Not reported RAP Last Order Approved: Not reported RA Task ID: 95097

RA Cleanup Responsible: RA Funding Eligibility Type:

RA Years to Complete: Not reported **RA Actual Cost:** Not reported

Click here for Florida Oculus:

UST:

Facility Id: 9102775 CLOSED Facility Status:

Type Description: Fuel user/Non-retail Facility Phone: (305) 296-7593 Region: STATE

Positioning Method: **UNVR**

Lat/Long (dms): 24 34 16 / 81 45 35

Owner:

Owner Id: 3542

CASA MAGNA MANAGEMENT INVESTMENT Owner Name:

Owner Address: 1500 NW 62ND ST Owner Address 2: Not reported

Owner City,St,Zip: FORT LAUDERDALE, FL 33309

Owner Contact: JERRY WODA

Direction Distance

EDR ID Number Elevation Site Database(s) **EPA ID Number**

BAYSIDE INN (Continued) U001378602

Owner Phone: (305) 296-7593

Tank Info:

Tank Id:

Status: Removed 30-JUN-1990 Status Date: Not reported Install Date: Leaded gas Substance: Content Description: Leaded Gas Gallons: 4000 **TANK** Vessel Indicator:

UNDERGROUND Tank Location:

DEP Contractor:

Tank Id: 2 Status: Removed 30-JUN-1990 Status Date: Install Date: Not reported Substance: Leaded gas Leaded Gas Content Description:

4000 Gallons: TANK Vessel Indicator:

UNDERGROUND Tank Location:

DEP Contractor:

Tank Id: 4

Status: Removed Status Date: 30-JUN-1990 Install Date: Not reported Leaded gas Substance: Content Description: Leaded Gas Gallons: 4000

TANK Vessel Indicator:

UNDERGROUND Tank Location:

DEP Contractor:

Click here for Florida Oculus:

AST:

Facility ID: 9102775 Facility Status: **CLOSED**

Type Description: Fuel user/Non-retail Facility Phone: (305) 296-7593

DEP Contractor Own: P

Region: STATE Positioning Method: **UNVR**

24 34 16 / 81 45 35 Lat/Long (dms):

Owner:

Owner Id: 3542

Owner Name: CASA MAGNA MANAGEMENT INVESTMENT

Owner Address: 1500 NW 62ND ST Owner Address 2: Not reported

FORT LAUDERDALE, FL 33309 Owner City, St, Zip:

Owner Contact: JERRY WODA

Direction Distance

Elevation Site Database(s) **EPA ID Number**

BAYSIDE INN (Continued) U001378602

Owner Phone: (305) 296-7593

Tank Id: 3

Status: Removed Status Date: 30-JUN-1990 Not reported Install Date: Leaded gas Substance: Content Description: Leaded Gas 4000 Gallons:

Tank Location: **ABOVEGROUND**

Click here for Florida Oculus:

CLEANUP SITES:

DEP Cleanup Site Key: 55851142

Source Database Name: Storage Tank Contamination Monitoring

Source Database Id: 9102775 CPAC Program Area Id: ΤK **PETRO** CLLC Cleanup Category Key: RSC2 Remediation Status Key: **ACTIVE** Data Load Date: 10/16/2018 OC3 Office Id:

Physical Address Line 2: Not reported OIC Object Of Interest Id: **FACIL** PC2 Proximity Id: APPRX

Calc Coordinates Accuracy Level Id: 4

CMC2 Coordinate Method Id: Digital Aerial Photography With Ground Control

DC4 Datum Id: High Accuracy Reference Network

VSC1 Verification Status: **REVIEWED** Collect Username: STONE_H Collect Date: 06/01/2005 Collect Affiliation: **TKHQ** Map Source: 1999 doqs Map Source Scale: 5000 Interpolation Scale: Not reported Verifier Username: STONE H

Verifier Affiliation: DEPARTMENT OF ENVIRONMENTAL PR

06/01/2005 Verification Date:

Verified Coordinate Method Id: Digital Aerial Photography With Ground Control

Source Database Name Code: STCM CMC2 Coordinate Method ID Code: DPHO DC4 Datum ID Code: **HARN** Verified Coordinate Method ID Code: DPHO Not reported Comments:

Latitude/Longitude (deg/min/sec): 24 34 17.86 / 81 45 37.22

DWM CONTAM:

Program Site Id: 9102775 Lat DD: 24 Lat MM: 34 Lat SS: 17.86 Long DD: 81 Long MM: 45 Lona SS: 37.22 Office/ District: PCTM5

Map ID MAP FINDINGS

Direction Distance

Elevation Site Database(s) EPA ID Number

BAYSIDE INN (Continued) U001378602

Program Area: Petroleum

Offsite Contamination: U

Project Manager: WILSON_MJ

Priority Score: 9

Remediation Status: ACTIVE
Date Known Offsite: Not reported
Datum: HARN
Method: DPHO
Program Eligible: Yes

Ineligible: Not reported

C9 SEARS RCRA-CESQG 1004684349

West 3202 N ROOSEVELT BLVD FINDS FLD984259465 1/8-1/4 KEY WEST, FL 33040 ECHO

0.200 mi.

1055 ft. Site 1 of 5 in cluster C

Relative: RCRA-CESQG:

Lower Date form received by agency: 08/14/2003

Actual: SEARS

0 ft. Facility address: 3202 N ROOSEVELT BLVD

KEY WEST, FL 33040-4197

EPA ID: FLD984259465

Mailing address: N ROOSEVELT BLVD

KEY WEST, FL 33040-4114

Contact: BERT ELWOOD
Contact address: N ROOSEVELT BLVD

KEY WEST, FL 33040-4114

Contact country: US

Contact telephone: 305-294-3356 Contact email: Not reported

EPA Region: 04 Land type: Private

Classification: Conditionally Exempt Small Quantity Generator

Description: Handler: generates 100 kg or less of hazardous waste per calendar

month, and accumulates 1000 kg or less of hazardous waste at any time; or generates 1 kg or less of acutely hazardous waste per calendar month, and accumulates at any time: 1 kg or less of acutely hazardous waste; or 100 kg or less of any residue or contaminated soil, waste or other debris resulting from the cleanup of a spill, into or on any land or water, of acutely hazardous waste; or generates 100 kg or less of any residue or contaminated soil, waste or other debris resulting from the cleanup of a spill, into or on any land or water, of acutely hazardous waste during any calendar month, and accumulates at any time: 1 kg or less of acutely hazardous waste; or 100 kg or less of any residue or contaminated soil, waste or other debris resulting from

the cleanup of a spill, into or on any land or water, of acutely

hazardous waste

Owner/Operator Summary:

Owner/operator name: BERT ELWOOD

Owner/operator address: 3202 N ROOSEVELT BLVD

KEY WEST, FL 33040

Owner/operator country: US

Owner/operator telephone: Not reported Owner/operator email: Not reported Owner/operator fax: Not reported

Map ID MAP FINDINGS

Distance

Elevation Site Database(s) EPA ID Number

SEARS (Continued) 1004684349

Owner/operator extension: Not reported Legal status: Private Owner/Operator Type: Owner Owner/Op start date: 11/04/1997 Owner/Op end date: Not reported

Handler Activities Summary:

U.S. importer of hazardous waste: No Mixed waste (haz. and radioactive): Recycler of hazardous waste: No Transporter of hazardous waste: No Treater, storer or disposer of HW: Nο Underground injection activity: No On-site burner exemption: No Furnace exemption: No Used oil fuel burner: No Used oil processor: No User oil refiner: No Used oil fuel marketer to burner: No Used oil Specification marketer: No Used oil transfer facility: Nο Used oil transporter: No

Historical Generators:

Date form received by agency: 08/03/1993 Site name: SEARS

Classification: Conditionally Exempt Small Quantity Generator

. Waste code: D001

. Waste name: IGNITABLE HAZARDOUS WASTES ARE THOSE WASTES WHICH HAVE A FLASHPOINT OF

LESS THAN 140 DEGREES FAHRENHEIT AS DETERMINED BY A PENSKY-MARTENS CLOSED CUP FLASH POINT TESTER. ANOTHER METHOD OF DETERMINING THE FLASH POINT OF A WASTE IS TO REVIEW THE MATERIAL SAFETY DATA SHEET, WHICH CAN BE OBTAINED FROM THE MANUFACTURER OR DISTRIBUTOR OF THE MATERIAL. LACQUER THINNER IS AN EXAMPLE OF A COMMONLY USED SOLVENT

WHICH WOULD BE CONSIDERED AS IGNITABLE HAZARDOUS WASTE.

Waste code: D008
Waste name: LEAD

Waste code: F003

. Waste name: THE FOLLOWING SPENT NON-HALOGENATED SOLVENTS: XYLENE, ACETONE, ETHYL

ACETATE, ETHYL BENZENE, ETHYL ETHER, METHYL ISOBUTYL KETONE, N-BUTYL

ALCOHOL, CYCLOHEXANONE, AND METHANOL; ALL SPENT SOLVENT MIXTURES/BLENDS CONTAINING, BEFORE USE, ONLY THE ABOVE SPENT NON-HALOGENATED SOLVENTS; AND ALL SPENT SOLVENT MIXTURES/BLENDS CONTAINING, BEFORE USE, ONE OR MORE OF THE ABOVE NON-HALOGENATED SOLVENTS, AND, A TOTAL OF TEN PERCENT OR MORE (BY VOLUME) OF ONE OR MORE OF THOSE SOLVENTS LISTED IN F001, F002, F004, AND F005, AND STILL

BOTTOMS FROM THE RECOVERY OF THESE SPENT SOLVENTS AND SPENT SOLVENT

MIXTURES.

Violation Status: No violations found

Evaluation Action Summary:

Evaluation date: 08/14/2003

Direction Distance

Elevation Site Database(s) **EPA ID Number**

SEARS (Continued) 1004684349

Evaluation: COMPLIANCE EVALUATION INSPECTION ON-SITE

Area of violation: Not reported Date achieved compliance: Not reported Evaluation lead agency: State

FINDS:

Registry ID: 110005625261

Environmental Interest/Information System

RCRAInfo is a national information system that supports the Resource Conservation and Recovery Act (RCRA) program through the tracking of events and activities related to facilities that generate, transport, and treat, store, or dispose of hazardous waste. RCRAInfo allows RCRA program staff to track the notification, permit, compliance, and corrective action activities required under RCRA.

Florida Environmental System Today Application (FIESTA) Data Maintenance (FDM) system maintains entity, environmental interest and affiliation data for the State of Florida.

Click this hyperlink while viewing on your computer to access additional FINDS: detail in the EDR Site Report.

ECHO:

Envid: 1004684349 Registry ID: 110005625261

DFR URL: http://echo.epa.gov/detailed-facility-report?fid=110005625261

C10 **SEARS #2215** LUST U001362651 UST N/A

3202 N ROOSEVELT BLVD West 1/8-1/4 KEY WEST, FL 33040 **CLEANUP SITES**

0.200 mi. **DWM CONTAM** 1055 ft. Site 2 of 5 in cluster C **RESP PARTY**

Relative: Lower

LUST:

STATE Region: Actual: Facility Id: 8628217 0 ft. Facility Status: CLOSED

> Facility Type: C - Fuel user/Non-retail

Facility Phone: (305)294-4651 Facility Cleanup Rank: 11086 District: South District

24 34 8.7243 / 81 45 59.6493 Lat/Long (dms):

Section: Not reported Not reported Township: Range: Not reported Feature: Not reported Method: UNVR Datum: 0 Score: 8

Score Effective Date: 12/11/2006

Score When Ranked:

MR WHIPPLE Operator: Name Update: Not reported Address Update: Not reported

TIER 2

Direction Distance

EDR ID Number Elevation Site Database(s) **EPA ID Number**

SEARS #2215 (Continued) U001362651

Petroleum Cleanup PCT Facility Score:

ONGO - ONGOING Facility Cleanup Status:

Contact: G HALL

Contact Company: SEARS ROEBUCK & CO Contact Address: 3202 N ROOSEVELT BLVD KEY WEST, FL 33040 Contact City/State/Zip:

Phone: (305)294-4627

Bad Address Ind: Ν State: FL Zip:

33040, 4197 Score: 8 Score Effective Date: 11-DEC-06

Related Party ID: 19439

Primary RP Role: ACCOUNT OWNER

RP Begin Date: 11/10/1986 RP Zip: 4197 RP Extension: Not reported

Discharge Cleanup Summary:

Discharge Date: 09/09/1988 PCT Discharge Combined: Not reported

Cleanup Required: R - CLEANUP REQUIRED Discharge Cleanup Status: SA - SA ONGOING

Disch Cleanup Status Date: 12/07/1989 INACTIVE Cleanup Work Status: Information Source: E - EDI Other Source Description: Not reported E - ELIGIBLE Eligibility Indicator: Site Manager: MALDONADO_RE Site Mgr End Date: Not reported

Tank Office: PCTM6 - PETROLEUM CLEANUP TEAM 6

Petroleum Cleanup Program Eligibility:

Facility ID: 8628217 Discharge Date: 09-SEP-88 Pct Discharge Combined With: Not reported

Cleanup Required: R - CLEANUP REQUIRED Discharge Cleanup Status: SA - SA ONGOING

Disch Cleanup Status Date: 12/07/1989 Cleanup Work Status: **INACTIVE** Information Source: E - EDI Other Source Description: Not reported Application Received Date: 22-DEC-88

E - EARLY DETECTION INCENTIVE Cleanup Program:

Eligibility Status: 04-DEC-90 Eliq Status Date: 04-DEC-90 Letter Of Intent Date: 12/22/1988 Redetermined: No 02/14/1990 Inspection Date: MALDONADO RE Site Manager: Site Mgr End Date: Not reported

Tank Office: PCTM6 - PETROLEUM CLEANUP TEAM 6

Deductible Amount: Not reported

Deductible Paid To Date:

Co-Pay Amount: Not reported

Co-Pay Paid To Date:

Cap Amount: Not reported

Direction Distance

EDR ID Number Elevation Site Database(s) **EPA ID Number**

SEARS #2215 (Continued) U001362651

Contaminated Media:

09/09/1988 Discharge Date: Pct Discharge Combined With: Not reported

Cleanup Required: R - CLEANUP REQUIRED Discharge Cleanup Status: SA - SA ONGOING

Disch Cleanup Status Date: 12/07/1989 Cleanup Work Status: **INACTIVE** Information Source: E - EDI Other Source Description: Not reported Elig Indicator: E - ELIGIBLE Site Manager: MALDONADO_RE Site Mgr End Date: Not reported

Tank Office: PCTM6 - PETROLEUM CLEANUP TEAM

Contaminated Drinking Wells: Contaminated Monitoring Well: No Contaminated Soil: Yes Contaminated Surface Water: No Contaminated Ground Water: Yes

Pollutant: L - Waste Oil Pollutant Other Description: Not reported

Not reported Gallons Discharged:

Task Information:

District: SD Facility ID: 8628217 Facility Status: **CLOSED**

Facility Type: C - Fuel user/Non-retail -

County: **MONROE** County ID: 44 Cleanup Eligibility Status: Ε

Source Effective Date: Not reported Discharge Date: 09-09-1988

Cleanup Required: R - CLEANUP REQUIRED Discharge Cleanup Status: SA - SA ONGOING

12-07-1989 Disch Cleanup Status Date:

SRC Action Type:

SRC Submit Date: Not reported SRC Review Date: Not reported

SRC Completion Status:

SRC Issue Date: Not reported SRC Comment: Not reported Cleanup Work Status: INACTIVE Site Mgr:

MALDONADO_RE Site Mgr End Date: Not reported Tank Office: PCTM6 - Team 6

SR Task ID: 44336

SR Cleanup Responsible: RP - RESPONSIBLE PARTY

SR Funding Eligibility Type:

SR Actual Cost: Not reported SR Completion Date: Not reported SR Payment Date: Not reported SR Oral Date: Not reported SR Written Date: Not reported SR Soil Removal: Not reported SR Free Product Removal: Not reported SR Soil Tonnage Removed: Not reported SR Soil Treatment: Not reported

Direction Distance

Elevation Site Database(s) EPA ID Number

SEARS #2215 (Continued) U001362651

SR Other Treatment:

SR Alternate Proc Received Date:

SR Alternate Procedure Status:

SR Alternate Procedure Status:

SR Alternate Procedure Status Date:

Not reported Not reported SR Alternate Procedure Comments:

Not reported 44337

SA Cleanup Responsible: RP - RESPONSIBLE PARTY

SA Funding Eligibility Type:

SA Actual Cost:
SA Completion Date:
SA Payment Date:
Not reported
Not reported
Not reported
Not reported
APP Task ID:
44338

RAP Cleanup Responsible ID: RP - RESPONSIBLE PARTY

RAP Funding Eligibility Type:

RAP Actual Cost:

RAP Completion Date:

RAP Payment Date:

RAP Last Order Approved:

RA Task ID:

Not reported

Not reported

Not reported

44339

RA Cleanup Responsible: RP - RESPONSIBLE PARTY

RA Funding Eligibility Type:

RA Years to Complete: Not reported RA Actual Cost: Not reported

Click here for Florida Oculus:

Positioning Method:

UST:

Facility Id: 8628217 Facility Status: CLOSED

Type Description: Fuel user/Non-retail Facility Phone: (305) 294-4651
Region: STATE

Lat/Long (dms): 24 34 8 / 81 46 0

Owner:

Owner Id: 19439

Owner Name: SEARS ROEBUCK & CO
Owner Address: 3202 N ROOSEVELT BLVD

UNVR

Owner Address 2: Not reported

Owner City,St,Zip: KEY WEST, FL 33040

Owner Contact: G HALL
Owner Phone: (305) 294-4627

Tank Info:

Tank ld:

Status: Removed
Status Date: 31-OCT-1988
Install Date: 01-NOV-1965
Substance: Waste oil
Content Description: Waste Oil
Gallons: 500
Vessel Indicator: TANK

Tank Location: UNDERGROUND

DEP Contractor: P

Direction Distance

Elevation Site Database(s) EPA ID Number

SEARS #2215 (Continued) U001362651

Click here for Florida Oculus:

CLEANUP SITES:

DEP Cleanup Site Key: 55851320

Source Database Name: Storage Tank Contamination Monitoring

Source Database Id: 8628217
CPAC Program Area Id: TK
CLLC Cleanup Category Key: PETRO
RSC2 Remediation Status Key: ACTIVE
Data Load Date: 10/16/2018
OC3 Office Id: SD
Physical Address Line 2: Not reported

Physical Address Line 2: Not repo OIC Object Of Interest Id: FACIL PC2 Proximity Id: CENTR Calc Coordinates Accuracy Level Id: 4

CMC2 Coordinate Method Id: Digital Aerial Photography With Ground Control

DC4 Datum Id: High Accuracy Reference Network

VSC1 Verification Status: REVIEWED
Collect Username: TREBESCH_CL44
Collect Date: 10/23/2003

Collect Affiliation: COUNTY HEALTH DEPARTMENT

Map Source:1999 doqsMap Source Scale:2195Interpolation Scale:Not reportedVerifier Username:TREBESCH CL44

Verifier Affiliation: COUNTY HEALTH DEPARTMENT

Verification Date: 10/23/2003

Verified Coordinate Method Id: Digital Aerial Photography With Ground Control

Source Database Name Code: STCM
CMC2 Coordinate Method ID Code: DPHO
DC4 Datum ID Code: HARN
Verified Coordinate Method ID Code: DPHO
Comments: Not reported

Latitude/Longitude (deg/min/sec): 24 34 8.7243 / 81 45 59.6493

DEP Cleanup Site Key: 55844960

Source Database Name: Compliance and Enforcement Tracking - Responsible Party waste cleanup

under 62-780

Source Database Id: COM_274276 CPAC Program Area Id: CU

CPAC Program Area Id:

CLLC Cleanup Category Key:

RSC2 Remediation Status Key:

Data Load Date:

OC3 Office Id:

Physical Address Line 2:

OIC Object Of Interest Id:

CU

OTHCU

ACTIVE

10/16/2018

SD

Not reported

OIC Object Of Interest Id:

CAP R

OIC Object Of Interest Id: CAP_R
PC2 Proximity Id: CENTR
Calc Coordinates Accuracy Level Id: 3

CMC2 Coordinate Method Id: Digital Aerial Photography With Ground Control

DC4 Datum Id: North American Datum of 1983

VSC1 Verification Status: REVIEWED
Collect Username: WILLIAMS_CA
Collect Date: 06/29/2016

Collect Affiliation: Florida Department of Environmental Protection

Map Source: IMAGERY_11_13

Map Source Scale: 500

Direction Distance

EDR ID Number Elevation Site Database(s) **EPA ID Number**

SEARS #2215 (Continued) U001362651

Interpolation Scale: Not reported WILLIAMS_CA Verifier Username:

Verifier Affiliation: DEPARTMENT OF ENVIRONMENTAL PROTECTION

Verification Date: 06/29/2016

Verified Coordinate Method Id: Digital Aerial Photography With Ground Control

Source Database Name Code: COMET CMC2 Coordinate Method ID Code: DPHO DC4 Datum ID Code: NAD83 Verified Coordinate Method ID Code: DPHO Comments: Not reported

Latitude/Longitude (deg/min/sec): 24 34 8.7555 / 81 45 59.6888

DWM CONTAM:

8628217 Program Site Id: Lat DD: 24 Lat MM: 34 Lat SS: 8.7243 Long DD: 81 Long MM: 45 59.6493 Long SS: Office/ District: **PCSD** Program Area: Petroleum Offsite Contamination:

Project Manager: Not reported

Priority Score:

WAITING Remediation Status: Date Known Offsite: Not reported Datum: **HARN DPHO** Method: Program Eligible: Yes

Ineligible: Not reported

RESP PARTY:

South District District: Site Id: 274276 Project Id: 304313 Site Status: OPEN Project Manager: MASELLA_C OGC Case Number: Not reported 11/14/2006 Initial Date Received: Contaminants: Hydraulic Oil

Offsite Cont Impact: n Priority Score: 15 Datum: NAD83 Method ID: DPHO Feature: Not reported CAP_RAP SITE Object Of Interest: Proximity To Object: **CENTR** Collect Username: WILLIAMS_CA

Collect Affiliation: Florida Department of Environmental Protection

Collect Program Id:

Collect Date: 06/29/2016 Map Series Used: IMAGERY_11_13

Map Source Scale: 500 Interpolation Scale: 500 Coordinate Accuracy Id: 3

Direction Distance

Elevation Site Database(s) EPA ID Number

SEARS #2215 (Continued) U001362651

Verify Method Id: DPHO
Verifier Username: WILLIAMS_CA

Verifier Affiliation: DEPARTMENT OF ENVIRONMENTAL PROTECTION

Verifying Program Id: CL

Verification Date: 06/29/2016
Decode for District: South District

Decode for Datum: North American Datum of 1983

Decode for Method: Digital Aerial Photography With Ground Control

Decode for Off Site COC: No, the best available evidence (such as completed SAR) demonstrates

that contamination above applicable standards or criteria DOES NOT

extend offsite.

Decode for V_Method: Digital Aerial Photography With Ground Control

Latitude/Longitude (deg/min/sec): 24 34 8.75549999 / 81 45 59.6888000

TIER 2:

2012 Year: Facility Id: 4135302 Active Date: Not reported Inactive Date: Not reported Sale Pending: Not reported Original Date: Not reported **PLOT Source:** Not reported 24.569190 Latitude: Longitude: -81.767100 LEPC District: Not reported Counties: Not reported SERC: Not reported Program Level: Not reported PRIME: Not reported SIC Code: 5013

SIC Code 2: Not reported NAICS Code: 423120 Last Modified Date: 09/03/2013 First Submit Date: 09/03/2013

Data Submitted By: Robyn West / Environmental Specialist Company Name: SEARS ROEBUCK AND COMPANY

Comments: Not reported

Contact:

Contact ID: Not reported Year: 2012
Facility Id: 4135302

Contact Type: Tier II Emergency 24 Hour Contact

Contact Name: MIKE HARNISH Contact Title: Not reported Contact Phone: 305-292-4239 Contact 24Hr Phone: Not reported Contact Telephone 2: Not reported Contact Telephone 3: Not reported Not reported Contact Telephone 4: Contact Telephone 5: Not reported Not reported Contact Telephone 6: Contact Email: Not reported

Contact ID: Not reported Year: 2012

Direction Distance Elevation

tion Site Database(s) EPA ID Number

SEARS #2215 (Continued) U001362651

Facility Id: 4135302

Contact Type: Tier II Emergency Contact

Contact Name: Thomas Monson Contact Title: Not reported Contact Phone: 561-308-0377 Not reported Contact 24Hr Phone: Not reported Contact Telephone 2: Contact Telephone 3: Not reported Contact Telephone 4: Not reported Contact Telephone 5: Not reported Contact Telephone 6: Not reported Contact Email: Not reported

Contact ID: Not reported
Year: 2012
Facility Id: 4135302
Contact Type: Owner / Operator
Contact Name: Robyn West

Contact Title: Not reported 847-268-0037 Contact Phone: Contact 24Hr Phone: Not reported Contact Telephone 2: 1-888-368-7327 Contact Telephone 3: Not reported Contact Telephone 4: Not reported Contact Telephone 5: Not reported Contact Telephone 6: Not reported

Contact Email: Robyn.West@SearsHC.com

Contact ID: Not reported Year: 2012 Facility Id: 4135302

Contact Type: Tier II Secondary 24 Hour Contact
Contact Name: Sears Corporate Environmental Help Line

Contact Title: Not reported 888-268-7327 Contact Phone: Not reported Contact 24Hr Phone: Contact Telephone 2: Not reported Contact Telephone 3: Not reported Contact Telephone 4: Not reported Contact Telephone 5: Not reported Contact Telephone 6: Not reported

Contact Email: chris.lipman@searshc.com

Contact ID: Not reported Year: 2012
Facility Id: 4135302

Contact Type: Tier II Secondary Contact

Contact Name: Thomas Monson Contact Title: Not reported Contact Phone: 561-308-0377 Contact 24Hr Phone: Not reported Contact Telephone 2: Not reported Contact Telephone 3: Not reported Contact Telephone 4: Not reported Contact Telephone 5: Not reported Contact Telephone 6: Not reported Contact Email: Not reported

Direction Distance Elevation

tion Site Database(s) EPA ID Number

SEARS #2215 (Continued) U001362651

Contact ID: Not reported Year: 2012
Facility Id: 4135302

Contact Type: Regulatory Point of Contact

Contact Name: Robyn West Contact Title: Not reported Contact Phone: 847-268-0037 Not reported Contact 24Hr Phone: Contact Telephone 2: 1-888-368-7327 Contact Telephone 3: Not reported Contact Telephone 4: Not reported Contact Telephone 5: Not reported Contact Telephone 6: Not reported

Contact Email: Robyn.West@SearsHC.com

Year: 2011 3988415 Facility Id: Active Date: Not reported Inactive Date: Not reported Sale Pending: Not reported Original Date: Not reported PLOT Source: Not reported Latitude: 24.569190 Longitude: -81.767100 LEPC District: Not reported Counties: Not reported SERC: Not reported Not reported Program Level: PRIME: Not reported SIC Code: Not reported SIC Code 2: Not reported NAICS Code: Not reported Last Modified Date: 11/12/2012 11/09/2012 First Submit Date:

Data Submitted By: Florida Division of Emergency Management Company Name: SEARS ROEBUCK AND COMPANY

Comments: Not reported

Contact:

Contact ID: Not reported Year: 2011
Facility Id: 3988415

Contact Type: Tier II Emergency Contact
Contact Name: Thomas Monson

Contact Title: Not reported 561-308-0377 Contact Phone: Not reported Contact 24Hr Phone: Contact Telephone 2: Not reported Contact Telephone 3: Not reported Contact Telephone 4: Not reported Not reported Contact Telephone 5: Contact Telephone 6: Not reported Contact Email: Not reported

Contact ID: Not reported

Direction Distance Elevation

ion Site Database(s) EPA ID Number

SEARS #2215 (Continued) U001362651

Year: 2011 Facility Id: 3988415

Contact Type: Tier II Secondary 24 Hour Contact
Contact Name: Sears Corporate Environmental Help Line

Contact Title: Not reported 888-268-7327 Contact Phone: Not reported Contact 24Hr Phone: Contact Telephone 2: Not reported Contact Telephone 3: Not reported Contact Telephone 4: Not reported Contact Telephone 5: Not reported Contact Telephone 6: Not reported

Contact Email: chris.lipman@searshc.com

Contact ID: Not reported Year: 2011 Facility Id: 3988415

Contact Type: Tier II Secondary Contact

Contact Name: Thomas Monson Contact Title: Not reported Contact Phone: 561-308-0377 Contact 24Hr Phone: Not reported Contact Telephone 2: Not reported Contact Telephone 3: Not reported Contact Telephone 4: Not reported Contact Telephone 5: Not reported Contact Telephone 6: Not reported Contact Email: Not reported

Contact ID: Not reported Year: 2011 Facility Id: 3988415

Contact Type: Tier II Emergency 24 Hour Contact

Contact Name: MIKE HARNISH Not reported Contact Title: 305-292-4239 Contact Phone: Contact 24Hr Phone: Not reported Contact Telephone 2: Not reported Contact Telephone 3: Not reported Contact Telephone 4: Not reported Contact Telephone 5: Not reported Contact Telephone 6: Not reported Contact Email: Not reported

2010 Year: Facility Id: Not reported Active Date: Not reported Inactive Date: Not reported Sale Pending: Not reported Original Date: Not reported PLOT Source: Not reported Latitude: 24.56919 Lonaitude: -81.77 LEPC District: Not reported

Direction Distance Elevation

Site Database(s) EPA ID Number

SEARS #2215 (Continued) U001362651

Counties: Not reported Not reported SERC: Program Level: Not reported PRIME: Not reported SIC Code: Not reported SIC Code 2: Not reported NAICS Code: Not reported Not reported Last Modified Date: First Submit Date: Not reported Data Submitted By: Not reported Company Name: Not reported Not reported Comments:

Chemical Code: 7439921
Chemical Name: Lead
Chemical State: SOLID
Location Name: Entire Facility

Container Code: R
Pressure Code: 1
Temperature Code: 4
Average Quantity: 6570
Maximum Quantity: 8760
Days On Site: 365

Year: 2010 Facility Id: Not reported Active Date: Not reported Inactive Date: Not reported Sale Pending: Not reported Original Date: Not reported PLOT Source: Not reported Latitude: 24.56919 Longitude: -81.77 LEPC District: Not reported Not reported Counties: SERC: Not reported Program Level: Not reported PRIME: Not reported SIC Code: Not reported SIC Code 2: Not reported NAICS Code: Not reported Last Modified Date: Not reported Not reported First Submit Date: Not reported Data Submitted By: Company Name: Not reported Comments: Not reported

Chemical Code: 7439921
Chemical Name: Lead
Chemical State: SOLID
Location Name: Entire Facility

Container Code: R
Pressure Code: 1
Temperature Code: 4
Average Quantity: 6570
Maximum Quantity: 8760

Distance Elevation

Site Database(s) EPA ID Number

SEARS #2215 (Continued) U001362651

Days On Site: 365

Year: 2010 Facility Id: Not reported Active Date: Not reported Not reported Inactive Date: Sale Pending: Not reported Original Date: Not reported PLOT Source: Not reported 24.56919 Latitude: Longitude: -81.77 LEPC District: Not reported Counties: Not reported SERC: Not reported Program Level: Not reported PRIME: Not reported SIC Code: Not reported SIC Code 2: Not reported Not reported NAICS Code: Last Modified Date: Not reported First Submit Date: Not reported Data Submitted By: Not reported Company Name: Not reported Comments: Not reported

Chemical Code: 7664939
Chemical Name: Sulfuric acid
Chemical State: LIQUID SOLUTION
Location Name: Entire Facility

2010

Not reported

Container Code: R
Pressure Code: 1
Temperature Code: 4
Average Quantity: 1204
Maximum Quantity: 1606
Days On Site: 365

Year:

SIC Code 2:

Facility Id: Not reported Active Date: Not reported Inactive Date: Not reported Sale Pending: Not reported Original Date: Not reported PLOT Source: Not reported Latitude: 24.56919 Longitude: -81.77 LEPC District: Not reported Counties: Not reported SERC: Not reported Not reported Program Level: PRIME: Not reported SIC Code: Not reported

NAICS Code: Not reported Last Modified Date: Not reported First Submit Date: Not reported

Direction Distance

C11

Elevation Site Database(s) EPA ID Number

SEARS #2215 (Continued) U001362651

Data Submitted By: Not reported Company Name: Not reported Comments: Not reported

Chemical Code: 7664939
Chemical Name: Sulfuric acid
Chemical State: LIQUID SOLUTION
Location Name: Entire Facility

Container Code: R
Pressure Code: 1
Temperature Code: 4
Average Quantity: 1204
Maximum Quantity: 1606
Days On Site: 365

SEARS ROEBUCK & CO RCRA-CESQG 1014468988

West 3202 N ROOSEVELT BLVD 1/8-1/4 KEY WEST, FL 33040 0.200 mi.

1055 ft. Site 3 of 5 in cluster C

Relative: RCRA-CESQG:

Lower Date form received by agency: 01/18/1989

Actual: Facility name: SEARS ROEBUCK & CO 0 ft. Facility address: 3202 N ROOSEVELT BLVD

KEY WEST, FL 33040-4114

EPA ID: FLTMP8901798
Contact: Not reported
Contact address: Not reported
Not reported

Contact country: US

Contact telephone: Not reported Contact email: Not reported

EPA Region: 04

Classification: Conditionally Exempt Small Quantity Generator

Description: Handler: generates 100 kg or less of hazardous waste per calendar month, and accumulates 1000 kg or less of hazardous waste at any time;

or generates 1 kg or less of acutely hazardous waste per calendar month, and accumulates at any time: 1 kg or less of acutely hazardous waste; or 100 kg or less of any residue or contaminated soil, waste or other debris resulting from the cleanup of a spill, into or on any land or water, of acutely hazardous waste; or generates 100 kg or less of any residue or contaminated soil, waste or other debris resulting from the cleanup of a spill, into or on any land or water, of acutely hazardous waste during any calendar month, and accumulates at any time: 1 kg or less of acutely hazardous waste; or 100 kg or less of any residue or contaminated soil, waste or other debris resulting from

the cleanup of a spill, into or on any land or water, of acutely

hazardous waste

Handler Activities Summary:

U.S. importer of hazardous waste: No Mixed waste (haz. and radioactive): No Recycler of hazardous waste: No Transporter of hazardous waste: No Treater, storer or disposer of HW: No

EDR ID Number

FLTMP8901798

Direction Distance

EDR ID Number Elevation Site Database(s) **EPA ID Number**

SEARS ROEBUCK & CO (Continued)

1014468988

1000502950

FLD984231233

RCRA NonGen / NLR

FINDS

ECHO

Underground injection activity: No On-site burner exemption: No Furnace exemption: No Used oil fuel burner: No Used oil processor: No User oil refiner: No Used oil fuel marketer to burner: No Used oil Specification marketer: No Used oil transfer facility: No Used oil transporter: No

No violations found Violation Status:

C12 **AAA DRY CLEANERS** West 3228 N ROOSEVELT BLVD 1/8-1/4

KEY WEST, FL 33040

0.200 mi.

1055 ft. Site 4 of 5 in cluster C Relative: RCRA NonGen / NLR:

Lower Date form received by agency: 11/10/1999

Facility name: AAA DRY CLEANERS Actual:

Facility address: 3228 N ROOSEVELT BLVD Oft. KEY WEST, FL 33040-4114

EPA ID: FLD984231233

Mailing address: N ROOSEVELT BLVD KEY WEST. FL 33040-4114

MYRA CANTRELL

Contact: Contact address: N ROOSEVELT BLVD

KEY WEST, FL 33040-4114

Contact country: US

Contact telephone: Not reported Contact email: Not reported EPA Region: 04 Land type: Private

Classification: Non-Generator

Description: Handler: Non-Generators do not presently generate hazardous waste

Owner/Operator Summary:

Owner/operator name: MYRA CANTRELL

Owner/operator address: 3228 N ROOSEVELT BLVD

KEY WEST, FL 33040

Owner/operator country: US

Owner/operator telephone: Not reported Owner/operator email: Not reported Owner/operator fax: Not reported Owner/operator extension: Not reported Legal status: Private Owner/Operator Type: Owner Owner/Op start date: 12/27/1996 Owner/Op end date: Not reported

Handler Activities Summary:

U.S. importer of hazardous waste: No Mixed waste (haz. and radioactive): No Recycler of hazardous waste: No Transporter of hazardous waste: No Treater, storer or disposer of HW: No

Direction Distance Elevation

vation Site Database(s) EPA ID Number

AAA DRY CLEANERS (Continued)

1000502950

EDR ID Number

Underground injection activity: No On-site burner exemption: No Furnace exemption: No Used oil fuel burner: No Used oil processor: No User oil refiner: No Used oil fuel marketer to burner: No Used oil Specification marketer: No Used oil transfer facility: No Used oil transporter: No

Historical Generators:

Date form received by agency: 03/23/1992

Site name: AAA DRY CLEANERS
Classification: Small Quantity Generator

Facility Has Received Notices of Violations:

Regulation violated: GSC:40 CFR 261.5 (G)(3)

Area of violation:

Date violation determined:

Date achieved compliance:

Violation lead agency:

Listing - General
01/23/1992
04/29/1993
State

Enforcement action: DEP CONSENT ORDER

Enforcement action date: 09/27/1992
Enf. disposition status: Not reported
Enf. disp. status date: Not reported
Enforcement lead agency: State
Proposed penalty amount: Not reported
Final penalty amount: Not reported
Paid penalty amount: Not reported

Evaluation Action Summary:

Evaluation date: 07/19/1993

Evaluation: NON-FINANCIAL RECORD REVIEW

Area of violation:

Date achieved compliance:

Evaluation lead agency:

Not reported

Not reported

State

Evaluation date: 05/10/1993

Evaluation: NON-FINANCIAL RECORD REVIEW

Area of violation:

Date achieved compliance:

Evaluation lead agency:

Not reported

Not reported

State

Evaluation date: 04/29/1993

Evaluation: NON-FINANCIAL RECORD REVIEW

Area of violation: Not reported
Date achieved compliance: Not reported
Evaluation lead agency: State

Evaluation date: 03/09/1993

Evaluation: NON-FINANCIAL RECORD REVIEW

Area of violation: Not reported
Date achieved compliance: Not reported
Evaluation lead agency: State

Direction Distance

Elevation Site Database(s) EPA ID Number

AAA DRY CLEANERS (Continued)

1000502950

EDR ID Number

Evaluation date: 02/08/1993

Evaluation: NON-FINANCIAL RECORD REVIEW

Area of violation:

Date achieved compliance:

Evaluation lead agency:

Not reported

Not reported

State

Evaluation date: 09/27/1992

Evaluation: NON-FINANCIAL RECORD REVIEW

Area of violation:
Date achieved compliance:
Evaluation lead agency:

Not reported
Not reported
State

Evaluation date: 03/05/1992

Evaluation: COMPLIANCE EVALUATION INSPECTION ON-SITE

Area of violation:

Date achieved compliance:

Evaluation lead agency:

Not reported

Not reported

State

Evaluation date: 03/04/1992

Evaluation: NON-FINANCIAL RECORD REVIEW

Area of violation:

Date achieved compliance:

Evaluation lead agency:

Not reported

Not reported

State

Evaluation date: 01/23/1992

Evaluation: NON-FINANCIAL RECORD REVIEW

Area of violation: Listing - General Date achieved compliance: 04/29/1993
Evaluation lead agency: State

FINDS:

Registry ID: 110005615058

Environmental Interest/Information System

RCRAInfo is a national information system that supports the Resource Conservation and Recovery Act (RCRA) program through the tracking of events and activities related to facilities that generate, transport, and treat, store, or dispose of hazardous waste. RCRAInfo allows RCRA program staff to track the notification, permit, compliance, and corrective action activities required under RCRA.

Florida Environmental System Today Application (FIESTA) Data Maintenance (FDM) system maintains entity, environmental interest and affiliation data for the State of Florida.

<u>Click this hyperlink</u> while viewing on your computer to access additional FINDS: detail in the EDR Site Report.

ECHO:

Envid: 1000502950 Registry ID: 110005615058

DFR URL: http://echo.epa.gov/detailed-facility-report?fid=110005615058

Direction Distance

EDR ID Number Elevation Site **EPA ID Number** Database(s)

13 **MORRISON SALES SERVICE** RCRA-CESQG 1000315290 NE 3500 N ROOSEVELT BLVD FINDS FLD092242213 KEY WEST, FL 33040 **ECHO**

1/8-1/4 0.211 mi. 1115 ft.

Relative: RCRA-CESQG:

Lower Date form received by agency: 02/10/1998

Facility name: MORRISON SALES SERVICE Actual: Facility address: 3500 N ROOSEVELT BLVD 0 ft. KEY WEST, FL 33040-4225

EPA ID: FLD092242213

Mailing address: N ROOSEVELT BLVD

KEY WEST, FL 33040-4225

Contact: ROBERT OUELLET Contact address: N ROOSEVELT BLVD

KEY WEST, FL 33040-4225

Contact country: US

Land type:

305-294-1003 Contact telephone: Contact email: Not reported EPA Region: 04

Classification: Conditionally Exempt Small Quantity Generator

Private

Description: Handler: generates 100 kg or less of hazardous waste per calendar

> month, and accumulates 1000 kg or less of hazardous waste at any time: or generates 1 kg or less of acutely hazardous waste per calendar month, and accumulates at any time: 1 kg or less of acutely hazardous waste; or 100 kg or less of any residue or contaminated soil, waste or other debris resulting from the cleanup of a spill, into or on any land or water, of acutely hazardous waste; or generates 100 kg or less of any residue or contaminated soil, waste or other debris resulting from the cleanup of a spill, into or on any land or water, of acutely hazardous waste during any calendar month, and accumulates at any time: 1 kg or less of acutely hazardous waste; or 100 kg or less of any residue or contaminated soil, waste or other debris resulting from

the cleanup of a spill, into or on any land or water, of acutely

hazardous waste

Owner/Operator Summary:

Owner/operator name: **OUELLET ROBERT** 3500 N ROOSEVELT BLVD Owner/operator address: KEY WEST, FL 33040

Owner/operator country: US

Owner/operator telephone: Not reported Owner/operator email: Not reported Owner/operator fax: Not reported Not reported Owner/operator extension: Legal status: Private Owner/Operator Type: Owner

Owner/Op start date: 12/27/1996 Owner/Op end date: Not reported

Owner/operator name: **ROBERT OUELLET** Owner/operator address: 3500 N ROOSEVELT BLVD KEY WEST, FL 33040

US Owner/operator country:

Owner/operator telephone: Not reported Owner/operator email: Not reported Owner/operator fax: Not reported

Distance Elevation

tion Site Database(s) EPA ID Number

MORRISON SALES SERVICE (Continued)

1000315290

EDR ID Number

Owner/operator extension: Not reported Legal status: Private Owner/Operator Type: Owner Owner/Op start date: 12/27/1996 Owner/Op end date: Not reported

Handler Activities Summary:

U.S. importer of hazardous waste: No Mixed waste (haz. and radioactive): Recycler of hazardous waste: No Transporter of hazardous waste: No Treater, storer or disposer of HW: Nο Underground injection activity: No On-site burner exemption: No Furnace exemption: No Used oil fuel burner: No Used oil processor: No User oil refiner: No Used oil fuel marketer to burner: No Used oil Specification marketer: No Used oil transfer facility: No Used oil transporter: No

Historical Generators:

Date form received by agency: 08/17/1993

Site name: MORRISON SALES SERVICE Classification: Small Quantity Generator

. Waste code: D001

. Waste name: IGNITABLE HAZARDOUS WASTES ARE THOSE WASTES WHICH HAVE A FLASHPOINT OF

LESS THAN 140 DEGREES FAHRENHEIT AS DETERMINED BY A PENSKY-MARTENS CLOSED CUP FLASH POINT TESTER. ANOTHER METHOD OF DETERMINING THE FLASH POINT OF A WASTE IS TO REVIEW THE MATERIAL SAFETY DATA SHEET, WHICH CAN BE OBTAINED FROM THE MANUFACTURER OR DISTRIBUTOR OF THE MATERIAL. LACQUER THINNER IS AN EXAMPLE OF A COMMONLY USED SOLVENT

WHICH WOULD BE CONSIDERED AS IGNITABLE HAZARDOUS WASTE.

. Waste code: D002

Waste name: A WASTE WHICH HAS A PH OF LESS THAN 2 OR GREATER THAN 12.5 IS

CONSIDERED TO BE A CORROSIVE HAZARDOUS WASTE. SODIUM HYDROXIDE, A CAUSTIC SOLUTION WITH A HIGH PH, IS OFTEN USED BY INDUSTRIES TO CLEAN OR DEGREASE PARTS. HYDROCHLORIC ACID, A SOLUTION WITH A LOW PH, IS USED BY MANY INDUSTRIES TO CLEAN METAL PARTS PRIOR TO PAINTING. WHEN THESE CAUSTIC OR ACID SOLUTIONS BECOME CONTAMINATED AND MUST BE DISPOSED, THE WASTE WOULD BE A CORROSIVE HAZARDOUS WASTE.

. Waste code: D006 . Waste name: CADMIUM

Waste code: D007

. Waste name: CHROMIUM

. Waste code: D008 . Waste name: LEAD

. Waste code: D018

Distance

Elevation Site Database(s) EPA ID Number

MORRISON SALES SERVICE (Continued)

1000315290

EDR ID Number

. Waste name: BENZENE

Waste code: D021

. Waste name: CHLOROBENZENE

Waste code: D039

Waste name: TETRACHLOROETHYLENE

Waste code: D040

Waste name: TRICHLOROETHYLENE

Facility Has Received Notices of Violations:

Regulation violated: GGR:

Area of violation: Generators - General

Date violation determined: 03/18/1987
Date achieved compliance: 04/20/1987
Violation lead agency: State

Enforcement action: DEP WARNING LETTER

Enforcement action date: 03/25/1987
Enf. disposition status: Not reported
Enf. disp. status date: Not reported
Enforcement lead agency: State
Proposed penalty amount: Not reported
Final penalty amount: Not reported
Paid penalty amount: Not reported

Evaluation Action Summary:

Evaluation date: 04/02/1998

Evaluation: NON-FINANCIAL RECORD REVIEW

Area of violation: Not reported
Date achieved compliance: Not reported
Evaluation lead agency: State

Evaluation date: 02/10/1998

Evaluation: COMPLIANCE EVALUATION INSPECTION ON-SITE

Area of violation:

Date achieved compliance:

Evaluation lead agency:

Not reported

Not reported

State

Evaluation date: 03/18/1987

Evaluation: COMPLIANCE EVALUATION INSPECTION ON-SITE

Area of violation: Generators - General

Date achieved compliance: 04/20/1987 Evaluation lead agency: State

FINDS:

Registry ID: 110002537899

Environmental Interest/Information System

RCRAInfo is a national information system that supports the Resource Conservation and Recovery Act (RCRA) program through the tracking of events and activities related to facilities that generate, transport, and treat, store, or dispose of hazardous waste. RCRAInfo allows RCRA program staff to track the notification, permit, compliance, and corrective action activities required under RCRA.

Direction Distance

EDR ID Number Elevation Site Database(s) **EPA ID Number**

MORRISON SALES SERVICE (Continued)

1000315290

ECHO

Florida Environmental System Today Application (FIESTA) Data Maintenance (FDM) system maintains entity, environmental interest and affiliation data for the State of Florida.

Click this hyperlink while viewing on your computer to access additional FINDS: detail in the EDR Site Report.

ECHO:

Envid: 1000315290 Registry ID: 110002537899

DFR URL: http://echo.epa.gov/detailed-facility-report?fid=110002537899

C14 **RITE AID #2145** RCRA NonGen / NLR 1000859075 **FINDS** West 3300 N ROOSEVELT BLVD FL0000081802

1/8-1/4 0.219 mi.

1158 ft. Site 5 of 5 in cluster C

KEY WEST, FL 33040

Relative: RCRA NonGen / NLR:

Lower Date form received by agency: 01/13/2011 Facility name: **RITE AID #2145** Actual:

Facility address: 3300 N ROOSEVELT BLVD 0 ft.

KEY WEST, FL 33040-4115

EPA ID: FL0000081802 Mailing address: N ROOSEVELT BLVD

KEY WEST, FL 33040-4115

DANIEL GALVAN Contact: Contact address: N ROOSEVELT BLVD

KEY WEST, FL 33040-4115

Contact country:

Contact telephone: 305-296-6212 Contact email: Not reported

EPA Region: 04

Classification: Non-Generator

Description: Handler: Non-Generators do not presently generate hazardous waste

Owner/Operator Summary:

Owner/operator name: DANIEL GALVAN

Owner/operator address: 3300 N ROOSEVELT BLVD

KEY WEST, FL 33040

Owner/operator country: US

Owner/operator telephone: Not reported Owner/operator email: Not reported Owner/operator fax: Not reported Owner/operator extension: Not reported Legal status: Private Owner/Operator Type: Owner Owner/Op start date: 05/20/1997 Owner/Op end date: Not reported

Handler Activities Summary:

U.S. importer of hazardous waste: No Mixed waste (haz. and radioactive): No Recycler of hazardous waste: No Transporter of hazardous waste: No

Distance EDR ID Number
Elevation Site EDR ID Number
Database(s) EPA ID Number

RITE AID #2145 (Continued) 1000859075

Treater, storer or disposer of HW: No Underground injection activity: No On-site burner exemption: No Furnace exemption: No Used oil fuel burner: No Used oil processor: No User oil refiner: No Used oil fuel marketer to burner: Nο Used oil Specification marketer: No Used oil transfer facility: No Used oil transporter: No

Historical Generators:

Date form received by agency: 01/04/1994
Site name: RITE AID #2145

Classification: Small Quantity Generator

. Waste code: D00

. Waste name: IGNITABLE HAZARDOUS WASTES ARE THOSE WASTES WHICH HAVE A FLASHPOINT OF

LESS THAN 140 DEGREES FAHRENHEIT AS DETERMINED BY A PENSKY-MARTENS CLOSED CUP FLASH POINT TESTER. ANOTHER METHOD OF DETERMINING THE FLASH POINT OF A WASTE IS TO REVIEW THE MATERIAL SAFETY DATA SHEET, WHICH CAN BE OBTAINED FROM THE MANUFACTURER OR DISTRIBUTOR OF THE MATERIAL. LACQUER THINNER IS AN EXAMPLE OF A COMMONLY USED SOLVENT

WHICH WOULD BE CONSIDERED AS IGNITABLE HAZARDOUS WASTE.

Waste code: D002

. Waste name: A WASTE WHICH HAS A PH OF LESS THAN 2 OR GREATER THAN 12.5 IS

CONSIDERED TO BE A CORROSIVE HAZARDOUS WASTE. SODIUM HYDROXIDE, A CAUSTIC SOLUTION WITH A HIGH PH, IS OFTEN USED BY INDUSTRIES TO CLEAN OR DEGREASE PARTS. HYDROCHLORIC ACID, A SOLUTION WITH A LOW PH, IS USED BY MANY INDUSTRIES TO CLEAN METAL PARTS PRIOR TO PAINTING. WHEN THESE CAUSTIC OR ACID SOLUTIONS BECOME CONTAMINATED AND MUST BE DISPOSED, THE WASTE WOULD BE A CORROSIVE HAZARDOUS WASTE.

. Waste code: D011 . Waste name: SILVER

Violation Status: No violations found

FINDS:

Registry ID: 110002516830

Environmental Interest/Information System

RCRAInfo is a national information system that supports the Resource Conservation and Recovery Act (RCRA) program through the tracking of events and activities related to facilities that generate, transport, and treat, store, or dispose of hazardous waste. RCRAInfo allows RCRA program staff to track the notification, permit, compliance, and corrective action activities required under RCRA.

Florida Environmental System Today Application (FIESTA) Data Maintenance (FDM) system maintains entity, environmental interest and affiliation data for the State of Florida.

Direction Distance

Elevation Site Database(s) EPA ID Number

RITE AID #2145 (Continued)

1000859075

EDR ID Number

<u>Click this hyperlink</u> while viewing on your computer to access additional FINDS: detail in the EDR Site Report.

ECHO:

Envid: 1000859075 Registry ID: 110002516830

DFR URL: http://echo.epa.gov/detailed-facility-report?fid=110002516830

15 FORMER NAS ZONE G - POINCIANA HOUSING

INST CONTROL S114562755

DWM CONTAM N/A

South NAS KEY WEST 1/8-1/4 KEY WEST, FL 33040

0.231 mi. 1220 ft.

Relative: Inst Control:

Higher Facility Id: DOD_9_3289

Actual: Inst Control Type: LAND USE RESTRICTION 1 ft. Eng Control Type: NONE

Contaminated Media: SOIL

Contamination: METAL - OTHER
Lat/Long (dms): 24 33 55 / 81 45 42
Date Amended: Not reported

Mechanism - Date IC Removed: /1/98/08/3 Mechanism - Program Area: **OTHER** Mechanism - Date Order Issued: 10/04/2000 Date Removed: Not reported 11/27/2000 Inspection Date: Legal Description: Not reported Comments: Not reported Township: 67S

Range: 67S

Parcel ID: 3467 25 00054270000000

 Section:
 31

 Book Number:
 1655

 Page Number:
 1776

Acquisition: DPHO-DIGITAL ARIAL PHOTOGRAPHY WITH GROUND CONTROL

DWM CONTAM:

Program Site Id: Not reported Lat DD: Not reported Lat MM: Not reported Lat SS: Not reported Long DD: Not reported Long MM: Not reported Long SS: Not reported Office/ District: SD Program Area: DOD Offsite Contamination: Not reported

Project Manager: Tracie Vaught Priority Score: Not reported Remediation Status: **ACTIVE** Not reported Date Known Offsite: Datum: Not reported Not reported Method: Program Eligible: Not reported Ineligible: Not reported

Direction Distance

Elevation Site Database(s) EPA ID Number

 16
 DION C STORE LLC #216
 LUST U001362443

 ENE
 3700 N ROOSEVELT BLVD
 UST N/A

 1/4-1/2
 KEY WEST, FL 33040
 CLEANUP SITES

 0.293 mi.
 DWM CONTAM

 1549 ft.
 Financial Assurance

 Relative:
 LUST:

 Lower
 Region:
 STATE

 Actual:
 Facility Id:
 8511639

 0 ft.
 Facility Status:
 OPEN

Facility Type: A - Retail Station
Facility Phone: (305)296-2000
Facility Cleanup Rank: 11086
District: South District

Lat/Long (dms): 24 34 18.5735 / 81 45 26.9539

Section: Not reported
Township: Not reported
Range: Not reported
Feature: Not reported
Method: AGPS
Datum: 0
Score: 9

Score Effective Date: 01/27/2005
Score When Ranked: 9
Operator: JOHN CARY
Name Update: 02/16/2016
Address Update: 03/01/2005

Petroleum Cleanup PCT Facility Score:

Facility Cleanup Status:

Contact:

Contact Company:

Contact Address:

Contact City/State/Zip:

ONGO - ONGOING

JOHN CARY

DION FUELS LLC

638 UNITED ST

KEY WEST, FL 33040

Phone: (804)402-6977

 Bad Address Ind:
 N

 State:
 FL

 Zip:
 33040, 4533

 Score:
 9

 Score Effective Date:
 27-JAN-05

 Related Party ID:
 72418

Primary RP Role: ACCOUNT OWNER
RP Begin Date: 02/16/2016
RP Zip: Not reported
RP Extension: Not reported

Discharge Cleanup Summary:

Discharge Date: 05/17/1996
PCT Discharge Combined: Not reported

Cleanup Required: R - CLEANUP REQUIRED

Discharge Cleanup Status: PNTD - PARTIAL ELIGIBILITY - NO TASK LEVEL DATA

Disch Cleanup Status Date: 08/23/1996 Cleanup Work Status: INACTIVE

Information Source: D - DISCHARGE NOTIFICATION

Other Source Description:

Eligibility Indicator:

Site Manager:

Site Mgr End Date:

Not reported

E - ELIGIBLE

ALLARD_M

11/01/2011

Tank Office: PCTM5 - PETROLEUM CLEANUP TEAM 5

Direction Distance

EDR ID Number Elevation Site Database(s) **EPA ID Number**

DION C STORE LLC #216 (Continued)

U001362443

Discharge Date: 07/22/1988 PCT Discharge Combined: Not reported

Cleanup Required: R - CLEANUP REQUIRED Discharge Cleanup Status: RA - RA ONGOING Disch Cleanup Status Date: 05/04/1990 Cleanup Work Status: **INACTIVE** Information Source: E - EDI

Other Source Description: Not reported Eligibility Indicator: E - ELIGIBLE Site Manager: ALLARD_M Site Mgr End Date: 11/01/2011

Tank Office: PCTM5 - PETROLEUM CLEANUP TEAM 5

Petroleum Cleanup Program Eligibility:

Facility ID: 8511639 Discharge Date: 17-MAY-96 Pct Discharge Combined With: Not reported

R - CLEANUP REQUIRED Cleanup Required:

Discharge Cleanup Status: PNTD - PARTIAL ELIGIBILITY - NO TASK LEVEL DATA

Disch Cleanup Status Date: 08/23/1996 Cleanup Work Status: **INACTIVE**

Information Source: D - DISCHARGE NOTIFICATION

Other Source Description: Not reported Application Received Date: 22-JUL-96

P - PETROLEUM LIABILITY AND RESTORATION INSURANCE PROGRAM Cleanup Program:

Eligibility Status: 23-AUG-96 Eliq Status Date: 23-AUG-96 Letter Of Intent Date: 06/04/1996 Redetermined: No Inspection Date: 05/30/1996

ALLARD_M Site Manager: Site Mgr End Date: 11/01/2011

Tank Office: PCTM5 - PETROLEUM CLEANUP TEAM 5

Deductible Amount: 10000 Deductible Paid To Date: 10000 Co-Pay Amount: n Co-Pay Paid To Date: 0 Cap Amount: 400000 Facility ID: 8511639 22-JUL-88 Discharge Date: Pct Discharge Combined With: Not reported

Cleanup Required: R - CLEANUP REQUIRED Discharge Cleanup Status: RA - RA ONGOING

Disch Cleanup Status Date: 05/04/1990 Cleanup Work Status: **INACTIVE** Information Source: E - EDI Other Source Description: Not reported Application Received Date: 22-JUL-88

Cleanup Program: **E - EARLY DETECTION INCENTIVE**

Eligibility Status: 01-MAR-90 Eliq Status Date: 01-MAR-90 Letter Of Intent Date: 07/22/1988 Redetermined: No Inspection Date: 02/19/1990 Site Manager: ALLARD M Site Mgr End Date: 11/01/2011

Tank Office: PCTM5 - PETROLEUM CLEANUP TEAM 5

Deductible Amount: Not reported

Direction Distance

Elevation Site Database(s) EPA ID Number

DION C STORE LLC #216 (Continued)

U001362443

EDR ID Number

Deductible Paid To Date: 0

Co-Pay Amount: Not reported

Co-Pay Paid To Date: 0

Cap Amount: Not reported

Contaminated Media:

Discharge Date: 05/17/1996
Pct Discharge Combined With: Not reported

Cleanup Required: R - CLEANUP REQUIRED

Discharge Cleanup Status: PNTD - PARTIAL ELIGIBILITY - NO TASK LEVEL DATA

Disch Cleanup Status Date: 08/23/1996 Cleanup Work Status: INACTIVE

Information Source: D - DISCHARGE NOTIFICATION

Other Source Description:

Elig Indicator:

Site Manager:

Site Mgr End Date:

Not reported

E - ELIGIBLE

ALLARD_M

11/01/2011

Tank Office: PCTM5 - PETROLEUM CLEANUP TEAM

Contaminated Drinking Wells: Not reported Contaminated Monitoring Well: Not reported Contaminated Soil: Not reported Not reported Contaminated Surface Water: Not reported Contaminated Ground Water: Pollutant: B - Unleaded Gas Pollutant Other Description: Not reported Not reported Gallons Discharged: Discharge Date: 07/22/1988 Pct Discharge Combined With: Not reported

Cleanup Required: R - CLEANUP REQUIRED Discharge Cleanup Status: RA - RA ONGOING

Disch Cleanup Status Date: 05/04/1990
Cleanup Work Status: INACTIVE
Information Source: E - EDI
Other Source Description: Not reported
Elig Indicator: E - ELIGIBLE
Site Manager: ALLARD_M
Site Mgr End Date: 11/01/2011

Tank Office: PCTM5 - PETROLEUM CLEANUP TEAM

Contaminated Drinking Wells: 0
Contaminated Monitoring Well: Yes
Contaminated Soil: Yes
Contaminated Surface Water: No
Contaminated Ground Water: Yes

Pollutant: Y - Unknown/Not Reported

Pollutant Other Description: Not reported Gallons Discharged: Not reported

Task Information:

District: SD
Facility ID: 8511639
Facility Status: OPEN

Facility Type: A - Retail Station - County: MONROE

County ID: 44
Cleanup Eligibility Status: E

Source Effective Date: Not reported Discharge Date: 05-17-1996

Cleanup Required: R - CLEANUP REQUIRED

Direction Distance

EDR ID Number Elevation Site Database(s) **EPA ID Number**

DION C STORE LLC #216 (Continued)

U001362443

Discharge Cleanup Status: PNTD - PARTIAL ELIGIBILITY - NO TASK LEVEL DATA

Disch Cleanup Status Date: 08-23-1996

SRC Action Type:

SRC Submit Date: Not reported SRC Review Date: Not reported

SRC Completion Status:

SRC Issue Date: Not reported SRC Comment: Not reported Cleanup Work Status: INACTIVE Site Mgr: ALLARD_M 11-01-2011 Site Mgr End Date: Tank Office: PCTM5 - Team 5 SR Task ID: Not reported

SR Cleanup Responsible: SR Funding Eligibility Type:

SR Actual Cost: Not reported SR Completion Date: Not reported SR Payment Date: Not reported SR Oral Date: Not reported SR Written Date: Not reported SR Soil Removal: Not reported SR Free Product Removal: Not reported Not reported SR Soil Tonnage Removed: SR Soil Treatment: Not reported SR Other Treatment: Not reported SR Alternate Proc Received Date: Not reported SR Alternate Procedure Status: Not reported SR Alternate Procedure Status Date: Not reported SR Alternate Procedure Comments: Not reported SA Task ID: Not reported

SA Cleanup Responsible: SA Funding Eligibility Type:

SA Actual Cost: Not reported SA Completion Date: Not reported SA Payment Date: Not reported RAP Task ID: Not reported

RAP Cleanup Responsible ID: RAP Funding Eligibility Type:

RAP Actual Cost: Not reported RAP Completion Date: Not reported RAP Payment Date: Not reported RAP Last Order Approved: Not reported RA Task ID: Not reported

RA Cleanup Responsible: RA Funding Eligibility Type:

RA Years to Complete: Not reported **RA Actual Cost:** Not reported District: SD 8511639 Facility ID: Facility Status: **OPEN**

A - Retail Station -Facility Type:

County: MONROE County ID: 44 Cleanup Eligibility Status: Ε

Not reported Source Effective Date: 07-22-1988 Discharge Date:

Cleanup Required: R - CLEANUP REQUIRED

Direction Distance

EDR ID Number Elevation Site Database(s) **EPA ID Number**

DION C STORE LLC #216 (Continued)

U001362443

Discharge Cleanup Status: RA - RA ONGOING

Disch Cleanup Status Date: 05-04-1990

SRC Action Type:

SRC Submit Date: Not reported SRC Review Date: Not reported

SRC Completion Status:

SRC Issue Date: Not reported SRC Comment: Not reported Cleanup Work Status: INACTIVE Site Mgr: ALLARD_M Site Mgr End Date: 11-01-2011 Tank Office: PCTM5 - Team 5

SR Task ID: 44483

SR Cleanup Responsible: RP - RESPONSIBLE PARTY

SR Funding Eligibility Type:

SR Actual Cost: Not reported SR Completion Date: Not reported SR Payment Date: Not reported SR Oral Date: Not reported SR Written Date: Not reported SR Soil Removal: Not reported SR Free Product Removal: Not reported Not reported SR Soil Tonnage Removed: SR Soil Treatment: Not reported Not reported SR Other Treatment: SR Alternate Proc Received Date: Not reported SR Alternate Procedure Status: Not reported SR Alternate Procedure Status Date: Not reported SR Alternate Procedure Comments: Not reported SA Task ID: 44484

SA Cleanup Responsible: RP - RESPONSIBLE PARTY

SA Funding Eligibility Type:

SA Actual Cost: Not reported SA Completion Date: 10-06-1993 SA Payment Date: Not reported RAP Task ID: 44485

RAP Cleanup Responsible ID: **RP - RESPONSIBLE PARTY**

RAP Funding Eligibility Type:

RAP Actual Cost: Not reported RAP Completion Date: 10-06-1993 RAP Payment Date: Not reported

RAP Last Order Approved: 1993-10-06 00:00:00

RA Task ID: 44486

RP - RESPONSIBLE PARTY RA Cleanup Responsible:

RA Funding Eligibility Type:

RA Years to Complete: Not reported **RA Actual Cost:** Not reported

Click here for Florida Oculus:

UST:

Facility Id: 8511639 Facility Status: **OPEN** Type Description: Retail Station Facility Phone: (305) 296-2000 Region: STATE

Positioning Method: **AGPS**

Direction Distance Elevation

ance EDR ID Number ation Site Database(s) EPA ID Number

DION C STORE LLC #216 (Continued)

U001362443

Lat/Long (dms): 24 34 19 / 81 45 26

Owner:

Owner Id: 72418

Owner Name: DION FUELS LLC
Owner Address: 638 UNITED ST
Owner Address 2: Not reported

Owner City,St,Zip: KEY WEST, FL 33040 Owner Contact: JOHN CARY

Owner Phone: JOHN CARY (804) 402-6977

Tank Info:

Tank ld:

Status: Removed
Status Date: 01-AUG-2007
Install Date: 01-APR-1983
Substance: Unleaded gas
Content Description: Unleaded Gas
Gallons: 10000

Vessel Indicator: TANK

Tank Location: UNDERGROUND

DEP Contractor: P

Tank ld: 2

Status: Removed
Status Date: 01-AUG-2007
Install Date: 01-APR-1983
Substance: Unleaded gas
Content Description: Unleaded Gas
Gallons: 10000
Vessel Indicator: TANK

Tank Location: UNDERGROUND

DEP Contractor: P

Tank ld: 3

Status: Removed
Status Date: 01-AUG-2007
Install Date: 01-APR-1983
Substance: Unleaded gas
Content Description: Unleaded Gas
Gallons: 10000

Vessel Indicator: TANK

Tank Location: UNDERGROUND

DEP Contractor: P

Tank Id: 4
Status: Deleted
Status Date: 01-NOV-1998
Install Date: 01-NOV-1998
Substance: Unleaded gas
Content Description: Unleaded Gas
Gallons: 20000
Vessel Indicator: TANK

Tank Location: UNDERGROUND

DEP Contractor: F

Tank ld: 5

Direction Distance Elevation

vation Site Database(s) EPA ID Number

DION C STORE LLC #216 (Continued)

U001362443

EDR ID Number

Status: Deleted
Status Date: 01-NOV-1998
Install Date: 01-NOV-1998
Substance: Unleaded gas
Content Description: Unleaded Gas
Gallons: 20000

Vessel Indicator: TANK
Tank Location: UNDERGROUND

DEP Contractor: P

Tank Id: 6
Status: In service
Status Date: 04-JAN-2017
Install Date: 01-SEP-2007
Substance: Unleaded gas
Content Description: Unleaded Gas

Gallons: 10000 Vessel Indicator: TANK

Tank Location: UNDERGROUND

DEP Contractor: P

Construction:

Tank ld: 6

Construction Category: Primary Construction
Construction Description: Fiberglass clad steel

Tank ld: 6

Construction Category: Overfill/Spill

Construction Description: Spill containment bucket

Tank ld: 6

Construction Category: Overfill/Spill Construction Description: Flow shut-Off

Tank ld:

Construction Category: Overfill/Spill Construction Description: Tight fill

Tank ld:

Construction Category: Overfill/Spill
Construction Description: Level gauges/alarms

Tank ld:

Construction Category: Secondary Containment Construction Description: Double wall - tank jacket

Tank ld: 6

Construction Category: Miscellaneous Attributes

Construction Description: Internal lining

Monitoring:

Tank ID:

Monitoring Description: Monitor UST/liner space

Tank ID: 6

Monitoring Description: Groundwater monitoring

Map ID MAP FINDINGS
Direction

Direction Distance Elevation

Site Database(s) EPA ID Number

DION C STORE LLC #216 (Continued)

Tank ID:

Monitoring Description: Vapor monitoring

Tank ID: 6

Monitoring Description: Visual inspection of ASTs

Tank ID:

Monitoring Description: Monitor dbl wall tank space

Tank ID:

Monitoring Description: Automatic tank gauging - USTs

Tank ID: 6

Monitoring Description: Monitor dbl wall pipe space

Tank ID: 6

Monitoring Description: Statistical Inventory Reconcile

Tank ID:

Monitoring Description: Annual tightness test/Inventory

Tank ID: 6

Monitoring Description: Electronic line leak detector

Tank ID:

Monitoring Description: Visual inspect pipe sumps

Tank ID: 6

Monitoring Description: Visual inspect dispenser liners

Piping:

Tank ID: 6

Piping Category: Primary Construction

Piping Description: Fiberglass

Tank ID: 6

Piping Category: Secondary Containment
Piping Description: Internal pipe/internal sump riser

Tank ID: 6

Piping Category: Corrosion Protection
Piping Description: External protective coating

Tank ID: 6

Piping Category: Secondary Containment
Piping Description: Double wall - pipe jacket

Tank ld: 7

Status: In service
Status Date: 04-JAN-2017
Install Date: 01-SEP-2007
Substance: Unleaded gas
Content Description: Unleaded Gas
Gallons: 10000

Vessel Indicator: TANK

Tank Location: UNDERGROUND

EDR ID Number

U001362443

Direction Distance Elevation

tance EDR ID Number vation Site Database(s) EPA ID Number

DION C STORE LLC #216 (Continued)

DEP Contractor: P

Construction:

Tank ld:

Construction Category: Primary Construction Construction Description: Primary Construction Fiberglass clad steel

Tank Id:

Construction Category: Overfill/Spill

Construction Description: Spill containment bucket

Tank Id:

Construction Category: Overfill/Spill Construction Description: Flow shut-Off

Tank ld:

Construction Category: Overfill/Spill Construction Description: Tight fill

Tank Id:

Construction Category: Overfill/Spill
Construction Description: Level gauges/alarms

Construction Category: Secondary Containment Construction Description: Double wall - tank jacket

Tank ld: 7

Construction Category: Miscellaneous Attributes

Construction Description: Internal lining

Monitoring:

Tank Id:

Tank ID:

Monitoring Description: Monitor UST/liner space

Tank ID: 7

Monitoring Description: Groundwater monitoring

Tank ID:

Monitoring Description: Vapor monitoring

Tank ID: 7

Monitoring Description: Visual inspection of ASTs

Tank ID:

Monitoring Description: Monitor dbl wall tank space

Tank ID:

Monitoring Description: Automatic tank gauging - USTs

Tank ID:

Monitoring Description: Monitor dbl wall pipe space

Tank ID:

Monitoring Description: Statistical Inventory Reconcile

Tank ID: 7

U001362443

Direction Distance Elevation

Site Database(s) EPA ID Number

DION C STORE LLC #216 (Continued)

U001362443

EDR ID Number

Monitoring Description: Annual tightness test/Inventory

Tank ID: 7

Monitoring Description: Electronic line leak detector

Tank ID: 7

Monitoring Description: Visual inspect pipe sumps

Tank ID:

Monitoring Description: Visual inspect dispenser liners

Piping:

Tank ID:

Piping Category: Secondary Containment
Piping Description: Double wall - pipe jacket

Tank ID:

Piping Category: Primary Construction

Piping Description: Fiberglass

Tank ID:

Piping Category: Corrosion Protection
Piping Description: External protective coating

Tank ID:

Piping Category: Secondary Containment
Piping Description: Internal pipe/internal sump riser

Tank ld: 8

Status: In service
Status Date: 04-JAN-2017
Install Date: 01-SEP-2007
Substance: Unleaded gas
Content Description: Unleaded Gas
Gallons: 10000
Vessel Indicator: TANK

Tank Location: UNDERGROUND

DEP Contractor: P

Construction:

Tank ld:

Construction Category: Primary Construction Construction Description: Fiberglass clad steel

Tank ld:

Construction Category: Overfill/Spill

Construction Description: Spill containment bucket

Tank ld:

Construction Category: Overfill/Spill Construction Description: Flow shut-Off

Tank ld:

Construction Category: Overfill/Spill Construction Description: Tight fill

Direction Distance Elevation

Site Database(s) EPA ID Number

DION C STORE LLC #216 (Continued)

Tank ld:

Construction Category: Overfill/Spill
Construction Description: Level gauges/alarms

Tank ld: 8

Construction Category: Secondary Containment Construction Description: Double wall - tank jacket

Tank ld: 8

Construction Category: Miscellaneous Attributes

Construction Description: Internal lining

Monitoring:

Tank ID:

Monitoring Description: Monitor UST/liner space

Tank ID:

Monitoring Description: Groundwater monitoring

Tank ID:

Monitoring Description: Vapor monitoring

Tank ID:

Monitoring Description: Visual inspection of ASTs

Tank ID: 8

Monitoring Description: Monitor dbl wall tank space

Tank ID:

Monitoring Description: Automatic tank gauging - USTs

Tank ID: 8

Monitoring Description: Monitor tank bottom space

Tank ID:

Monitoring Description: Statistical Inventory Reconcile

Tank ID:

Monitoring Description: Annual tightness test/Inventory

Tank ID:

Monitoring Description: Electronic line leak detector

Tank ID:

Monitoring Description: Monitor dbl wall pipe space

Tank ID: 8

Monitoring Description: Visual inspect pipe sumps

Tank ID: 8

Monitoring Description: Visual inspect dispenser liners

Piping:

Tank ID: 8

Piping Category: Corrosion Protection
Piping Description: External protective coating

EDR ID Number

U001362443

Direction Distance

Elevation Site Database(s) EPA ID Number

DION C STORE LLC #216 (Continued)

U001362443

EDR ID Number

Tank ID:

Piping Category: Secondary Containment
Piping Description: Internal pipe/internal sump riser

Tank ID:

Piping Category: Primary Construction

Piping Description: Fiberglass

Tank ID:

Piping Category: Secondary Containment
Piping Description: Double wall - pipe jacket

Click here for Florida Oculus:

CLEANUP SITES:

DEP Cleanup Site Key: 55854375

Source Database Name: Storage Tank Contamination Monitoring

Source Database Id: 8511639
CPAC Program Area Id: TK
CLLC Cleanup Category Key: PETRO
RSC2 Remediation Status Key: PENDING
Data Load Date: 10/16/2018
OC3 Office Id: SD
Physical Address Line 2: Not reported

Physical Address Line 2: Not report OIC Object Of Interest Id: FACIL PC2 Proximity Id: EXACT Calc Coordinates Accuracy Level Id: 3

CMC2 Coordinate Method Id: Digital Aerial Photography With Ground Control

DC4 Datum Id: High Accuracy Reference Network

VSC1 Verification Status: REVIEWED

Collect Username: TREBESCH_CL44

Collect Date: 02/02/2004

Collect Affiliation: COUNTY HEALTH DEPARTMENT

Map Source: 1999 doqs
Map Source Scale: 1394
Interpolation Scale: Not reported
Verifier Username: STANDRIDGE_N

Verifier Affiliation: FLORIDA DEPARTMENT OF ENVIRONMENTAL PROTECTION

Verification Date: 04/20/2004

Verified Coordinate Method Id: Digital Aerial Photography With Ground Control

Source Database Name Code: STCM
CMC2 Coordinate Method ID Code: DPHO
DC4 Datum ID Code: HARN
Verified Coordinate Method ID Code: DPHO
Comments: Not reported

Latitude/Longitude (deg/min/sec): 24 34 18.5735 / 81 45 26.9539

DWM CONTAM:

 Program Site Id:
 8511639

 Lat DD:
 24

 Lat MM:
 34

 Lat SS:
 18.5735

 Long DD:
 81

 Long MM:
 45

Direction Distance

Elevation Site Database(s) EPA ID Number

DION C STORE LLC #216 (Continued)

U001362443

EDR ID Number

Long SS: 26.9539
Office/ District: PCSD
Program Area: Petroleum
Offsite Contamination: U

Project Manager: Not reported

Priority Score:

Remediation Status: WAITING
Date Known Offsite: Not reported
Datum: HARN
Method: DPHO
Program Eligible: Yes

Ineligible: Not reported

FL Financial Assurance 3:

 Region:
 3

 Facility ID:
 8511639

 Facility Phone:
 (305) 296-2000

 Facility Status:
 OPEN

Facility Status: OPI

Type Description: Retail Station

DEP CO: P

Finaincial Responsibility: INSURANCE Insurance Company: ZURICH-AMERICAN

 Effective Date:
 24-JAN-2011

 Expire Date:
 24-JAN-2012

 Owner ID:
 72418

Onwer Name: DION FUELS LLC
Owner Address: 638 UNITED ST
Owner Address2: Not reported

Owner City,St,Zip: KEY WEST, FL 33040

Contact: JOHN CARY Resp Party Phone: (804) 402-6977

 Region:
 3

 Facility ID:
 8511639

 Facility Phone:
 (305) 296-2000

 Facility Status:
 OPEN

Facility Type: A
Type Description: Retail Station

DEP CO: P

Finaincial Responsibility: INSURANCE

Insurance Company: CRUM & FORSTER INDEMNITY

Effective Date: Not reported Expire Date: Not reported Owner ID: 72418

Onwer Name: DION FUELS LLC
Owner Address: 638 UNITED ST
Owner Address2: Not reported

Owner City, St, Zip: KEY WEST, FL 33040

Contact: JOHN CARY Resp Party Phone: (804) 402-6977

 Region:
 3

 Facility ID:
 8511639

 Facility Phone:
 (305) 296-2000

Facility Status: OPEN Facility Type: A

Direction Distance

Elevation Site Database(s) **EPA ID Number**

DION C STORE LLC #216 (Continued)

Type Description: Retail Station

DEP CO:

Finaincial Responsibility: **INSURANCE**

Insurance Company: **COMMERCE & INDUSTRY**

Effective Date: 08-FEB-2017 Expire Date: 08-FEB-2018 Owner ID: 72418

Onwer Name: DION FUELS LLC Owner Address: 638 UNITED ST Owner Address2: Not reported

Owner City, St, Zip: KEY WEST, FL 33040

Contact: JOHN CARY Resp Party Phone: (804) 402-6977

Region: Facility ID: 8511639 Facility Phone: (305) 296-2000 Facility Status: OPEN

Facility Type:

Type Description: Retail Station DEP CO:

Finaincial Responsibility:

INSURANCE Insurance Company: **PLUS** Effective Date: 23-AUG-1996 Expire Date: 23-AUG-1997 Owner ID: 72418

Onwer Name: DION FUELS LLC Owner Address: 638 UNITED ST Owner Address2: Not reported

Owner City,St,Zip: KEY WEST, FL 33040

JOHN CARY Contact: Resp Party Phone: (804) 402-6977

Region: 8511639 Facility ID: Facility Phone: (305) 296-2000 Facility Status: **OPEN**

Facility Type: Α

Type Description: **Retail Station**

DEP CO:

Finaincial Responsibility: **INSURANCE** Insurance Company: **ZURICH-AMERICAN**

Effective Date: 24-JAN-2009 Expire Date: 24-JAN-2010

Owner ID: 72418

DION FUELS LLC Onwer Name: Owner Address: 638 UNITED ST Owner Address2: Not reported

Owner City, St, Zip: KEY WEST, FL 33040

Contact: JOHN CARY Resp Party Phone: (804) 402-6977

Region:

Facility ID: 8511639 Facility Phone: (305) 296-2000

Facility Status: **OPEN** Facility Type: Α

EDR ID Number

U001362443

Direction Distance

Elevation Site Database(s) EPA ID Number

DION C STORE LLC #216 (Continued)

U001362443

EDR ID Number

Type Description: Retail Station

DEP CO:

Finaincial Responsibility: INSURANCE
Insurance Company: ZURICH-AMERICAN
Effective Date: 24-JAN-2010
Expire Date: 24-JAN-2011
Owner ID: 72418

Onwer Name: DION FUELS LLC
Owner Address: 638 UNITED ST
Owner Address2: Not reported

Owner City, St, Zip: KEY WEST, FL 33040

Contact: JOHN CARY Resp Party Phone: (804) 402-6977

 Region:
 3

 Facility ID:
 8511639

 Facility Phone:
 (305) 296-2000

 Facility Status:
 OPEN

Facility Type: A

Type Description: Retail Station DEP CO: P

Finaincial Responsibility: INSURANCE

Insurance Company: AMERICAN SAFETY INDEMNITY CO

Effective Date: 24-JAN-2013 Expire Date: 24-JAN-2015 Owner ID: 72418

Onwer Name: DION FUELS LLC
Owner Address: 638 UNITED ST
Owner Address2: Not reported

Owner City,St,Zip: KEY WEST, FL 33040

Contact: JOHN CARY Resp Party Phone: (804) 402-6977

 Region:
 3

 Facility ID:
 8511639

 Facility Phone:
 (305) 296-2000

 Facility Status:
 OPEN

Facility Type: A

Type Description: Retail Station

DEP CO: P

Finaincial Responsibility: INSURANCE

Insurance Company: CRUM & FORSTER INDEMNITY

 Effective Date:
 24-JAN-2015

 Expire Date:
 24-JAN-2017

 Owner ID:
 72418

Owner ID: 72418 Onwer Name: DION F

Onwer Name: DION FUELS LLC
Owner Address: 638 UNITED ST
Owner Address2: Not reported

Owner City,St,Zip: KEY WEST, FL 33040

Contact: JOHN CARY Resp Party Phone: (804) 402-6977

Direction Distance

Elevation Site Database(s) EPA ID Number

17 FORMER POINCIANA ELEMENTARY SCHOOL CLEANUP SITES S110333667 SSW 1212 14TH STREET RESP PARTY N/A

1212 14TH STREET RESP PARTY N/A
KEY WEST, FL 33040 UIC

1/4-1/2 0.394 mi. 2080 ft.

Relative: CLEANUP SITES:

Higher DEP Cleanup Site Key: 55845731

Actual: Source Database Name: Compliance and Enforcement Tracking - Responsible Party waste cleanup

1 ft. under 62-780

Source Database Id: COM_291195

CPAC Program Area Id:
CLLC Cleanup Category Key:

RSC2 Remediation Status Key:
Data Load Date:
OC3 Office Id:
CU
OTHCU
ACTIVE
10/16/2018
SD

Physical Address Line 2: Not reported OIC Object Of Interest Id: CAP_R PC2 Proximity Id: APPRX

Calc Coordinates Accuracy Level Id: 6

CMC2 Coordinate Method Id: Digital Map Interpolation
DC4 Datum Id: Digital Map Interpolation
North American Datum of 1983

VSC1 Verification Status: NOT REVIEWED
Collect Username: MASELLA_C
Collect Date: 05/14/2010

Collect Affiliation: Florida Department of Environmental Protection

Map Source: Not reported Not reported Map Source Scale: Interpolation Scale: Not reported Verifier Username: Not reported Verifier Affiliation: Not reported Verification Date: Not reported Verified Coordinate Method Id: Not reported Source Database Name Code: COMET CMC2 Coordinate Method ID Code: DMAP DC4 Datum ID Code: NAD83 Verified Coordinate Method ID Code: Not reported Not reported Comments: Latitude/Longitude (deg/min/sec): 24 33 48 / 81 46 0

RESP PARTY:

South District District: Site Id: 291195 Project Id: 314501 Site Status: **OPEN** MASELLA_C Project Manager: OGC Case Number: Not reported 11/29/2004 Initial Date Received: Contaminants: Not reported Not reported Offsite Cont Impact: Priority Score: 31 NAD83 Datum: Method ID: **DMAP**

Feature: Not reported
Object Of Interest: CAP_RAP SITE
Proximity To Object: APPRX
Collect Username: MASELLA_C

Collect Affiliation: Florida Department of Environmental Protection

Collect Program Id: CR

EDR ID Number

Direction Distance

EDR ID Number Elevation Site Database(s) **EPA ID Number**

FORMER POINCIANA ELEMENTARY SCHOOL (Continued)

S110333667

Collect Date: 05/14/2010 Not reported Map Series Used: Map Source Scale: Not reported Interpolation Scale: Not reported

Coordinate Accuracy Id:

Verify Method Id: Not reported Not reported Verifier Username: Verifier Affiliation: Not reported Verifying Program Id: Not reported Verification Date: Not reported Decode for District: South District

North American Datum of 1983 Decode for Datum:

Decode for Method: Digital Map Interpolation

Decode for Off Site COC: Not reported Decode for V_Method: Not reported 24 33 48 / 81 46 0 Latitude/Longitude (deg/min/sec):

UIC:

Facility Id: 79538 Facility Type: 5 Facility Status: **ACTIVE** Well Name: IW-1

Responsible Authority: MICHAEL LANNON, SUPERINTENDENT

Responsible Authority Address: 241 TRUMBO ROAD

Injection Well Subtype: 5D

Injection Well EPA FLS Number: FLSSD4411960 Injection Well Latitude: 24:33:50 Injection Well Longitude: 81:46:0 Injection Well Casing Depth: Not reported Injection Interval Begin: Not reported Injection Interval End: Not reported Date Injection Well Construction Completed: Not reported Date Injection Well Operation Began: Not reported Date Injection Well Plugged: Not reported Not reported MIT Date: District: SD **ACTIVE** Well Status:

79538 Facility Id: Facility Type: 5 Facility Status: **ACTIVE** Well Name:

MICHAEL LANNON, SUPERINTENDENT Responsible Authority:

Responsible Authority Address: 241 TRUMBO ROAD

Injection Well Subtype: 5D

Injection Well EPA FLS Number: FLSSD4415739 Injection Well Latitude: 24:33:50 Injection Well Longitude: 81:46:0 Injection Well Casing Depth: Not reported Injection Interval Begin: Not reported Injection Interval End: Not reported Date Injection Well Construction Completed: Not reported Date Injection Well Operation Began: Not reported Date Injection Well Plugged: Not reported MIT Date: Not reported District: SD Well Status: **ACTIVE**

Direction Distance

Elevation Site Database(s) EPA ID Number

18 DION C STORES LLC#205 LUST U001362469

 South
 3228 FLAGLER AVE
 UST
 N/A

 1/4-1/2
 KEY WEST, FL 33040
 CLEANUP SITES

 0.468 mi.
 DWM CONTAM

0.468 mi. 2469 ft.

 Relative:
 LUST:

 Higher
 Region:
 STATE

 Actual:
 Facility Id:
 8511705

 1 ft.
 Facility Status:
 OPEN

Facility Type: A - Retail Station
Facility Phone: (305)296-2000
Facility Cleanup Rank: 11086

District: South District

Lat/Long (dms): 24 33 42.5738 / 81 45 45.8737

Section: Not reported
Township: Not reported
Range: Not reported
Feature: Not reported
Method: AGPS
Datum: 0
Score: 9

Score Effective Date: 03/08/2001 Score When Ranked: 9 Operator: JOHN CARY

Operator: JOHN CARY
Name Update: 02/16/2016
Address Update: 03/01/2005

Petroleum Cleanup PCT Facility Score:

Facility Cleanup Status:

Contact:

Contact Company:

Contact Address:

Contact City/State/Zip:

ONGO - ONGOING

JOHN CARY

DION FUELS LLC

638 UNITED ST

KEY WEST, FL 33040

Phone: (804)402-6977
Bad Address Ind: N

 Bad Address Ind:
 N

 State:
 FL

 Zip:
 33040, 4604

 Score:
 9

 Score Effective Date:
 08-MAR-01

 Related Party ID:
 72418

Primary RP Role: ACCOUNT OWNER
RP Begin Date: 02/16/2016
RP Zip: Not reported
RP Extension: Not reported

Discharge Cleanup Summary:

Discharge Date: 01/11/2006
PCT Discharge Combined: Not reported

Cleanup Required: R - CLEANUP REQUIRED

Discharge Cleanup Status: ANTD - APPROVED - NO TASK LEVEL DATA

Disch Cleanup Status Date: 04/06/2012 Cleanup Work Status: INACTIVE

Information Source: D - DISCHARGE NOTIFICATION

Other Source Description:

Eligibility Indicator:

Site Manager:

Site Mgr End Date:

Not reported

Not reported

Not reported

Tank Office:

EDR ID Number

Financial Assurance

Direction Distance

Elevation Site Database(s) EPA ID Number

DION C STORES LLC#205 (Continued)

U001362469

EDR ID Number

Discharge Date: 11/23/2010
PCT Discharge Combined: Not reported

Cleanup Required: R - CLEANUP REQUIRED
Discharge Cleanup Status: SA - SA ONGOING
Disch Cleanup Status Date: 11/09/2011

Cleanup Work Status: INACTIVE
Information Source: D - DISCHARGE NOTIFICATION

Other Source Description:

Eligibility Indicator:

Site Manager:

Not reported

Not reported

Not reported

Not reported

Not reported

Tank Office:

Discharge Date: 12/02/1993
PCT Discharge Combined: Not reported

Cleanup Required: R - CLEANUP REQUIRED

Discharge Cleanup Status: PNTD - PARTIAL ELIGIBILITY - NO TASK LEVEL DATA

Disch Cleanup Status Date: 05/02/2006 Cleanup Work Status: INACTIVE

Information Source: D - DISCHARGE NOTIFICATION

Other Source Description:

Eligibility Indicator:

Site Manager:

Site Mgr End Date:

Not reported

E - ELIGIBLE

ROBERTS_M

10/16/2013

Tank Office: PCTM1 - PETROLEUM CLEANUP TEAM 1

Petroleum Cleanup Program Eligibility:

Facility ID: 8511705
Discharge Date: 02-DEC-93
Pct Discharge Combined With: Not reported

Cleanup Required: R - CLEANUP REQUIRED

Discharge Cleanup Status: PNTD - PARTIAL ELIGIBILITY - NO TASK LEVEL DATA

Disch Cleanup Status Date: 05/02/2006 Cleanup Work Status: INACTIVE

Information Source: D - DISCHARGE NOTIFICATION

Other Source Description: Not reported Application Received Date: 20-APR-06

Cleanup Program: P - PETROLEUM LIABILITY AND RESTORATION INSURANCE PROGRAM

Eligibility Status: 25-APR-06
Elig Status Date: 25-APR-06
Letter Of Intent Date: Not reported
Redetermined: No

Inspection Date: Not reported
Site Manager: ROBERTS_M
Site Mgr End Date: 10/16/2013

Tank Office: PCTM1 - PETROLEUM CLEANUP TEAM 1

Deductible Amount: 500
Deductible Paid To Date: 0

Co-Pay Amount: Not reported

Co-Pay Paid To Date: 0
Cap Amount: 1200000

Contaminated Media:

Discharge Date: 12/02/1993
Pct Discharge Combined With: Not reported

Cleanup Required: R - CLEANUP REQUIRED

Discharge Cleanup Status: PNTD - PARTIAL ELIGIBILITY - NO TASK LEVEL DATA

Disch Cleanup Status Date: 05/02/2006
Cleanup Work Status: INACTIVE

Direction Distance Elevation

ance EDR ID Number
vation Site Database(s) EPA ID Number

DION C STORES LLC#205 (Continued)

U001362469

Information Source: D - DISCHARGE NOTIFICATION

Other Source Description:

Elig Indicator:

Site Manager:

Site Mgr End Date:

Not reported

E - ELIGIBLE

ROBERTS_M

10/16/2013

Tank Office: PCTM1 - PETROLEUM CLEANUP TEAM

Contaminated Drinking Wells: 0
Contaminated Monitoring Well: No
Contaminated Soil: Yes
Contaminated Surface Water: No
Contaminated Ground Water: No

Pollutant: B - Unleaded Gas
Pollutant Other Description: Not reported
Gallons Discharged: Not reported

Task Information:

District: SD
Facility ID: 8511705
Facility Status: OPEN

Facility Type: A - Retail Station - County: MONROE

County ID: 44
Cleanup Eligibility Status: E

Source Effective Date: Not reported Discharge Date: 01-11-2006

Cleanup Required: R - CLEANUP REQUIRED

Discharge Cleanup Status: ANTD - APPROVED - NO TASK LEVEL DATA

Disch Cleanup Status Date: 04-06-2012

SRC Action Type:

SRC Submit Date: Not reported SRC Review Date: Not reported

SRC Completion Status:

SRC Issue Date:

SRC Comment:

Cleanup Work Status:

Site Mgr:

Not reported

INACTIVE

Not reported

Not reported

Not reported

Not reported

Tank Office:

SA Funding Eligibility Type:

SR Task ID: Not reported

SR Cleanup Responsible:

SR Funding Eligibility Type: -

SR Actual Cost: Not reported SR Completion Date: Not reported SR Payment Date: Not reported SR Oral Date: Not reported Not reported SR Written Date: SR Soil Removal: Not reported SR Free Product Removal: Not reported Not reported SR Soil Tonnage Removed: SR Soil Treatment: Not reported SR Other Treatment: Not reported Not reported SR Alternate Proc Received Date: SR Alternate Procedure Status: Not reported SR Alternate Procedure Status Date: Not reported SR Alternate Procedure Comments: Not reported SA Task ID: Not reported SA Cleanup Responsible:

Direction Distance Elevation

Site Database(s) EPA ID Number

DION C STORES LLC#205 (Continued)

U001362469

EDR ID Number

SA Actual Cost: Not reported SA Completion Date: Not reported SA Payment Date: Not reported RAP Task ID: Not reported

RAP Cleanup Responsible ID: - RAP Funding Eligibility Type: -

RAP Actual Cost:

RAP Completion Date:

RAP Payment Date:

RAP Last Order Approved:

RATask ID:

Not reported

Not reported

Not reported

Not reported

Not reported

RA Cleanup Responsible: RA Funding Eligibility Type: -

RA Years to Complete:

RA Actual Cost:

District:

Facility ID:

Not reported

Not reported

Not reported

Not reported

Not reported

Not reported

OPEN

Facility Type: A - Retail Station - County: MONROE

County: MC
County ID: 44
Cleanup Eligibility Status: E

Source Effective Date: Not reported Discharge Date: 11-23-2010

Cleanup Required: R - CLEANUP REQUIRED Discharge Cleanup Status: SA - SA ONGOING

Disch Cleanup Status Date: 11-09-2011

SRC Action Type:

SRC Submit Date: Not reported SRC Review Date: Not reported

SRC Completion Status:

SRC Issue Date:

SRC Comment:

Cleanup Work Status:

Site Mgr:

Not reported

INACTIVE

Not reported

Not reported

Not reported

Not reported

Tank Office:

SR Task ID: Not reported

SR Cleanup Responsible: SR Funding Eligibility Type: -

SA Funding Eligibility Type:

SR Actual Cost: Not reported SR Completion Date: Not reported SR Payment Date: Not reported SR Oral Date: Not reported Not reported SR Written Date: SR Soil Removal: Not reported SR Free Product Removal: Not reported SR Soil Tonnage Removed: Not reported SR Soil Treatment: Not reported SR Other Treatment: Not reported SR Alternate Proc Received Date: Not reported SR Alternate Procedure Status: Not reported SR Alternate Procedure Status Date: Not reported SR Alternate Procedure Comments: Not reported SA Task ID: 88156 SA Cleanup Responsible:

Direction Distance Elevation

tion Site Database(s) EPA ID Number

DION C STORES LLC#205 (Continued)

U001362469

EDR ID Number

SA Actual Cost: Not reported SA Completion Date: Not reported SA Payment Date: Not reported RAP Task ID: Not reported

RAP Cleanup Responsible ID: - RAP Funding Eligibility Type: -

RAP Actual Cost:

RAP Completion Date:

RAP Payment Date:

RAP Last Order Approved:

RA Task ID:

Not reported

Not reported

Not reported

Not reported

RA Cleanup Responsible: RA Funding Eligibility Type: -

RA Years to Complete: Not reported
RA Actual Cost: Not reported
District: SD
Facility ID: 8511705
Facility Status: OPEN

Facility Type: A - Retail Station - County: MONROE

County: MC
County ID: 44
Cleanup Eligibility Status: E

Source Effective Date: Not reported Discharge Date: 12-02-1993

Cleanup Required: R - CLEANUP REQUIRED

Discharge Cleanup Status: PNTD - PARTIAL ELIGIBILITY - NO TASK LEVEL DATA

Disch Cleanup Status Date: 05-02-2006

SRC Action Type:

SRC Submit Date: Not reported SRC Review Date: Not reported

SRC Completion Status:

SRC Issue Date:

SRC Comment:

Cleanup Work Status:

Site Mgr:

Site Mgr End Date:

Tank Office:

SR Task ID:

Not reported

INACTIVE

ROBERTS_M

10-16-2013

PCTM1 - Team 1

Not reported

SR Cleanup Responsible: - SR Funding Eligibility Type: -

SR Actual Cost: Not reported SR Completion Date: Not reported SR Payment Date: Not reported SR Oral Date: Not reported Not reported SR Written Date: SR Soil Removal: Not reported SR Free Product Removal: Not reported SR Soil Tonnage Removed: Not reported SR Soil Treatment: Not reported SR Other Treatment: Not reported SR Alternate Proc Received Date: Not reported SR Alternate Procedure Status: Not reported SR Alternate Procedure Status Date: Not reported SR Alternate Procedure Comments: Not reported SA Task ID: Not reported

SA Cleanup Responsible: SA Funding Eligibility Type: -

Direction Distance Elevation

tance EDR ID Number vation Site Database(s) EPA ID Number

DION C STORES LLC#205 (Continued)

U001362469

SA Actual Cost:

SA Completion Date:

SA Payment Date:

RAP Task ID:

Not reported

Not reported

Not reported

RAP Cleanup Responsible ID: - RAP Funding Eligibility Type: -

RAP Actual Cost:

RAP Completion Date:

RAP Payment Date:

RAP Last Order Approved:

RA Task ID:

Not reported

Not reported

Not reported

Not reported

RA Cleanup Responsible: RA Funding Eligibility Type: -

RA Years to Complete: Not reported RA Actual Cost: Not reported

Click here for Florida Oculus:

UST:

Facility Id: 8511705
Facility Status: OPEN
Type Description: Retail Station
Facility Phone: (305) 296-2000
Region: STATE

Positioning Method: AGPS

Lat/Long (dms): 24 33 43 / 81 45 46

Owner:

Owner Id: 72418

Owner Name: DION FUELS LLC
Owner Address: 638 UNITED ST
Owner Address 2: Not reported

Owner City,St,Zip: KEY WEST, FL 33040

Owner Contact: JOHN CARY Owner Phone: (804) 402-6977

Tank Info:

Tank ld:

Status: Removed
Status Date: 31-DEC-1993
Install Date: 01-JUL-1981
Substance: Unleaded gas
Content Description: Unleaded Gas

Gallons: 6000 Vessel Indicator: TANK

Tank Location: UNDERGROUND

DEP Contractor: C

Tank ld: 2

Status: Removed
Status Date: 01-JAN-2006
Install Date: 01-JUL-1981
Substance: Unleaded gas
Content Description: Unleaded Gas

Gallons: 8000 Vessel Indicator: TANK

Tank Location: UNDERGROUND

Direction Distance Elevation

ation Site Database(s) EPA ID Number

DION C STORES LLC#205 (Continued)

U001362469

EDR ID Number

DEP Contractor:

Tank Id: 3

Status: Removed
Status Date: 01-JAN-2006
Install Date: 01-JUL-1981
Substance: Unleaded gas
Content Description: Unleaded Gas

С

Gallons: 8000 Vessel Indicator: TANK

Tank Location: UNDERGROUND

DEP Contractor: C

Tank ld: 4

Status: Removed
Status Date: 01-JAN-2006
Install Date: 01-DEC-1993
Substance: Unleaded gas
Content Description: Unleaded Gas
Gallons: 8000

Vessel Indicator: TANK

Tank Location: UNDERGROUND

DEP Contractor: C

Tank ld: 5

Status: In service
Status Date: 01-MAR-2006
Install Date: 01-MAR-2006
Substance: Unleaded gas
Content Description: Unleaded Gas
Gallons: 10000

Vessel Indicator: TANK

Tank Location: UNDERGROUND

DEP Contractor: C

Construction:

Tank ld:

Construction Category: Primary Construction
Construction Description: Fiberglass clad steel

Tank Id:

Construction Category: Overfill/Spill
Construction Description: Ball check valve

Tank ld:

Construction Category: Overfill/Spill

Construction Description: Spill containment bucket

Tank ld: 5

Construction Category: Overfill/Spill Construction Description: Flow shut-Off

Tank ld:

Construction Category: Overfill/Spill Construction Description: Tight fill

Tank ld:

Construction Category: Overfill/Spill

Direction Distance Elevation

EDR ID Number Site Database(s) **EPA ID Number**

DION C STORES LLC#205 (Continued)

Construction Description: Level gauges/alarms

Tank Id:

Construction Category: Secondary Containment Construction Description: Double wall - tank jacket

Monitoring:

Tank ID:

Monitoring Description: Automatic tank gauging - USTs 5

Tank ID:

Monitoring Description: Electronic line leak detector

Monitoring Description: Monitor dbl wall tank space

Tank ID:

Monitoring Description: Continuous electronic sensing

5 Tank ID:

Monitoring Description: Electronic monitor pipe sumps

Piping:

Tank ID: 5

Secondary Containment Piping Category:

Piping Description: Double wall

Tank ID: 5

Piping Category: Miscellaneous Attributes Piping Description: Pressurized piping system

Tank ID:

Piping Category: Miscellaneous Attributes Piping Description: Dispenser liners

Tank ID:

Primary Construction Piping Category:

Piping Description: **Fiberglass**

Tank Id: 6

Status: In service 01-MAR-2006 Status Date: 01-MAR-2006 Install Date: Substance: Unleaded gas Content Description: Unleaded Gas 10000 Gallons: Vessel Indicator: **TANK**

Tank Location: **UNDERGROUND**

DEP Contractor: С

Construction:

Tank Id:

Construction Category: **Primary Construction** Construction Description: Fiberglass clad steel

Tank Id: 6 U001362469

Direction Distance Elevation

Site Database(s) EPA ID Number

DION C STORES LLC#205 (Continued)

EDR ID Number

U001362469

Construction Category: Overfill/Spill Construction Description: Ball check valve

Tank ld:

Construction Category: Overfill/Spill

Construction Description: Spill containment bucket

Tank ld: 6

Construction Category: Overfill/Spill Construction Description: Flow shut-Off

Tank ld:

Construction Category: Overfill/Spill Construction Description: Tight fill

Tank Id:

Construction Category: Overfill/Spill

Construction Description: Level gauges/alarms

Tank ld: 6

Construction Category: Secondary Containment Construction Description: Double wall - tank jacket

Monitoring:

Tank ID:

Monitoring Description: Electronic monitor pipe sumps

Tank ID:

Monitoring Description: Automatic tank gauging - USTs

Tank ID:

Monitoring Description: Electronic line leak detector

Tank ID:

Monitoring Description: Monitor dbl wall tank space

Tank ID:

Monitoring Description: Continuous electronic sensing

Piping:

Tank ID:

Piping Category: Miscellaneous Attributes

Piping Description: Dispenser liners

Tank ID:

Piping Category: Primary Construction

Piping Description: Fiberglass

Tank ID:

Piping Category: Secondary Containment

Piping Description: Double wall

Tank ID: 6

Piping Category: Miscellaneous Attributes
Piping Description: Pressurized piping system

Direction Distance Elevation

Site Database(s) EPA ID Number

DION C STORES LLC#205 (Continued)

Tank ld:

Status: In service
Status Date: 01-MAR-2006
Install Date: 01-MAR-2006
Substance: Vehicular diesel
Content Description: Vehicular Diesel

Gallons: 5000 Vessel Indicator: TANK

Tank Location: UNDERGROUND

DEP Contractor: C

Construction:

Tank ld:

Construction Category: Primary Construction
Construction Description: Fiberglass clad steel

Tank ld:

Construction Category: Overfill/Spill
Construction Description: Ball check valve

Tank Id:

Construction Category: Overfill/Spill

Construction Description: Spill containment bucket

Tank ld:

Construction Category: Overfill/Spill Construction Description: Flow shut-Off

Tank ld: 7

Construction Category: Overfill/Spill Construction Description: Tight fill

Tank Id:

Construction Category: Overfill/Spill
Construction Description: Level gauges/alarms

Tank ld: 7

Construction Category: Secondary Containment Construction Description: Double wall - tank jacket

Monitoring:

Tank ID:

Monitoring Description: Automatic tank gauging - USTs

Tank ID:

Monitoring Description: Electronic line leak detector

Tank ID:

Monitoring Description: Monitor dbl wall tank space

Tank ID: 7

Monitoring Description: Continuous electronic sensing

Tank ID:

Monitoring Description: Electronic monitor pipe sumps

EDR ID Number

U001362469

Direction Distance

Elevation Site Database(s) **EPA ID Number**

DION C STORES LLC#205 (Continued)

U001362469

EDR ID Number

Piping:

Tank ID:

Piping Category: **Primary Construction**

Piping Description: **Fiberglass**

Tank ID:

Piping Category: Miscellaneous Attributes Piping Description: Pressurized piping system

Tank ID:

Piping Category: Miscellaneous Attributes

Piping Description: Dispenser liners

Tank ID:

Piping Category: Secondary Containment

Piping Description: Double wall

Click here for Florida Oculus:

CLEANUP SITES:

DEP Cleanup Site Key: 55854384

Source Database Name: Storage Tank Contamination Monitoring

8511705 Source Database Id: CPAC Program Area Id: ΤK CLLC Cleanup Category Key: **PETRO PENDING** RSC2 Remediation Status Key: Data Load Date: 10/16/2018 OC3 Office Id: SD Physical Address Line 2: Not reported

OIC Object Of Interest Id: **FACIL** PC2 Proximity Id: **APPRX**

Calc Coordinates Accuracy Level Id: 4

CMC2 Coordinate Method Id: Digital Aerial Photography With Ground Control

DC4 Datum Id: High Accuracy Reference Network

VSC1 Verification Status: **REVIEWED** TREBESCH_CL44 Collect Username: Collect Date: 02/04/2004

COUNTY HEALTH DEPARTMENT Collect Affiliation:

Map Source: 1999 doqs Map Source Scale: 1627 Interpolation Scale: Not reported Verifier Username: TREBESCH_CL44

Verifier Affiliation: COUNTY HEALTH DEPARTMENT

Verification Date: 02/04/2004

Verified Coordinate Method Id: Digital Aerial Photography With Ground Control

STCM Source Database Name Code: CMC2 Coordinate Method ID Code: DPHO DC4 Datum ID Code: **HARN** Verified Coordinate Method ID Code: DPHO Comments: Not reported

Latitude/Longitude (deg/min/sec): 24 33 42.5738 / 81 45 45.8737

DWM CONTAM:

8511705 Program Site Id:

Direction Distance

Elevation Site Database(s) EPA ID Number

DION C STORES LLC#205 (Continued)

U001362469

EDR ID Number

Lat DD: 24 Lat MM: 33 Lat SS: 42.5738 Long DD: 81 Long MM: 45 Long SS: 45.8737 Office/ District: **PCSD** Program Area: Petroleum Offsite Contamination: Ν

Project Manager: Not reported

Priority Score: 9

Remediation Status: WAITING
Date Known Offsite: Not reported
Datum: HARN
Method: DPHO
Program Eligible: Yes

Ineligible: Not reported

FL Financial Assurance 3:

 Region:
 3

 Facility ID:
 8511705

 Facility Phone:
 (305) 296-2000

Facility Status: OPEN Facility Type: A

Type Description: Retail Station

DEP CO: P

Finaincial Responsibility: INSURANCE Insurance Company: PLUS Effective Date: 23-AUG-1993 Expire Date: 23-AUG-1997 Owner ID: 72418

Onwer Name: DION FUELS LLC
Owner Address: 638 UNITED ST
Owner Address2: Not reported

Owner City,St,Zip: KEY WEST, FL 33040

Contact: JOHN CARY Resp Party Phone: (804) 402-6977

 Region:
 3

 Facility ID:
 8511705

 Facility Phone:
 (305) 296-2000

 Facility Status:
 OPEN

 Facility Type:
 A

Type Description: Retail Station

DEP CO: P

Finaincial Responsibility: INSURANCE

Insurance Company: AMERICAN SAFETY INDEMNITY CO

 Effective Date:
 24-JAN-2013

 Expire Date:
 24-JAN-2015

 Owner ID:
 72418

Onwer Name: DION FUELS LLC
Owner Address: 638 UNITED ST
Owner Address2: Not reported

Owner City,St,Zip: KEY WEST, FL 33040

Contact: JOHN CARY Resp Party Phone: (804) 402-6977

Direction Distance

Elevation Site Database(s) EPA ID Number

DION C STORES LLC#205 (Continued)

U001362469

EDR ID Number

 Region:
 3

 Facility ID:
 8511705

 Facility Phone:
 (305) 296-2000

 Facility Status:
 OPEN

Facility Status: OPE Facility Type: A

Type Description: Retail Station

DEP CO: P

Finaincial Responsibility: INSURANCE
Insurance Company: ZURICH-AMERICAN
Effective Date: 24-JAN-2010
Expire Date: 24-JAN-2011
Owner ID: 72418

Onwer Name: DION FUELS LLC
Owner Address: 638 UNITED ST
Owner Address2: Not reported

Owner City,St,Zip: KEY WEST, FL 33040

Contact: JOHN CARY Resp Party Phone: (804) 402-6977

 Region:
 3

 Facility ID:
 8511705

 Facility Phone:
 (305) 296-2000

 Facility Status:
 OPEN

Facility Type: A
Type Description: Retail Station

DEP CO: P
Finaincial Responsibility: INSURANCE
Insurance Company: ZURICH-AMERICAN
Effective Date: 24-JAN-2011
Expire Date: 24-JAN-2012
Owner ID: 72418

Onwer Name: DION FUELS LLC
Owner Address: 638 UNITED ST
Owner Address2: Not reported

Owner City, St, Zip: KEY WEST, FL 33040

Contact: JOHN CARY Resp Party Phone: (804) 402-6977

 Region:
 3

 Facility ID:
 8511705

 Facility Phone:
 (305) 296-2000

 Facility Status:
 OPEN

Facility Type: A

Type Description: Retail Station DEP CO: P

Finaincial Responsibility: INSURANCE

Insurance Company: CRUM & FORSTER INDEMNITY

Effective Date: 24-JAN-2015 Expire Date: 24-JAN-2017 Owner ID: 72418

Onwer Name: DION FUELS LLC
Owner Address: 638 UNITED ST
Owner Address2: Not reported

Owner City,St,Zip: KEY WEST, FL 33040

Contact: JOHN CARY Resp Party Phone: (804) 402-6977

Direction Distance

Elevation Site Database(s) EPA ID Number

DION C STORES LLC#205 (Continued)

U001362469

EDR ID Number

 Region:
 3

 Facility ID:
 8511705

 Facility Phone:
 (305) 296-2000

 Facility Status:
 OPEN

Facility Type: A

Type Description: Retail Station

DEP CO: P

Finaincial Responsibility: INSURANCE
Insurance Company: FPLIPA
Effective Date: 01-APR-1991
Expire Date: 31-AUG-1993
Owner ID: 72418

Onwer Name: DION FUELS LLC
Owner Address: 638 UNITED ST
Owner Address2: Not reported

Owner City,St,Zip: KEY WEST, FL 33040

Contact: JOHN CARY Resp Party Phone: (804) 402-6977

 Region:
 3

 Facility ID:
 8511705

 Facility Phone:
 (305) 296-2000

 Facility Status:
 OPEN

Facility Type: A
Type Description: Retail Station
DEP CO: P

Finaincial Responsibility: INSURANCE
Insurance Company: ZURICH-AMERICAN
Effective Date: 24-JAN-2007
Expire Date: 24-JAN-2008
Owner ID: 72418

Onwer Name: DION FUELS LLC
Owner Address: 638 UNITED ST
Owner Address2: Not reported

Owner City,St,Zip: KEY WEST, FL 33040

Contact: JOHN CARY Resp Party Phone: (804) 402-6977

STATE

8842365

19 CIRCLE K #2708815 WSW 3032 N ROOSEVELT BLVD 1/4-1/2 KEY WEST, FL 33040 0.468 mi.

UST DWM CONTAM Financial Assurance

LUST

U001362775

N/A

Relative: LUST:
Higher Region:
Actual: Facility ld:

2472 ft.

1 ft.

Facility Status: OPEN
Facility Type: A - Retail Station
Facility Phone: (919)774-6700

Facility Phone: (919)774-6700
Facility Cleanup Rank: 11086
District: South District

Lat/Long (dms): 24 34 2.8278 / 81 46 8.9095

 Section:
 033

 Township:
 67S

 Range:
 25E

 Feature:
 Not reported

 Method:
 AGPS

Direction Distance

Elevation Site Database(s) **EPA ID Number**

CIRCLE K #2708815 (Continued)

U001362775

EDR ID Number

Datum: 0 10 Score: Score Effective Date:

01/06/2009

Score When Ranked: 9

GRAHAM BIGGS Operator: Name Update: 01/21/2016 Address Update: 08/29/2006

Petroleum Cleanup PCT Facility Score:

Facility Cleanup Status: ONGO - ONGOING Contact: **GRAHAM BIGGS** Contact Company: CIRCLE K STORES INC Contact Address: 1100 SITUS CT Contact City/State/Zip: RALEIGH, NC 27606

Phone: (919)774-6700

Bad Address Ind: Ν State: FL

33040, 4016 Zip:

Score: Score Effective Date: 06-JAN-09 Related Party ID: 4045

Primary RP Role: ACCOUNT OWNER

RP Begin Date: 05/20/1994 RP Zip: 4295 RP Extension: 6326

Discharge Cleanup Summary:

Discharge Date: 10/19/1994 PCT Discharge Combined: Not reported

R - CLEANUP REQUIRED Cleanup Required: Discharge Cleanup Status: SA - SA ONGOING

Disch Cleanup Status Date: 06/03/2004 Cleanup Work Status: **INACTIVE**

Information Source: D - DISCHARGE NOTIFICATION

Other Source Description: Not reported Eligibility Indicator: I - INELIGIBLE Site Manager: Not reported Site Mgr End Date: Not reported

Tank Office:

Discharge Date: 11/08/1988 PCT Discharge Combined: Not reported

Cleanup Required: R - CLEANUP REQUIRED RA - RA ONGOING Discharge Cleanup Status:

Disch Cleanup Status Date: 06/15/2018 Cleanup Work Status: **ACTIVE** Information Source: E - EDI Other Source Description: Not reported E - ELIGIBLE Eligibility Indicator: Site Manager: TARVER_D Site Mgr End Date: Not reported

Tank Office: PCTM5 - PETROLEUM CLEANUP TEAM 5

Petroleum Cleanup Program Eligibility:

Facility ID: 8842365 Discharge Date: 08-NOV-88 Pct Discharge Combined With: Not reported

Cleanup Required: R - CLEANUP REQUIRED Discharge Cleanup Status: RA - RA ONGOING

Direction Distance

Elevation Site Database(s) EPA ID Number

CIRCLE K #2708815 (Continued)

U001362775

EDR ID Number

Disch Cleanup Status Date: 06/15/2018
Cleanup Work Status: ACTIVE
Information Source: E - EDI
Other Source Description: Not reported
Application Received Date: 30-DEC-88

Cleanup Program: E - EARLY DETECTION INCENTIVE

Eligibility Status: 09-MAR-90
Elig Status Date: 09-MAR-90
Letter Of Intent Date: 07/31/1995
Redetermined: No
Inspection Date: 02/14/1990
Site Manager: TARVER_D
Site Mgr End Date: Not reported

Tank Office: PCTM5 - PETROLEUM CLEANUP TEAM 5

Deductible Amount: Not reported

Deductible Paid To Date: 0

Co-Pay Amount: Not reported

Co-Pay Paid To Date: 0

Cap Amount: Not reported

Contaminated Media:

Discharge Date: 11/08/1988
Pct Discharge Combined With: Not reported

Cleanup Required: R - CLEANUP REQUIRED Discharge Cleanup Status: RA - RA ONGOING

Disch Cleanup Status Date: 06/15/2018
Cleanup Work Status: ACTIVE
Information Source: E - EDI
Other Source Description: Not reported
Elig Indicator: E - ELIGIBLE
Site Manager: TARVER_D
Site Mgr End Date: Not reported

Tank Office: PCTM5 - PETROLEUM CLEANUP TEAM

Contaminated Drinking Wells: 0
Contaminated Monitoring Well: Yes
Contaminated Soil: No
Contaminated Surface Water: No
Contaminated Ground Water: No

Pollutant: A - Leaded Gas
Pollutant Other Description: Not reported
Gallons Discharged: Not reported
Discharge Date: 11/08/1988
Pct Discharge Combined With: Not reported

Cleanup Required: R - CLEANUP REQUIRED Discharge Cleanup Status: RA - RA ONGOING

Disch Cleanup Status Date: 06/15/2018
Cleanup Work Status: ACTIVE
Information Source: E - EDI
Other Source Description: Not reported
Elig Indicator: E - ELIGIBLE
Site Manager: TARVER_D
Site Mgr End Date: Not reported

Tank Office: PCTM5 - PETROLEUM CLEANUP TEAM

Contaminated Drinking Wells: 0
Contaminated Monitoring Well: Yes
Contaminated Soil: No
Contaminated Surface Water: No
Contaminated Ground Water: No

MAP FINDINGS Map ID Direction

Distance

EDR ID Number Elevation Site Database(s) **EPA ID Number**

CIRCLE K #2708815 (Continued)

U001362775

Pollutant: B - Unleaded Gas Pollutant Other Description: Not reported Gallons Discharged: Not reported

Task Information:

District: SD Facility ID: 8842365 **OPEN** Facility Status:

A - Retail Station -Facility Type: County: MONROE

County ID: 44 Cleanup Eligibility Status:

Source Effective Date: Not reported 10-19-1994 Discharge Date:

R - CLEANUP REQUIRED Cleanup Required: Discharge Cleanup Status: SA - SA ONGOING

Disch Cleanup Status Date: 06-03-2004

SRC Action Type:

SRC Submit Date: Not reported SRC Review Date: Not reported

SRC Completion Status:

SRC Issue Date: Not reported SRC Comment: Not reported Cleanup Work Status: INACTIVE Site Mgr: Not reported Site Mgr End Date: Not reported

Tank Office:

SR Task ID: Not reported

SR Cleanup Responsible: SR Funding Eligibility Type:

SR Actual Cost: Not reported SR Completion Date: Not reported SR Payment Date: Not reported SR Oral Date: Not reported SR Written Date: Not reported Not reported SR Soil Removal: SR Free Product Removal: Not reported SR Soil Tonnage Removed: Not reported SR Soil Treatment: Not reported SR Other Treatment: Not reported Not reported SR Alternate Proc Received Date: SR Alternate Procedure Status: Not reported SR Alternate Procedure Status Date: Not reported SR Alternate Procedure Comments: Not reported SA Task ID: 89175 SA Cleanup Responsible:

SA Funding Eligibility Type: SA Actual Cost:

Not reported SA Completion Date: Not reported SA Payment Date: Not reported **RAP Task ID:** Not reported

RAP Cleanup Responsible ID: RAP Funding Eligibility Type:

RAP Actual Cost: Not reported RAP Completion Date: Not reported **RAP Payment Date:** Not reported RAP Last Order Approved: Not reported RA Task ID: Not reported

Direction Distance

EDR ID Number Elevation Site Database(s) **EPA ID Number**

CIRCLE K #2708815 (Continued)

U001362775

RA Cleanup Responsible: RA Funding Eligibility Type:

RA Years to Complete: Not reported **RA Actual Cost:** Not reported District: SD Facility ID: 8842365 Facility Status: **OPEN**

A - Retail Station -Facility Type: **MONROE** County:

County ID: 44 Е Cleanup Eligibility Status:

Source Effective Date: Not reported 11-08-1988 Discharge Date:

Cleanup Required: R - CLEANUP REQUIRED Discharge Cleanup Status: RA - RA ONGOING

Disch Cleanup Status Date: 06-15-2018

SRC Action Type:

SRC Submit Date: Not reported SRC Review Date: Not reported

SRC Completion Status:

SRC Issue Date: Not reported SRC Comment: Not reported Cleanup Work Status: ACTIVE Site Mgr: TARVER_D Site Mgr End Date: Not reported PCTM5 - Team 5 Tank Office:

SR Task ID: 44135

SR Cleanup Responsible: **RP - RESPONSIBLE PARTY**

SR Funding Eligibility Type:

SR Actual Cost: Not reported SR Completion Date: Not reported SR Payment Date: Not reported SR Oral Date: Not reported SR Written Date: Not reported Not reported SR Soil Removal: Not reported SR Free Product Removal: Not reported SR Soil Tonnage Removed: SR Soil Treatment: Not reported SR Other Treatment: Not reported SR Alternate Proc Received Date: Not reported SR Alternate Procedure Status: Not reported SR Alternate Procedure Status Date: Not reported SR Alternate Procedure Comments: Not reported SA Task ID: 44136

RP - RESPONSIBLE PARTY SA Cleanup Responsible:

SA Funding Eligibility Type:

SA Actual Cost: Not reported SA Completion Date: Not reported SA Payment Date: Not reported RAP Task ID: 44137

RP - RESPONSIBLE PARTY RAP Cleanup Responsible ID:

RAP Funding Eligibility Type:

RAP Actual Cost: Not reported RAP Completion Date: Not reported **RAP Payment Date:** Not reported RAP Last Order Approved: Not reported RA Task ID: 44138

Direction Distance Elevation

ation Site Database(s) EPA ID Number

CIRCLE K #2708815 (Continued)

U001362775

EDR ID Number

RA Cleanup Responsible: RP - RESPONSIBLE PARTY

RA Funding Eligibility Type:

RA Years to Complete: Not reported RA Actual Cost: Not reported

Click here for Florida Oculus:

UST:

Facility Id: 8842365
Facility Status: OPEN
Type Description: Retail Station
Facility Phone: (919) 774-6700
Region: STATE
Positioning Method: AGPS

Lat/Long (dms): 24 34 3 / 81 46 9

Owner:

Owner Id: 4045

Owner Name: CIRCLE K STORES INC

Owner Address: 1100 SITUS CT

Owner Address 2: ATTN: STORAGE TANK REGIS STE 100

Owner City, St, Zip: RALEIGH, NC 27606
Owner Contact: GRAHAM BIGGS
Owner Phone: (919) 774-6700

Tank Info:

Tank ld: 1

Status: In service
Status Date: 04-JAN-2018
Install Date: 01-DEC-1988
Substance: Vehicular diesel
Content Description: Vehicular Diesel

Gallons: 10000 Vessel Indicator: TANK

Tank Location: UNDERGROUND

DEP Contractor: P

Construction:

Tank Id:

Construction Category: Primary Construction

Construction Description: Fiberglass

Tank ld:

Construction Category: Overfill/Spill

Construction Description: Spill containment bucket

Tank ld:

Construction Category: Overfill/Spill Construction Description: Tight fill

Tank ld:

Construction Category: Overfill/Spill Construction Description: Flow shut-Off

Monitoring:

Tank ID: 1

Monitoring Description: Mechanical line leak detector

Direction Distance Elevation

nce EDR ID Number ation Site Database(s) EPA ID Number

CIRCLE K #2708815 (Continued)

Tank ID: 1

Monitoring Description: Monitor dbl wall pipe space

Tank ID:

Monitoring Description: Monitor dbl wall tank space

Tank ID:

Monitoring Description: Visual inspect pipe sumps

Tank ID:

Monitoring Description: Visual inspect dispenser liners

Piping:

Tank ID:

Piping Category: Miscellaneous Attributes
Piping Description: Pressurized piping system

Tank ID:

Piping Category: Primary Construction

Piping Description: Fiberglass

Tank ID:

Piping Category: Miscellaneous Attributes
Piping Description: Dispenser liners

Tiping Description. Dispenser line

Tank ID:

Piping Category: Secondary Containment

Piping Description: Double wall

Tank ld:

Status: Closed in place
Status Date: 31-DEC-1988
Install Date: 01-JUL-1983

Substance:

Content Description: Other Non Regulated

Gallons: 3000 Vessel Indicator: TANK

Tank Location: UNDERGROUND

DEP Contractor: F

Tank ld: 2

Status: Temp out of service
Status Date: 04-JAN-2018
Install Date: 01-DEC-1988
Substance: Unleaded gas
Content Description: Unleaded Gas
Gallons: 10000

Vessel Indicator: TANK

Tank Location: UNDERGROUND

DEP Contractor: P

Construction:

Tank Id: 2

Construction Category: Primary Construction

Construction Description: Fiberglass

U001362775

Direction Distance Elevation

nce EDR ID Number ation Site Database(s) EPA ID Number

CIRCLE K #2708815 (Continued)

Tank ld: 2

Construction Category: Overfill/Spill

Construction Description: Spill containment bucket

Tank ld: 2

Construction Category: Overfill/Spill Construction Description: Tight fill

Tank ld:

Construction Category: Overfill/Spill Construction Description: Flow shut-Off

Monitoring:

Tank ID: 2

Monitoring Description: Mechanical line leak detector

Tank ID:

Monitoring Description: Monitor dbl wall tank space

Tank ID:

Monitoring Description: Monitor dbl wall pipe space

Tank ID: 2

Monitoring Description: Visual inspect pipe sumps

Tank ID: 2

Monitoring Description: Visual inspect dispenser liners

Piping:

Tank ID:

Piping Category: Secondary Containment

Piping Description: Double wall

Tank ID: 2

Piping Category: Miscellaneous Attributes
Piping Description: Dispenser liners

Tank ID: 2

Piping Category: Miscellaneous Attributes
Piping Description: Pressurized piping system

Tank ID: 2

Piping Category: Primary Construction

Piping Description: Fiberglass

Tank Id: 3
Status: In service
Status Date: 01-DEC-1988
Install Date: 01-DEC-1988
Substance: Unleaded gas
Content Description: Unleaded Gas
Gallons: 10000

Vessel Indicator: TANK

Tank Location: UNDERGROUND

DEP Contractor: F

U001362775

Direction Distance Elevation

ion Site Database(s) EPA ID Number

CIRCLE K #2708815 (Continued)

U001362775

EDR ID Number

Construction:

Tank ld:

Construction Category: Primary Construction

Construction Description: Fiberglass

Tank ld:

Construction Category: Overfill/Spill

Construction Description: Spill containment bucket

Tank ld:

Construction Category: Overfill/Spill Construction Description: Tight fill

Tank ld:

Construction Category: Overfill/Spill Construction Description: Flow shut-Off

Monitoring:

Tank ID: 3

Monitoring Description: Mechanical line leak detector

Tank ID:

Monitoring Description: Monitor dbl wall tank space

Tank ID:

Monitoring Description: Monitor dbl wall pipe space

Tank ID:

Monitoring Description: Visual inspect pipe sumps

Tank ID: 3

Monitoring Description: Visual inspect dispenser liners

Piping:

Tank ID:

Piping Category: Secondary Containment

Piping Description: Double wall

Tank ID: 3

Piping Category: Miscellaneous Attributes

Piping Description: Dispenser liners

Tank ID:

Piping Category: Primary Construction

Piping Description: Fiberglass

Tank ID: 3

Piping Category: Miscellaneous Attributes
Piping Description: Pressurized piping system

Tank ld: 4

Status: Closed in place
Status Date: 31-DEC-1988
Install Date: Not reported

Substance: Z

Direction Distance

EDR ID Number Elevation Site Database(s) **EPA ID Number**

CIRCLE K #2708815 (Continued)

U001362775

Content Description: Other Non Regulated

3000 Gallons: Vessel Indicator: **TANK**

Tank Location: **UNDERGROUND**

DEP Contractor:

Click here for Florida Oculus:

Tank Info:

Tank Id: 1

Status: In service Status Date: 04-JAN-2018 Install Date: 01-DEC-1988 Substance: Vehicular diesel Content Description: Vehicular Diesel

10000 Gallons: Vessel Indicator: TANK

UNDERGROUND Tank Location:

DEP Contractor:

Construction:

Tank Id:

Primary Construction Construction Category:

Construction Description: Fiberglass

Tank Id:

Construction Category: Overfill/Spill

Construction Description: Spill containment bucket

Tank Id:

Construction Category: Overfill/Spill Construction Description: Tight fill

Tank Id:

Construction Category: Overfill/Spill Construction Description: Flow shut-Off

Monitoring:

Tank ID:

Monitoring Description: Mechanical line leak detector

Tank ID:

Monitoring Description: Monitor dbl wall pipe space

Tank ID:

Monitoring Description: Monitor dbl wall tank space

Tank ID:

Monitoring Description: Visual inspect pipe sumps

Monitoring Description: Visual inspect dispenser liners

Piping:

Tank ID:

Direction Distance

EDR ID Number Elevation Site Database(s) **EPA ID Number**

CIRCLE K #2708815 (Continued)

U001362775

Piping Category: Miscellaneous Attributes Piping Description: Pressurized piping system

Tank ID:

Primary Construction Piping Category:

Piping Description: **Fiberglass**

Tank ID:

Piping Category: Miscellaneous Attributes Piping Description: Dispenser liners

Tank ID:

Secondary Containment Piping Category:

Piping Description: Double wall

Tank Id:

Status: Closed in place Status Date: 31-DEC-1988 01-JUL-1983 Install Date:

Substance: Ζ

Content Description: Other Non Regulated

Gallons: 3000 Vessel Indicator:

TANK

UNDERGROUND Tank Location:

DEP Contractor:

Tank Id:

Status: Temp out of service 04-JAN-2018 Status Date: Install Date: 01-DEC-1988 Substance: Unleaded gas Content Description: Unleaded Gas Gallons: 10000

TANK Vessel Indicator: Tank Location: **UNDERGROUND**

DEP Contractor:

Construction:

Tank Id:

Construction Category: **Primary Construction**

Fiberglass Construction Description:

Tank Id:

Construction Category: Overfill/Spill

Construction Description: Spill containment bucket

Tank Id:

Construction Category: Overfill/Spill Construction Description: Tight fill

Tank Id:

Construction Category: Overfill/Spill Construction Description: Flow shut-Off

Monitoring:

Tank ID: 2

Direction Distance Elevation

EDR ID Number
Site Database(s) EPA ID Number

CIRCLE K #2708815 (Continued)

U001362775

Monitoring Description: Mechanical line leak detector

Tank ID: 2

Monitoring Description: Monitor dbl wall tank space

Tank ID:

Monitoring Description: Monitor dbl wall pipe space

Tank ID: 2

Monitoring Description: Visual inspect pipe sumps

Tank ID: 2

Monitoring Description: Visual inspect dispenser liners

Piping:

Tank ID: 2

Piping Category: Secondary Containment

Piping Description: Double wall

Tank ID: 2

Piping Category: Miscellaneous Attributes
Piping Description: Dispenser liners

Tank ID: 2

Piping Category: Miscellaneous Attributes
Piping Description: Pressurized piping system

Tank ID: 2

Piping Category: Primary Construction

Piping Description: Fiberglass

Tank ld:

Status: In service
Status Date: 01-DEC-1988
Install Date: 01-DEC-1988
Substance: Unleaded gas
Content Description: Unleaded Gas
Gallons: 10000
Vessel Indicator: TANK

Tank Location: UNDERGROUND

DEP Contractor: F

Construction:

Tank ld:

Construction Category: Primary Construction

Construction Description: Fiberglass

Tank Id: 3

Construction Category: Overfill/Spill

Construction Description: Spill containment bucket

Tank Id:

Construction Category: Overfill/Spill Construction Description: Tight fill

Tank ld: 3

Direction Distance Elevation

nce EDR ID Number ation Site Database(s) EPA ID Number

CIRCLE K #2708815 (Continued)

U001362775

Construction Category: Overfill/Spill Construction Description: Flow shut-Off

Monitoring:

Tank ID: 3

Monitoring Description: Mechanical line leak detector

Tank ID:

Monitoring Description: Monitor dbl wall tank space

Tank ID: 3

Monitoring Description: Monitor dbl wall pipe space

Tank ID: 3

Monitoring Description: Visual inspect pipe sumps

Tank ID:

Monitoring Description: Visual inspect dispenser liners

Piping:

Tank ID:

Piping Category: Secondary Containment

Piping Description: Double wall

Tank ID: 3

Piping Category: Miscellaneous Attributes

Piping Description: Dispenser liners

Tank ID: 3

Piping Category: Primary Construction

Piping Description: Fiberglass

Tank ID: 3

Piping Category: Miscellaneous Attributes
Piping Description: Pressurized piping system

Tank ld: 4

Status: Closed in place
Status Date: 31-DEC-1988
Install Date: Not reported

Substance: Z

Content Description: Other Non Regulated

Gallons: 3000

Vessel Indicator: TANK

Tank Location: UNDERGROUND

DEP Contractor: P

Click here for Florida Oculus:

DWM CONTAM:

 Program Site Id:
 8842365

 Lat DD:
 24

 Lat MM:
 34

 Lat SS:
 2.8278

Direction Distance

Elevation Site Database(s) EPA ID Number

CIRCLE K #2708815 (Continued)

U001362775

EDR ID Number

Long DD: 81
Long MM: 46
Long SS: 8.9095
Office/ District: PCTM5
Program Area: Petroleum
Offsite Contamination: U

Project Manager: TARVER_D Priority Score: 10 Remediation Status: **ACTIVE** Date Known Offsite: Not reported **HARN** Datum: DPHO Method: Program Eligible: Yes Ineligible: Yes

FL Financial Assurance 3:

 Region:
 3

 Facility ID:
 8842365

 Facility Phone:
 (919) 774-6700

 Facility Status:
 OPEN

Facility Status: Ol Facility Type: A

Type Description: Retail Station

DEP CO: C

Finaincial Responsibility: INSURANCE Insurance Company: CHUBB Effective Date: 17-DEC-2010 Expire Date: 17-DEC-2011

Owner ID: 4045

Onwer Name: CIRCLE K STORES INC Owner Address: 1100 SITUS CT #100

Owner Address2: ATTN: STORAGE TANK REGIS

Owner City,St,Zip: RALEIGH, NC 27606
Contact: GRAHAM BIGGS
Resp Party Phone: (919) 774-6700

 Region:
 3

 Facility ID:
 8842365

 Facility Phone:
 (919) 774-6700

 Facility Status:
 OPEN

 Facility Type:
 A

Type Description: Retail Station

DEP CO:

Finaincial Responsibility: INSURANCE

Insurance Company: IRONSHORE SPECIALTY INSURANCE CO

 Effective Date:
 01-DEC-2016

 Expire Date:
 01-DEC-2017

 Owner ID:
 4045

Onwer Name: CIRCLE K STORES INC Owner Address: 1100 SITUS CT #100

Owner Address2: ATTN: STORAGE TANK REGIS

Owner City,St,Zip: RALEIGH, NC 27606
Contact: GRAHAM BIGGS
Resp Party Phone: (919) 774-6700

Region: 3 Facility ID: 8842365 Facility Phone: (919) 774-6700

Direction Distance

Elevation Site Database(s) EPA ID Number

CIRCLE K #2708815 (Continued)

U001362775

EDR ID Number

Facility Status: OPEN Facility Type: A

Type Description: Retail Station

DEP CO: C

Finaincial Responsibility: INSURANCE

Insurance Company: AMERICAN INTERNATIONAL SPECIALTY LINES

Effective Date: 17-DEC-2007 Expire Date: 17-DEC-2008 Owner ID: 4045

Onwer Name: CIRCLE K STORES INC Owner Address: 1100 SITUS CT #100

Owner Address2: ATTN: STORAGE TANK REGIS

Owner City,St,Zip: RALEIGH, NC 27606
Contact: GRAHAM BIGGS
Resp Party Phone: (919) 774-6700

Region: 3

Facility ID: 8842365
Facility Phone: (919) 774-6700
Facility Status: OPEN

Facility Type: A

Type Description: Retail Station DEP CO: C
Finaincial Responsibility: INSURANCE

Insurance Company: IRONSHORE SPECIALTY INSURANCE CO

Effective Date: 01-DEC-2014
Expire Date: 01-DEC-2015
Owner ID: 4045

Onwer Name: CIRCLE K STORES INC
Owner Address: 1100 SITUS CT #100

Owner Address2: ATTN: STORAGE TANK REGIS

Owner City,St,Zip: RALEIGH, NC 27606
Contact: GRAHAM BIGGS
Resp Party Phone: (919) 774-6700

Region: 3 Facility ID: 8842365 Facility Phone: (919) 774-6700

Facility Status: OPEN Facility Type: A

Type Description: Retail Station DEP CO: C

Finaincial Responsibility: INSURANCE Insurance Company: CHUBB
Effective Date: 18-DEC-2009
Expire Date: 17-DEC-2010

Owner ID: 4045

Onwer Name: CIRCLE K STORES INC Owner Address: 1100 SITUS CT #100

Owner Address2: ATTN: STORAGE TANK REGIS

Owner City,St,Zip: RALEIGH, NC 27606
Contact: GRAHAM BIGGS
Resp Party Phone: (919) 774-6700

 Region:
 3

 Facility ID:
 8842365

 Facility Phone:
 (919) 774-6700

Direction Distance

Distance Elevation Site EDR ID Number

EDR ID Number

EPA ID Number

CIRCLE K #2708815 (Continued)

U001362775

Facility Status: OPEN Facility Type: A

Type Description: Retail Station

DEP CO: C

Finaincial Responsibility: INSURANCE Insurance Company: CHUBB Effective Date: 01-DEC-2012 Expire Date: 01-DEC-2013

Owner ID: 4045

Onwer Name: CIRCLE K STORES INC
Owner Address: 1100 SITUS CT #100

Owner Address2: ATTN: STORAGE TANK REGIS

Owner City,St,Zip: RALEIGH, NC 27606
Contact: GRAHAM BIGGS
Resp Party Phone: (919) 774-6700

20 HERTZ RENT A CAR LUST U001362455
ENE 3840 N ROOSEVELT BLVD UST N/A
1/4-1/2 KEY WEST, FL 33040 AST
0.469 mi. ASBESTOS

2477 ft. Financial Assurance
TIER 2

Relative: Higher

 Higher
 LUST:

 Actual:
 Region:
 STATE

 1 ft.
 Facility Id:
 8511674

 Facility Status:
 CLOSED

Facility Type: C - Fuel user/Non-retail

Facility Phone: (843)853-1255
Facility Cleanup Rank: Not reported
District: South District

Lat/Long (dms): 24 34 14.9275 / 81 45 14.3736

Section: Not reported Township: Not reported Range: Not reported Feature: Not reported Method: AGPS Datum: 0

Score: Not reported
Score Effective Date: Not reported
Score When Ranked: Not reported
Operator: JOHN GONZALEZ
Name Update: Not reported
Address Update: Not reported

Discharge Cleanup Summary:

Discharge Date: 10/11/1991
PCT Discharge Combined: Not reported

Cleanup Required: R - CLEANUP REQUIRED
Discharge Cleanup Status: NFA - NFA COMPLETE

Disch Cleanup Status Date: 02/01/1993 Cleanup Work Status: 02/01/1993

Information Source: D - DISCHARGE NOTIFICATION

Other Source Description:

Eligibility Indicator:

Site Manager:

Site Mgr End Date:

Not reported

Not reported

Not reported

Tank Office:

Direction Distance Elevation

evation Site Database(s) EPA ID Number

HERTZ RENT A CAR (Continued)

U001362455

EDR ID Number

Task Information:

District: SD
Facility ID: 8511674
Facility Status: CLOSED

Facility Type: C - Fuel user/Non-retail -

County: MONROE
County ID: 44
Cleanup Eligibility Status: I
Source Effective Date: 01-12-1993

Discharge Date: 01-12-1993
01-12-1993
01-12-1993

Cleanup Required: R - CLEANUP REQUIRED Discharge Cleanup Status: NFA - NFA COMPLETE

Disch Cleanup Status Date: 02-01-1993

SRC Action Type: NFA - NO FURTHER ACTION

SRC Submit Date: 12-24-1992 SRC Review Date: 01-12-1993 A - APPROVED SRC Completion Status: SRC Issue Date: 02-01-1993 SRC Comment: Not reported COMPLETED Cleanup Work Status: Site Mgr: Not reported Site Mgr End Date: Not reported

Tank Office:

SR Task ID: Not reported

SR Cleanup Responsible: - SR Funding Eligibility Type: -

SR Actual Cost: Not reported SR Completion Date: Not reported SR Payment Date: Not reported SR Oral Date: Not reported SR Written Date: Not reported Not reported SR Soil Removal: SR Free Product Removal: Not reported Not reported SR Soil Tonnage Removed: Not reported SR Soil Treatment: SR Other Treatment: Not reported SR Alternate Proc Received Date: Not reported SR Alternate Procedure Status: Not reported SR Alternate Procedure Status Date: Not reported SR Alternate Procedure Comments: Not reported SA Task ID: 44238 SA Cleanup Responsible: SA Funding Eligibility Type:

SA Actual Cost:

SA Completion Date:

SA Payment Date:

RAP Task ID:

Not reported

Not reported

Not reported

RAP Cleanup Responsible ID: - RAP Funding Eligibility Type: -

RAP Actual Cost:

RAP Completion Date:

RAP Payment Date:

RAP Last Order Approved:

RATask ID:

Not reported

Not reported

Not reported

44239

RA Cleanup Responsible: RP - RESPONSIBLE PARTY

RA Funding Eligibility Type: - RA Years to Complete: 0

Direction Distance Elevation

n Site Database(s) EPA ID Number

HERTZ RENT A CAR (Continued)

U001362455

EDR ID Number

RA Actual Cost: Not reported

Click here for Florida Oculus:

UST:

Facility Id: 8511674
Facility Status: CLOSED

Type Description: Fuel user/Non-retail Facility Phone: (843) 853-1255
Region: STATE

Positioning Method: AGPS

Lat/Long (dms): 24 34 15 / 81 45 15

Owner:

Owner Id: 72485

Owner Name: JLW KEY WEST 1 LLC
Owner Address: 506 FLEMING ST
Owner Address 2: Not reported

Owner City,St,Zip: KEY WEST, FL 33040
Owner Contact: JOHN GONZALEZ
Owner Phone: (843) 853-1255

Tank Info:

Tank ld:

Status: Removed
Status Date: 30-NOV-1991
Install Date: Not reported
Substance: Unleaded gas
Content Description: Unleaded Gas

Gallons: 4000 Vessel Indicator: TANK

Tank Location: UNDERGROUND

DEP Contractor: P

Tank ld: 2

Status: Removed
Status Date: 30-NOV-1991
Install Date: Not reported
Substance: Unleaded gas
Content Description: Unleaded Gas
Gallons: 4000

Vessel Indicator: TANK

Tank Location: UNDERGROUND

DEP Contractor: P

Tank ld: 3

Status: Removed
Status Date: 30-NOV-1991
Install Date: Not reported
Substance: Unleaded gas
Content Description: Unleaded Gas

Gallons: 4000 Vessel Indicator: TANK

Tank Location: UNDERGROUND

DEP Contractor: P

Tank ld: 4

Direction Distance

Elevation Site Database(s) EPA ID Number

HERTZ RENT A CAR (Continued)

U001362455

EDR ID Number

Status: Removed
Status Date: 30-NOV-1991
Install Date: Not reported

Substance: Unknown/Not reported Content Description: Unknown/Not Reported

Gallons: 4000 Vessel Indicator: TANK

Tank Location: UNDERGROUND

DEP Contractor: F

Tank ld: 6

Status: Removed
Status Date: 03-MAR-2016
Install Date: Not reported
Substance: Waste oil
Content Description: Waste Oil
Gallons: 575
Vessel Indicator: TANK

Tank Location: UNDERGROUND

DEP Contractor: P

Click here for Florida Oculus:

AST:

Facility ID: 8511674 Facility Status: CLOSED

Type Description: Fuel user/Non-retail Facility Phone: (843) 853-1255

DEP Contractor Own: P

Region: STATE Positioning Method: AGPS

Lat/Long (dms): 24 34 15 / 81 45 15

Owner:

Owner Id: 72485

Owner Name: JLW KEY WEST 1 LLC
Owner Address: 506 FLEMING ST
Owner Address 2: Not reported

Owner City,St,Zip: KEY WEST, FL 33040
Owner Contact: JOHN GONZALEZ
Owner Phone: (843) 853-1255

Tank Id: 5

Status: Removed
Status Date: 01-OCT-2011
Install Date: 01-OCT-1992
Substance: Unleaded gas
Content Description: Unleaded Gas

Gallons: 1000

Tank Location: ABOVEGROUND

Click here for Florida Oculus:

Direction
Distance
Elevation

stance EDR ID Number evation Site Database(s) EPA ID Number

HERTZ RENT A CAR (Continued)

U001362455

ASBESTOS:

Facility ID: AS08700438
Notification ID: 86309
Notification Type: COURTESY
Project Type: RENOVATION
Notification Status: REVIEWED

Site Name: WELCOME CENTER

Ordered Demolition?: Not reported
Annual Notification: Not reported
Owner Name: JL WOODE LTD

Contractor Name: COMPLETE PROPERTY SERVICES INC.

Start Date: 01/21/2016
Finish Date: 01/22/2016
Cementitious RACM: Not reported

Cementitious SF: 0

Floor RACM: Not reported

Floor SF: 0

Pipe RACM: Not reported

Pipe SF: 0 CF RACM: 0

Roof RACM: Not reported

Roof SF:

Surface Mat RACM: Not reported

Surface Mat SF:

Waste Disposal Site: ENTERPRISE LF & RECYC (FKA SID LARKIN & SON, INC.)

Waste Disposal Address: 41111 ENTERPRISE ROAD

Waste Disposal City:
Waste Disposal State:
Waste Disposal Zip:
Transporter Name:
DADE CITY
FL
33525
Not reported

Contractor is Transporter: Y
Waste Disp ID: 87895
Waste Disp Source: W

Transporter Address: Not reported Transporter City: Not reported Transporter State: Not reported Transporter Zip: Not reported Date Receive: Not reported Not reported

FL Financial Assurance 3:

Region: 3

Facility ID: 8511674
Facility Phone: (843) 853-1255
Facility Status: CLOSED

Facility Type: C

Type Description: Fuel user/Non-retail

DEP CO:

Finaincial Responsibility: EXEMPT-NON REGULATED

Insurance Company: Not reported Effective Date: Not reported Expire Date: Not reported Owner ID: 72485

Onwer Name: JLW KEY WEST 1 LLC
Owner Address: 506 FLEMING ST
Owner Address2: Not reported

Owner City, St, Zip: KEY WEST, FL 33040

Direction Distance

EDR ID Number Elevation Site Database(s) **EPA ID Number**

HERTZ RENT A CAR (Continued)

U001362455

Contact: JOHN GONZALEZ Resp Party Phone: (843) 853-1255

Region: 8511674 Facility ID: Facility Phone: (843) 853-1255 CLOSED Facility Status: Facility Type: С

Type Description: Fuel user/Non-retail

DEP CO:

Finaincial Responsibility: SELF-INSURANCE - LETTER FROM CHIEF FINANCIAL OFFIC

Not reported Insurance Company: 04-APR-2008 Effective Date: Expire Date: 28-APR-2009 Owner ID: 72485

Onwer Name: JLW KEY WEST 1 LLC 506 FLEMING ST Owner Address: Owner Address2: Not reported

Owner City, St, Zip: KEY WEST, FL 33040 Contact: JOHN GONZALEZ Resp Party Phone: (843) 853-1255

Region: Facility ID: 8511674 Facility Phone: (843) 853-1255 Facility Status: **CLOSED**

Facility Type: С

Type Description: Fuel user/Non-retail

DEP CO:

Finaincial Responsibility: **INSURANCE**

Insurance Company: ACE

Effective Date: 05-APR-2010 **Expire Date:** 05-APR-2011 Owner ID: 72485

JLW KEY WEST 1 LLC Onwer Name: 506 FLEMING ST Owner Address: Owner Address2: Not reported

Owner City, St, Zip: KEY WEST, FL 33040 Contact: JOHN GONZALEZ Resp Party Phone: (843) 853-1255

Region: Facility ID:

8511674 Facility Phone: (843) 853-1255 Facility Status: CLOSED

Facility Type: С

Type Description: Fuel user/Non-retail DEP CO:

Finaincial Responsibility: SURETY BOND Insurance Company: Not reported 05-APR-2009 Effective Date: Expire Date: 05-APR-2010 Owner ID: 72485

Onwer Name: JLW KEY WEST 1 LLC Owner Address: 506 FLEMING ST Owner Address2: Not reported

Owner City, St, Zip: KEY WEST, FL 33040

MAP FINDINGS Map ID

Direction Distance

EDR ID Number Elevation Site Database(s) **EPA ID Number**

HERTZ RENT A CAR (Continued)

U001362455

Contact: JOHN GONZALEZ Resp Party Phone: (843) 853-1255

TIER 2:

2010 Year: Facility Id: Not reported Active Date: Not reported Inactive Date: Not reported Sale Pending: Not reported Original Date: Not reported PLOT Source: Not reported 24.570808 Latitude: Longitude: -81.75 LEPC District: Not reported Not reported Counties: SERC: Not reported Program Level: Not reported PRIME: Not reported SIC Code: Not reported SIC Code 2: Not reported NAICS Code: Not reported Last Modified Date: Not reported Not reported First Submit Date: Data Submitted By: Not reported Company Name: Not reported Comments: Not reported

Chemical Code: 8006619 **GASOLINE** Chemical Name: Chemical State: LIQUID Location Name: **Entire Facility**

Container Code: Α Pressure Code: 1 Temperature Code: 4 Average Quantity: 3 Maximum Quantity: 1000 Days On Site: 183

WICKER'S FIELD DDMS SWF/LF S109689138 FLAGLER BETWEEN KENNEDY AND GLEN ARCHER

1/4-1/2 KEY WEST, FL 33041

0.472 mi. 2491 ft.

21

SSW

Relative: SWF/LF:

Lower Facility ID: 98407 District: SD Actual:

Lat/Long: 24:33:44.73 / 81:45:53.58 Oft.

> Class Type: 910

Classification: DISASTER DEBRIS MANAGEMENT SITE

Class Status: INACTIVE (I) Section: Not reported Township: Not reported Range: Not reported

Responsible Authority Name: Not reported N/A

Map ID MAP FINDINGS Direction

Distance Elevation Site EDR ID Number

Database(s) EPA ID Number

WICKER'S FIELD DDMS (Continued)

S109689138

Responsible Authority Address: Not reported Responsible Authority City, St, Zip: Not reported Responsible Authority Phone: Not reported EMail Address1: Not reported EMail Address2: Not reported Site Supervisor Name: Not reported Not reported Site Supervisor Addr: Site Supervisor City/State/Zip: Not reported Site Supervisor Telephone: Not reported Land Owner Name: Not reported Land Owner Address: Not reported Land Owner City/State/Zip: Not reported Land Owner Telephone: Not reported

Click here for Florida Oculus:

Count: 2 records. ORPHAN SUMMARY

City	EDR ID	Site Name	Site Address	Zip	Database(s)
DRY TORTUGAS KEY WEST		EVERGLADES NATL PK-FT JEFFERSON CUDJOE KEY SANITARY LANDFILL	70 MI W OF KEY WEST IN GULF OF CUOJOE KEY BOULEVARD	33040	LUST, FF TANKS ODI

To maintain currency of the following federal and state databases, EDR contacts the appropriate governmental agency on a monthly or quarterly basis, as required.

Number of Days to Update: Provides confirmation that EDR is reporting records that have been updated within 90 days from the date the government agency made the information available to the public.

STANDARD ENVIRONMENTAL RECORDS

Federal NPL site list

NPL: National Priority List

National Priorities List (Superfund). The NPL is a subset of CERCLIS and identifies over 1,200 sites for priority cleanup under the Superfund Program. NPL sites may encompass relatively large areas. As such, EDR provides polygon coverage for over 1,000 NPL site boundaries produced by EPA's Environmental Photographic Interpretation Center (EPIC) and regional EPA offices.

Date of Government Version: 11/14/2018 Source: EPA
Date Data Arrived at EDR: 11/27/2018 Telephone: N/A

Number of Days to Update: 10 Next Scheduled EDR Contact: 01/14/2019
Data Release Frequency: Quarterly

NPL Site Boundaries

Sources

EPA's Environmental Photographic Interpretation Center (EPIC)

Telephone: 202-564-7333

EPA Region 1 EPA Region 6

Telephone 617-918-1143 Telephone: 214-655-6659

EPA Region 3 EPA Region 7

Telephone 215-814-5418 Telephone: 913-551-7247

EPA Region 4 EPA Region 8

Telephone 404-562-8033 Telephone: 303-312-6774

EPA Region 5 EPA Region 9

Telephone 312-886-6686 Telephone: 415-947-4246

EPA Region 10

Telephone 206-553-8665

Proposed NPL: Proposed National Priority List Sites

A site that has been proposed for listing on the National Priorities List through the issuance of a proposed rule in the Federal Register. EPA then accepts public comments on the site, responds to the comments, and places on the NPL those sites that continue to meet the requirements for listing.

Date of Government Version: 11/14/2018 Source: EPA
Date Data Arrived at EDR: 11/27/2018 Telephone: N/A
Date Made Active in Reports: 12/07/2018 Last EDR Contact: 11/27/2018

Date Made Active in Reports: 12/07/2018 Last EDR Contact: 11/27/2018

Number of Days to Update: 10 Next Scheduled EDR Contact: 0

Next Scheduled EDR Contact: 01/14/2019
Data Release Frequency: Quarterly

NPL LIENS: Federal Superfund Liens

Federal Superfund Liens. Under the authority granted the USEPA by CERCLA of 1980, the USEPA has the authority to file liens against real property in order to recover remedial action expenditures or when the property owner received notification of potential liability. USEPA compiles a listing of filed notices of Superfund Liens.

Date of Government Version: 10/15/1991 Date Data Arrived at EDR: 02/02/1994 Date Made Active in Reports: 03/30/1994

Number of Days to Update: 56

Source: EPA

Telephone: 202-564-4267 Last EDR Contact: 08/15/2011

Next Scheduled EDR Contact: 11/28/2011 Data Release Frequency: No Update Planned

Federal Delisted NPL site list

Delisted NPL: National Priority List Deletions

The National Oil and Hazardous Substances Pollution Contingency Plan (NCP) establishes the criteria that the EPA uses to delete sites from the NPL. In accordance with 40 CFR 300.425.(e), sites may be deleted from the NPL where no further response is appropriate.

Source: EPA

Date of Government Version: 11/14/2018 Date Data Arrived at EDR: 11/27/2018 Date Made Active in Reports: 12/07/2018

Number of Days to Update: 10

Telephone: N/A

Last EDR Contact: 11/27/2018

Next Scheduled EDR Contact: 01/14/2019 Data Release Frequency: Quarterly

Federal CERCLIS list

FEDERAL FACILITY: Federal Facility Site Information listing

A listing of National Priority List (NPL) and Base Realignment and Closure (BRAC) sites found in the Comprehensive Environmental Response, Compensation and Liability Information System (CERCLIS) Database where EPA Federal Facilities Restoration and Reuse Office is involved in cleanup activities.

Date of Government Version: 11/07/2016 Date Data Arrived at EDR: 01/05/2017 Date Made Active in Reports: 04/07/2017

Number of Days to Update: 92

Source: Environmental Protection Agency Telephone: 703-603-8704 Last EDR Contact: 07/06/2018

Next Scheduled EDR Contact: 10/15/2018 Data Release Frequency: Varies

SEMS: Superfund Enterprise Management System

SEMS (Superfund Enterprise Management System) tracks hazardous waste sites, potentially hazardous waste sites, and remedial activities performed in support of EPA's Superfund Program across the United States. The list was formerly know as CERCLIS, renamed to SEMS by the EPA in 2015. The list contains data on potentially hazardous waste sites that have been reported to the USEPA by states, municipalities, private companies and private persons, pursuant to Section 103 of the Comprehensive Environmental Response, Compensation, and Liability Act (CERCLA). This dataset also contains sites which are either proposed to or on the National Priorities List (NPL) and the sites which are in the screening and assessment phase for possible inclusion on the NPL.

Date of Government Version: 11/14/2018 Date Data Arrived at EDR: 11/27/2018 Date Made Active in Reports: 12/07/2018

Number of Days to Update: 10

Source: EPA Telephone: 800-424-9346 Last EDR Contact: 11/27/2018

Next Scheduled EDR Contact: 01/28/2019 Data Release Frequency: Quarterly

Federal CERCLIS NFRAP site list

SEMS-ARCHIVE: Superfund Enterprise Management System Archive

SEMS-ARCHIVE (Superfund Enterprise Management System Archive) tracks sites that have no further interest under the Federal Superfund Program based on available information. The list was formerly known as the CERCLIS-NFRAP, renamed to SEMS ARCHIVE by the EPA in 2015. EPA may perform a minimal level of assessment work at a site while it is archived if site conditions change and/or new information becomes available. Archived sites have been removed and archived from the inventory of SEMS sites. Archived status indicates that, to the best of EPA's knowledge, assessment at a site has been completed and that EPA has determined no further steps will be taken to list the site on the National Priorities List (NPL), unless information indicates this decision was not appropriate or other considerations require a recommendation for listing at a later time. The decision does not necessarily mean that there is no hazard associated with a given site; it only means that based upon available information, the location is not judged to be potential NPL site.

Date of Government Version: 11/14/2018 Date Data Arrived at EDR: 11/28/2018 Date Made Active in Reports: 12/07/2018

Number of Days to Update: 9

Source: EPA

Telephone: 800-424-9346 Last EDR Contact: 11/28/2018

Next Scheduled EDR Contact: 01/28/2019 Data Release Frequency: Quarterly

Federal RCRA CORRACTS facilities list

CORRACTS: Corrective Action Report

CORRACTS identifies hazardous waste handlers with RCRA corrective action activity.

Date of Government Version: 03/01/2018 Date Data Arrived at EDR: 03/28/2018 Date Made Active in Reports: 06/22/2018

Number of Days to Update: 86

Source: EPA

Telephone: 800-424-9346 Last EDR Contact: 12/03/2018

Next Scheduled EDR Contact: 01/07/2019 Data Release Frequency: Quarterly

Federal RCRA non-CORRACTS TSD facilities list

RCRA-TSDF: RCRA - Treatment, Storage and Disposal

RCRAInfo is EPA's comprehensive information system, providing access to data supporting the Resource Conservation and Recovery Act (RCRA) of 1976 and the Hazardous and Solid Waste Amendments (HSWA) of 1984. The database includes selective information on sites which generate, transport, store, treat and/or dispose of hazardous waste as defined by the Resource Conservation and Recovery Act (RCRA). Transporters are individuals or entities that move hazardous waste from the generator offsite to a facility that can recycle, treat, store, or dispose of the waste. TSDFs treat, store, or dispose of the waste.

Date of Government Version: 03/01/2018 Date Data Arrived at EDR: 03/28/2018 Date Made Active in Reports: 06/22/2018

Number of Days to Update: 86

Source: Environmental Protection Agency

Telephone: (404) 562-8651 Last EDR Contact: 12/03/2018

Next Scheduled EDR Contact: 01/07/2019 Data Release Frequency: Quarterly

Federal RCRA generators list

RCRA-LQG: RCRA - Large Quantity Generators

RCRAInfo is EPA's comprehensive information system, providing access to data supporting the Resource Conservation and Recovery Act (RCRA) of 1976 and the Hazardous and Solid Waste Amendments (HSWA) of 1984. The database includes selective information on sites which generate, transport, store, treat and/or dispose of hazardous waste as defined by the Resource Conservation and Recovery Act (RCRA). Large quantity generators (LQGs) generate over 1,000 kilograms (kg) of hazardous waste, or over 1 kg of acutely hazardous waste per month.

Date of Government Version: 03/01/2018 Date Data Arrived at EDR: 03/28/2018 Date Made Active in Reports: 06/22/2018

Number of Days to Update: 86

Source: Environmental Protection Agency

Telephone: (404) 562-8651 Last EDR Contact: 12/03/2018

Next Scheduled EDR Contact: 01/07/2019 Data Release Frequency: Quarterly

RCRA-SQG: RCRA - Small Quantity Generators

RCRAInfo is EPA's comprehensive information system, providing access to data supporting the Resource Conservation and Recovery Act (RCRA) of 1976 and the Hazardous and Solid Waste Amendments (HSWA) of 1984. The database includes selective information on sites which generate, transport, store, treat and/or dispose of hazardous waste as defined by the Resource Conservation and Recovery Act (RCRA). Small quantity generators (SQGs) generate between 100 kg and 1,000 kg of hazardous waste per month.

Date of Government Version: 03/01/2018 Date Data Arrived at EDR: 03/28/2018 Date Made Active in Reports: 06/22/2018

Number of Days to Update: 86

Source: Environmental Protection Agency

Telephone: (404) 562-8651 Last EDR Contact: 12/03/2018

Next Scheduled EDR Contact: 01/07/2019
Data Release Frequency: Quarterly

RCRA-CESQG: RCRA - Conditionally Exempt Small Quantity Generators

RCRAInfo is EPA's comprehensive information system, providing access to data supporting the Resource Conservation and Recovery Act (RCRA) of 1976 and the Hazardous and Solid Waste Amendments (HSWA) of 1984. The database includes selective information on sites which generate, transport, store, treat and/or dispose of hazardous waste as defined by the Resource Conservation and Recovery Act (RCRA). Conditionally exempt small quantity generators (CESQGs) generate less than 100 kg of hazardous waste, or less than 1 kg of acutely hazardous waste per month.

Date of Government Version: 03/01/2018 Date Data Arrived at EDR: 03/28/2018 Date Made Active in Reports: 06/22/2018

Number of Days to Update: 86

Source: Environmental Protection Agency

Telephone: (404) 562-8651 Last EDR Contact: 12/03/2018

Next Scheduled EDR Contact: 01/07/2019 Data Release Frequency: Quarterly

Federal institutional controls / engineering controls registries

LUCIS: Land Use Control Information System

LUCIS contains records of land use control information pertaining to the former Navy Base Realignment and Closure properties.

Date of Government Version: 10/17/2018 Date Data Arrived at EDR: 10/25/2018 Date Made Active in Reports: 12/07/2018

Number of Days to Update: 43

Source: Department of the Navy Telephone: 843-820-7326 Last EDR Contact: 10/15/2018

Next Scheduled EDR Contact: 02/25/2019 Data Release Frequency: Varies

US ENG CONTROLS: Engineering Controls Sites List

A listing of sites with engineering controls in place. Engineering controls include various forms of caps, building foundations, liners, and treatment methods to create pathway elimination for regulated substances to enter environmental media or effect human health.

Date of Government Version: 07/31/2018 Date Data Arrived at EDR: 08/28/2018 Date Made Active in Reports: 09/14/2018

Number of Days to Update: 17

Source: Environmental Protection Agency

Telephone: 703-603-0695 Last EDR Contact: 11/28/2018

Next Scheduled EDR Contact: 03/11/2019 Data Release Frequency: Varies

US INST CONTROL: Sites with Institutional Controls

A listing of sites with institutional controls in place. Institutional controls include administrative measures, such as groundwater use restrictions, construction restrictions, property use restrictions, and post remediation care requirements intended to prevent exposure to contaminants remaining on site. Deed restrictions are generally required as part of the institutional controls.

Date of Government Version: 07/31/2018 Date Data Arrived at EDR: 08/28/2018 Date Made Active in Reports: 09/14/2018

Number of Days to Update: 17

Source: Environmental Protection Agency

Telephone: 703-603-0695 Last EDR Contact: 11/28/2018

Next Scheduled EDR Contact: 03/11/2019 Data Release Frequency: Varies

Federal ERNS list

ERNS: Emergency Response Notification System

Emergency Response Notification System. ERNS records and stores information on reported releases of oil and hazardous substances.

Date of Government Version: 09/24/2018 Date Data Arrived at EDR: 09/25/2018 Date Made Active in Reports: 11/09/2018

Number of Days to Update: 45

Source: National Response Center, United States Coast Guard

Telephone: 202-267-2180 Last EDR Contact: 09/25/2018

Next Scheduled EDR Contact: 01/07/2019 Data Release Frequency: Quarterly

State- and tribal - equivalent CERCLIS

SHWS: Florida's State-Funded Action Sites

State Hazardous Waste Sites. State hazardous waste site records are the states' equivalent to CERCLIS. These sites may or may not already be listed on the federal CERCLIS list. Priority sites planned for cleanup using state funds (state equivalent of Superfund) are identified along with sites where cleanup will be paid for by potentially responsible parties. Available information varies by state.

Date of Government Version: 02/01/2018 Date Data Arrived at EDR: 02/21/2018 Date Made Active in Reports: 04/09/2018

Number of Days to Update: 47

Source: Department of Environmental Protection

Telephone: 850-488-0190 Last EDR Contact: 11/21/2018

Next Scheduled EDR Contact: 03/04/2019 Data Release Frequency: Semi-Annually

State and tribal landfill and/or solid waste disposal site lists

SWF/LF: Solid Waste Facility Database

Solid Waste Facilities/Landfill Sites. SWF/LF type records typically contain an inventory of solid waste disposal facilities or landfills in a particular state. Depending on the state, these may be active or inactive facilities or open dumps that failed to meet RCRA Subtitle D Section 4004 criteria for solid waste landfills or disposal sites.

Date of Government Version: 07/16/2018 Date Data Arrived at EDR: 07/18/2018 Date Made Active in Reports: 08/22/2018

Number of Days to Update: 35

Source: Department of Environmental Protection

Telephone: 850-922-7121 Last EDR Contact: 07/18/2018

Next Scheduled EDR Contact: 10/29/2018
Data Release Frequency: Quarterly

State and tribal leaking storage tank lists

LUST: Petroleum Contamination Detail Report

Leaking Underground Storage Tank Incident Reports. LUST records contain an inventory of reported leaking underground storage tank incidents. Not all states maintain these records, and the information stored varies by state.

Date of Government Version: 10/16/2018 Date Data Arrived at EDR: 10/30/2018 Date Made Active in Reports: 12/05/2018

Number of Days to Update: 36

Source: Department of Environmental Protection

Telephone: 850-245-8839 Last EDR Contact: 10/30/2018

Next Scheduled EDR Contact: 02/11/2019
Data Release Frequency: Quarterly

LAST: Leaking Aboveground Storage Tank Listing

The file for Leaking Aboveground Storage Tanks. Please remember STCM does not track the source of the discharge so the agency provides a list of facilities with an aboveground tank and an open discharge split by facilities with aboveground tanks only and facilities with aboveground and underground tanks.

Date of Government Version: 10/29/2018 Date Data Arrived at EDR: 11/01/2018 Date Made Active in Reports: 12/05/2018

Number of Days to Update: 34

Source: Department of Environmental Protection

Telephone: 850-245-8799 Last EDR Contact: 10/29/2018

Next Scheduled EDR Contact: 02/11/2019

Data Release Frequency: Varies

INDIAN LUST R5: Leaking Underground Storage Tanks on Indian Land

Leaking underground storage tanks located on Indian Land in Michigan, Minnesota and Wisconsin.

Date of Government Version: 04/12/2018 Date Data Arrived at EDR: 05/18/2018 Date Made Active in Reports: 07/20/2018

Number of Days to Update: 63

Source: EPA, Region 5 Telephone: 312-886-7439 Last EDR Contact: 10/26/2018

Next Scheduled EDR Contact: 02/04/2019 Data Release Frequency: Varies

INDIAN LUST R10: Leaking Underground Storage Tanks on Indian Land LUSTs on Indian land in Alaska, Idaho, Oregon and Washington.

Date of Government Version: 04/12/2018 Date Data Arrived at EDR: 05/18/2018 Date Made Active in Reports: 07/20/2018

Number of Days to Update: 63

Source: EPA Region 10 Telephone: 206-553-2857 Last EDR Contact: 10/26/2018

Next Scheduled EDR Contact: 02/04/2019 Data Release Frequency: Varies

INDIAN LUST R9: Leaking Underground Storage Tanks on Indian Land LUSTs on Indian land in Arizona, California, New Mexico and Nevada

Date of Government Version: 04/10/2018 Date Data Arrived at EDR: 05/18/2018 Date Made Active in Reports: 07/20/2018

Number of Days to Update: 63

Source: Environmental Protection Agency Telephone: 415-972-3372 Last EDR Contact: 10/26/2018

Next Scheduled EDR Contact: 02/04/2019 Data Release Frequency: Varies

INDIAN LUST R8: Leaking Underground Storage Tanks on Indian Land

LUSTs on Indian land in Colorado, Montana, North Dakota, South Dakota, Utah and Wyoming.

Date of Government Version: 04/25/2018
Date Data Arrived at EDR: 05/18/2018
Date Made Active in Reports: 07/20/2018

Number of Days to Update: 63

Source: EPA Region 8 Telephone: 303-312-6271 Last EDR Contact: 10/26/2018

Next Scheduled EDR Contact: 02/04/2019 Data Release Frequency: Varies

INDIAN LUST R7: Leaking Underground Storage Tanks on Indian Land LUSTs on Indian land in Iowa, Kansas, and Nebraska

Date of Government Version: 04/24/2018 Date Data Arrived at EDR: 05/18/2018 Date Made Active in Reports: 07/20/2018

Number of Days to Update: 63

Source: EPA Region 7 Telephone: 913-551-7003 Last EDR Contact: 10/26/2018

Next Scheduled EDR Contact: 02/04/2019 Data Release Frequency: Varies

INDIAN LUST R6: Leaking Underground Storage Tanks on Indian Land LUSTs on Indian land in New Mexico and Oklahoma.

Date of Government Version: 04/01/2018 Date Data Arrived at EDR: 05/18/2018 Date Made Active in Reports: 07/20/2018

Number of Days to Update: 63

Source: EPA Region 6 Telephone: 214-665-6597 Last EDR Contact: 10/26/2018

Next Scheduled EDR Contact: 02/04/2019 Data Release Frequency: Varies

INDIAN LUST R4: Leaking Underground Storage Tanks on Indian Land LUSTs on Indian land in Florida, Mississippi and North Carolina.

Date of Government Version: 05/08/2018 Date Data Arrived at EDR: 05/18/2018 Date Made Active in Reports: 07/20/2018

Number of Days to Update: 63

Source: EPA Region 4 Telephone: 404-562-8677 Last EDR Contact: 10/26/2018

Next Scheduled EDR Contact: 02/04/2019 Data Release Frequency: Varies

INDIAN LUST R1: Leaking Underground Storage Tanks on Indian Land
A listing of leaking underground storage tank locations on Indian Land.

Date of Government Version: 04/13/2018 Date Data Arrived at EDR: 05/18/2018 Date Made Active in Reports: 07/20/2018

Number of Days to Update: 63

Source: EPA Region 1 Telephone: 617-918-1313 Last EDR Contact: 10/26/2018

Next Scheduled EDR Contact: 02/04/2019 Data Release Frequency: Varies

State and tribal registered storage tank lists

FF TANKS: Federal Facilities Listing

A listing of federal facilities with storage tanks.

Date of Government Version: 09/25/2018 Date Data Arrived at EDR: 09/27/2018 Date Made Active in Reports: 10/02/2018

Number of Days to Update: 5

Source: Department of Environmental Protection

Telephone: 850-245-8250 Last EDR Contact: 09/24/2018

Next Scheduled EDR Contact: 01/07/2019 Data Release Frequency: Quarterly

FEMA UST: Underground Storage Tank Listing

A listing of all FEMA owned underground storage tanks.

Date of Government Version: 05/15/2017 Date Data Arrived at EDR: 05/30/2017 Date Made Active in Reports: 10/13/2017

Number of Days to Update: 136

Source: FEMA

Telephone: 202-646-5797 Last EDR Contact: 10/10/2018

Next Scheduled EDR Contact: 01/21/2019

Data Release Frequency: Varies

UST: Storage Tank Facility Information

Registered Underground Storage Tanks. UST's are regulated under Subtitle I of the Resource Conservation and Recovery Act (RCRA) and must be registered with the state department responsible for administering the UST program. Available information varies by state program.

Date of Government Version: 10/16/2018 Date Data Arrived at EDR: 10/30/2018 Date Made Active in Reports: 12/05/2018

Number of Days to Update: 36

Source: Department of Environmental Protection

Telephone: 850-245-8839 Last EDR Contact: 10/30/2018

Next Scheduled EDR Contact: 02/11/2019 Data Release Frequency: Quarterly

AST: Storage Tank Facility Information

Registered Aboveground Storage Tanks.

Date of Government Version: 10/16/2018 Date Data Arrived at EDR: 10/30/2018 Date Made Active in Reports: 12/05/2018

Number of Days to Update: 36

Source: Department of Environmental Protection

Telephone: 850-245-8839 Last EDR Contact: 10/30/2018

Next Scheduled EDR Contact: 02/11/2019 Data Release Frequency: Quarterly

INDIAN UST R9: Underground Storage Tanks on Indian Land

The Indian Underground Storage Tank (UST) database provides information about underground storage tanks on Indian land in EPA Region 9 (Arizona, California, Hawaii, Nevada, the Pacific Islands, and Tribal Nations).

Date of Government Version: 04/10/2018 Date Data Arrived at EDR: 05/18/2018 Date Made Active in Reports: 07/20/2018

Number of Days to Update: 63

Source: EPA Region 9 Telephone: 415-972-3368 Last EDR Contact: 10/26/2018

Next Scheduled EDR Contact: 02/04/2019 Data Release Frequency: Varies

INDIAN UST R4: Underground Storage Tanks on Indian Land

The Indian Underground Storage Tank (UST) database provides information about underground storage tanks on Indian land in EPA Region 4 (Alabama, Florida, Georgia, Kentucky, Mississippi, North Carolina, South Carolina, Tennessee and Tribal Nations)

Date of Government Version: 05/08/2018 Date Data Arrived at EDR: 05/18/2018 Date Made Active in Reports: 07/20/2018

Number of Days to Update: 63

Source: EPA Region 4 Telephone: 404-562-9424 Last EDR Contact: 10/26/2018

Next Scheduled EDR Contact: 02/04/2019 Data Release Frequency: Varies

INDIAN UST R6: Underground Storage Tanks on Indian Land

The Indian Underground Storage Tank (UST) database provides information about underground storage tanks on Indian land in EPA Region 6 (Louisiana, Arkansas, Oklahoma, New Mexico, Texas and 65 Tribes).

Date of Government Version: 04/01/2018 Date Data Arrived at EDR: 05/18/2018 Date Made Active in Reports: 07/20/2018

Number of Days to Update: 63

Source: EPA Region 6 Telephone: 214-665-7591 Last EDR Contact: 10/26/2018

Next Scheduled EDR Contact: 02/04/2019 Data Release Frequency: Varies

INDIAN UST R5: Underground Storage Tanks on Indian Land

The Indian Underground Storage Tank (UST) database provides information about underground storage tanks on Indian land in EPA Region 5 (Michigan, Minnesota and Wisconsin and Tribal Nations).

Date of Government Version: 04/12/2018 Date Data Arrived at EDR: 05/18/2018 Date Made Active in Reports: 07/20/2018

Number of Days to Update: 63

Source: EPA Region 5 Telephone: 312-886-6136 Last EDR Contact: 10/26/2018

Next Scheduled EDR Contact: 02/04/2019 Data Release Frequency: Varies

INDIAN UST R1: Underground Storage Tanks on Indian Land

The Indian Underground Storage Tank (UST) database provides information about underground storage tanks on Indian land in EPA Region 1 (Connecticut, Maine, Massachusetts, New Hampshire, Rhode Island, Vermont and ten Tribal Nations).

Date of Government Version: 04/13/2018 Date Data Arrived at EDR: 05/18/2018 Date Made Active in Reports: 07/20/2018

Number of Days to Update: 63

Source: EPA, Region 1 Telephone: 617-918-1313 Last EDR Contact: 10/26/2018

Next Scheduled EDR Contact: 02/04/2019 Data Release Frequency: Varies

INDIAN UST R7: Underground Storage Tanks on Indian Land

The Indian Underground Storage Tank (UST) database provides information about underground storage tanks on Indian land in EPA Region 7 (Iowa, Kansas, Missouri, Nebraska, and 9 Tribal Nations).

Date of Government Version: 04/24/2018 Date Data Arrived at EDR: 05/18/2018 Date Made Active in Reports: 07/20/2018

Number of Days to Update: 63

Source: EPA Region 7 Telephone: 913-551-7003 Last EDR Contact: 10/26/2018

Next Scheduled EDR Contact: 02/04/2019 Data Release Frequency: Varies

INDIAN UST R8: Underground Storage Tanks on Indian Land

The Indian Underground Storage Tank (UST) database provides information about underground storage tanks on Indian land in EPA Region 8 (Colorado, Montana, North Dakota, South Dakota, Utah, Wyoming and 27 Tribal Nations).

Date of Government Version: 04/25/2018 Date Data Arrived at EDR: 05/18/2018 Date Made Active in Reports: 07/20/2018

Number of Days to Update: 63

Source: EPA Region 8 Telephone: 303-312-6137 Last EDR Contact: 10/26/2018

Next Scheduled EDR Contact: 02/04/2019 Data Release Frequency: Varies

INDIAN UST R10: Underground Storage Tanks on Indian Land

The Indian Underground Storage Tank (UST) database provides information about underground storage tanks on Indian land in EPA Region 10 (Alaska, Idaho, Oregon, Washington, and Tribal Nations).

Date of Government Version: 04/12/2018 Date Data Arrived at EDR: 05/18/2018 Date Made Active in Reports: 07/20/2018

Number of Days to Update: 63

Source: EPA Region 10 Telephone: 206-553-2857 Last EDR Contact: 10/26/2018

Next Scheduled EDR Contact: 02/04/2019 Data Release Frequency: Varies

TANKS: Storage Tank Facility List

This listing includes storage tank facilities that do not have tank information. The tanks have either be closed or removed from the site, but the facilities were still registered at some point in history.

Date of Government Version: 10/16/2018 Date Data Arrived at EDR: 10/30/2018 Date Made Active in Reports: 12/05/2018

Number of Days to Update: 36

Source: Department of Environmental Protection

Telephone: 850-245-8841 Last EDR Contact: 10/30/2018

Next Scheduled EDR Contact: 02/11/2019 Data Release Frequency: Quarterly

State and tribal institutional control / engineering control registries

ENG CONTROLS: Institutional Controls Registry

The registry is a database of all contaminated sites in the state of Florida which are subject to engineering controls. Engineering Controls encompass a variety of engineered remedies to contain and/or reduce contamination, and/or physical barriers intended to limit access to property. ECs include fences, signs, guards, landfill caps, provision of potable water, slurry walls, sheet pile (vertical caps), pumping and treatment of groundwater, monitoring wells, and vapor extraction systems.

Date of Government Version: 10/01/2018 Date Data Arrived at EDR: 10/02/2018 Date Made Active in Reports: 10/29/2018

Number of Days to Update: 27

Source: Department of Environmental Protection

Telephone: 850-245-8927 Last EDR Contact: 10/02/2018

Next Scheduled EDR Contact: 01/14/2019 Data Release Frequency: Semi-Annually

Inst Control: Institutional Controls Registry

The registry is a database of all contaminated sites in the state of Florida which are subject to institutional and engineering controls.

Date of Government Version: 10/01/2018 Date Data Arrived at EDR: 10/02/2018 Date Made Active in Reports: 10/29/2018

Number of Days to Update: 27

Source: Department of Environmental Protection

Telephone: 850-245-8927 Last EDR Contact: 10/02/2018

Next Scheduled EDR Contact: 07/16/2018 Data Release Frequency: Semi-Annually

State and tribal voluntary cleanup sites

INDIAN VCP R7: Voluntary Cleanup Priority Lisitng

A listing of voluntary cleanup priority sites located on Indian Land located in Region 7.

Date of Government Version: 03/20/2008 Date Data Arrived at EDR: 04/22/2008 Date Made Active in Reports: 05/19/2008

Number of Days to Update: 27

Source: EPA, Region 7 Telephone: 913-551-7365 Last EDR Contact: 04/20/2009

Next Scheduled EDR Contact: 07/20/2009 Data Release Frequency: Varies

INDIAN VCP R1: Voluntary Cleanup Priority Listing

A listing of voluntary cleanup priority sites located on Indian Land located in Region 1.

Date of Government Version: 07/27/2015 Date Data Arrived at EDR: 09/29/2015 Date Made Active in Reports: 02/18/2016

Number of Days to Update: 142

Source: EPA, Region 1 Telephone: 617-918-1102 Last EDR Contact: 09/24/2018

Next Scheduled EDR Contact: 01/07/2019 Data Release Frequency: Varies

VCP: Voluntary Cleanup Sites

Listing of closed and active voluntary cleanup sites.

Date of Government Version: 08/29/2018 Date Data Arrived at EDR: 09/04/2018 Date Made Active in Reports: 09/21/2018

Number of Days to Update: 17

Source: Department of Environmental Protection

Telephone: 850-245-8705 Last EDR Contact: 11/29/2018

Next Scheduled EDR Contact: 03/04/2019 Data Release Frequency: Varies

State and tribal Brownfields sites

BROWNFIELDS: Brownfields Sites Database

Brownfields are defined by the Florida Department of Environmental Protection (FDEP) as abandoned, idled, or underused industrial and commercial facilities where expansion or redevelopment is complicated by real or perceived environmental contamination.

Date of Government Version: 04/06/2018 Date Data Arrived at EDR: 07/05/2018 Date Made Active in Reports: 07/09/2018

Number of Days to Update: 4

Source: Department of Environmental Protection

Telephone: 850-245-8927 Last EDR Contact: 10/02/2018

Next Scheduled EDR Contact: 01/14/2019 Data Release Frequency: Semi-Annually

BSRA: Brownfield Site Rehabilitation Agreements Listing

The BSRA provides DEP and the public assurance that site rehabilitation will be conducted in accordance with Florida Statutes and DEP's Contaminated Site Cleanup Criteria rule. In addition, the BSRA provides limited liability protection for the voluntary responsible party. The BSRA contains various commitments by the voluntary responsible party, including milestones for completion of site rehabilitation tasks and submittal of technical reports and plans. It also contains a commitment by DEP to review technical reports according to an agreed upon schedule. Only those brownfield sites with an executed BSRA are eligible to apply for a voluntary cleanup tax credit incentive pursuant to Section 376.30781, Florida Statutes.

Date of Government Version: 04/25/2018 Date Data Arrived at EDR: 07/05/2018 Date Made Active in Reports: 07/09/2018

Number of Days to Update: 4

Source: Department of Environmental Protection

Telephone: 850-245-8934 Last EDR Contact: 10/02/2018

Next Scheduled EDR Contact: 01/14/2019 Data Release Frequency: Varies

BROWNFIELDS AREAS: Brownfields Areas Database

A "brownfield area" means a contiguous area of one or more brownfield sites, some of which may not be contaminated, that has been designated as such by a local government resolution. Such areas may include all or portions of community redevelopment areas, enterprise zones, empowerment zones, other such designated economically deprived communities and areas, and Environmental Protection Agency (EPA) designated brownfield pilot projects. This layer provides a polygon representation of the boundaries of these designated Brownfield Areas in Florida.

Date of Government Version: 02/28/2018 Date Data Arrived at EDR: 04/04/2018 Date Made Active in Reports: 04/30/2018

Number of Days to Update: 26

Source: Department of Environmental Protection

Telephone: 850-245-8934 Last EDR Contact: 10/02/2018

Next Scheduled EDR Contact: 01/14/2019 Data Release Frequency: Quarterly

ADDITIONAL ENVIRONMENTAL RECORDS

Local Brownfield lists

US BROWNFIELDS: A Listing of Brownfields Sites

Brownfields are real property, the expansion, redevelopment, or reuse of which may be complicated by the presence or potential presence of a hazardous substance, pollutant, or contaminant. Cleaning up and reinvesting in these properties takes development pressures off of undeveloped, open land, and both improves and protects the environment. Assessment, Cleanup and Redevelopment Exchange System (ACRES) stores information reported by EPA Brownfields grant recipients on brownfields properties assessed or cleaned up with grant funding as well as information on Targeted Brownfields Assessments performed by EPA Regions. A listing of ACRES Brownfield sites is obtained from Cleanups in My Community. Cleanups in My Community provides information on Brownfields properties for which information is reported back to EPA, as well as areas served by Brownfields grant programs.

Date of Government Version: 09/18/2018 Date Data Arrived at EDR: 09/18/2018 Date Made Active in Reports: 11/09/2018

Number of Days to Update: 52

Source: Environmental Protection Agency

Telephone: 202-566-2777 Last EDR Contact: 09/18/2018

Next Scheduled EDR Contact: 12/31/2018 Data Release Frequency: Semi-Annually

Local Lists of Landfill / Solid Waste Disposal Sites

SWRCY: Recycling Centers

A listing of recycling centers located in the state of Florida.

Date of Government Version: 01/10/2018 Date Data Arrived at EDR: 02/16/2018 Date Made Active in Reports: 04/09/2018

Number of Days to Update: 52

Source: Department of Environmental Protection

Telephone: 850-245-8718 Last EDR Contact: 10/19/2018

Next Scheduled EDR Contact: 01/28/2019 Data Release Frequency: Varies

INDIAN ODI: Report on the Status of Open Dumps on Indian Lands

Location of open dumps on Indian land.

Date of Government Version: 12/31/1998 Date Data Arrived at EDR: 12/03/2007 Date Made Active in Reports: 01/24/2008

Number of Days to Update: 52

Source: Environmental Protection Agency

Telephone: 703-308-8245 Last EDR Contact: 10/25/2018

Next Scheduled EDR Contact: 02/11/2019 Data Release Frequency: Varies

DEBRIS REGION 9: Torres Martinez Reservation Illegal Dump Site Locations

A listing of illegal dump sites location on the Torres Martinez Indian Reservation located in eastern Riverside County and northern Imperial County, California.

Date of Government Version: 01/12/2009 Date Data Arrived at EDR: 05/07/2009 Date Made Active in Reports: 09/21/2009

Number of Days to Update: 137

Source: EPA, Region 9 Telephone: 415-947-4219 Last EDR Contact: 10/22/2018

Next Scheduled EDR Contact: 02/04/2019
Data Release Frequency: No Update Planned

ODI: Open Dump Inventory

An open dump is defined as a disposal facility that does not comply with one or more of the Part 257 or Part 258 Subtitle D Criteria.

Date of Government Version: 06/30/1985 Date Data Arrived at EDR: 08/09/2004 Date Made Active in Reports: 09/17/2004

Number of Days to Update: 39

Source: Environmental Protection Agency

Telephone: 800-424-9346 Last EDR Contact: 06/09/2004 Next Scheduled EDR Contact: N/A

Data Release Frequency: No Update Planned

IHS OPEN DUMPS: Open Dumps on Indian Land

A listing of all open dumps located on Indian Land in the United States.

Date of Government Version: 04/01/2014 Date Data Arrived at EDR: 08/06/2014 Date Made Active in Reports: 01/29/2015

Number of Days to Update: 176

Source: Department of Health & Human Serivces, Indian Health Service

Telephone: 301-443-1452 Last EDR Contact: 11/02/2018

Next Scheduled EDR Contact: 02/11/2019 Data Release Frequency: Varies

Local Lists of Hazardous waste / Contaminated Sites

US HIST CDL: National Clandestine Laboratory Register

A listing of clandestine drug lab locations that have been removed from the DEAs National Clandestine Laboratory Register.

Date of Government Version: 09/21/2018 Date Data Arrived at EDR: 09/21/2018 Date Made Active in Reports: 11/09/2018

Number of Days to Update: 49

Source: Drug Enforcement Administration

Telephone: 202-307-1000 Last EDR Contact: 11/26/2018

Next Scheduled EDR Contact: 03/11/2019
Data Release Frequency: No Update Planned

PRIORITYCLEANERS: Priority Ranking List

The Florida Legislature has established a state-funded program to cleanup properties that are contaminated as a result of the operations of a drycleaning facility.

Date of Government Version: 10/03/2018 Date Data Arrived at EDR: 11/14/2018 Date Made Active in Reports: 12/06/2018

Number of Days to Update: 22

Source: Department of Environmental Protection

Telephone: 850-245-8927 Last EDR Contact: 11/14/2018

Next Scheduled EDR Contact: 02/25/2019 Data Release Frequency: Varies

FL SITES: Sites List

This summary status report was developed from a number of lists including the Eckhardt list, the Moffit list, the EPA Hazardous Waste Sites list, EPA's Emergency & Remedial Response information System list (RCRA Section 3012) & existing department lists such as the obsolete uncontrolled Hazardous Waste Sites list. This list is no longer updated.

Date of Government Version: 12/31/1989 Date Data Arrived at EDR: 05/09/1994 Date Made Active in Reports: 08/04/1994

Number of Days to Update: 87

Source: Department of Environmental Protection

Telephone: 850-245-8705 Last EDR Contact: 03/24/1994 Next Scheduled EDR Contact: N/A

Data Release Frequency: No Update Planned

US CDL: Clandestine Drug Labs

A listing of clandestine drug lab locations. The U.S. Department of Justice ("the Department") provides this web site as a public service. It contains addresses of some locations where law enforcement agencies reported they found chemicals or other items that indicated the presence of either clandestine drug laboratories or dumpsites. In most cases, the source of the entries is not the Department, and the Department has not verified the entry and does not guarantee its accuracy. Members of the public must verify the accuracy of all entries by, for example, contacting local law enforcement and local health departments.

Date of Government Version: 09/21/2018 Date Data Arrived at EDR: 09/21/2018 Date Made Active in Reports: 11/09/2018

Number of Days to Update: 49

Source: Drug Enforcement Administration

Telephone: 202-307-1000 Last EDR Contact: 11/26/2018

Next Scheduled EDR Contact: 03/11/2019
Data Release Frequency: Quarterly

Local Land Records

LIENS 2: CERCLA Lien Information

A Federal CERCLA ('Superfund') lien can exist by operation of law at any site or property at which EPA has spent Superfund monies. These monies are spent to investigate and address releases and threatened releases of contamination. CERCLIS provides information as to the identity of these sites and properties.

Date of Government Version: 08/13/2018 Date Data Arrived at EDR: 10/04/2018 Date Made Active in Reports: 11/16/2018

Number of Days to Update: 43

Source: Environmental Protection Agency

Telephone: 202-564-6023 Last EDR Contact: 11/27/2018

Next Scheduled EDR Contact: 02/04/2019 Data Release Frequency: Semi-Annually

Records of Emergency Release Reports

HMIRS: Hazardous Materials Information Reporting System

Hazardous Materials Incident Report System. HMIRS contains hazardous material spill incidents reported to DOT.

Date of Government Version: 03/26/2018 Date Data Arrived at EDR: 03/27/2018 Date Made Active in Reports: 06/08/2018

Number of Days to Update: 73

Source: U.S. Department of Transportation

Telephone: 202-366-4555 Last EDR Contact: 09/25/2018

Next Scheduled EDR Contact: 01/07/2019 Data Release Frequency: Quarterly

SPILLS: Oil and Hazardous Materials Incidents

Statewide oil and hazardous materials inland incidents.

Date of Government Version: 10/16/2018 Date Data Arrived at EDR: 10/18/2018 Date Made Active in Reports: 10/29/2018

Number of Days to Update: 11

Source: Department of Environmental Protection

Telephone: 850-245-2010 Last EDR Contact: 10/05/2018

Next Scheduled EDR Contact: 01/21/2019 Data Release Frequency: Semi-Annually

SPILLS 90: SPILLS90 data from FirstSearch

Spills 90 includes those spill and release records available exclusively from FirstSearch databases. Typically, they may include chemical, oil and/or hazardous substance spills recorded after 1990. Duplicate records that are already included in EDR incident and release records are not included in Spills 90.

Date of Government Version: 12/10/2012 Date Data Arrived at EDR: 01/03/2013 Date Made Active in Reports: 03/04/2013

Number of Days to Update: 60

Source: FirstSearch Telephone: N/A

Last EDR Contact: 01/03/2013 Next Scheduled EDR Contact: N/A

Data Release Frequency: No Update Planned

SPILLS 80: SPILLS80 data from FirstSearch

Spills 80 includes those spill and release records available from FirstSearch databases prior to 1990. Typically, they may include chemical, oil and/or hazardous substance spills recorded before 1990. Duplicate records that are already included in EDR incident and release records are not included in Spills 80.

Date of Government Version: 09/01/2001 Date Data Arrived at EDR: 01/03/2013 Date Made Active in Reports: 03/06/2013

Number of Days to Update: 62

Source: FirstSearch Telephone: N/A

Last EDR Contact: 01/03/2013 Next Scheduled EDR Contact: N/A

Data Release Frequency: No Update Planned

Other Ascertainable Records

RCRA NonGen / NLR: RCRA - Non Generators / No Longer Regulated

RCRAInfo is EPA's comprehensive information system, providing access to data supporting the Resource Conservation and Recovery Act (RCRA) of 1976 and the Hazardous and Solid Waste Amendments (HSWA) of 1984. The database includes selective information on sites which generate, transport, store, treat and/or dispose of hazardous waste as defined by the Resource Conservation and Recovery Act (RCRA). Non-Generators do not presently generate hazardous waste.

Date of Government Version: 03/01/2018 Date Data Arrived at EDR: 03/28/2018 Date Made Active in Reports: 06/22/2018

Number of Days to Update: 86

Source: Environmental Protection Agency

Telephone: (404) 562-8651 Last EDR Contact: 12/03/2018

Next Scheduled EDR Contact: 01/07/2019 Data Release Frequency: Quarterly

FUDS: Formerly Used Defense Sites

The listing includes locations of Formerly Used Defense Sites properties where the US Army Corps of Engineers is actively working or will take necessary cleanup actions.

Date of Government Version: 01/31/2015 Date Data Arrived at EDR: 07/08/2015 Date Made Active in Reports: 10/13/2015

Number of Days to Update: 97

Source: U.S. Army Corps of Engineers

Telephone: 202-528-4285 Last EDR Contact: 11/19/2018

Next Scheduled EDR Contact: 03/04/2019 Data Release Frequency: Varies

DOD: Department of Defense Sites

This data set consists of federally owned or administered lands, administered by the Department of Defense, that have any area equal to or greater than 640 acres of the United States, Puerto Rico, and the U.S. Virgin Islands.

Date of Government Version: 12/31/2005 Date Data Arrived at EDR: 11/10/2006 Date Made Active in Reports: 01/11/2007

Number of Days to Update: 62

Source: USGS

Telephone: 888-275-8747 Last EDR Contact: 10/12/2018

Next Scheduled EDR Contact: 01/21/2019 Data Release Frequency: Semi-Annually

FEDLAND: Federal and Indian Lands

Federally and Indian administrated lands of the United States. Lands included are administrated by: Army Corps of Engineers, Bureau of Reclamation, National Wild and Scenic River, National Wildlife Refuge, Public Domain Land, Wilderness, Wilderness Study Area, Wildlife Management Area, Bureau of Indian Affairs, Bureau of Land Management, Department of Justice, Forest Service, Fish and Wildlife Service, National Park Service.

Date of Government Version: 12/31/2005 Date Data Arrived at EDR: 02/06/2006 Date Made Active in Reports: 01/11/2007

Number of Days to Update: 339

Source: U.S. Geological Survey Telephone: 888-275-8747 Last EDR Contact: 10/12/2018

Next Scheduled EDR Contact: 01/21/2019

Data Release Frequency: N/A

SCRD DRYCLEANERS: State Coalition for Remediation of Drycleaners Listing

The State Coalition for Remediation of Drycleaners was established in 1998, with support from the U.S. EPA Office of Superfund Remediation and Technology Innovation. It is comprised of representatives of states with established drycleaner remediation programs. Currently the member states are Alabama, Connecticut, Florida, Illinois, Kansas, Minnesota, Missouri, North Carolina, Oregon, South Carolina, Tennessee, Texas, and Wisconsin.

Date of Government Version: 01/01/2017 Date Data Arrived at EDR: 02/03/2017 Date Made Active in Reports: 04/07/2017

Number of Days to Update: 63

Source: Environmental Protection Agency

Telephone: 615-532-8599 Last EDR Contact: 11/16/2018

Next Scheduled EDR Contact: 02/25/2019 Data Release Frequency: Varies

US FIN ASSUR: Financial Assurance Information

All owners and operators of facilities that treat, store, or dispose of hazardous waste are required to provide proof that they will have sufficient funds to pay for the clean up, closure, and post-closure care of their facilities.

Date of Government Version: 08/31/2018 Date Data Arrived at EDR: 09/25/2018 Date Made Active in Reports: 11/09/2018

Number of Days to Update: 45

Source: Environmental Protection Agency

Telephone: 202-566-1917 Last EDR Contact: 09/25/2018

Next Scheduled EDR Contact: 01/07/2019 Data Release Frequency: Quarterly

EPA WATCH LIST: EPA WATCH LIST

EPA maintains a "Watch List" to facilitate dialogue between EPA, state and local environmental agencies on enforcement matters relating to facilities with alleged violations identified as either significant or high priority. Being on the Watch List does not mean that the facility has actually violated the law only that an investigation by EPA or a state or local environmental agency has led those organizations to allege that an unproven violation has in fact occurred. Being on the Watch List does not represent a higher level of concern regarding the alleged violations that were detected, but instead indicates cases requiring additional dialogue between EPA, state and local agencies - primarily because of the length of time the alleged violation has gone unaddressed or unresolved.

Date of Government Version: 08/30/2013 Date Data Arrived at EDR: 03/21/2014 Date Made Active in Reports: 06/17/2014

Number of Days to Update: 88

Source: Environmental Protection Agency

Telephone: 617-520-3000 Last EDR Contact: 11/05/2018

Next Scheduled EDR Contact: 02/18/2019 Data Release Frequency: Quarterly

2020 COR ACTION: 2020 Corrective Action Program List

The EPA has set ambitious goals for the RCRA Corrective Action program by creating the 2020 Corrective Action Universe. This RCRA cleanup baseline includes facilities expected to need corrective action. The 2020 universe contains a wide variety of sites. Some properties are heavily contaminated while others were contaminated but have since been cleaned up. Still others have not been fully investigated yet, and may require little or no remediation. Inclusion in the 2020 Universe does not necessarily imply failure on the part of a facility to meet its RCRA obligations.

Date of Government Version: 09/30/2017 Date Data Arrived at EDR: 05/08/2018 Date Made Active in Reports: 07/20/2018

Number of Days to Update: 73

Source: Environmental Protection Agency

Telephone: 703-308-4044 Last EDR Contact: 11/09/2018

Next Scheduled EDR Contact: 02/18/2019 Data Release Frequency: Varies

TSCA: Toxic Substances Control Act

Toxic Substances Control Act. TSCA identifies manufacturers and importers of chemical substances included on the TSCA Chemical Substance Inventory list. It includes data on the production volume of these substances by plant site.

Date of Government Version: 12/31/2016 Date Data Arrived at EDR: 06/21/2017 Date Made Active in Reports: 01/05/2018

Number of Days to Update: 198

Source: EPA

Telephone: 202-260-5521 Last EDR Contact: 09/21/2018

Next Scheduled EDR Contact: 12/31/2018 Data Release Frequency: Every 4 Years

TRIS: Toxic Chemical Release Inventory System

Toxic Release Inventory System. TRIS identifies facilities which release toxic chemicals to the air, water and land in reportable quantities under SARA Title III Section 313.

Date of Government Version: 12/31/2016 Date Data Arrived at EDR: 01/10/2018 Date Made Active in Reports: 01/12/2018

Number of Days to Update: 2

Source: EPA

Telephone: 202-566-0250 Last EDR Contact: 11/16/2018

Next Scheduled EDR Contact: 03/04/2019 Data Release Frequency: Annually

SSTS: Section 7 Tracking Systems

Section 7 of the Federal Insecticide, Fungicide and Rodenticide Act, as amended (92 Stat. 829) requires all registered pesticide-producing establishments to submit a report to the Environmental Protection Agency by March 1st each year. Each establishment must report the types and amounts of pesticides, active ingredients and devices being produced, and those having been produced and sold or distributed in the past year.

Date of Government Version: 12/31/2009 Date Data Arrived at EDR: 12/10/2010 Date Made Active in Reports: 02/25/2011

Number of Days to Update: 77

Source: EPA

Telephone: 202-564-4203 Last EDR Contact: 10/24/2018

Next Scheduled EDR Contact: 02/04/2019 Data Release Frequency: Annually

ROD: Records Of Decision

Record of Decision. ROD documents mandate a permanent remedy at an NPL (Superfund) site containing technical and health information to aid in the cleanup.

Date of Government Version: 08/13/2018 Date Data Arrived at EDR: 10/04/2018 Date Made Active in Reports: 11/16/2018

Number of Days to Update: 43

Source: EPA

Telephone: 703-416-0223 Last EDR Contact: 11/27/2018

Next Scheduled EDR Contact: 03/18/2019 Data Release Frequency: Annually

RMP: Risk Management Plans

When Congress passed the Clean Air Act Amendments of 1990, it required EPA to publish regulations and guidance for chemical accident prevention at facilities using extremely hazardous substances. The Risk Management Program Rule (RMP Rule) was written to implement Section 112(r) of these amendments. The rule, which built upon existing industry codes and standards, requires companies of all sizes that use certain flammable and toxic substances to develop a Risk Management Program, which includes a(n): Hazard assessment that details the potential effects of an accidental release, an accident history of the last five years, and an evaluation of worst-case and alternative accidental releases; Prevention program that includes safety precautions and maintenance, monitoring, and employee training measures; and Emergency response program that spells out emergency health care, employee training measures and procedures for informing the public and response agencies (e.g the fire department) should an accident occur.

Date of Government Version: 08/01/2018 Date Data Arrived at EDR: 08/22/2018 Date Made Active in Reports: 10/05/2018

Number of Days to Update: 44

Source: Environmental Protection Agency

Telephone: 202-564-8600 Last EDR Contact: 10/23/2018

Next Scheduled EDR Contact: 02/04/2019 Data Release Frequency: Varies

RAATS: RCRA Administrative Action Tracking System

RCRA Administration Action Tracking System. RAATS contains records based on enforcement actions issued under RCRA pertaining to major violators and includes administrative and civil actions brought by the EPA. For administration actions after September 30, 1995, data entry in the RAATS database was discontinued. EPA will retain a copy of the database for historical records. It was necessary to terminate RAATS because a decrease in agency resources made it impossible to continue to update the information contained in the database.

Date of Government Version: 04/17/1995 Date Data Arrived at EDR: 07/03/1995 Date Made Active in Reports: 08/07/1995

Number of Days to Update: 35

Source: EPA

Telephone: 202-564-4104 Last EDR Contact: 06/02/2008

Next Scheduled EDR Contact: 09/01/2008

Data Release Frequency: No Update Planned

PRP: Potentially Responsible Parties

A listing of verified Potentially Responsible Parties

Date of Government Version: 08/13/2018 Date Data Arrived at EDR: 10/04/2018 Date Made Active in Reports: 11/09/2018

Number of Days to Update: 36

Source: EPA

Telephone: 202-564-6023 Last EDR Contact: 10/04/2018

Next Scheduled EDR Contact: 02/18/2019 Data Release Frequency: Quarterly

PADS: PCB Activity Database System

PCB Activity Database. PADS Identifies generators, transporters, commercial storers and/or brokers and disposers of PCB's who are required to notify the EPA of such activities.

Date of Government Version: 09/14/2018 Date Data Arrived at EDR: 10/11/2018 Date Made Active in Reports: 12/07/2018

Number of Days to Update: 57

Source: EPA

Telephone: 202-566-0500 Last EDR Contact: 10/11/2018

Next Scheduled EDR Contact: 01/21/2019 Data Release Frequency: Annually

ICIS: Integrated Compliance Information System

The Integrated Compliance Information System (ICIS) supports the information needs of the national enforcement and compliance program as well as the unique needs of the National Pollutant Discharge Elimination System (NPDES) program.

Date of Government Version: 11/18/2016 Date Data Arrived at EDR: 11/23/2016 Date Made Active in Reports: 02/10/2017

Number of Days to Update: 79

Source: Environmental Protection Agency

Telephone: 202-564-2501 Last EDR Contact: 10/09/2018

Next Scheduled EDR Contact: 01/21/2019 Data Release Frequency: Quarterly

FTTS: FIFRA/ TSCA Tracking System - FIFRA (Federal Insecticide, Fungicide, & Rodenticide Act)/TSCA (Toxic Substances Control Act)

FTTS tracks administrative cases and pesticide enforcement actions and compliance activities related to FIFRA, TSCA and EPCRA (Emergency Planning and Community Right-to-Know Act). To maintain currency, EDR contacts the Agency on a quarterly basis.

Date of Government Version: 04/09/2009 Date Data Arrived at EDR: 04/16/2009 Date Made Active in Reports: 05/11/2009

Number of Days to Update: 25

Source: EPA/Office of Prevention, Pesticides and Toxic Substances

Telephone: 202-566-1667 Last EDR Contact: 08/18/2017

Next Scheduled EDR Contact: 12/04/2017 Data Release Frequency: Quarterly

FTTS INSP: FIFRA/ TSCA Tracking System - FIFRA (Federal Insecticide, Fungicide, & Rodenticide Act)/TSCA (Toxic Substances Control Act)

A listing of FIFRA/TSCA Tracking System (FTTS) inspections and enforcements.

Date of Government Version: 04/09/2009 Date Data Arrived at EDR: 04/16/2009 Date Made Active in Reports: 05/11/2009

Number of Days to Update: 25

Telephone: 202-566-1667 Last EDR Contact: 08/18/2017

Next Scheduled EDR Contact: 12/04/2017 Data Release Frequency: Quarterly

MLTS: Material Licensing Tracking System

MLTS is maintained by the Nuclear Regulatory Commission and contains a list of approximately 8,100 sites which possess or use radioactive materials and which are subject to NRC licensing requirements. To maintain currency, EDR contacts the Agency on a quarterly basis.

Source: EPA

Date of Government Version: 08/30/2016 Date Data Arrived at EDR: 09/08/2016 Date Made Active in Reports: 10/21/2016

Number of Days to Update: 43

Source: Nuclear Regulatory Commission

Telephone: 301-415-7169 Last EDR Contact: 10/11/2018

Next Scheduled EDR Contact: 02/04/2019 Data Release Frequency: Quarterly

COAL ASH DOE: Steam-Electric Plant Operation Data

A listing of power plants that store ash in surface ponds.

Date of Government Version: 12/31/2005 Date Data Arrived at EDR: 08/07/2009 Date Made Active in Reports: 10/22/2009

Number of Days to Update: 76

Source: Department of Energy Telephone: 202-586-8719 Last EDR Contact: 12/05/2018

Next Scheduled EDR Contact: 03/18/2019 Data Release Frequency: Varies

COAL ASH EPA: Coal Combustion Residues Surface Impoundments List

A listing of coal combustion residues surface impoundments with high hazard potential ratings.

Date of Government Version: 07/01/2014 Date Data Arrived at EDR: 09/10/2014 Date Made Active in Reports: 10/20/2014

Number of Days to Update: 40

Source: Environmental Protection Agency

Telephone: N/A

Last EDR Contact: 12/03/2018

Next Scheduled EDR Contact: 03/18/2019 Data Release Frequency: Varies

PCB TRANSFORMER: PCB Transformer Registration Database

The database of PCB transformer registrations that includes all PCB registration submittals.

Date of Government Version: 05/24/2017 Date Data Arrived at EDR: 11/30/2017 Date Made Active in Reports: 12/15/2017

Number of Days to Update: 15

Source: Environmental Protection Agency

Telephone: 202-566-0517 Last EDR Contact: 10/26/2018

Next Scheduled EDR Contact: 02/04/2019 Data Release Frequency: Varies

RADINFO: Radiation Information Database

The Radiation Information Database (RADINFO) contains information about facilities that are regulated by U.S. Environmental Protection Agency (EPA) regulations for radiation and radioactivity.

Date of Government Version: 10/02/2018 Date Data Arrived at EDR: 10/03/2018 Date Made Active in Reports: 11/09/2018

Number of Days to Update: 37

Source: Environmental Protection Agency

Telephone: 202-343-9775 Last EDR Contact: 10/03/2018

Next Scheduled EDR Contact: 01/14/2019 Data Release Frequency: Quarterly

HIST FTTS: FIFRA/TSCA Tracking System Administrative Case Listing

A complete administrative case listing from the FIFRA/TSCA Tracking System (FTTS) for all ten EPA regions. The information was obtained from the National Compliance Database (NCDB). NCDB supports the implementation of FIFRA (Federal Insecticide, Fungicide, and Rodenticide Act) and TSCA (Toxic Substances Control Act). Some EPA regions are now closing out records. Because of that, and the fact that some EPA regions are not providing EPA Headquarters with updated records, it was decided to create a HIST FTTS database. It included records that may not be included in the newer FTTS database updates. This database is no longer updated.

Date of Government Version: 10/19/2006
Date Data Arrived at EDR: 03/01/2007
Date Made Active in Reports: 04/10/2007

Number of Days to Update: 40

Source: Environmental Protection Agency

Telephone: 202-564-2501

Last EDR Contact: 12/17/2007

Next Scheduled EDR Contact: 03/17/2008 Data Release Frequency: No Update Planned

HIST FTTS INSP: FIFRA/TSCA Tracking System Inspection & Enforcement Case Listing

A complete inspection and enforcement case listing from the FIFRA/TSCA Tracking System (FTTS) for all ten EPA regions. The information was obtained from the National Compliance Database (NCDB). NCDB supports the implementation of FIFRA (Federal Insecticide, Fungicide, and Rodenticide Act) and TSCA (Toxic Substances Control Act). Some EPA regions are now closing out records. Because of that, and the fact that some EPA regions are not providing EPA Headquarters with updated records, it was decided to create a HIST FTTS database. It included records that may not be included in the newer FTTS database updates. This database is no longer updated.

Date of Government Version: 10/19/2006 Date Data Arrived at EDR: 03/01/2007 Date Made Active in Reports: 04/10/2007

Number of Days to Update: 40

Source: Environmental Protection Agency

Telephone: 202-564-2501 Last EDR Contact: 12/17/2008

Next Scheduled EDR Contact: 03/17/2008 Data Release Frequency: No Update Planned

DOT OPS: Incident and Accident Data

Department of Transporation, Office of Pipeline Safety Incident and Accident data.

Date of Government Version: 07/31/2012 Date Data Arrived at EDR: 08/07/2012 Date Made Active in Reports: 09/18/2012

Number of Days to Update: 42

Source: Department of Transporation, Office of Pipeline Safety

Telephone: 202-366-4595 Last EDR Contact: 10/30/2018

Next Scheduled EDR Contact: 02/11/2019 Data Release Frequency: Varies

CONSENT: Superfund (CERCLA) Consent Decrees

Major legal settlements that establish responsibility and standards for cleanup at NPL (Superfund) sites. Released periodically by United States District Courts after settlement by parties to litigation matters.

Date of Government Version: 09/30/2018 Date Data Arrived at EDR: 10/12/2018 Date Made Active in Reports: 12/07/2018

Number of Days to Update: 56

Source: Department of Justice, Consent Decree Library

Telephone: Varies

Last EDR Contact: 12/17/2018

Next Scheduled EDR Contact: 04/01/2019 Data Release Frequency: Varies

BRS: Biennial Reporting System

The Biennial Reporting System is a national system administered by the EPA that collects data on the generation and management of hazardous waste. BRS captures detailed data from two groups: Large Quantity Generators (LQG) and Treatment, Storage, and Disposal Facilities.

Date of Government Version: 12/31/2015 Date Data Arrived at EDR: 02/22/2017 Date Made Active in Reports: 09/28/2017

Number of Days to Update: 218

Source: EPA/NTIS Telephone: 800-424-9346 Last EDR Contact: 11/21/2018

Next Scheduled EDR Contact: 03/04/2019 Data Release Frequency: Biennially

INDIAN RESERV: Indian Reservations

This map layer portrays Indian administered lands of the United States that have any area equal to or greater than 640 acres.

nan 640 acres.

Date of Government Version: 12/31/2014 Date Data Arrived at EDR: 07/14/2015 Date Made Active in Reports: 01/10/2017

Number of Days to Update: 546

Source: USGS

Telephone: 202-208-3710 Last EDR Contact: 10/09/2018

Next Scheduled EDR Contact: 01/21/2019 Data Release Frequency: Semi-Annually

FUSRAP: Formerly Utilized Sites Remedial Action Program

DOE established the Formerly Utilized Sites Remedial Action Program (FUSRAP) in 1974 to remediate sites where radioactive contamination remained from Manhattan Project and early U.S. Atomic Energy Commission (AEC) operations.

Date of Government Version: 08/08/2017 Date Data Arrived at EDR: 09/11/2018 Date Made Active in Reports: 09/14/2018

Number of Days to Update: 3

Source: Department of Energy Telephone: 202-586-3559 Last EDR Contact: 11/01/2018

Next Scheduled EDR Contact: 02/18/2019 Data Release Frequency: Varies

UMTRA: Uranium Mill Tailings Sites

Uranium ore was mined by private companies for federal government use in national defense programs. When the mills shut down, large piles of the sand-like material (mill tailings) remain after uranium has been extracted from the ore. Levels of human exposure to radioactive materials from the piles are low; however, in some cases tailings were used as construction materials before the potential health hazards of the tailings were recognized.

Date of Government Version: 06/23/2017 Date Data Arrived at EDR: 10/11/2017 Date Made Active in Reports: 11/03/2017

Number of Days to Update: 23

Source: Department of Energy Telephone: 505-845-0011 Last EDR Contact: 12/14/2018

Next Scheduled EDR Contact: 03/04/2019 Data Release Frequency: Varies

LEAD SMELTER 1: Lead Smelter Sites

A listing of former lead smelter site locations.

Date of Government Version: 08/13/2018 Date Data Arrived at EDR: 10/04/2018 Date Made Active in Reports: 11/16/2018

Number of Days to Update: 43

Source: Environmental Protection Agency

Telephone: 703-603-8787 Last EDR Contact: 11/27/2018

Next Scheduled EDR Contact: 01/14/2019

Data Release Frequency: Varies

LEAD SMELTER 2: Lead Smelter Sites

A list of several hundred sites in the U.S. where secondary lead smelting was done from 1931and 1964. These sites may pose a threat to public health through ingestion or inhalation of contaminated soil or dust

Date of Government Version: 04/05/2001 Date Data Arrived at EDR: 10/27/2010 Date Made Active in Reports: 12/02/2010

Number of Days to Update: 36

Source: American Journal of Public Health

Telephone: 703-305-6451 Last EDR Contact: 12/02/2009 Next Scheduled EDR Contact: N/A

Data Release Frequency: No Update Planned

US AIRS (AFS): Aerometric Information Retrieval System Facility Subsystem (AFS)

The database is a sub-system of Aerometric Information Retrieval System (AIRS). AFS contains compliance data on air pollution point sources regulated by the U.S. EPA and/or state and local air regulatory agencies. This information comes from source reports by various stationary sources of air pollution, such as electric power plants, steel mills, factories, and universities, and provides information about the air pollutants they produce. Action, air program, air program pollutant, and general level plant data. It is used to track emissions and compliance data from industrial plants.

Telephone: 202-564-2496

Last EDR Contact: 09/26/2017

Date of Government Version: 10/12/2016 Date Data Arrived at EDR: 10/26/2016 Date Made Active in Reports: 02/03/2017

Number of Days to Update: 100

US AIRS MINOR: Air Facility System Data A listing of minor source facilities.

Date of Government Version: 10/12/2016 Date Data Arrived at EDR: 10/26/2016 Date Made Active in Reports: 02/03/2017

Number of Days to Update: 100

Source: EPA

Source: EPA

Telephone: 202-564-2496 Last EDR Contact: 09/26/2017

Next Scheduled EDR Contact: 01/08/2018 Data Release Frequency: Annually

Next Scheduled EDR Contact: 01/08/2018
Data Release Frequency: Annually

US MINES: Mines Master Index File

Contains all mine identification numbers issued for mines active or opened since 1971. The data also includes violation information.

Date of Government Version: 08/01/2018 Date Data Arrived at EDR: 08/29/2018 Date Made Active in Reports: 10/05/2018

Number of Days to Update: 37

Source: Department of Labor, Mine Safety and Health Administration

Telephone: 303-231-5959 Last EDR Contact: 11/30/2018

Next Scheduled EDR Contact: 03/11/2019 Data Release Frequency: Semi-Annually

US MINES 2: Ferrous and Nonferrous Metal Mines Database Listing

This map layer includes ferrous (ferrous metal mines are facilities that extract ferrous metals, such as iron ore or molybdenum) and nonferrous (Nonferrous metal mines are facilities that extract nonferrous metals, such as gold, silver, copper, zinc, and lead) metal mines in the United States.

Date of Government Version: 12/05/2005 Date Data Arrived at EDR: 02/29/2008 Date Made Active in Reports: 04/18/2008

Number of Days to Update: 49

Source: USGS Telephone: 703-648-7709 Last EDR Contact: 11/30/2018

Next Scheduled EDR Contact: 03/11/2019 Data Release Frequency: Varies

US MINES 3: Active Mines & Mineral Plants Database Listing

Active Mines and Mineral Processing Plant operations for commodities monitored by the Minerals Information Team of the USGS.

Date of Government Version: 04/14/2011 Date Data Arrived at EDR: 06/08/2011 Date Made Active in Reports: 09/13/2011

Number of Days to Update: 97

Source: USGS

Telephone: 703-648-7709 Last EDR Contact: 11/30/2018

Next Scheduled EDR Contact: 03/11/2019 Data Release Frequency: Varies

ABANDONED MINES: Abandoned Mines

An inventory of land and water impacted by past mining (primarily coal mining) is maintained by OSMRE to provide information needed to implement the Surface Mining Control and Reclamation Act of 1977 (SMCRA). The inventory contains information on the location, type, and extent of AML impacts, as well as, information on the cost associated with the reclamation of those problems. The inventory is based upon field surveys by State, Tribal, and OSMRE program officials. It is dynamic to the extent that it is modified as new problems are identified and existing problems are reclaimed.

Date of Government Version: 09/10/2018 Date Data Arrived at EDR: 09/11/2018 Date Made Active in Reports: 09/14/2018

Number of Days to Update: 3

Source: Department of Interior Telephone: 202-208-2609 Last EDR Contact: 12/06/2018

Next Scheduled EDR Contact: 03/25/2019 Data Release Frequency: Quarterly

FINDS: Facility Index System/Facility Registry System

Facility Index System. FINDS contains both facility information and 'pointers' to other sources that contain more detail. EDR includes the following FINDS databases in this report: PCS (Permit Compliance System), AIRS (Aerometric Information Retrieval System), DOCKET (Enforcement Docket used to manage and track information on civil judicial enforcement cases for all environmental statutes), FURS (Federal Underground Injection Control), C-DOCKET (Criminal Docket System used to track criminal enforcement actions for all environmental statutes), FFIS (Federal Facilities Information System), STATE (State Environmental Laws and Statutes), and PADS (PCB Activity Data System).

Date of Government Version: 08/07/2018 Date Data Arrived at EDR: 09/05/2018 Date Made Active in Reports: 10/05/2018

Number of Days to Update: 30

Source: EPA

Telephone: (404) 562-9900 Last EDR Contact: 12/05/2018

Next Scheduled EDR Contact: 03/18/2019 Data Release Frequency: Quarterly

UXO: Unexploded Ordnance Sites

A listing of unexploded ordnance site locations

Date of Government Version: 09/30/2017 Date Data Arrived at EDR: 06/19/2018 Date Made Active in Reports: 09/14/2018

Number of Days to Update: 87

Source: Department of Defense Telephone: 703-704-1564 Last EDR Contact: 10/15/2018

Next Scheduled EDR Contact: 01/28/2019 Data Release Frequency: Varies

DOCKET HWC: Hazardous Waste Compliance Docket Listing

A complete list of the Federal Agency Hazardous Waste Compliance Docket Facilities.

Date of Government Version: 05/31/2018 Date Data Arrived at EDR: 07/26/2018 Date Made Active in Reports: 10/05/2018

Number of Days to Update: 71

Source: Environmental Protection Agency

Telephone: 202-564-0527 Last EDR Contact: 11/30/2018

Next Scheduled EDR Contact: 03/11/2019 Data Release Frequency: Varies

ECHO: Enforcement & Compliance History Information

ECHO provides integrated compliance and enforcement information for about 800,000 regulated facilities nationwide.

Date of Government Version: 09/02/2018 Date Data Arrived at EDR: 09/05/2018 Date Made Active in Reports: 09/14/2018

Number of Days to Update: 9

Source: Environmental Protection Agency

Telephone: 202-564-2280 Last EDR Contact: 12/31/2018

Next Scheduled EDR Contact: 03/18/2019
Data Release Frequency: Quarterly

FUELS PROGRAM: EPA Fuels Program Registered Listing

This listing includes facilities that are registered under the Part 80 (Code of Federal Regulations) EPA Fuels Programs. All companies now are required to submit new and updated registrations.

Date of Government Version: 08/22/2018 Date Data Arrived at EDR: 08/22/2018 Date Made Active in Reports: 10/05/2018

Number of Days to Update: 44

Source: EPA

Telephone: 800-385-6164 Last EDR Contact: 11/19/2018

Next Scheduled EDR Contact: 03/04/2019 Data Release Frequency: Quarterly

AIRS: Permitted Facilities Listing

A listing of Air Resources Management permits.

Date of Government Version: 10/29/2018 Date Data Arrived at EDR: 11/01/2018 Date Made Active in Reports: 12/05/2018

Number of Days to Update: 34

Source: Department of Environmental Protection

Telephone: 850-921-9558 Last EDR Contact: 10/29/2018

Next Scheduled EDR Contact: 02/11/2019

Data Release Frequency: Varies

ASBESTOS: Asbestos Notification Listing

Asbestos sites

Date of Government Version: 11/19/2018 Date Data Arrived at EDR: 11/19/2018 Date Made Active in Reports: 12/06/2018

Number of Days to Update: 17

Source: Department of Environmental Protection

Telephone: 850-717-9086 Last EDR Contact: 11/14/2018

Next Scheduled EDR Contact: 03/04/2019 Data Release Frequency: Varies

CLEANUP SITES: DEP Cleanup Sites - Contamination Locator Map Listing

This listing includes the locations of waste cleanup sites from various programs. The source of the cleanup site data includes Hazardous Waste programs, Site Investigation Section, Compliance and Enforcement Tracking, Drycleaning State Funded Cleanup Program (possibly other state funded cleanup), Storage Tank Contamination Monitoring.

Date of Government Version: 10/16/2018 Date Data Arrived at EDR: 10/16/2018 Date Made Active in Reports: 10/29/2018

Number of Days to Update: 13

Source: Department of Environmental Protection

Telephone: 866-282-0787 Last EDR Contact: 11/28/2018

Next Scheduled EDR Contact: 03/11/2019 Data Release Frequency: Quarterly

DEDB: Ethylene Dibromide Database Results

Ethylene dibromide (EDB), a soil fumigant, that has been detected in drinking water wells. The amount found exceeds the maximum contaminant level as stated in Chapter 62-550 or 520. It is a potential threat to public health when present in drinking water.

Date of Government Version: 10/29/2018 Date Data Arrived at EDR: 10/30/2018 Date Made Active in Reports: 12/05/2018

Number of Days to Update: 36

Source: Department of Environmental Protection

Telephone: 850-245-8335 Last EDR Contact: 12/12/2018

Next Scheduled EDR Contact: 04/01/2019 Data Release Frequency: Varies

DRYCLEANERS: Drycleaning Facilities

The Drycleaners database, maintained by the Department of Environmental Protection, provides information about permitted dry cleaner facilities.

Date of Government Version: 10/16/2018 Date Data Arrived at EDR: 10/24/2018 Date Made Active in Reports: 10/29/2018

Number of Days to Update: 5

Source: Department of Environmental Protection

Telephone: 850-245-8927 Last EDR Contact: 10/24/2018

Next Scheduled EDR Contact: 02/04/2019 Data Release Frequency: Semi-Annually

DWM CONTAM: DWM CONTAMINATED SITES

A listing of active or known sites. The listing includes sites that need cleanup but are not actively being working on because the agency currently does not have funding (primarily petroleum and drycleaning).

Date of Government Version: 09/30/2017 Date Data Arrived at EDR: 10/31/2017 Date Made Active in Reports: 01/19/2018

Number of Days to Update: 80

Source: Department of Environmental Protection

Telephone: 850-245-7503 Last EDR Contact: 11/19/2018

Next Scheduled EDR Contact: 01/21/2019 Data Release Frequency: Varies

Financial Assurance 1: Financial Assurance Information Listing

A list of hazardous waste facilities required to provide financial assurance under RCRA.

Date of Government Version: 10/31/2018 Date Data Arrived at EDR: 11/01/2018 Date Made Active in Reports: 12/05/2018

Number of Days to Update: 34

Source: Department of Environmental Protection

Telephone: 850-245-8793 Last EDR Contact: 10/29/2018

Next Scheduled EDR Contact: 02/11/2019 Data Release Frequency: Semi-Annually

Financial Assurance 2: Financial Assurance Information Listing

A listing of financial assurance information for solid waste facilities.

Date of Government Version: 09/28/2018 Date Data Arrived at EDR: 10/30/2018 Date Made Active in Reports: 12/05/2018

Number of Days to Update: 36

Source: Department of Environmental Protection

Telephone: 850-245-8743 Last EDR Contact: 10/29/2018

Next Scheduled EDR Contact: 02/11/2019 Data Release Frequency: Semi-Annually

Financial Assurance 3: Financial Assurance Information Listing

A listing of financial assurance information for storage tanks sites.

Date of Government Version: 10/16/2018 Date Data Arrived at EDR: 10/30/2018 Date Made Active in Reports: 12/06/2018

Number of Days to Update: 37

Source: Department of Environmental Protection

Telephone: 850-245-8853 Last EDR Contact: 10/30/2018

Next Scheduled EDR Contact: 02/11/2019 Data Release Frequency: Quarterly

FL Cattle Dip. Vats: Cattle Dipping Vats

From the 1910's through the 1950's, these vats were filled with an arsenic solution for the control and eradication of the cattle fever tick. Other pesticides, such as DDT, were also widely used. By State law, all cattle, horses, mules, goats, and other susceptible animals were required to be dipped every 14 days. Under certain circumstances, the arsenic and other pesticides remaining at the site may present an environmental or public health hazard.

Date of Government Version: 01/19/2017 Date Data Arrived at EDR: 01/09/2018 Date Made Active in Reports: 01/19/2018

Number of Days to Update: 10

Source: Department of Environmental Protection

Telephone: 850-245-4444 Last EDR Contact: 10/12/2018

Next Scheduled EDR Contact: 01/21/2019 Data Release Frequency: No Update Planned

RESP PARTY: Responsible Party Sites Listing Open, inactive and closed responsible party sites

Date of Government Version: 10/01/2018 Date Data Arrived at EDR: 10/02/2018

Date Made Active in Reports: 10/29/2018 Number of Days to Update: 27

Source: Department of Environmental Protection

Telephone: 850-245-8758 Last EDR Contact: 10/02/2018

Next Scheduled EDR Contact: 01/14/2019 Data Release Frequency: Quarterly

SITE INV SITES: Site Investigation Section Sites Listing

Statewide coverage of Site Investigation Section (SIS) sites. Site Investigation is a Section within the Bureau of Waste Cleanup, Division of Waste Management. SIS provides technical support to FDEP District Waste Cleanup Programs and conducts contamination assessments throughout the state.

Date of Government Version: 11/19/2018 Date Data Arrived at EDR: 11/19/2018 Date Made Active in Reports: 12/06/2018

Number of Days to Update: 17

Source: Department of Environmental Protection

Telephone: 850-245-8953 Last EDR Contact: 11/19/2018

Next Scheduled EDR Contact: 03/04/2019 Data Release Frequency: Quarterly

TIER 2: Tier 2 Facility Listing

A listing of facilities which store or manufacture hazardous materials that submit a chemical inventory report.

Date of Government Version: 12/31/2017 Date Data Arrived at EDR: 07/24/2018 Date Made Active in Reports: 08/22/2018

Number of Days to Update: 29

Source: Department of Environmental Protection

Telephone: 850-413-9970 Last EDR Contact: 12/06/2018

Next Scheduled EDR Contact: 03/25/2019

Data Release Frequency: Varies

UIC: Underground Injection Wells Database Listing

A listing of Class I wells. Class I wells are used to inject hazardous waste, nonhazardous waste, or municipal

waste below the lowermost USDW.

Date of Government Version: 10/22/2018 Date Data Arrived at EDR: 10/23/2018 Date Made Active in Reports: 10/29/2018

Number of Days to Update: 6

Source: Department of Environmental Protection

Telephone: 850-245-8655 Last EDR Contact: 10/22/2018

Next Scheduled EDR Contact: 02/04/2019 Data Release Frequency: Varies

WASTEWATER: Wastewater Facility Regulation Database

Domestic and industrial wastewater facilities.

Date of Government Version: 11/01/2018 Date Data Arrived at EDR: 11/06/2018 Date Made Active in Reports: 12/06/2018

Number of Days to Update: 30

Source: Department of Environmental Protection

Telephone: 850-245-8600 Last EDR Contact: 11/06/2018

Next Scheduled EDR Contact: 02/18/2019 Data Release Frequency: Quarterly

EDR HIGH RISK HISTORICAL RECORDS

EDR Exclusive Records

EDR MGP: EDR Proprietary Manufactured Gas Plants

The EDR Proprietary Manufactured Gas Plant Database includes records of coal gas plants (manufactured gas plants) compiled by EDR's researchers. Manufactured gas sites were used in the United States from the 1800's to 1950's to produce a gas that could be distributed and used as fuel. These plants used whale oil, rosin, coal, or a mixture of coal, oil, and water that also produced a significant amount of waste. Many of the byproducts of the gas production, such as coal tar (oily waste containing volatile and non-volatile chemicals), sludges, oils and other compounds are potentially hazardous to human health and the environment. The byproduct from this process was frequently disposed of directly at the plant site and can remain or spread slowly, serving as a continuous source of soil and groundwater contamination.

Date of Government Version: N/A Date Data Arrived at EDR: N/A Date Made Active in Reports: N/A

Number of Days to Update: N/A

Source: EDR, Inc. Telephone: N/A Last EDR Contact: N/A

Next Scheduled EDR Contact: N/A

Data Release Frequency: No Update Planned

EDR Hist Auto: EDR Exclusive Historical Auto Stations

EDR has searched selected national collections of business directories and has collected listings of potential gas station/filling station/service station sites that were available to EDR researchers. EDR's review was limited to those categories of sources that might, in EDR's opinion, include gas station/filling station/service station establishments. The categories reviewed included, but were not limited to gas, gas station, gasoline station, filling station, auto, automobile repair, auto service station, service station, etc. This database falls within a category of information EDR classifies as "High Risk Historical Records", or HRHR. EDR's HRHR effort presents unique and sometimes proprietary data about past sites and operations that typically create environmental concerns, but may not show up in current government records searches.

Date of Government Version: N/A Date Data Arrived at EDR: N/A Date Made Active in Reports: N/A

Number of Days to Update: N/A

Source: EDR, Inc. Telephone: N/A Last EDR Contact: N/A

Next Scheduled EDR Contact: N/A Data Release Frequency: Varies

EDR Hist Cleaner: EDR Exclusive Historical Cleaners

EDR has searched selected national collections of business directories and has collected listings of potential dry cleaner sites that were available to EDR researchers. EDR's review was limited to those categories of sources that might, in EDR's opinion, include dry cleaning establishments. The categories reviewed included, but were not limited to dry cleaners, cleaners, laundry, laundromat, cleaning/laundry, wash & dry etc. This database falls within a category of information EDR classifies as "High Risk Historical Records", or HRHR. EDR's HRHR effort presents unique and sometimes proprietary data about past sites and operations that typically create environmental concerns, but may not show up in current government records searches.

Source: EDR, Inc.

Date of Government Version: N/A
Date Data Arrived at EDR: N/A
Date Made Active in Reports: N/A
Number of Days to Update: N/A

Telephone: N/A
Last EDR Contact: N/A
Next Scheduled EDR Contact: N/A

Data Release Frequency: Varies

EDR RECOVERED GOVERNMENT ARCHIVES

Exclusive Recovered Govt. Archives

RGA HWS: Recovered Government Archive State Hazardous Waste Facilities List

The EDR Recovered Government Archive State Hazardous Waste database provides a list of SHWS incidents derived from historical databases and includes many records that no longer appear in current government lists. Compiled from Records formerly available from the Department of Environmental Protection in Floridia.

Date of Government Version: N/A
Date Data Arrived at EDR: 07/01/2013
Date Made Active in Reports: 12/30/2013
Number of Days to Update: 182

Source: Department of Environmental Protection Telephone: N/A

Last EDR Contact: 06/01/2012 Next Scheduled EDR Contact: N/A Data Release Frequency: Varies

RGA LF: Recovered Government Archive Solid Waste Facilities List

The EDR Recovered Government Archive Landfill database provides a list of landfills derived from historical databases and includes many records that no longer appear in current government lists. Compiled from Records formerly available from the Department of Environmental Protection in Floridia.

Date of Government Version: N/A
Date Data Arrived at EDR: 07/01/2013
Date Made Active in Reports: 01/10/2014
Number of Days to Update: 193

Source: Department of Environmental Protection Telephone: N/A

Last EDR Contact: 06/01/2012 Next Scheduled EDR Contact: N/A Data Release Frequency: Varies

RGA LUST: Recovered Government Archive Leaking Underground Storage Tank

The EDR Recovered Government Archive Leaking Underground Storage Tank database provides a list of LUST incidents derived from historical databases and includes many records that no longer appear in current government lists. Compiled from Records formerly available from the Department of Environmental Protection in Floridia.

Date of Government Version: N/A
Date Data Arrived at EDR: 07/01/2013
Date Made Active in Reports: 12/30/2013
Number of Days to Update: 182

Source: Department of Environmental Protection

Source: Alachua County Environmental Protection Department

Telephone: N/A

Last EDR Contact: 06/01/2012 Next Scheduled EDR Contact: N/A Data Release Frequency: Varies

Telephone: 352-264-6800

COUNTY RECORDS

ALACHUA COUNTY:

FACILITY LIST ALACHUA: Facility List

List of all regulated facilities in Alachua County.

Date of Government Version: 03/22/2018 Date Data Arrived at EDR: 03/27/2018 Date Made Active in Reports: 04/05/2018

Number of Days to Update: 9 Next Scheduled EDR Contact: 01/07/2019
Data Release Frequency: Annually

BROWARD COUNTY:

AST BROWARD: Aboveground Storage Tanks

Aboveground storage tank locations in Broward County.

Date of Government Version: 06/04/2018 Date Data Arrived at EDR: 06/08/2018 Date Made Active in Reports: 07/12/2018

Number of Days to Update: 34

Source: Broward County Environmental Protection Department

Telephone: 954-818-7509 Last EDR Contact: 11/21/2018

Next Scheduled EDR Contact: 03/21/2019 Data Release Frequency: Varies

HAZMAT BROWARD: Hazardous Material Sites

HM sites use or store greater than 25 gallons of hazardous materials per month.

Date of Government Version: 06/04/2018 Date Data Arrived at EDR: 06/08/2018 Date Made Active in Reports: 07/12/2018

Number of Days to Update: 34

Source: Broward County Environmental Protection Department

Telephone: 954-818-7509 Last EDR Contact: 11/21/2018

Next Scheduled EDR Contact: 03/21/2019 Data Release Frequency: Annually

UST BROWARD: Underground Storage Tanks

All known regulated storage tanks within Broward County, including those tanks that have been closed

Date of Government Version: 06/04/2018 Date Data Arrived at EDR: 06/08/2018 Date Made Active in Reports: 07/12/2018

Number of Days to Update: 34

Source: Broward County Environmental Protection Department

Telephone: 954-818-7509 Last EDR Contact: 11/21/2018

Next Scheduled EDR Contact: 03/11/2019 Data Release Frequency: Varies

HILLSBOROUGH COUNTY:

LF HILLSBOROUGH: Hillsborough County LF Hillsborough county landfill sites.

Date of Government Version: 01/04/2018 Date Data Arrived at EDR: 01/09/2018 Date Made Active in Reports: 01/22/2018

Number of Days to Update: 13

Source: Hillsborough County Environmental Protection Commission

Telephone: 813-627-2600 Last EDR Contact: 10/09/2018

Next Scheduled EDR Contact: 01/21/2019 Data Release Frequency: Varies

MIAMI-DADE COUNTY:

DADE CO AP: Air Permit Sites

Facilities that release or have a potential to release pollutants.

Date of Government Version: 05/29/2018 Date Data Arrived at EDR: 05/30/2018 Date Made Active in Reports: 07/13/2018

Number of Days to Update: 44

Source: Department of Environmental Resources Management

Telephone: 305-372-6755 Last EDR Contact: 11/28/2018

Next Scheduled EDR Contact: 03/11/2019 Data Release Frequency: Semi-Annually

DADE CO AW: Agricultural Waste Listing A listing of agricultural waste sites

Date of Government Version: 08/27/2018 Date Data Arrived at EDR: 08/28/2018 Date Made Active in Reports: 09/20/2018

Number of Days to Update: 23

Source: Miami-Dade County Division of Environmental Resources Management

Telephone: 305-372-6715 Last EDR Contact: 11/28/2018

Next Scheduled EDR Contact: 03/11/2019

Data Release Frequency: Varies

DADE CO LW: Liquid Waste Transporter List

The Liquid Waste Transporter permit regulates the transportation of various types of liquid and solid waste, including hazardous waste, waste oil and oily waste waters, septic and grease trap waste, biomedical waste, spent radiator fluid, photo chemical waste, dry sewage sludge, and other types of non-hazardous industrial waste. The Liquid Waste Transporter permits needed to protect the environment and the public from improperly handled and transported waste.

Date of Government Version: 05/29/2018 Date Data Arrived at EDR: 05/30/2018 Date Made Active in Reports: 07/13/2018

Number of Days to Update: 44

Source: DERM

Telephone: 305-372-6755 Last EDR Contact: 11/28/2018

Next Scheduled EDR Contact: 03/11/2019 Data Release Frequency: Quarterly

DADE GTO: Grease Trap Sites

Any non-residential facility that discharges waste to a sanitary sewer.

Date of Government Version: 05/29/2018 Date Data Arrived at EDR: 05/30/2018 Date Made Active in Reports: 07/17/2018

Number of Days to Update: 48

Source: Dade County Dept. of Env. Resources Mgmt.

Telephone: 305-372-6508 Last EDR Contact: 11/28/2018

Next Scheduled EDR Contact: 03/11/2019 Data Release Frequency: Semi-Annually

DADE MOP: Marine Facilities Operating Permit

What is this permit used for? Miami-Dade County Ordinance 89-104 and Section 24-18 of the Code of Miami-Dade County require the following types of marine facilities to obtain annual operating permits from DERM: All recreational boat docking facilities with ten (10) or more boat slips, moorings, davit spaces, and vessel tie-up spaces.

All boat storage facilities contiguous to tidal waters in Miami-Dade County with ten (10) or more dry storage spaces including boatyards and boat manufacturing facilities.

Date of Government Version: 08/27/2018 Date Data Arrived at EDR: 08/28/2018 Date Made Active in Reports: 09/20/2018

Number of Days to Update: 23

Source: DERM

Telephone: 305-372-3576 Last EDR Contact: 11/28/2018

Next Scheduled EDR Contact: 03/11/2019 Data Release Frequency: Quarterly

DADE MRE: Maimi River Enforcement

The Miami River Enforcement database files were created for facilities and in some instances vessels that were inspected by a workgroup within the Department that was identified as the Miami River Enforcement Group. The files do not all necessarily reflect enforcement cases and some were created for locations that were permitted by other Sections within the Department.

Date of Government Version: 06/05/2013 Date Data Arrived at EDR: 06/06/2013 Date Made Active in Reports: 08/06/2013

Number of Days to Update: 61

Source: DERM

Telephone: 305-372-3576 Last EDR Contact: 11/28/2018

Next Scheduled EDR Contact: 03/11/2019 Data Release Frequency: Quarterly

DADE_HWS: Hazardous Waste Sites

Sites with the potential to generate waste

Date of Government Version: 08/27/2018 Date Data Arrived at EDR: 08/28/2018 Date Made Active in Reports: 09/20/2018

Number of Days to Update: 23

Source: Dade County Department of Environmental Resources Management

Telephone: 305-372-6755 Last EDR Contact: 11/28/2018

Next Scheduled EDR Contact: 03/11/2019 Data Release Frequency: Semi-Annually

DADE_IW2_4: Industrial Waste Type 2-4 Sites

IW2s are facilities having reclaim or recycling systems with no discharges, aboveground holding tanks or spill prevention and countermeasure plans. IW4s are facilities that discharge an effluent to the ground.

Date of Government Version: 08/27/2018 Date Data Arrived at EDR: 08/28/2018 Date Made Active in Reports: 09/20/2018

Number of Days to Update: 23

Source: Department of Environmental Resources Management

Telephone: 305-372-6700 Last EDR Contact: 11/28/2018

Next Scheduled EDR Contact: 03/11/2019 Data Release Frequency: Semi-Annually

DADE_IW5: Industrial Waste Type 5 Sites

Generally these facilities fall under the category of "conditionally exempt small quantity generator" or "small quantity generator".

Date of Government Version: 08/27/2018 Date Data Arrived at EDR: 08/28/2018 Date Made Active in Reports: 09/20/2018

Number of Days to Update: 23

Source: Department of Environmental Resources Management

Telephone: 305-372-6700 Last EDR Contact: 11/28/2018

Next Scheduled EDR Contact: 03/11/2019 Data Release Frequency: Semi-Annually

DADE_IW6: Industrial Waste Type 6

Permits issued to those non-residential land uses located within the major drinking water wellfield protection areas that are not served by sanitary sewers. These facilities do not handle hazardous materials but are regulated because of the env. sensitivity of the areas where they are located.

Date of Government Version: 08/27/2018 Date Data Arrived at EDR: 08/28/2018 Date Made Active in Reports: 09/21/2018

Number of Days to Update: 24

Source: Department of Environmental Resources Management

Telephone: 305-372-6700 Last EDR Contact: 11/28/2018

Next Scheduled EDR Contact: 03/01/2019 Data Release Frequency: Semi-Annually

DADE IWP: Industrial Waste Permit Sites

Facilities that either generate more than 25,000 of wastewater per day to sanitary sewers or are pre-defined by EPA.

Date of Government Version: 08/27/2018 Date Data Arrived at EDR: 08/28/2018 Date Made Active in Reports: 09/21/2018

Number of Days to Update: 24

Source: Department of Environmental Resources Management

Telephone: 305-372-6700 Last EDR Contact: 11/28/2018

Next Scheduled EDR Contact: 03/11/2019 Data Release Frequency: Semi-Annually

ENF: Enforcement Case Tracking System Sites

Enforcement cases monitored by the Dade County Department of Environmental Resources Management.

Date of Government Version: 08/27/2018 Date Data Arrived at EDR: 08/28/2018 Date Made Active in Reports: 09/21/2018

Number of Days to Update: 24

Source: Department of Environmental Resources Management

Telephone: 305-372-6755 Last EDR Contact: 11/28/2018

Next Scheduled EDR Contact: 03/11/2019 Data Release Frequency: Semi-Annually

SPILLS DADE: Fuel Spills Cases

DERM documents fuel spills of sites that are not in a state program.

Date of Government Version: 01/08/2009 Date Data Arrived at EDR: 01/13/2009 Date Made Active in Reports: 02/05/2009

Number of Days to Update: 23

Source: Department of Environmental Resources Management

Telephone: 305-372-6755 Last EDR Contact: 11/28/2018

Next Scheduled EDR Contact: 03/11/2019 Data Release Frequency: Semi-Annually

UST DADE: Storage Tanks

A listing of aboveground and underground storage tank site locations.

Date of Government Version: 08/27/2018 Date Data Arrived at EDR: 08/28/2018 Date Made Active in Reports: 09/21/2018

Number of Days to Update: 24

Source: Department of Environmental Resource Management

Telephone: 305-372-6700 Last EDR Contact: 11/28/2018

Next Scheduled EDR Contact: 03/11/2019 Data Release Frequency: Semi-Annually

PALM BEACH COUNTY:

LF PALM BEACH: Palm Beach County LF

Palm Beach County Inventory of Solid Waste Sites.

Date of Government Version: 09/01/2011 Date Data Arrived at EDR: 09/20/2011 Date Made Active in Reports: 10/10/2011

Number of Days to Update: 20

Source: Palm Beach County Solid Waste Authority

Telephone: 561-640-4000 Last EDR Contact: 12/14/2018

Next Scheduled EDR Contact: 03/25/2019 Data Release Frequency: Varies

OTHER DATABASE(S)

Depending on the geographic area covered by this report, the data provided in these specialty databases may or may not be complete. For example, the existence of wetlands information data in a specific report does not mean that all wetlands in the area covered by the report are included. Moreover, the absence of any reported wetlands information does not necessarily mean that wetlands do not exist in the area covered by the report.

CT MANIFEST: Hazardous Waste Manifest Data

Facility and manifest data. Manifest is a document that lists and tracks hazardous waste from the generator through transporters to a tsd facility.

Date of Government Version: 11/12/2018 Date Data Arrived at EDR: 11/14/2018 Date Made Active in Reports: 12/04/2018

Number of Days to Update: 20

Source: Department of Energy & Environmental Protection

Telephone: 860-424-3375 Last EDR Contact: 11/14/2018

Next Scheduled EDR Contact: 02/25/2019
Data Release Frequency: No Update Planned

NJ MANIFEST: Manifest Information

Hazardous waste manifest information.

Date of Government Version: 12/31/2017 Date Data Arrived at EDR: 07/13/2018 Date Made Active in Reports: 08/01/2018

Number of Days to Update: 19

Source: Department of Environmental Protection

Telephone: N/A

Last EDR Contact: 10/09/2018

Next Scheduled EDR Contact: 01/21/2019 Data Release Frequency: Annually

NY MANIFEST: Facility and Manifest Data

Manifest is a document that lists and tracks hazardous waste from the generator through transporters to a TSD facility.

Date of Government Version: 07/01/2018 Date Data Arrived at EDR: 08/01/2018 Date Made Active in Reports: 08/31/2018

Number of Days to Update: 30

Source: Department of Environmental Conservation

Telephone: 518-402-8651 Last EDR Contact: 10/31/2018

Next Scheduled EDR Contact: 02/11/2019 Data Release Frequency: Quarterly

PA MANIFEST: Manifest Information

Hazardous waste manifest information.

Date of Government Version: 12/31/2017 Date Data Arrived at EDR: 10/23/2018 Date Made Active in Reports: 11/27/2018

Number of Days to Update: 35

Source: Department of Environmental Protection

Telephone: 717-783-8990 Last EDR Contact: 10/15/2018

Next Scheduled EDR Contact: 01/28/2019 Data Release Frequency: Annually

RI MANIFEST: Manifest information

Hazardous waste manifest information

Date of Government Version: 12/31/2017 Date Data Arrived at EDR: 02/23/2018 Date Made Active in Reports: 04/09/2018

Number of Days to Update: 45

Source: Department of Environmental Management

Telephone: 401-222-2797 Last EDR Contact: 11/16/2018

Next Scheduled EDR Contact: 03/04/2019 Data Release Frequency: Annually

WI MANIFEST: Manifest Information

Hazardous waste manifest information.

Date of Government Version: 12/31/2017 Date Data Arrived at EDR: 06/15/2018 Date Made Active in Reports: 07/09/2018

Number of Days to Update: 24

Source: Department of Natural Resources

Telephone: N/A

Last EDR Contact: 12/07/2018

Next Scheduled EDR Contact: 03/25/2019 Data Release Frequency: Annually

Oil/Gas Pipelines

Source: PennWell Corporation

Petroleum Bundle (Crude Oil, Refined Products, Petrochemicals, Gas Liquids (LPG/NGL), and Specialty Gases (Miscellaneous)) N = Natural Gas Bundle (Natural Gas, Gas Liquids (LPG/NGL), and Specialty Gases (Miscellaneous)). This map includes information copyrighted by PennWell Corporation. This information is provided on a best effort basis and PennWell Corporation does not guarantee its accuracy nor warrant its fitness for any particular purpose. Such information has been reprinted with the permission of PennWell.

Electric Power Transmission Line Data

Source: PennWell Corporation

This map includes information copyrighted by PennWell Corporation. This information is provided on a best effort basis and PennWell Corporation does not guarantee its accuracy nor warrant its fitness for any particular purpose. Such information has been reprinted with the permission of PennWell.

Sensitive Receptors: There are individuals deemed sensitive receptors due to their fragile immune systems and special sensitivity to environmental discharges. These sensitive receptors typically include the elderly, the sick, and children. While the location of all sensitive receptors cannot be determined, EDR indicates those buildings and facilities - schools, daycares, hospitals, medical centers, and nursing homes - where individuals who are sensitive receptors are likely to be located.

AHA Hospitals:

Source: American Hospital Association, Inc.

Telephone: 312-280-5991

The database includes a listing of hospitals based on the American Hospital Association's annual survey of hospitals.

Medical Centers: Provider of Services Listing

Source: Centers for Medicare & Medicaid Services

Telephone: 410-786-3000

A listing of hospitals with Medicare provider number, produced by Centers of Medicare & Medicaid Services,

a federal agency within the U.S. Department of Health and Human Services.

Nursing Homes

Source: National Institutes of Health

Telephone: 301-594-6248

Information on Medicare and Medicaid certified nursing homes in the United States.

Public Schools

Source: National Center for Education Statistics

Telephone: 202-502-7300

The National Center for Education Statistics' primary database on elementary

and secondary public education in the United States. It is a comprehensive, annual, national statistical database of all public elementary and secondary schools and school districts, which contains data that are comparable across all states.

Private Schools

Source: National Center for Education Statistics

Telephone: 202-502-7300

The National Center for Education Statistics' primary database on private school locations in the United States.

Daycare Centers: Department of Children & Families

Source: Provider Information Telephone: 850-488-4900

Flood Zone Data: This data was obtained from the Federal Emergency Management Agency (FEMA). It depicts 100-year and 500-year flood zones as defined by FEMA. It includes the National Flood Hazard Layer (NFHL) which incorporates Flood Insurance Rate Map (FIRM) data and Q3 data from FEMA in areas not covered by NFHL.

Source: FEMA

Telephone: 877-336-2627

Date of Government Version: 2003, 2015

NWI: National Wetlands Inventory. This data, available in select counties across the country, was obtained by EDR in 2002, 2005 and 2010 from the U.S. Fish and Wildlife Service.

State Wetlands Data: Wetlands Inventory

Source: Department of Environmental Protection

Telephone: 850-245-8238

Current USGS 7.5 Minute Topographic Map Source: U.S. Geological Survey

STREET AND ADDRESS INFORMATION

© 2015 TomTom North America, Inc. All rights reserved. This material is proprietary and the subject of copyright protection and other intellectual property rights owned by or licensed to Tele Atlas North America, Inc. The use of this material is subject to the terms of a license agreement. You will be held liable for any unauthorized copying or disclosure of this material.

GEOCHECK ®- PHYSICAL SETTING SOURCE ADDENDUM

TARGET PROPERTY ADDRESS

KEY WEST CITIZEN 3420 NORTHSIDE DR KEY WEST, FL 33040

TARGET PROPERTY COORDINATES

Latitude (North): 24.569345 - 24° 34' 9.64" Longitude (West): 81.76177 - 81° 45' 42.37"

Universal Tranverse Mercator: Zone 17 UTM X (Meters): 422861.4 UTM Y (Meters): 2717320.8

Elevation: 1 ft. above sea level

USGS TOPOGRAPHIC MAP

Target Property Map: 5656373 KEY WEST, FL

Version Date: 2012

East Map: 5655612 BOCA CHICA KEY, FL

Version Date: 2012

EDR's GeoCheck Physical Setting Source Addendum is provided to assist the environmental professional in forming an opinion about the impact of potential contaminant migration.

Assessment of the impact of contaminant migration generally has two principle investigative components:

- 1. Groundwater flow direction, and
- 2. Groundwater flow velocity.

Groundwater flow direction may be impacted by surface topography, hydrology, hydrogeology, characteristics of the soil, and nearby wells. Groundwater flow velocity is generally impacted by the nature of the geologic strata.

GEOCHECK® - PHYSICAL SETTING SOURCE SUMMARY

GROUNDWATER FLOW DIRECTION INFORMATION

Groundwater flow direction for a particular site is best determined by a qualified environmental professional using site-specific well data. If such data is not reasonably ascertainable, it may be necessary to rely on other sources of information, such as surface topographic information, hydrologic information, hydrogeologic data collected on nearby properties, and regional groundwater flow information (from deep aquifers).

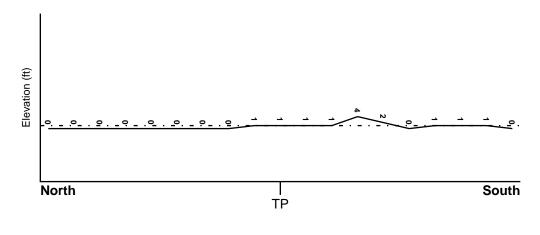
TOPOGRAPHIC INFORMATION

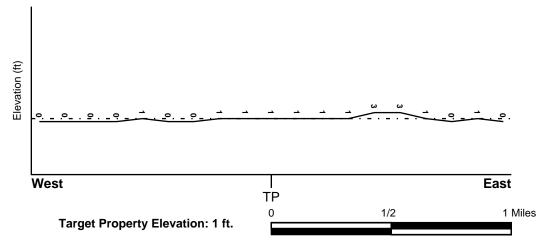
Surface topography may be indicative of the direction of surficial groundwater flow. This information can be used to assist the environmental professional in forming an opinion about the impact of nearby contaminated properties or, should contamination exist on the target property, what downgradient sites might be impacted.

TARGET PROPERTY TOPOGRAPHY

General Topographic Gradient: General North

SURROUNDING TOPOGRAPHY: ELEVATION PROFILES





Source: Topography has been determined from the USGS 7.5' Digital Elevation Model and should be evaluated on a relative (not an absolute) basis. Relative elevation information between sites of close proximity should be field verified.

HYDROLOGIC INFORMATION

Surface water can act as a hydrologic barrier to groundwater flow. Such hydrologic information can be used to assist the environmental professional in forming an opinion about the impact of nearby contaminated properties or, should contamination exist on the target property, what downgradient sites might be impacted.

Refer to the Physical Setting Source Map following this summary for hydrologic information (major waterways and bodies of water).

FEMA FLOOD ZONE

Flood Plain Panel at Target Property FEMA Source Type

12087C1509K FEMA FIRM Flood data

Additional Panels in search area: FEMA Source Type

12087C1528KFEMA FIRM Flood data12087C1517KFEMA FIRM Flood data12087C1536KFEMA FIRM Flood data

NATIONAL WETLAND INVENTORY

NWI Quad at Target Property Data Coverage

KEY WEST YES - refer to the Overview Map and Detail Map

HYDROGEOLOGIC INFORMATION

Hydrogeologic information obtained by installation of wells on a specific site can often be an indicator of groundwater flow direction in the immediate area. Such hydrogeologic information can be used to assist the environmental professional in forming an opinion about the impact of nearby contaminated properties or, should contamination exist on the target property, what downgradient sites might be impacted.

Site-Specific Hydrogeological Data*:

Search Radius: 1.25 miles Status: Not found

AQUIFLOW®

Search Radius: 1.000 Mile.

EDR has developed the AQUIFLOW Information System to provide data on the general direction of groundwater flow at specific points. EDR has reviewed reports submitted by environmental professionals to regulatory authorities at select sites and has extracted the date of the report, groundwater flow direction as determined hydrogeologically, and the depth to water table.

LOCATION GENERAL DIRECTION

MAP ID FROM TP GROUNDWATER FLOW

Not Reported

GROUNDWATER FLOW VELOCITY INFORMATION

Groundwater flow velocity information for a particular site is best determined by a qualified environmental professional using site specific geologic and soil strata data. If such data are not reasonably ascertainable, it may be necessary to rely on other sources of information, including geologic age identification, rock stratigraphic unit and soil characteristics data collected on nearby properties and regional soil information. In general, contaminant plumes move more quickly through sandy-gravelly types of soils than silty-clayey types of soils.

GEOLOGIC INFORMATION IN GENERAL AREA OF TARGET PROPERTY

Geologic information can be used by the environmental professional in forming an opinion about the relative speed at which contaminant migration may be occurring.

ROCK STRATIGRAPHIC UNIT

GEOLOGIC AGE IDENTIFICATION

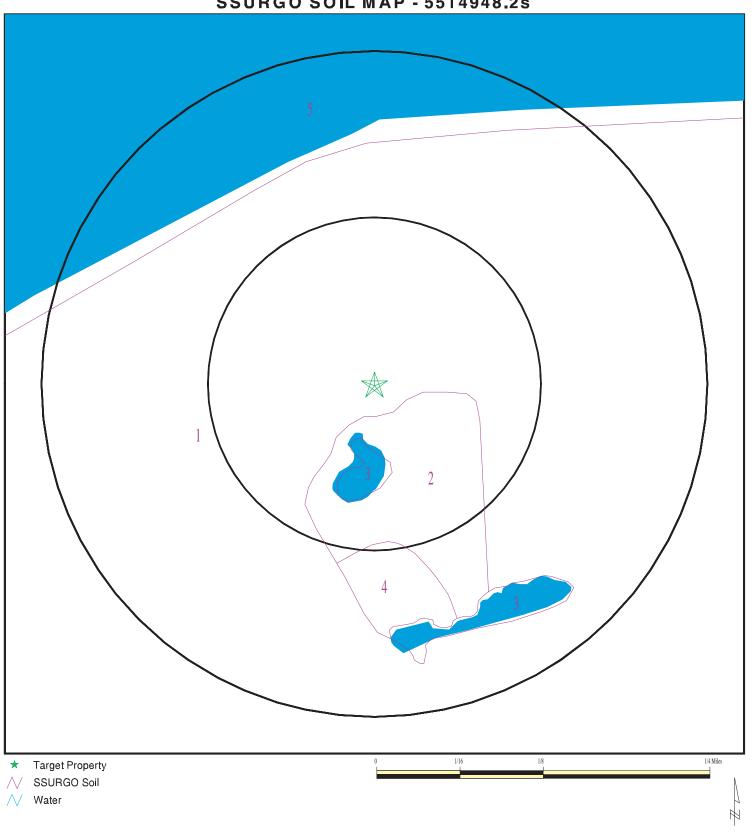
Era: Cenozoic Category: Stratifed Sequence

System: Quaternary Series: Pleistocene

Code: Qp (decoded above as Era, System & Series)

Geologic Age and Rock Stratigraphic Unit Source: P.G. Schruben, R.E. Arndt and W.J. Bawiec, Geology of the Conterminous U.S. at 1:2,500,000 Scale - a digital representation of the 1974 P.B. King and H.M. Beikman Map, USGS Digital Data Series DDS - 11 (1994).

SSURGO SOIL MAP - 5514948.2s



SITE NAME: Key West Citizen ADDRESS: 3420 Northside Dr Key West FL 33040 24.569345 / 81.76177

LAT/LONG:

CLIENT: Tetra Tech Inc. CONTACT: Shauna Stotler INQUIRY #: 5514948.2s

DATE: December 18, 2018 10:48 am

DOMINANT SOIL COMPOSITION IN GENERAL AREA OF TARGET PROPERTY

The U.S. Department of Agriculture's (USDA) Soil Conservation Service (SCS) leads the National Cooperative Soil Survey (NCSS) and is responsible for collecting, storing, maintaining and distributing soil survey information for privately owned lands in the United States. A soil map in a soil survey is a representation of soil patterns in a landscape. The following information is based on Soil Conservation Service SSURGO data.

Soil Map ID: 1

Soil Component Name: Urban land

Soil Surface Texture: variable

Hydrologic Group: Class D - Very slow infiltration rates. Soils are clayey, have a high

water table, or are shallow to an impervious layer.

Soil Drainage Class:

Hydric Status: Partially hydric

Corrosion Potential - Uncoated Steel: Not Reported

Depth to Bedrock Min: > 0 inches

Depth to Watertable Min: > 0 inches

	Soil Layer Information						
	Boui	ndary		Classification		Saturated hydraulic	
Layer	Upper	Lower	Soil Texture Class	AASHTO Group	Unified Soil	conductivity Soil Reaction (pH)	
1	5 inches	5 inches	variable	Not reported	Not reported	Max: Min:	Max: Min:
2	0 inches	5 inches		Not reported	Not reported	Max: Min:	Max: Min:

Soil Map ID: 2

Soil Component Name: Rock outcrop

Soil Surface Texture: bedrock

Hydrologic Group: Class D - Very slow infiltration rates. Soils are clayey, have a high

water table, or are shallow to an impervious layer.

Soil Drainage Class:

Hydric Status: Partially hydric

Corrosion Potential - Uncoated Steel: Not Reported

Depth to Bedrock Min: > 0 inches

Depth to Watertable Min: > 8 inches

Soil Layer Information							
Boundary				(ilassification		Saturated hydraulic	
Layer	Upper	Lower	Soil Texture Class	AASHTO Group	Unified Soil		Soil Reaction (pH)
1	0 inches	59 inches	bedrock	Not reported	Not reported	Max: Min:	Max: Min:

Soil Map ID: 3

Soil Component Name: Water

Soil Surface Texture: bedrock

Hydrologic Group: Class D - Very slow infiltration rates. Soils are clayey, have a high

water table, or are shallow to an impervious layer.

Soil Drainage Class: Hydric Status: Not hydric

Corrosion Potential - Uncoated Steel: Not Reported

Depth to Bedrock Min: > 0 inches

Depth to Watertable Min: > 0 inches

No Layer Information available.

Soil Map ID: 4

Soil Component Name: Saddlebunch
Soil Surface Texture: marly silt loam

Hydrologic Group: Class D - Very slow infiltration rates. Soils are clayey, have a high

water table, or are shallow to an impervious layer.

Soil Drainage Class: Somewhat poorly drained

Hydric Status: Partially hydric

Corrosion Potential - Uncoated Steel: High

Depth to Bedrock Min: > 0 inches

Depth to Watertable Min: > 23 inches

	Soil Layer Information						
	Boundary			Classification		Saturated hydraulic	
Layer	Upper	Lower	Soil Texture Class	AASHTO Group	Unified Soil	conductivity	Soil Reaction (pH)
1	0 inches	16 inches	marly silt loam	Silt-Clay Materials (more than 35 pct. passing No. 200), Silty Soils.	Not reported	Max: 141 Min: 14	Max: Min:
2	16 inches	16 inches	bedrock	Silt-Clay Materials (more than 35 pct. passing No. 200), Silty Soils.	Not reported	Max: 141 Min: 14	Max: Min:

Soil Map ID: 5

Soil Component Name: Waters of the Atlantic Ocean

Soil Surface Texture: water

Hydrologic Group: Class D - Very slow infiltration rates. Soils are clayey, have a high

water table, or are shallow to an impervious layer.

Soil Drainage Class: Hydric Status: Not hydric

Corrosion Potential - Uncoated Steel: Not Reported

Depth to Bedrock Min: > 0 inches

Depth to Watertable Min: > 0 inches

Soil Layer Information							
Boundary					Classification		
Layer	Upper	Lower	Soil Texture Class	AASHTO Group	Unified Soil	hydraulic conductivity micro m/sec	Soil Reaction (pH)
1	0 inches	0 inches	water	Not reported	Not reported	Max: Min:	Max: Min:

LOCAL / REGIONAL WATER AGENCY RECORDS

EDR Local/Regional Water Agency records provide water well information to assist the environmental professional in assessing sources that may impact ground water flow direction, and in forming an opinion about the impact of contaminant migration on nearby drinking water wells.

WELL SEARCH DISTANCE INFORMATION

DATABASE SEARCH DISTANCE (miles)

Federal USGS

Federal FRDS PWS Nearest PWS within 1 mile

State Database 1.000

FEDERAL USGS WELL INFORMATION

ELL ID	LOCATION FROM TP
GGS40000232128	1/4 - 1/2 Mile SE
SGS40000232127	1/4 - 1/2 Mile SSW
GS40000232126	1/4 - 1/2 Mile SSW
3	GS40000232128 GS40000232127

FEDERAL FRDS PUBLIC WATER SUPPLY SYSTEM INFORMATION

LOCATION MAP ID WELL ID FROM TP

No PWS System Found

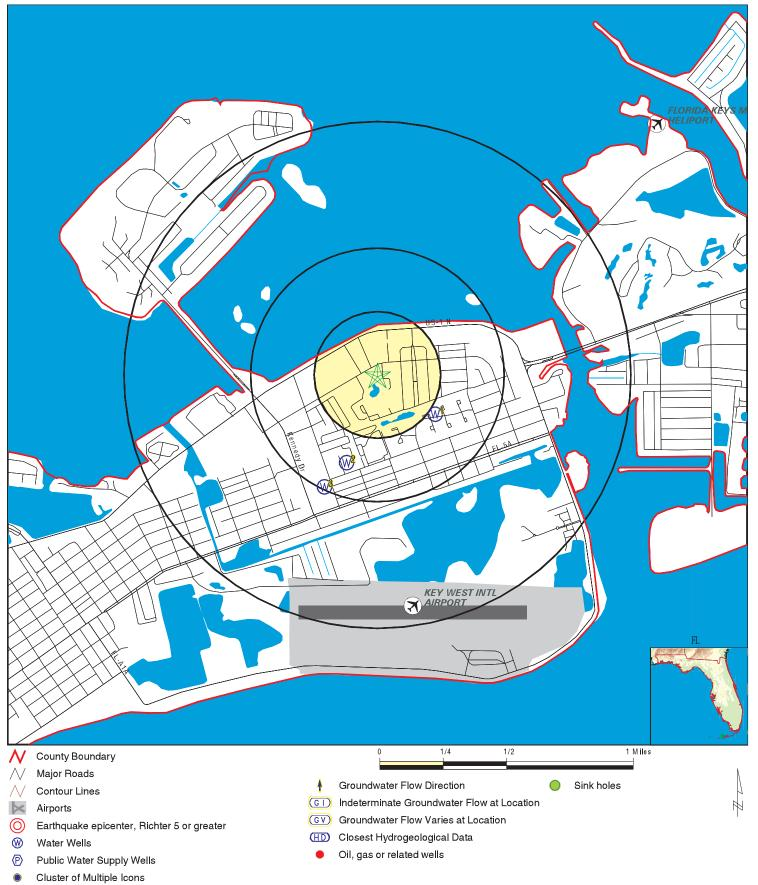
Note: PWS System location is not always the same as well location.

STATE DATABASE WELL INFORMATION

LOCATION MAP ID WELL ID FROM TP

No Wells Found

PHYSICAL SETTING SOURCE MAP - 5514948.2s



No contour lines were detected within this map area.

SITE NAME: Key West Citizen ADDRESS: 3420 Northside Dr CLIENT: CONTACT: Tetra Tech Inc. Shauna Stotler Key West FL 33040 INQUIRY#: 5514948.2s LAT/LONG: 24.569345 / 81.76177

DATE: December 18, 2018 10:48 am

GEOCHECK®- PHYSICAL SETTING SOURCE MAP FINDINGS

Map ID Direction Distance

Elevation Database EDR ID Number

SE 1/4 - 1/2 Mile

Higher

FED USGS USGS40000232128

Well

03090203

USGS Florida Water Science Center

USGS40000232127

Organization ID:

Monitor Location:

Description:

Drainage Area:

Contrib Drainage Area:

Aquifer:

Aquifer Type:

USGS-FL

MO - 158

Not Reported

Not Reported

Not Reported

Not Reported

Not Reported

Not Reported

25

Not Reported

Drainage Area Units:
Contrib Drainage Area Unts:
Formation Type:
Construction Date:

Not Reported
Not Reported
Not Reported
Not Reported

Well Depth Units: ft

Organization Name:

Type:

HUC:

Well Hole Depth Units: Not Reported

FED USGS

2 SSW 1/4 - 1/2 Mile Higher

Well Depth:

Well Hole Depth:

Organization ID: USGS-FL Organization Name: USGS Florida Water Science Center Monitor Location: S - 624 Type: Well HUC: 03090203 Description: Not Reported Drainage Area: Not Reported Drainage Area Units: Not Reported Contrib Drainage Area: Not Reported Contrib Drainage Area Unts: Not Reported Aquifer: Not Reported Formation Type: Not Reported Aquifer Type: Not Reported Construction Date: Not Reported Well Depth: Not Reported Well Depth Units: Not Reported Well Hole Depth: Not Reported Well Hole Depth Units: Not Reported

3 SSW 1/4 - 1/2 Mile Higher

Well Hole Depth:

FED USGS USGS40000232126

Organization ID:

Moritor Location:

Description:

Drainage Area:

Contrib Drainage Area:

Aquifer:

Aquifer Type:

Well Depth:

USGS-FL

MO - 157

Not Reported

Not Reported

Not Reported

Not Reported

Not Reported

Not Reported

27

Not Reported

Organization Name:
Type:
HUC:
Drainage Area Units:
Contrib Drainage Area Unts:
Formation Type:
Construction Date:
USGS Florida Water Science Center
Well
03090203
Not Reported
Not Reported
Not Reported
Not Reported

Well Depth Units: ft

Well Hole Depth Units: Not Reported

TC5514948.2s Page A-11

GEOCHECK®- PHYSICAL SETTING SOURCE MAP FINDINGS RADON

AREA RADON INFORMATION

State Database: FL Radon

Radon Test Results

Zip	Total Buildings	% of sites>4pCi/L	Data Source
_			
33040	16	0.0	Certified Residential Database
33040	41	7.3	Mandatory Non-Residential Database

Federal EPA Radon Zone for MONROE County: 3

Note: Zone 1 indoor average level > 4 pCi/L.

: Zone 2 indoor average level >= 2 pCi/L and <= 4 pCi/L.

: Zone 3 indoor average level < 2 pCi/L.

Federal Area Radon Information for MONROE COUNTY, FL

Number of sites tested: 11

 Area
 Average Activity
 % <4 pCi/L</th>
 % 4-20 pCi/L
 % >20 pCi/L

 Living Area
 0.630 pCi/L
 100%
 0%
 0%

Basement Not Reported Not Reported Not Reported Not Reported

PHYSICAL SETTING SOURCE RECORDS SEARCHED

TOPOGRAPHIC INFORMATION

USGS 7.5' Digital Elevation Model (DEM)

Source: United States Geologic Survey

EDR acquired the USGS 7.5' Digital Elevation Model in 2002 and updated it in 2006. The 7.5 minute DEM corresponds to the USGS 1:24,000- and 1:25,000-scale topographic quadrangle maps. The DEM provides elevation data with consistent elevation units and projection.

Current USGS 7.5 Minute Topographic Map Source: U.S. Geological Survey

HYDROLOGIC INFORMATION

Flood Zone Data: This data was obtained from the Federal Emergency Management Agency (FEMA). It depicts 100-year and 500-year flood zones as defined by FEMA. It includes the National Flood Hazard Layer (NFHL) which incorporates Flood Insurance Rate Map (FIRM) data and Q3 data from FEMA in areas not covered by NFHL.

Source: FEMA

Telephone: 877-336-2627

Date of Government Version: 2003, 2015

NWI: National Wetlands Inventory. This data, available in select counties across the country, was obtained by EDR in 2002, 2005 and 2010 from the U.S. Fish and Wildlife Service.

State Wetlands Data: Wetlands Inventory

Source: Department of Environmental Protection

Telephone: 850-245-8238

HYDROGEOLOGIC INFORMATION

AQUIFLOW^R Information System

Source: EDR proprietary database of groundwater flow information

EDR has developed the AQUIFLOW Information System (AIS) to provide data on the general direction of groundwater flow at specific points. EDR has reviewed reports submitted to regulatory authorities at select sites and has extracted the date of the report, hydrogeologically determined groundwater flow direction and depth to water table information.

GEOLOGIC INFORMATION

Geologic Age and Rock Stratigraphic Unit

Source: P.G. Schruben, R.E. Arndt and W.J. Bawiec, Geology of the Conterminous U.S. at 1:2,500,000 Scale - A digital representation of the 1974 P.B. King and H.M. Beikman Map, USGS Digital Data Series DDS - 11 (1994).

STATSGO: State Soil Geographic Database

Source: Department of Agriculture, Natural Resources Conservation Service (NRCS)

The U.S. Department of Agriculture's (USDA) Natural Resources Conservation Service (NRCS) leads the national Conservation Soil Survey (NCSS) and is responsible for collecting, storing, maintaining and distributing soil survey information for privately owned lands in the United States. A soil map in a soil survey is a representation of soil patterns in a landscape. Soil maps for STATSGO are compiled by generalizing more detailed (SSURGO) soil survey maps.

SSURGO: Soil Survey Geographic Database

Source: Department of Agriculture, Natural Resources Conservation Service (NRCS)

Telephone: 800-672-5559

SSURGO is the most detailed level of mapping done by the Natural Resources Conservation Service, mapping scales generally range from 1:12,000 to 1:63,360. Field mapping methods using national standards are used to construct the soil maps in the Soil Survey Geographic (SSURGO) database. SSURGO digitizing duplicates the original soil survey maps. This level of mapping is designed for use by landowners, townships and county natural resource planning and management.

PHYSICAL SETTING SOURCE RECORDS SEARCHED

LOCAL / REGIONAL WATER AGENCY RECORDS

FEDERAL WATER WELLS

PWS: Public Water Systems

Source: EPA/Office of Drinking Water

Telephone: 202-564-3750

Public Water System data from the Federal Reporting Data System. A PWS is any water system which provides water to at least 25 people for at least 60 days annually. PWSs provide water from wells, rivers and other sources.

PWS ENF: Public Water Systems Violation and Enforcement Data

Source: EPA/Office of Drinking Water

Telephone: 202-564-3750

Violation and Enforcement data for Public Water Systems from the Safe Drinking Water Information System (SDWIS) after August 1995. Prior to August 1995, the data came from the Federal Reporting Data System (FRDS).

USGS Water Wells: USGS National Water Inventory System (NWIS)

This database contains descriptive information on sites where the USGS collects or has collected data on surface water and/or groundwater. The groundwater data includes information on wells, springs, and other sources of groundwater.

STATE RECORDS

Well Construction Permitting Database

Source: Northwest Florida Water Management District

Telephone: 850-539-5999

Consumptive Use Permit Well Database

Source: St. Johns River Water Management District

Telephone: 386-329-4841

DEP GWIS - Generalized Water Information System Well Data

Source: Department of Environmental Protection

Telephone: 850-245-8507

Data collected for the Watershed Monitoring Section of the Department of Environmental Protection.

DOH and DEP Historic Study of Private Wells

Source: Department of Environmental Protection

Telephone: 850-559-0901

Historic database for private supply wells.

Permitted Well Location Database

Source: South Florida Water Management District

Telephone: 561-682-6877

Super Act Program Well Data Source: Department of Health Telephone: 850-245-4250

This table consists of data relating to all privately and publicly owned potable wells investigated as part of the SUPER Act program. The Florida Department of Health's SUPER Act Program (per Chapter 376.3071(4)(g), Florida Statutes), was given authority to provide field and laboratory services, toxicological risk assessments, investigations of drinking water contamination complaints and education of the public.

Water Well Location Information

Source: Suwannee River Water Management District

Telephone: 386-796-7211

Water Well Permit Database

Source: Southwest Water Management District

Telephone: 352-796-7211

PHYSICAL SETTING SOURCE RECORDS SEARCHED

OTHER STATE DATABASE INFORMATION

Oil and Gas Permit Database

Source: Department of Environmental Protection

Telephone: 850-245-3194

Locations of all permitted wells in the state of Florida.

Florida Sinkholes

Source: Department of Environmental Protection, Geological Survey

Telephone:

The sinkhole data was gathered by the Florida Sinkhole Research Institute, University of Florida.

RADON

State Database: FL Radon Source: Department of Health Telephone: 850-245-4288 Zip Code Based Radon Data

Area Radon Information Source: USGS

Telephone: 703-356-4020

The National Radon Database has been developed by the U.S. Environmental Protection Agency

(USEPA) and is a compilation of the EPA/State Residential Radon Survey and the National Residential Radon Survey. The study covers the years 1986 - 1992. Where necessary data has been supplemented by information collected at

private sources such as universities and research institutions.

EPA Radon Zones

Source: EPA

Telephone: 703-356-4020

Sections 307 & 309 of IRAA directed EPA to list and identify areas of U.S. with the potential for elevated indoor

radon levels.

OTHER

Airport Landing Facilities: Private and public use landing facilities

Source: Federal Aviation Administration, 800-457-6656

Epicenters: World earthquake epicenters, Richter 5 or greater

Source: Department of Commerce, National Oceanic and Atmospheric Administration

Earthquake Fault Lines: The fault lines displayed on EDR's Topographic map are digitized quaternary faultlines, prepared

in 1975 by the United State Geological Survey

STREET AND ADDRESS INFORMATION

© 2015 TomTom North America, Inc. All rights reserved. This material is proprietary and the subject of copyright protection and other intellectual property rights owned by or licensed to Tele Atlas North America, Inc. The use of this material is subject to the terms of a license agreement. You will be held liable for any unauthorized copying or disclosure of this material.

Key West Citizen 3420 Northside Dr Key West, FL 33040

Inquiry Number: 5514948.4

December 18, 2018

EDR Historical Topo Map Report

with QuadMatch™



EDR Historical Topo Map Report

12/18/18

Site Name: Client Name:

Key West Citizen

3420 Northside Dr

Key West, FL 33040

EDR Inquiry # 5514948.4

Tetra Tech Inc.

900 Trail Ridge Road

Aiken, SC 29803

Contact: Shauna Stotler



EDR Topographic Map Library has been searched by EDR and maps covering the target property location as provided by Tetra Tech Inc. were identified for the years listed below. EDR's Historical Topo Map Report is designed to assist professionals in evaluating potential liability on a target property resulting from past activities. EDRs Historical Topo Map Report includes a search of a collection of public and private color historical topographic maps, dating back to the late 1800s.

Search Resu	ults:	Coordinates:	Coordinates:		
P.O.#	NA	Latitude:	24.569345 24° 34' 10" North		
Project:	Key West Citizen	Longitude:	-81.76177 -81° 45' 42" West		
-	•	UTM Zone:	Zone 17 North		
		UTM X Meters:	422862.74		
		UTM Y Meters:	2717476.53		
		Elevation:	1.00' above sea level		

Maps Provided:

2012

1979

1971

1962

1943

Disclaimer - Copyright and Trademark Notice

This Report contains certain information obtained from a variety of public and other sources reasonably available to Environmental Data Resources, Inc. It cannot be concluded from this Report that coverage information for the target and surrounding properties does not exist from other sources. NO WARRANTY EXPRESSED OR IMPLIED, IS MADE WHATSOEVER IN CONNECTION WITH THIS REPORT. ENVIRONMENTAL DATA RESOURCES, INC. SPECIFICALLY DISCLAIMS THE MAKING OF ANY SUCH WARRANTIES, INCLUDING WITHOUT LIMITATION, MERCHANTABILITY OR FITNESS FOR A PARTICULAR USE OR PURPOSE. ALL RISK IS ASSUMED BY THE USER. IN NO EVENT SHALL ENVIRONMENTAL DATA RESOURCES, INC. BE LIABLE TO ANYONE, WHETHER ARISING OUT OF ERRORS OR OMISSIONS, NEGLIGENCE, ACCIDENT OR ANY OTHER CAUSE, FOR ANY LOSS OF DAMAGE, INCLUDING, WITHOUT LIMITATION, SPECIAL, INCIDENTAL, CONSEQUENTIAL, OR EXEMPLARY DAMAGES. ANY LIABILITY ON THE PART OF ENVIRONMENTAL DATA RESOURCES, INC. IS STRICTLY LIMITED TO A REFUND OF THE AMOUNT PAID FOR THIS REPORT. Purchaser accepts this Report "AS IS". Any analyses, estimates, ratings, environmental risk levels or risk codes provided in this Report are provided for illustrative purposes only, and are not intended to provide, nor should they be interpreted as providing any facts regarding, or prediction or forecast of, any environmental risk for any property. Only a Phase I Environmental Site Assessment performed by an environmental professional can provide information regarding the environmental risk for any property. Additionally, the information provided in this Report is not to be construed as legal advice.

Copyright 2018 by Environmental Data Resources, Inc. All rights reserved. Reproduction in any media or format, in whole or in part, of any report or map of Environmental Data Resources, Inc., or its affiliates, is prohibited without prior written permission.

EDR and its logos (including Sanborn and Sanborn Map) are trademarks of Environmental Data Resources, Inc. or its affiliates. All other trademarks used herein are the property of their respective owners.

Topo Sheet Key

This EDR Topo Map Report is based upon the following USGS topographic map sheets.

2012 Source Sheets



Key West 2012 7.5-minute, 24000



Boca Chica Key 2012 7.5-minute, 24000

1979 Source Sheets



KEY WEST 1979 15-minute, 50000

1971 Source Sheets



Boca Chica Key 1971 7.5-minute, 24000 Aerial Photo Revised 1970



Key West 1971 7.5-minute, 24000 Aerial Photo Revised 1971

1962 Source Sheets



Key West 1962 7.5-minute, 24000

Topo Sheet Key

This EDR Topo Map Report is based upon the following USGS topographic map sheets.

1943 Source Sheets



Boca Chica 1943 7.5-minute, 24000



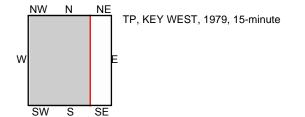
Key West 1943 7.5-minute, 24000

SW

S

SE

White Street



0 Miles 0.25 0.5 1 1.5

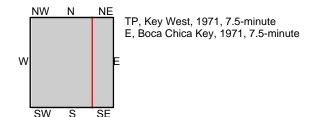
SITE NAME: Key West Citizen ADDRESS: 3420 Northside Dr

Key West, FL 33040









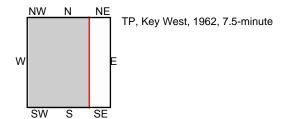
0 Miles 0.25 0.5 1 1.5

SITE NAME: Key West Citizen ADDRESS: 3420 Northside Dr

Key West, FL 33040







0 Miles 0.25 0.5 1 1.5

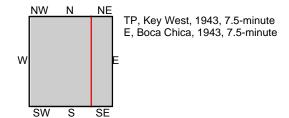
SITE NAME: Key West Citizen ADDRESS: 3420 Northside Dr

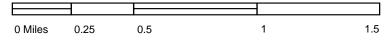
Key West, FL 33040











SITE NAME: Key West Citizen ADDRESS: 3420 Northside Dr

Key West, FL 33040



Key West Citizen

3420 Northside Dr Key West, FL 33040

Inquiry Number: 5514948.8

December 18, 2018

The EDR Aerial Photo Decade Package



EDR Aerial Photo Decade Package

12/18/18

Site Name: Client Name:

Key West Citizen

3420 Northside Dr

Sey West, FL 33040

EDR Inquiry # 5514948.8

Tetra Tech Inc.

900 Trail Ridge Road

Aiken, SC 29803

Contact: Shauna Stotler



Environmental Data Resources, Inc. (EDR) Aerial Photo Decade Package is a screening tool designed to assist environmental professionals in evaluating potential liability on a target property resulting from past activities. EDR's professional researchers provide digitally reproduced historical aerial photographs, and when available, provide one photo per decade.

Search Results:

<u>Year</u>	<u>Scale</u>	<u>Details</u>	Source
2017	1"=500'	Flight Year: 2017	USDA/NAIP
2013	1"=500'	Flight Year: 2013	USDA/NAIP
2010	1"=500'	Flight Year: 2010	USDA/NAIP
2007	1"=500'	Flight Year: 2007	USDA/NAIP
1999	1"=500'	Acquisition Date: February 25, 1999	USGS/DOQQ
1985	1"=500'	Flight Date: December 30, 1985	FDOT
1971	1"=500'	Flight Date: March 09, 1971	FDOT
1963	1"=500'	Flight Date: November 15, 1963	FDOT
1959	1"=500'	Flight Date: February 22, 1959	FDOT


When delivered electronically by EDR, the aerial photo images included with this report are for ONE TIME USE ONLY. Further reproduction of these aerial photo images is prohibited without permission from EDR. For more information contact your EDR Account Executive.


Disclaimer - Copyright and Trademark Notice


This Report contains certain information obtained from a variety of public and other sources reasonably available to Environmental Data Resources, Inc. It cannot be concluded from this Report that coverage information for the target and surrounding properties does not exist from other sources. NO WARRANTY EXPRESSED OR IMPLIED, IS MADE WHATSOEVER IN CONNECTION WITH THIS REPORT. ENVIRONMENTAL DATA RESOURCES, INC. SPECIFICALLY DISCLAIMS THE MAKING OF ANY SUCH WARRANTIES, INCLUDING WITHOUT LIMITATION, MERCHANTABILITY OR FITNESS FOR A PARTICULAR USE OR PURPOSE. ALL RISK IS ASSUMED BY THE USER. IN NO EVENT SHALL ENVIRONMENTAL DATA RESOURCES, INC. BE LIABLE TO ANYONE, WHETHER ARISING OUT OF ERRORS OR OMISSIONS, NEGLIGENCE, ACCIDENT OR ANY OTHER CAUSE, FOR ANY LOSS OF DAMAGE, INCLUDING, WITHOUT LIMITATION, SPECIAL, INCIDENTAL, CONSEQUENTIAL, OR EXEMPLARY DAMAGES. ANY LIABILITY ON THE PART OF ENVIRONMENTAL DATA RESOURCES, INC. IS STRICTLY LIMITED TO A REFUND OF THE AMOUNT PAID FOR THIS REPORT. Purchaser accepts this Report "AS IS". Any analyses, estimates, ratings, environmental risk levels or risk codes provided in this Report are provided for illustrative purposes only, and are not intended to provide, nor should they be interpreted as providing any facts regarding, or prediction or forecast of, any environmental risk for any property. Only a Phase I Environmental Site Assessment performed by an environmental professional can provide information regarding the environmental risk for any property. Additionally, the information provided in this Report is not to be construed as legal advice.


Copyright 2018 by Environmental Data Resources, Inc. All rights reserved. Reproduction in any media or format, in whole or in part, of any report or map of Environmental Data Resources, Inc., or its affiliates, is prohibited without prior written permission.

EDR and its logos (including Sanborn and Sanborn Map) are trademarks of Environmental Data Resources, Inc. or its affiliates. All other trademarks used herein are the property of their respective owners.



















Key West Citizen 3420 Northside Dr

Key West, FL 33040

Inquiry Number: 5514948.5

December 21, 2018

The EDR-City Directory Image Report



TABLE OF CONTENTS

SECTION

Executive Summary

Findings

City Directory Images

Thank you for your business.Please contact EDR at 1-800-352-0050 with any questions or comments.

Disclaimer - Copyright and Trademark Notice

This Report contains certain information obtained from a variety of public and other sources reasonably available to Environmental Data Resources, Inc. It cannot be concluded from this Report that coverage information for the target and surrounding properties does not exist from other sources. NO WARRANTY EXPRESSED OR IMPLIED, IS MADE WHATSOEVER IN CONNECTION WITH THIS REPORT. ENVIRONMENTAL DATA RESOURCES, INC. SPECIFICALLY DISCLAIMS THE MAKING OF ANY SUCH WARRANTIES, INCLUDING WITHOUT LIMITATION, MERCHANTABILITY OR FITNESS FOR A PARTICULAR USE OR PURPOSE. ALL RISK IS ASSUMED BY THE USER. IN NO EVENT SHALL ENVIRONMENTAL DATA RESOURCES, INC. BE LIABLE TO ANYONE, WHETHER ARISING OUT OF ERRORS OR OMISSIONS, NEGLIGENCE, ACCIDENT OR ANY OTHER CAUSE, FOR ANY LOSS OR DAMAGE, INCLUDING. WITHOUT LIMITATION, SPECIAL, INCIDENTAL, CONSEQUENTIAL, OR EXEMPLARY DAMAGES. ANY LIABILITY ON THE PART OF ENVIRONMENTAL DATA RESOURCES, INC. IS STRICTLY LIMITED TO A REFUND OF THE AMOUNT PAID FOR THIS REPORT. Purchaser accepts this Report "AS IS". Any analyses, estimates, ratings, environmental risk levels or risk codes provided in this Report are provided for illustrative purposes only, and are not intended to provide, nor should they be interpreted as providing any facts regarding, or prediction orforecast of, any environmental risk for any property. Only a Phase I Environmental Site Assessment performed by an environmental professional can provide information regarding the environmental risk for any property. Additionally, the information provided in this Report is not to be construed as legal advice.

Copyright 2017 by Environmental Data Resources, Inc. All rights reserved. Reproduction in any media or format, in whole or in part, of any report or map of Environmental Data Resources, Inc. or its affiliates is prohibited without prior written permission.

EDR and its logos (including Sanborn and Sanborn Map) are trademarks of Environmental Data Resources, Inc. or its affiliates. All other trademarks used herein are the property of their respective owners.

EXECUTIVE SUMMARY

DESCRIPTION

Environmental Data Resources, Inc.'s (EDR) City Directory Report is a screening tool designed to assist environmental professionals in evaluating potential liability on a target property resulting from past activities. EDR's City Directory Report includes a search of available city directory data at 5 year intervals.

RECORD SOURCES

EDR's Digital Archive combines historical directory listings from sources such as Cole Information and Dun & Bradstreet. These standard sources of property information complement and enhance each other to provide a more comprehensive report.

EDR is licensed to reproduce certain City Directory works by the copyright holders of those works. The purchaser of this EDR City Directory Report may include it in report(s) delivered to a customer. Reproduction of City Directories without permission of the publisher or licensed vendor may be a violation of copyright.



RESEARCH SUMMARY

The following research sources were consulted in the preparation of this report. A check mark indicates where information was identified in the source and provided in this report.

<u>Year</u>	Target Street	Cross Street	<u>Source</u>
2014	$\overline{\checkmark}$	$\overline{\checkmark}$	EDR Digital Archive
2010	$\overline{\checkmark}$	$\overline{\checkmark}$	EDR Digital Archive
2005	\square	$\overline{\checkmark}$	EDR Digital Archive
2000		$\overline{\checkmark}$	EDR Digital Archive
1995		$\overline{\square}$	EDR Digital Archive
1992	$\overline{\square}$	<u> </u>	EDR Digital Archive
1987	\square	$\overline{\mathbf{V}}$	Polk's City Directory
1984	$\overline{\square}$	<u> </u>	Polk's City Directory
1980	\square	$\overline{\square}$	Polk's City Directory
1975	$\overline{\square}$	<u> </u>	Polk's City Directory
1970		$\overline{\mathbf{V}}$	Polk's City Directory
1965	$\overline{\square}$	<u> </u>	Polk's City Directory
1962		$\overline{\square}$	Polk's City Directory
1958			Polk's City Directory
1954			Polk's City Directory
1927			Polk's City Directory

EXECUTIVE SUMMARY

Year Target Street Cross Street Source

FINDINGS

TARGET PROPERTY STREET

3420 Northside Dr Key West, FL 33040

<u>Year</u>	CD Image	Source		
NORTHSIDE DR				
2014	pg A2	EDR Digital Archive		
2010	pg A9	EDR Digital Archive		
2005	pg A16	EDR Digital Archive		
2000	pg A24	EDR Digital Archive		
1995	pg A29	EDR Digital Archive		
1992	pg A36	EDR Digital Archive		
1987	pg A40	Polk's City Directory		
1987	pg A41	Polk's City Directory		
1987	pg A42	Polk's City Directory		
1984	pg A44	Polk's City Directory		
1984	pg A45	Polk's City Directory		
1984	pg A46	Polk's City Directory		
1984	pg A47	Polk's City Directory		
1980	pg A49	Polk's City Directory		
1975	pg A52	Polk's City Directory		
1975	pg A53	Polk's City Directory		
1970	pg A56	Polk's City Directory		
1970	pg A57	Polk's City Directory		
1965	pg A60	Polk's City Directory		
1965	pg A61	Polk's City Directory		
1962	-	Polk's City Directory	Street not listed in Source	
1958	-	Polk's City Directory	Street not listed in Source	
1954	-	Polk's City Directory	Street not listed in Source	
1927	-	Polk's City Directory	Street not listed in Source	

5514948-5 Page 3

FINDINGS

CROSS STREETS

<u>Year</u>	CD Image	Source	
16TH TER			
2014	pg. A1	EDR Digital Archive	
2010	pg. A8	EDR Digital Archive	
2005	pg. A15	EDR Digital Archive	
2000	pg. A23	EDR Digital Archive	
1995	pg. A28	EDR Digital Archive	
1992	pg. A35	EDR Digital Archive	
1987	pg. A39	Polk's City Directory	
1984	pg. A43	Polk's City Directory	
1980	pg. A48	Polk's City Directory	
1975	pg. A50	Polk's City Directory	
1975	pg. A51	Polk's City Directory	
1970	pg. A54	Polk's City Directory	
1970	pg. A55	Polk's City Directory	
1965	pg. A58	Polk's City Directory	
1965	pg. A59	Polk's City Directory	
1962	pg. A62	Polk's City Directory	
1958	-	Polk's City Directory	Target and Adjoining not listed in Source
1954	-	Polk's City Directory	Street not listed in Source
1927	-	Polk's City Directory	Street not listed in Source

5514948-5 Page 4



Target Street Cross Street Source
- Source EDR Digital Archive

16TH TER 2014

200	OMITIL IAGON B
900	SMITH JASON R
909	37 COURT INVESTMENTS INC
910	BOATING SILVER INC
4000	DEBEVEC, DEREK J
1000	ALVAREZ, ONELIO C
1001	VARGAS, LIONEL D
1006	CYNTHIAS BLUE PALMS LLC
	DOMENECH, JOSEPH A
1010	GUIEB, ANTONIO V
1011	SWOGGER, EDDIE
1014	SAWYER, JB
1015	PEREZ, EDWARD M
1018	CARMONA, DANNY J
1019	THORN, FLOYD J
1024	KOEHN, GEORGE W
1025	ADAMS, JAMES R
1102	ANTHONY, BRIAN M
	WILD ELECTRIC INC
1103	GONZALEZ, YOLANDA
1106	KIMBLER, KRISTIE
1107	OCCUPANT UNKNOWN,
1110	KROPACK, KENNETH K
1111	HAYES, CHRISTINE R
1114	HILSON, BUFORD
	PATRICIA HILSON
1115	COLBY, BILLY L
	DIANA DAMEWOOD CON
1118	NIETO, MICHAEL A
1119	NILES, CECE T
1122	DIAZ, EDUARDO
1123	CABRERA, PETE V
1207	KEY WEST INVESTORS LLC
1210	MASTER SERVICE RESTORATION
3405	ESTHETICIAN
	KAREN CARTER PA
3415	CONSTANT POWER INC
	PS GLOBAL INC
3416	GALVAN GEORGE L

Target Street Cross Street Source

→ EDR Digital Archive

NORTHSIDE DR 2014

24.42	WARDI OW KENNETH D
3142 3145	WARDLOW, KENNETH D FLETCHALL, MONICA
3145	DENTAL SPECIALIST INC
3140	HOWE ORTHODONTICS PA
	KEY WEST DENTAL ASSOCIATES
	NORTHSIDE SPECIALISTS
	SAMUEL M MELINE DMD
24.40	SAMUEL, M
3148 3150	GRIZZLE ARTHUR J MD PLC FLORIDA REFERENCE LABORATORY
3152	DRIVE IN HOMEBUILDERS LLC F H HILDEBRANDT COMPANY
	SUE HILDEBRANT CPA
0454	SUE, HILDEBRANT FLORIDA KEYS C
3154	
	FLORIDA KEYS OTRACH CLTION INC
	RAYMOND JAMES & ASSOCIATES INC
	RAYMOND, JAMES
0450	Z WEST LC
3156	INTEGRCARE RHBLTTION CTR KEY W
0450	SELECT MEDICAL CORPORATION
3158	ANGLERS 113 LLC
	FELDMAN KOENIG & HIGHSMITH PA
	KORINEK WARREN JAMES
	KORINEK, SCOTT
	OVERSEAS REDEVELOPMENT CO LLC
3312	VAN LOON DAVID
3312	ABBEY, WARREN G ALLEN, JOHN H
	ALLEN, JOHN H ALTUVE, ALFRED H
	ANGELOVA, IRENA ANTHONY STRAUBE LLC
	ANVAROVA, DURDONA
	BAMFIELD, RONALD R
	BANCIU, MARINA
	BARRERA, DOMINIQUE
	BARTAK, TOMAS
	BEAUTY OCEAN STYLE LLC
	BLOEMER, MATTHEW S
	BROWN, MICHAEL A
	CASEY, DAVID P
	CHIPS, ERVIN W
	CONCH CONCIERGE LLC
	CONNELLY, SIMONE C
	DALTON, ROBERT H
	DANIELS, BRANDI M
	DECOMPRES, YOMERY R
	DELRUSSO, ALEXANDER D
	DEVLIN, KATERINA
	DORT, JEAN
	DOM, CLAIN

NORTHSIDE DR 2014 (Cont'd)

3312 DOUTHIT, SCOTT G

DRDA, TOMAS

ECCLES, BILL G

ESPEROTI, ELI

FERRONE, TRISH M

FESTO, THERESA M

GARDENING BY STEFAN

GARDINER, SAMUEL A

GOLDRICK, JAMES R

GORCHAKOV, ALEXEY

HENSLEY, ELIZABETH A

HORTON, PETER E

HYDE, SUSAN W

INET PRODUCTS AND SERVICES

JEKAT, ASTRID F

KADAR, AGNES

KATHLEEN P HANCOCK PA

KEY CAT

KOFOID, OLIVER W

KW CONTROLLER INC

LAPP, MARY E

LOSIK, SIARHEI

MADINA, ABIDOR

MALKOVICH, STUART

MARGOLIS, WILLIAM E

MAUN, ROBERT G

MCARTHUR, ROBERT

MOBILE NOTARY/SIGNING AGENT

MONTEITH, IAN

MYBEADING CO LLC

NANIROVA, KHUSHNOEA

NAUZA MIR LLC

NOVAKOVA, DAGMAR

OGDEN, DANIELE N

PARHOD, PAZLIDINOV

PEREZ, MARIANO A

PERRY, LEO A

PETRARCA, LOUIS A

PROTILE SYSTEMS INC

PRUETT, MARY

RINTALA, EDSEL K

RIVIERA, NESTOR L

ROBERTS, SUZANNE S

RODRIGUEZ, OSVIEL

SANTA CLARA CONDO ASSOCIATION

SMITH, DONAL J

STAFFEN, BARBARA L

STONE, ROY

TANG, XUE Q

TOY TRUST LLC

NORTHSIDE DR 2014 (Cont'd)

3312 VALLADARES, REGINA D

VERNET, CRAIG A

VIDAL, MATTHEW A VOSKOBOINIK, NEONILA

WAGNER, GARY W

WALSH, JOHN H WIGGINS, KYM J

WOJCIECH, ZBYTNIEWSKI

3314 AKHMEDOV, ZAYNITDIN

ASOR, RENE

ATKINSON, MARILYN

BAGALINE, COLLIN

BARTA, NANCY L

BATCHELOR, BELINDA A

BAUGH, BRIAN A

BEAUPRE, STEVE

BERNARD, RICHARD P

BIALACH, ANNA

BIDWELL, MARJORIE

BIRRELL, SUSAN M

BRADSHAW, HERBERT E

BUSHEY, FRED F

BYRTUS, IVO

CAMERON, LEE

CHADERTON, DAVID

CHEN, CUN Y

CHRISTY TRANSIER JONAS

COLEGROVE, DONNA M

CONSTANTINE, LEWIS S

COTTAR, DAVID M

D A Z ASSOCIATION LLC

DERIVAL, M

DEVAULT, JOHN

DIPAOLO, ANTHONY S

DOOLEY, CAROL B

DULA, BRAD J

DUSZYNSKI, SCOTT A

ED WATTS PETROLEUM EQP & MAINT

EUROPEAN SOCCER COACHING LLC

FAZILDJANOV, BAKHTIYAR

FIERHELLER-CONKLIN, REID S

FITZPATRICK, MICKEY

FLETCHALL, DONALD R

FOSTER, DARRYL A

FRAZIER, PETER S

FUHRMAN, JULIE N

GORDON, SCOTT D

GULYAMOVA, KHURSHIDA

HARDY, DAVID T

HARTLE, RANDALL W

NORTHSIDE DR 2014 (Cont'd)

3314 HEIMER, LISA M

HILL, WALLY

HYATT, DANIELLE L IGNOFFO, DONALD M

ILUZ, SKYE

ISLAND STYLE RIDE LLC

IVANOV, TZVETOMIR

JACKSON, ASHLEY K

JAI OM SHANTI LLC

JANICKA-WILLIAMS, MARIOLA J

JEKAT, ASTRID F

KADAR, CSABA

KINGDOM KEYS MINISTRIES INTL

KIPP, JOHN R

KIRICHKOV, ALEXANDER M

KRUEGER, RYAN

KWEST PRODUCTIONS

L A OF KEY WEST INC

LACRONE, RICHARD E

LECLAIRE, ROBERT D

LEVIN, JEFFREY C

MAGANA, AMALIA

MAHNKEN, DOUGLAS

MANI, DILIP G

MCCAULEY, CLYDE J

MENARDI, DANIELA S

MERRITT, DONALD L

MOTHERLODE RDL CORP

MURTHA, TOM H

NOVOTNY, ROSTISLAV

OLD TOWN ELECTRIC INC

OLDAY, ANDREW M

OLSON, STEPHEN P

OLSZEWSKI LLC

ONEILL, JAY G

PARK, BRIDGET G

PARKS, DAVID A

PEREZ, GINO

RASTAS

RENE ASOR

RIENECKER, SONJA M

SERPA, JOSE A

SHADOW CASTER INC

SILES, DANILO A

SIMONE, RICHARD M

SNITKOFF, EVAN

SOLANA VILLAGE CONDO ASSN

SOLANA VLG HOMEOWNERS ASSN I

STARK, PAMUELA R

TAYLOR, DAVID D

Target Street Cross Street Source

✓ - EDR Digital Archive

NORTHSIDE DR 2014 (Cont'd)

3314 TORONI, TAMARA

UDUD, OLEG

VOLERO, PAUL

WANOUNOU, MOSHE

WEICKERT, PHILIP P

WERNER, CHRISTOPHER M

WEYERS, SHEERI A

WHEATON, THOMAS M

Y NOT VACATION INC

YANOVYCH, OLEKSANDR

3316 WILSON, ERICA S

3330 BARRIOS, DARRY O

BATHALON, DAVE

BOGART, SYLVIA L

BOSWELL, SHERVA

CAFFERY, JESS H

CANNON, BOBBY J

CARBALLO, PEDRO

CARIDAD, HECTOR

CARN, MELANIA S

CERVANTES, ELIDA

CLARO, JESUS

COIPEL, AMARILIS

DY EXPRESS TRUCKING INC

FERDINAND, LEILA M

FLORES, ANTHONY B

FLY FISHG PRDISE W/CAPT DEXTR

GARRETT, MARY J

GASTON, MAXINE

GODEFOY, GIRSEL

GORDILLO, JULIA M

GUMAROVA, GULNARA

HADAS, STEVE R

HERNANDEZ, KARILYN B

HODGE, DEMETRIUS

KATUBI, MARISA

KEOSTER, DANNY

KOZOGLODYUK, MARIA

L & S FISH INC

LAVANCO, CARLA J

LONNEY, PAULA K

MARINERS COVE

MARTINEZ, PEREZ

MCBEE, CHANGOIS W

MCNAMARA, STEVEN J

MJNARI CLOTHING COMPANY

MONTESINO, MIRIAN

MORAN, JOSE

MYSER, MIKE J

OAKES, MEGAN E

Target Street Cross Street Source

- EDR Digital Archive

NORTHSIDE DR 2014 (Cont'd)

3330	ORTEGA, KAREN M PAEZ, IXIDA M ROBERTS, LONE RODRIGUEZ, GABRIEL SALINAS, EARLE SANCHEZ, WILMER SCHLESINGER, FERN S STULLER, BARBARA E SYLLA, CAROLINE S VAKSELIS, YURI VALERO, HECTOR J VENTA, GUSTAVO WEINER, STEPHEN
3333	WILLIAMS, JACQUELYN E MESA, ERNESTO
3371	BLACK, YVONNE G
2272	SNYDER, KATHY E
3373	ACTOR, CHERYL D
3375	KADOSH, SHELLY
	LEVENIR, RENATA
0077	TUCHYNOVA, MICHAELA
3377	PAXSON, DONALD J
3379	DERENZO, RONALD A
3385	PARADISE CRT HMOWNERS ASSN INC
3401	ABILLITY
	BRUCE L BOROS MD PA
2420	PROFLUENCE INC
3420	COOKE COMMUNICATIONS FLA LLC
2424	SOLARES HILL NEWSPAPER INC
3424	CHURCH OF JSUS CHRST OF LD STS
3617	CLEAN CUT OF KEY WEST

Target Street Cross Street Source
- Source EDR Digital Archive

16TH TER 2010

900	SMITH JASON R
909	37 COURT INVESTMENTS INC
	BAR STROLL COM LLC
	MALLORY FISH HOUSE
910	BOATING SILVER INC
	ROBINSON, SONIA L
1000	ALVAREZ, ONELIO C
1001	VARGAS LIONEL
	VARGAS, LIONEL D
1006	DOMENECH, JOSEPH A
	SNELL AARON DAVID
1010	GUIEB, FREDDIE J
1011	SWOGGER, EDDIE
1014	SAWYER, JB
1015	RUSSELL, WILLIAM J
1018	CARMONA, DANNY J
1019	THORN, FLOYD J
1024	KOEHN, GEORGE W
1025	ADAMS, JAMES R
	SILVIA ADAMS IBEW LOCAL 1990
1102	DEMONCH, PHIL
	WILD ELECTRIC INC
1103	GONZALEZ, YOLANDA M
1106	SANTANA, CASSIE A
1107	OCCUPANT UNKNOWN,
1110	KROPACK, KENNETH K
1111	OCCUPANT UNKNOWN,
1114	HILSON, JOHN B
4445	PATRICIA HILSON
1115	COLBY, BILLY L
1118	NIETOROSADO, MICHAEL A
1119	NILES, CECE T
1122	DIAZ, EDUARDO
1123	CABRERA, PETE V
1202	FERNANDEZ, JOSE J
1207	A SIMPLE CEREMONY
1010	KEY WEST INVESTORS LLC
1210 3415	MASTER SERVICE RESTORATION CONSTANT POWER INC
3415	PS GLOBAL INC
2/16	GALVAN GEORGE L
3416	GALVAN GEORGE L

Target Street Cross Street Source

→ EDR Digital Archive

NORTHSIDE DR 2010

3142	WARDLOW, ADA
	DENTAL SPECIALIST INC
3140	KEY WEST DENTAL ASSOCIATES
	POWELL ROBERT E DDS
	SAMUEL M MELINE DMD
21/10	GRIZZLE ARTHUR J MD PA
	FLORIDA REFERENCE LABORATORY
	F H HILDEBRANDT COMPANY
3132	FREDERICK H HILEBRANDT COMPANY
	KEY WEST HTL & MOTEL ASSOC INC LAZARUS, BRENDA
	MORNING GLORY NAILS & SKIN
3154	FLORIDA KEYS C
3134	
	KEY WEST REAL ESTATE GROUP
	SUE HILDEBRANT CPA Z WEST LC
2456	INTEGREARE RHBLTTION CTR KEY W
3130	SELECT MEDICAL CORPORATION
3158	ANGLERS 113 LLC
3130	BRIGHT SUNSTARR AVIATION LLC
	FELDMAN KOENIG & HIGHSMITH PA
	FLAGLER REALTY & DEVELOPMENT
	OVERSEAS REDEVELOPMENT CO LLC
3312	ABBEY, WARREN G
3312	ABLE COMMERCIAL & RESIDENTIAL
	ALLEN, JOHN H
	ANTHONY STRAUBE LLC
	BARTAK, TOMAS
	BRUMMUND, GERALDINE B
	CAREY, RICHARD M
	CHIPS, ERVIN W
	CORNELL, JOHN
	CUENCA, EVE
	DEGRAEF, JOHAN P
	DEMREE, BONNIE N
	DEVLIN, KATKA
	DJAVKHAROV, BASHTINURBEK
	ECCLES, BILL G
	EXPRESS GARDENING INC
	FERRIS, ALFRED J
	GARDENING BY STEFAN
	GARDINER, SAMUEL A
	GOUGH, SHIRLEY A
	HENSLEY, ELIZABETH
	HORTON, PETER J
	IKRAMOV, MIRODIL
	JACKSON, DAVID A
	JACOBELLIS, GELSIE M
	KADIROTA, MUKHABBAT
	KATHEHIS, DIONISOS K

NORTHSIDE DR 2010 (Cont'd)

3312 KEJZLAROVA, ZANETA

KEY CAT

KOFOID, OLIVER W

LAMBERT, L

LEE, ROBERT

LIMA INC

LIVING SPRING MINISTRIES USA

LOSIK, SIARHEI

LYASHENKO, OKSANA

MANI, DILIP G

MANRIQUE, MARTHA

MARGOLIS, WILLIAM E

MARTIN, VLADIMIR

MAUN, ROBERT G

MAYNARD, RICK

MCALPINE, KINGSLEY J

MCCORD, DOROTHY C

MMMC ENTERPRISES LLC

MOBILE NOTARY/SIGNING AGENT

MONTEITH, IAN

MORIGENE, NADEGE

MORIN, ROBERT L

MUELLER, MATTHEW D

MYBEADING CO LLC

NAUZA MIR LLC

NAVRUZOVA, ZIEDA

NEMECEK, LOIS A

NIEMIEC, LARRY A

NOVAKOVA, DAGMAR

NOWAK, JERZY D

OBREMSKI, HEATHER

OVEROCKER, JON H

OZCAN, MEHMET F

PARTOUCH, TAL

PEREZ, NUJAD

PERKINS, NANCY G

PETERS, HEIDI S

PETRARCA, LOUIS A

REED, BJJ

RINTALA, EDSEL K

ROBERTS, SUZANNE S

SANTA CLARA CONDO ASSOCIATION

SARDANA, RAJ K

SASI, MOSHE

STAFFEN, JANET D

STONE, ROY

TODD, MARK O

TUNAY, ILUMINADO I

TYSHKOVA, SNIZHANA

WELLER, THOMAS H

Target Street Cross Street Source

✓ - EDR Digital Archive

NORTHSIDE DR 2010 (Cont'd)

3312 WIGGINS, MARCIA

3314 A/C SPIKE INC

ADAMS, JOSEPH D

AKHMEDOV, ZAYNITDIN

ALWANI, GARY

BATCHELOR, BELINDA A

BAUGH, BRIAN A

BEAUPRE, MICHAEL J

BERNARD, RICHARD P

BRAMMERTZ, IRENE G

BREVIL, JEAN

CAMERON, LEE

CHABANOV, VLADIMIR

CHEN, CUN Y

CHRISTY TRANSIER JONAS

CILLEY, BRYAN J

COLEGROVE, DONNA M

CONSTANTINE, LEWIS S

COOK, JANE W

CRESMER, JOHN E

CRITTER SITTERS KEY WEST IN

DERIVAL, M

DIAZ, JORGE

DOBIAS, DEBORAH D

DOOLEY, CAROL B

DULA, ROMAN

DUSZYNSKI, SCOTT A

ECOSOUTH INC A FLORIDA CORP

ED WATTS PETROLEUM EQP & MAINT

EUROPEAN SOCCER COACHING LLC

FIERHELLER, GAIL E

FLETCHALL, DONALD R

FREDERICK, DEAN J

GEDMIN, PAUL J

GOODRICH, ANGELA S

GORDON, SCOTT D

GUYET, MICHAEL S

HARDY, DAVID T

HARRISON, AMI K

HARTLE, RANDALL W

HEFFERON, REGINA

HOLDING, BARBARA M

HOME TRUST SERVICES LLC

IGNOFFO, ELIZABETH F

ILUZ, SKYE

ISLAND STYLE RIDE LLC

JAI OM SHANTI LLC

JUNE BUGS CAJUN GIFTS

KAMBARITDINOVA, RANO

KIPP, JOHN R

NORTHSIDE DR 2010 (Cont'd)

3314 KIRICHKOV, ALEXANDER M

KITA, JACEK KNJ INC

KOROTKOE, SERGEJ KRAMER, WALTER E KWEST PRODUCTIONS LECLAIRE, ROBERT D LEVERING, JENNIFER L

LEVIN, JEFFREY C LONG, QUINTON

LYNCH, PATRICK J

MANI, DILIP G

MCCARDELL, NANCY

MCCAULEY, CLYDE J

MEIER, ARTHUR J

MENARD, MICHELLE

MIHAYLOVA, VIOLETA

MISCHKA, NANCY L

MOSE FRANK

MURTHA, TOM H

NAKOVA, SLAVKA

NAUTI BOUYS MARINE SERVICE

NOWAK, JERZY

OLD TOWN ELECTRIC INC

OLDAY, ANDREW

OLSON, STEPHEN P

OLSZEWSKI LLC

PALMER, WAYNE

PASSARELLI, DANIELLE L

PETROUNIA, ANATOLI

PHILLIP N MIANI

RAMOS, JENNIFER

RASTAS

RETAIL SOLUTIONS CONSULTING

RIENECKER, SONJA M

RUIZ, ANA M

SAWYER, J

SELTZER, DAVID

SERPA, JOSE A

SHADOW CASTER INC

SHIELDS, JASON Y

SILVA, JOHN

SINSAY, NATALIYA

SMOUSE, JONATHAN J

SOLANA VILLAGE CONDO ASSN

SOLANA VLG HOMEOWNERS ASSN I

STANIC, S

STEINGRABER, BART

SUMMERLIN, MICHAEL D

SUN POWER HARVEST CORP

NORTHSIDE DR 2010 (Cont'd)

3314 TORONI, TAMARA

TRAN, ANDY

TROPEA, ALBERT W

UDUD, OLEG

WATTS, EDWARD S

WHEATON, THOMAS M

WILLIAMS, GLORIA J

WILLIAMS, SCOTT M

Y NOT VACATION INC

YANOWYCH, LARYSA

ZEHNDER, JOSHUA J

3315 MARTIN, DANIEL O

3330 ABELLA TRANSPORT

ASTREGA

BARBARO, DIANA

BOQUETT, FRANK

CAFFERY, GEORGE E

CANNON, BOBBY J

CERVANTES, ELIDA

CLARO, PATTY A

DELGADO, ALBERTO

FALERO, ESTEFANIA

FERDINAND, LEILA M

GALO, KAREN

GARCIA, DAYAMI

GASTON, MAXINE

GLASS, JOHN L

GONZALEZ, MAIRA P

GORDILLO, YANELIS

GORMLEY, JEAN A

HADAS, STEVE R

HERRERA, VAZQUEZ

ISLAND MASSAGE AT PEACE IN PRD

KATUBI, JOHN A

KEOSTER, DANNY

KING, ALLEN G

L & S FISH INC

LAVANCO, CARLA J

LV GENERAL CONSTRUCTION CORP

MARINERS COVE

MARTELL, FELIX

MAS, JUAN

MCBEE, CHANGOIS W

MCNAMARA, STEVEN J

MEYER, PAUL P

MORAN, TARIEL

MURPHY, JAY

PADRON, MARCOS A

PALMOWSKI, JOHN T

PARADISE PROTECTION

Target Street Cross Street Source

- EDR Digital Archive

NORTHSIDE DR 2010 (Cont'd)

3330	PEREZ, JUAN
	RIVERA, PRISCILLA E
	RIVERO, JEANNET
	ROBERTS, LONE
	ROD BENDER LGHT TCKLE SPRT
	RODRIGUEZ, LORENZO
	RODRIGUEZ, MICHEL
	SANCHEZ, WILMER
	SANTELLI, DAMON M
	SCHLESINGER, FERN S
	SEMANIUK, SLAWOMIR
	SMALLIDGE ARTHUR
	SPARADEO, NERISSA
	STRATOCASTER CHARTER BOAT
	STUBBS, CAROLINE T
	TOMMY, N
	•
	VENTA, GUSTAVO WATCHDOG HOME WATCH SERVICES I
	WEINER, STEPHEN
0000	WILLIAMS, JACQUELYN E
3333	MESA, ERNESTO
3369	MCDONALD, MEGAN K
3371	BLACK, YVONNE G
3373	ACTOR, CHERYL D
3375	GEORGE, ROGER K
3377	PAXSON, DONALD J
3379	OCCUPANT UNKNOWN,
3385	PARADISE CRT HMOWNERS ASSN INC
3401	ABILLITY
	MEDIHUB INC
	MONTORE CNTY ATTACK ON FAT INC
	PROFLUENCE INC
3405	GOLDMANS JEWELRY INC
3420	COOKE COMMUNICATIONS LLC
	SOLARES HILL NEWSPAPER INC
3424	CORP OF CHURCH OF CHRIST LD ST

Target Street Cross Street Source
- Source EDR Digital Archive

16TH TER 2005

000	07 00 IDT IN /FOTMENTO INO
909	37 COURT INVESTMENTS INC
910	BOATING SILVER INC
4000	ROBINSON, SONIA L
1000	OCCUPANT UNKNOWN,
1001	LIONEL VARGAS
4000	VARGAS, LIONEL D
1006	DOMENECH, JOSEPH A
1010	GUIEB, FREDDIE J
1011	SWOGGER, RANDAL A
1014	SAWYER, JEROME B
1015	RUSSELL, WILLIAM J
1018	CARMONA, GLAFIRA C
1019	THORN, FLOYD J
1024	KOEHN, GEORGE W
1025	ADAMS, JAMES R
	SILVIA ADAMS IBEW LOCAL 1990
1102	WILD ELECTRIC INC
	WILD, JOHN D
1103	GONZALEZ, ESTEBAN
1106	OCCUPANT UNKNOWN,
1107	NAVANI, NARENDA P
1110	CASAS, DAVIE A
1111	HAYES, JAMES A
1114	HILSON, JOHN B
	PATRICIA HILSON
1115	DAMEWOOD, DIANA M
	MAC REFRIGERATION INC
1118	NIETO, MICHAEL A
1119	NILES, CECE T
1122	DIAZ, EDUARDO
1123	CABRERA, PETE V
1202	JONS GROCERY
1207	A SIMPLE CEREMONY
1214	NEARSHORE ELECTRIC INC
3416	GALVAN GEORGE L

Target Street Cross Street Source

→ EDR Digital Archive

NORTHSIDE DR 2005

3142	ALLEN, JEFFREY
04.40	WARDLOW, KENNETH D
3146	DENTAL SPECIALIST INC
24.40	KEY WEST DENTAL ASSOCIATES
3148 3150	GRIZZLE ARTHUR J MD PA FLORIDA REFERENCE LABORATORY
	BRENDA LAZARUS
3132	F H HILDEBRANDT COMPANY
	FREDERICK H HILEBRANDT COMPANY
	LAZARUS, BRENDA
	LODGING ASSOCIATION
3154	MITCHELL JUDITH A MA
	PIKE PETER ARCHITECT
	Z WEST LC
	ZIRILLI & ZIRILLI PA INC
3156	SELECT MEDICAL
3158	BRIGHT SUNSTARR AVIATION LLC
	CONCH TIMES RANCH LLC
	FELDMAN KOENIG & HIGHSMITH PA
	FLAGLER REALTY & DEVELOPMENT
0040	OVERSEAS REDEVELOPMENT CO LLC
3312	
	ACCURATE BOOKKEEPING
	AL NOOR INTERNATIONAL INC ALLEN, JOHN H
	ALVAREZ, SERGIO
	ANTHONY STRAUBE LLC
	APPELROUTH, RACHEL I
	BARBARO, ANTONINA Q
	BARRETT, BETSY B
	BENTLEY, ALVIN
	BOYER, T
	BRANN, MARK D
	BRINGLESON, ALAN C
	BRUMMUND, GERALDINE B
	CHIPS, ADELLE A
	COKYNA, MARTIN
	CORNELL, ROY W
	CREEL, SCOTT F
	CRESMER, JOHN E CROSBY, STEPHEN L
	DAVIDSON, STEVE E
	DEMREE, BONNIE L
	DETWEILER, MINNA S
	DETWELIER, M
	DIPITRO, NICK
	DOCKOVA, MONIKA
	ECCLES, BILL G
	ECKHOUT, MICHAEL
	FERRIS, ALFRED J

NORTHSIDE DR 2005 (Cont'd)

3312 FOLEY, ANNETTE M

GARBWY, RAN

GARDINER, M M

GORDIYENKO, TATYANA

GOUGH, SHIRLEY A

HALL, WARREN R

HAUGHTON, ALRICK

HOLDEN, BRIAN J

HORTON, PETER J

HOYT, CELESTE M

HUBENA, P

HUNT, RORY

JACOBELLIS, GELSIE M

JAGASIA, RAMESH M

JOHNSON, ARNETTE C

KATEHI, DENNY K

KATEHIS, DIONISIOS

KATHEHIS, DIONISOS K

KERESTEOVA, JULIA

KNOTH, THOMAS L

KORNBERGER, JENNIFER L

KRAMER, LIZA B

LAMBERT, L

LANNON, DENNIS E

LAZIK, MIRASLAV

LESLIE, MEGAN

LIMA INC

LIVELY, RICHARD L

MALKOVICH, STUART

MALONEY, NICK

MAUN, ROBERT G

MAYNARD, RICK

MCADAMS, RICHARD S

MCCORD, DOROTHY C

MCNAMARA, JOSEPH H

MISTRETTA, JORGE O

MORIN, ROBERT L

MORRISON, DOROTHY D

MULVANEY, WILLIAM P

NARKIEWICZ, CAROL L

NEMEC, PETER

NEMECEK, LOIS A

NIEMIEC, LARRY A

NOVAKOVA, DAGMAR

OBRIEN, BETTY H

OVERSEAS SERVICES

PAMER, JOHN X

PEREZ, MARIANO

PERKINS, GEORGE L

PETERS, HEIDI S

NORTHSIDE DR 2005 (Cont'd)

3312 PETRARCA, LOUIS A

PLAM, ETHAN O

QUINN, DAVID C QUINTERO, LISSETTE

RACINE, GUY

RAINONE, ANGELO

REID, PATRICIA

RINTALA, EDSEL K

ROGERS, JEFFREY

ROSENSTREICH, STEFAN B

ROSENSTRELCH, B

SANTA CLARA CONDO ASSOCIATION

SANTA, CLARA

SANTIAGO, MAGALI C

SIEBERTOVA, KATKA

SILVA, VIRGINIA

SKIBIS INC

SMITH, PHILLIP B

STAFFEN, JANET D

STONE, ROY

TANG, ZHANG C

TANNER, GEORGE J

TODD, MARK

UNAL, METIN A

VERNON, MICHAEL D

VIXAMAR, JEAN E

VOGELEY, ALAN P

WAGONER, ELOISE

WAYNE, CAPEK C

WELLER, THOMAS H

WYDERKA, KENNETH

YAIR, NADAV

3314 1800 ATLANTIC A ACCOMMODATIONS

ALI, LAUREN

AMERICAN BOWLING CONGRESS

AVLAS YOMI

AVLAS, YOM T

BARNES, JOHN C

BARRIOS, MIGUEL A

BATCHELOR, BELINDA A

BAUGH, BRIAN A

BLACK, LAURA

BLATT, CHRISTOPHER C

BLUESTONE, ROGER T

BORGE, LUSANA

CAMPBELL, TATANA

CARPENTER, LINDA M

CARTER, TODD S

CHABANOV, VLADIMIR

CHARRES, RAFAEL

NORTHSIDE DR 2005 (Cont'd)

3314 COOK, JANE W

COOPER, WILLIAM W CRAWFORD, JAMIE L

CRITTER SITTERS KEY WEST IN DABROWSKI, CHRISTOPHER O

DACK, JAMES

DEERING, TEENA M

DELOACH, ERNEST M

DUSZYNSKI, SCOTT A

ECOSOUTH INC A FLORIDA CORP

ELLIS, KERRY

FALKOSKY, LUCINDA

FRASER, TARA L

GEDMIN, PAUL J

GORDEN, S

GORDON, SCOTT D

HAMMOND, VICKI

HARTLE, RANDALL W

HEIMER, PHILIP D

HERTZOG, TIMOTHY O

HILL, WALLY

HOLDING, BARBARA A

HYATT, DANIELLE L

IGNOFFO, ELIZABETH F

IRISH, TAMMY

ITTAH, DAVID

JOHNSON, E M

JOHNSON, MARGARET G

JONAS, JONATHAN

KAHLER, DENISE

KARLIKOVA, MIRIAM

KEYS FISH PARADISE

KING, AARON

KIPP, JOHN R

KIRICHKOV, ALEXANDER M

KITA, JACEK

KNJ INC

KRAMER, WALTER E

KUYPERS, WILLIAM

LEVIN, JEFFREY C

LOWE, BENJAMIN E

LUCHESI, DALIBOR

MACDONALD, NATHAN A

MANGANTI, CONRADO O

MANI, DILIP G

MARINO, TRINIDAD

MARTIN, MARY A

MCCARDELL, NANCY

MCCAULEY, CLYDE J

MCSPADDEN, BARBARA

NORTHSIDE DR 2005 (Cont'd)

3314 MILLER, MARTIE A

MISCHKA, NANCY L

MOSE FRANK

NATALIA CO INC

NESS, M

NOWAK, KASHA

OLD TOWN ELECTRIC INC

OLSON, STEPHEN P

PARK, MARY S

PARKER, DEREK

PARKS, DAVID A

PERCZ, MAREK

PEREZ, ABELARDO

PHELPS, BRANDAN

PHILLIP N MIANI

PHOENIX ADV INC

PINDER, JUANITA

POPOVICH, OANA

REA, ALBERTO

REDMOND, ERICA

RETAIL SOLUTIONS CONSULTING

RICHARDSON, JEREMY M

RIENECKER, SONJA

ROREX, PHILLIP G

RUIZ, ANA M

RYLANDER, JOYCE E

SAWYER, J

SCHUTTE, DEREK R

SHRECK, JAMES N

SILES, CAROL

SILVA, DALE C

SIMONS, SCOTT A

SLAVIK, MARTIN J

SMOUSE, JONATHAN J

SNAKE, KW

SOLANA VILLAGE CONDO ASSN

SOLANA VLG HOMEOWNERS ASSN I

SOUTHERNMOST PERSONAL TRAINING

SOUTO, RONALD J

SPERKA, MICHAEL

STAHL, JOYCE E

STANTON, MARK W

STEPANEK, ANDREJ

STICKLE, MATT A

TORONI, TAMARA

TROPICAL DREAMS ENT INC

VANTILBURG, THOMAS

VEGA, WILSON A

VSETECKA, RICHARD

WHITEHURST, JENNI

NORTHSIDE DR 2005 (Cont'd)

3314 WILLIAMS, SCOTT M
WILLIAMSON, BETHANY
YANOWYCH, LARYSA
3315 MARTIN, DANIEL O
3330 ABELLA TRANSPORT
ALLEN, KING

ALVAREZ, CARLOS E ARREGUI, ADRIA ASHBY, GARY C BARRIOS, MARIA D

BEERBOWER, MICHAEL S

BERKLEY, GYVEL D

BLOMBERG, TIMOTHY

BRITO, MARTHA

CAFERTY, SHIRLEY

CAFFERY, GEORGE E

CARBALLO, PEDRO

CARDENAS, AMADO

CARIDAD, HECTOR

CEA, EDWARD

CERVANTES, ELIDA

CLARK, BRANDI

COYLE, KEVIN

DELGADO, ALBERTO

DOMINGUEZ, HERIBERTO

FLORES, ANTHONY B

FONSECA, JACQUELINE

GARCIA, DAYAMI

GLASS, JOHN L

GUTIERREZ, ISMAEL

HADAS, STEVE

HEAD, LEONARD

INTERNATIONAL RAINBW FOR GIRLS

JONES, CORNELIES J

KATUBI, JOHN

KEOSTER, DANNY

KEY, KAROLE

LLAGOSTERA, JANA

LV GENERAL CONSTRUCTION CORP

MEDINA, RAQUEL M

MEYER, PAUL P

MILLER, JASON

MITRIONE, DAVID

MOLINA, CARLOS A

MYSER, MIKE

NIX, JAMES R

PALACIOS, DAVINO

PARMESANO, JUSTIN

PEGUERO, JANET

RAHE, GREGORY W

NORTHSIDE DR 2005 (Cont'd)

3330 RAMAS, MARIA E REEDER, REESE REGUEIRA, THANIA M RELIANCE MANAGEMENT SERVICES RIVERA, JOSE M ROBERTS, ROBERT S RODRIGUEZ, PAULA ROTOLO, DONALD L SANTELLI, DAMON M SCHLESINGER, FERN S SHURIN, L STUBBS, CAROLINE T TAYLOR, DEAN THOMPSON, REYNA F VAKSELIS, YURI VALERO, HECTOR J VARGAS, JESUS VENTA, GUSTAVO VIRUET, JUAN C WEINER, STEPHEN WHISMAN, KENNETH A WILLIAMS, JACQUELYN E ZIER, DAVID G 3369 JANTAC, MARTIN 3371 BLACK, YVONNE G 3373 ACTOR, CHERYL D 3375 CHURCH, ALAN R WILKINS, JOHN A 3377 OCCUPANT UNKNOWN, 3379 DERENZO, RONALD A 3401 **AVPEDIA LLC** BOROS BRUCE L MD PA PROFLUENCE INC 3405 **GOLDMANS JEWELRY INC** 3420 COOKE COMMUNICATIONS LLC COOKE GOVERNMENT SYSTEMS LLC FLORIDA KEYS MEDIA GROUP SOLARES HILL NEWSPAPER INC 3424 CORPORATION OF PRESIDENT OF TH 3601 **ORION MEDICAL GROUP** 3604 DIANE LARKIN REALTY INC 3606 FREDRICK ED 3609 **GLENNS TREE SERVICE** 3616 ALFREDO VAZQUEZ INC

5514948.5 Page: A22

Target Street Cross Street Source
- Source EDR Digital Archive

16TH TER 2000

1000	ALVAREZ, ONELIO
1001	VARGAS, LIONEL D
1006	DOMENECH, JOSEPH A
1010	STICKNEY, PATRICK
1011	OCCUPANT UNKNOWN,
1014	SAWYER, JEROME B
1015	RUSSELL, WILLIAM J
1018	CARMONA, GLAFIRA
1019	THORN, FLOYD J
1024	KOEHNCATALANO, LISETTE L
1025	ADAMS, JAMES R
1102	BARNES, DALE R
1103	CITY WINDOW CLEANING SERVICE
	GONZALEZ, MANUEL
1106	SANTANA, KANDIE
1107	GIBSON, KARYL L
1110	CASAS, DAVIE A
1111	OCCUPANT UNKNOWN,
1114	HILSON, BUFORD
1115	NIDA, CHARLES
1118	OCCUPANT UNKNOWN,
1119	BORRESEN, WILLIAM H
1122	JENKINS, ALBERT
1123	CABRERA, PETE
1202	DELUNA, FRANK
	JONS GROCERY
1214	NEARSHORE ELECTRIC INC

Target Street Cross Street Source

- EDR Digital Archive

NORTHSIDE DR 2000

24.40	OCCUPANT UNIXNOMA
3142	OCCUPANT UNKNOWN,
3146	ABEL, CHASE
	DENTAL SPECIALIST INC
	KAUFMAN, R
	KEY WEST DENTAL ASSOCIATES SCHIFF, JON E
	SNYDER, HERBERT A WEIL, MICHAEL J
3148	GIZZLE ARTHUR MD
3140	
2450	GRIZZLE ARTHUR J MD PA
3150 3152	HILDEBRANDT F H
3152	BRENDA, LYNCH KEY WEST HTL & MOTEL ASSOC
	LYNCH, BRENDA ROWE DRY WALL INC
3154	WALTERS, CHARLES D MOORE GRIFFIN DESIGN & CO
3154	PIKE PETER ARCHITECT
	ZIRILLI & ZIRILLI PA INC
3158	FELDMAN AND KOENIG PA
3214	HENSLEY, CLYDE
3312	ALGRABLI, YOSI
3312	ALLEN, W
	APPELROUTH, R
	BARBARO, A
	BARTLETT, ROGER F
	BIDDLE, PEGGY
	BRANN, MARK D
	BRINGLESON, BILL
	CARLANTONE, M
	CHAPLIN, CHARLES R
	CHIPS, A A
	COKYNA, MARTIN
	COLADANGELO, DONALD P
	COLLINS, CLAUDE
	COOPER, J
	CRESMER, JIM
	DAUS, JUDY A
	DAVIDSON, STEVE
	DEGRAEF, JOHAN P
	DETWEILER, M S
	DIAZ, RAFAEL C
	DONDOYANO, EMILY R
	DOYLE, JEFFREY M
	EDMONDS, BETH D
	ENGLISH, KEVIN P
	FISHER, LLOYD
	FREEMAN, ELSIE C
	GARCIA, M
	GOUGH, ROSS

NORTHSIDE DR 2000 (Cont'd)

3312 GVILI, RAFI

HARNISH, MICHAEL

HOKSCH, MONROE

HORDER, JIM

HORTON, PETER

HOYT, CELESTE M

JACOBELLIS, G M

JOHNSON, ARNETTE

KAPLAN, DONNA K

KATEHI, DENNY K

KATHEHIS, D

KNOTH, T

KOLODZIEJSKI, JEAN P

KUHN, HELTON

LAMBERT, L

LAYTART, ROBERT W

LETT, RONALD C

LIPS, JOHN W

LOT, JULIO

MACWILLIAMS, WILLIAM S

MARRONE, RICHARD M

MCADAMS, RICHARD

MCNAMARA, JOE

MONTAGUE, CHERIE

MOORE, K

MORIN, ROBERT L

MORRISON, D D

MULVANEY, WILLIAM P

NAVANI, N

NIEMIEC, LARRY A

NOWAK, JERZY D

NUEDLING, CHARLES

OVERSEAS SERVICES

PATICK, WARREN

PAVLICK, KENNETH

PERKINS, NANCY

PETRARCA, LOUIS

PRICE, JAMES

QUINTERO, L

RINTALA, EDSEL K

ROBERTS, E L

ROSCH, MARK

ROSENSTREICH, B S

SANTA CLARA CONDO ASSOCIATION

SANTIAGO, MAGALI C

SANTUCCI, CARA

SCULLY, A

SEKTOR, S

SELBY, C E

SLAVKOVSKY, GAN

NORTHSIDE DR 2000 (Cont'd)

3312 SPANO, D

STOLPER, WALTER

STONE, ROY

TADDEO, KAREN A

TAMAGNI, W E

TONG, HIK

UNAI, METIN

UNAL, METIN

WAGNER, GARY W

WAGONER, E

WANG, XUE J

WELLER, THOMAS H

WERTS, KELLY L

WHARTON, SIDNEY

WHITE, J

WILD, CURTIS

WILLIAMS, KENNETH

WOLF, BARBARA S

WYDERKA, KENNETH

YINGST, DALE

YOUNG, CAROL

YOUNG, DUKE

ZARET, TOD A

3314 ALCOHOLIC ANONYMOUS WORLD SVCS

HAMMOND MYRON JR

OLD TOWN ELECTRIC INC

PROFESSNAL HLTHCARE CLIMS SVCS

RKR CARIBBEAN VENTURES INC

3330 ALLEN, LESLIE L

ALVAREZ, CARLOS

ARENCIBIA, CARY

ASHBY, GARY

BAMFIELD, RONALD

BARRIOS, M D

BROTHEA IN ARMS

CAPT RONS FISHING CHARTER

CARBALLO, PEDRO

CARIDAD, F

CARRALERO, MARIA R

CARTER, JULIE E

CERVANTES, ELIDA

CORDERO, M

CORDERO, YASIN

DIAZ, ANDRES M

EUBANK, CRAIG

FLORES, ANTHONY

GAITAN, MARTA

GET PERSONAL KEY WEST

GLASS, JOHN

GONZALEZ, LAZARO

NORTHSIDE DR 2000 (Cont'd)

3330 HERNANDEZ, LAZARO A

HONDA, MARITZA

LLAGOSTERA, JANA

MARKEY, STEVE

MARTINEZ, JUAN

MATOS, ROSA E

MIRANDA, CARIDAD

MONTESINO, MIRIAN

NEVIUS, ROBERT

PADRON, OLGA L

PARMESANO, JUSTIN

REGUEIRA, SHARON M

RELIANCE MANAGEMENT SERVICES

ROBERTS, ROBERT

ROCHE, WILLIAM

ROCHNOWSKA, CECYLIA

RODRIGUEZ, ROBERTO

ROGUE, ROBERTO

ROLDAN, ANIBAL

SAUNDERS, PATRICK H

SAYUS, NICOLE M

SCHLESINGER, F

SOCA, JOSE

STJOHN, L

STRATOCASTER CHARTER BOAT

STULLER, BARBARA

SURI, JESUS

VILLAREAO, TAISHA M

WEINER, STEPHEN

WHISMAN, KENNY

3341 VURAL, EROL M

3369 CRISS, YUMI

3371 OCCUPANT UNKNOWN,

3373 ACTOR, C D

3375 WILKENS, J

WILKINS, JOHN

3377 OCCUPANT UNKNOWN,

3379 TUTTLE, J

3420 KEY WEST NEWSPAPER CORP

3424 CHURCH JESUS CHRST LTTR DAY

Target Street Cross Street Source
- Source EDR Digital Archive

16TH TER 1995

905	CANT MISS
910	YOUNG, MIKE S
1000	EDWARDS, RAY F
1001	OCCUPANT UNKNOWNN
1006	DOMENECH, JOSEPH A
	SNELL, CRAIG
1010	FERRARI, FLIP
	LAXER, LAURINE
	WEICKERT, PHILIP
1014	OCCUPANT UNKNOWNN
1015	RUSSELL, WILLIAM J
1018	OCCUPANT UNKNOWNN
1019	THORN, FLOYD J
1024	KOEHN, GEORGE W JR
1025	ADAMS, JAMES R
1102	BARNES, DALE
1103	CITY WINDOW CLEANING SERVICE
	GONZALEZ, MANUEL
1106	SANTANA, KANDIE
1107	DELPHUS, LEO
1110	CASAS, DAVIE A
1111	OCCUPANT UNKNOWNN
1114	HILSON, BUFORD
1115	NIDA, CHARLES
1118	BAKER, RAYMOND E
1119	BORRESEN, WILLIAM H
1122	JENKINS, ALBERT
1123	CABRERA, PETE
1202	BELLIDO, DE

Target Street Cross Street Source

→ EDR Digital Archive

NORTHSIDE DR 1995

314	2 WARDLOW, KEN	NETH D	
314	6 DENTAL SPECIA	LIST	
	GUZMAN, HECTO	OR .	
	SCHIFF JON DDS	8	
314	8 GRIZZLE ARTHU	R J MD PA	
315	0 FREDERICK HILE	DEBRANDT CO	
315	2 KAWA CONSTRU	ICTION INC	
	KEY WEST HTL 8	& MOTEL ASSOC	
	OASIS TRAVEL A	GENCY INC	
	ROWE DRY WAL	L	
315	4 CH2M HILL INTL	SVCS INC	
	DESIGN STUDIO	INC	
	OCCUPANT UNK	NOWNN	
331	2 APPELROUTH, R		
	AZZARO, DAVID		
	BALDWIN, DONA	LD	
	BARTLETT, ROG	ER	
	BARTON, A E		
	BEAUBIEN, ALAN	I	
	BELDOTTI, PAT		
	BLADH, M E		
	BRANN, MARK D		
	BRINGLESON, B	LL	
	CALLAWAY, TIM		
	CARON, DAVID J		
	CHAPLIN, CHARI	LES R JR	
	CHI, LAM L		
	COLLINS, CLAUD)E	
	CONN, CURT W		
	CRESMER, JIM		
	DAVILA, GREGO	RY	
	DAVIS, KESHA		
	DOYLE, JEFFRE	YM	
	DUART, M		
	EASTON, R D		
	EID, ROBERT		
	EYER, S E	0.4	
	FRANZETTA, ELI	SA	
	FRASCHETTI, S	AV/IATION INC	
	FREDERICKSON		
	FREEMAN, ELSIE		
	FUCHS, GERALD		
	GARCIA, ANITA L	-	
	GOUGH, ROSS	, LI	
	GRIEB, EDWARD		
	GRIFFIN, KATHR	TIN L	
	GRIFFITHS, P J HELP LINE		
	HOKSCH, MONR	∩E	
	HORDER, JIM	OL	
	TIONDEN, JIM		

NORTHSIDE DR 1995 (Cont'd)

3312 JACOBELLIS, G

JAGASIA, KAMAL

JOHANNESEN, JEANNE

JOHNSON, ARNETTE C

JORDAN, J

KATEHI, DENNY K

KATHEHIS, D

KAUFMANN, A

KOPYTA, FRANK W

LAMBERT, L

LARKIN, WILLIAM

LOT, JULIO

LUCERO, CHARLES

MACWILLIAMS, WILLIAM S

MARRONE, RICHARD M

MASON, ROBERT W

MATHESON, PHILIP

MCCORD, DOTTY

MCDANIEL, CR

MCDONNELL, JOHN J

MCEWEN, HELEN

MCMAHON, J

MCNAMARA, JOE

MCSWAIN, AMOS R

MEYER, MARK T

MILLER, BRIAN T

MULVANEY, WILLIAM P

NAVANI, N

NIEMIEC, LARRY A

OLLIS, BARBARA I

PATICK, WARREN

PAVLICK, KENNETH

PERKINS, NANCY G

PETRILLO, MIKE

PHIPPS, ANTHONY

PONDER, NADINE

REED, JASON

REID, BRANDON

RINTALA, EDSEL K

ROBERTS, E L

ROSCH, MARK

RUSHING, DAVID

SANTA CLARA CONDO ASSOC

SASI, MOSHE

SCOTT, GEORGE

SIMASEK, DEBBY

SPINELLI, RICHARD

STELLER, MURRAY H

STONE, ROY

STROMHOLT, CYNTHIA

NORTHSIDE DR 1995 (Cont'd)

3312 TANG, JIAN Z

TONG, HIK

TRAINORDOYLE, B

TURNER, M E

UFER, MA

VAGHELA, SAM

VETRANO, ANTHONY

WAGONER, E

WESTLAKE, L

WOLF, J J

WOOD, EVELYN S

WYDERKA, KENNETH

YINGST, DALE

YOEST, C

YOUNG, CE

YOUNG, H L

ZAHLER, GARY

ZAPATERO, GUSTAVO

ZIELNICKI, L

3314 ABADY, YANI

ALLEN, JEFF

ANSELL, CHARLES W

ASHE, E G

AVANT, ITASKA

BARRETT, BETSY

BELCHER, K

BERNSKOETTER, RICK A

BERTOLOTTI, ADRIAN

BILELLO, C

BIRD, RICHARD

BRENNAN, F J

BUDDE, MICHAEL J

BUIE, PAUL

CARTAGONA, NANCY

CASTANEDA, JOSE

CLAYTON, PAUL E

CLEVENGER, HENRY D

CLINE, P

COATES, JOAN J

CONNELL, JAMES

CREHAN, MICHAEL J

CRUSOE, JACK R

DAVIS, S

DEKOK, MARCIA L

DELONG, TIMOTHY

DEPAUL, DENNIS

DOWSE, GARRY

DURDEN, DARYL E

DUTCHMAN CARPET & UPHL CO

EATON, JUDY A

NORTHSIDE DR 1995 (Cont'd)

3314 ERICKSON, MARIA

FERNANDES, LINDA

FON, JOHN L

GAESSLER, LISA GARCIA, THOMAS M

GARTENMAYER, RICHARD L

GEORGE, GINA

GIBSON, BARRY F

GILVARY, K

GOOD, KATHRYN

GRAHAM, PHILIP S

GREEN, SANDRA

GRIFFITHS, KENNETH A

HAASE, FRANK

HAMMOND MYRON JR

HAYDEN, L

HERBST, GEORG

HERRINGTON, RON

HOCK, KENNETH V

HOLDING, M

ISREL, P

JANDERESKI, TODD

JARRELLS, KENNETH

JOHNSON, REX A

KERR, H

KERR, RICHARD

KEYS MORTGAGE CORPORATION

KONG, DAVIS

KOZA, JANE

LAPOINTE, GEORGE

LARE, NR

LEON, JOHN

LEVIN, BONNIE

LEVY, STEVEN A

LONGACRE, AUBREY

LOWREY, PETER M

LYNCH, DAVID M

MANDELL, ROBERT W

MANI, DILIP

MARCIANO, VICKI

MARTIN, MARY A

MCKENZIE, ROBERT

MEANS, ROBERT L SR

MEETZE, BRIAN

MILLER, TROY

MILLS, FRED W

MIRA, ARLENE

MONTEITH, M

MYERS, M

NEIDERHISER, GLENN M

<u>Target Street</u> <u>Cross Street</u> <u>Source</u>

✓ - EDR Digital Archive

NORTHSIDE DR 1995 (Cont'd)

3314 NEMETH, CARL

NESS, M

OLSON, STEPHEN

ORIY, SUSTER

OSBORNE, PHILIP L

OWEN, WAYNE JR

PAUL, DENISE

PENT, STEFAN F

PHILLIPS, BEVERLY

PIERSON, PATRICK

PINDER, JUANITA D

POLLOCK, DOUGLAS T

PRESTON, DONALD L

PRUNIER, FRANK P

RAMOS, DE

REVIELLO, JOANNA

RICHARDSON, A A

RODRIGUEZ, MELVA

ROSE, SIOUX

ROSENBERG, SUSAN B

RUFFENNACH, THOMAS A

SALCICCIOLI, WILLIAM

SANDAN INC

SANDERS, ROY

SARGENT, BETH

SAVILLE, DAVID F

SCHIEBREL, DEBORAH

SCROY, YVONNE D

SCULLY, A

SHEARIN, STEPHEN

SILCOX, DAN

SLAVIK, NOREENE

SLEEK, K

SMALL, J

SMITH, URSULA

STUNDER, DOROTHY

TAKACS, GREGORY L

TAMAGNI, WALTER

TAYLOR, GERALD A

TOMITA, K

TORRENCE, CA

TRNKA, JODY

TSANG, KALUENG

VEGA, WILSON A

WALKER, STEPHEN M

WALTERS, JACE D

WEINER, STEPHEN

WESTIN, CAROL

WINEGARDEN, LISA

WIREBAUGH, DAVID

Target Street Cross Street Source

→ EDR Digital Archive

NORTHSIDE DR 1995 (Cont'd)

	NOR I HOIDE DR	1995	(Cont'a)	
	VETMANI CARL S			
3314	YETMAN, CARL R YOUR FEET IN FLORIDA INC			
3377	BELILE, MARK E			
3379	TUTTLÉ, J			
3400	KNIGHTS OF COLUMBUS			
3420	KEY WEST NEWSPAPER CORP			
3424	CHURCH OF JESUS CHRIST			

Target Street Cross Street Source
- Source EDR Digital Archive

16TH TER 1992

910	YOUNG, MIKE S
1000	EDWARDS, RAY F
1006	DOMENECH, JOSEPH A
1015	GARCIA, ALBERT A
1018	CARMONA, G
1019	THORN, FLOYD J
1024	KOEHN, GEORGE W JR
1025	ADAMS, JAMES R
1106	SANTANA, DAMASO
1114	HILSON, BUFORD
1115	WOEHRLE, RICHARD H
1122	JENKINS, ALBERT
1123	CABRERA, PETE
1202	HOUSE, ENID B

Target Street Cross Street Source

- EDR Digital Archive

3148	GRIZZLE ARTHUR J MD PA
3152	KAWA CONSTRUCTION INC
3132	OASIS TRAVEL AGENCY INC
2454	
3154	CH2M HILL INTERNATIONAL CORP
3312	AMARO, DAVID B
	ANGER, BRUCE G
	BELDOTTI, PAT
	BLACKBURN, ROBERT
	BOGGESS, JASON
	BRANN, MARK D
	BRINGLESON, BILL
	BROWN, JAMES E
	CARDER, BRAD
	CHAPLIN, CHARLES R JR
	CHENG, CHUNG
	CHIPS, A A
	COOK, M
	CRESMER, JIM
	FIOURILLOO, CARMINE
	FLAT CRETE CONCRETE INC
	FREDERICKSON AVIATION INC
	FRIESEN, GREG
	GAESSLER, LISA
	GANLEY, DANIEL P III
	GIBSON, BARRY F
	HELP LINE
	HOKSCH, MONROE
	HOLMES, ALEC
	HUDSON, TERESA
	JOHNSON, ARNETTE
	KATEHI, DENNY K
	KRUTHOFF, C
	LOT, JULIO
	MARRONE, RICHARD M
	MCEWEN, HELEN
	MERKLEIN, FRANK
	MILLER, PAUL H
	MURPHREE, H D
	NIEMIEC, LARRY A
	PUTNAM, LISA
	REALTY & MANAGEMENT
	ROSE, CHRIS
	SANFORD, DAVID H SR
	SANTA CLARA CONDO ASSOC
	SATTERLEE, DEAN
	SPINELLI, RICHARD
	STELLER, MURRAY
	STITES, LYNN
	STONE, ROY
	TANG, JIAN Z

<u>Target Street</u> <u>Cross Street</u> <u>Source</u>

✓ - EDR Digital Archive

NORTHSIDE DR 1992 (Cont'd)

3312 TONG, HI K

UFER, MA

VAGHELA, G

VIA, TERRY

WASSERMAN, ERIC

WEAVER, K

WELLS, STEVEN

WOLF, J J

YOUNG, CE

YOUNG, RUSSELL

ZAHLER, DEBBIE

3314 ARNOLD, BRIAN

BOEHME, F

BONDURANT, TERRY

BRAMMERTZ, IRENE G

BURKHOLDER, RONALD

BURNHAM, S E

CAMPOS, CARLOS

CHIARAVALLOTI, D

DUTCHMAN CARPET & UPHL CO

ESPINOSA, ROBERTO

GREEN, SANDRA

GULLEDGE, R

HAMMOND MYRON JR

HARRIS, M

HAYDEN, L

HOEBEE, WILLIAM S

HOMOLA, MILAN

HULTGREEN, K

KERR, H

KERR, RICHARD

LEVY, STEVEN

LOVE, JANET

LU, SHELDON D

MACNAMARA, TIM

MACY, LISA

MAYFIELD BILLY DDS

MILES, M

MONTEITH, M

NESS, M

OLD TOWN ELECTRIC INC

OWENS, KEN

POPE, BARRY

PRUNIER, FRANK P

PULGY ENTERPRISES INC

ROSE, SIOUX

SCHANTZ, ELLEN

SCHIEBREL, DEBORAH

SPENCER, KEITH

TOTAL TEMPERATURE CONTROL

Target Street Cross Street Source

- EDR Digital Archive

NORTHSIDE DR 1992 (Cont'd)

3314 TTIBBLE, RICK
UNDERWOOD, GARY
WALKER, STEPHEN M
WEDDELL, JEFF
WILLS, GEORGE S

YOUR FEET IN FLORIDA INC

3420 KEY WEST NEWSPAPER CORPORATION

3424 LDS CHURCH

16TH TER 1987

15TH ST-Contd EAGLE AV INTERSECTS PEARL AV INTERSECTS FLAGLER AV INTERSECTS 15 16TH TER -FROM 900 17TH ST SOUTH ZIP CODE 33040 17TH ST INTERSECTS 900 Dekker Joleen H Mrs @ 905 Blackwell John F III @ 296-3751 906 Christian Raymond D @ 294-9380 909★Elliott Robt © 296-7239 910**★**Young Mike S 296-7939 NORTHSIDE ST INTERSECTS 1000 Edwards Ray F @ 296-2783 1001 Vargas Lionel D @ 294-1732 1006 Domenech Joseph A @ 294-3305 1010 Mayfair Patricia 292-1623 1011 Campo Linda @ 296-6804 1014★Sawyer J B 1015 Garcia Albert A @ 294-3454 1018★Carmona Galfira Mrs @ 1019 Thorn Isabel A @ 296-5605 1024 Phillips Cynthia Mrs @ 1025 No Return 1102★Maxwell Melvin L @ 294-8739 1103 City Window Cleaning Services 296-3339 Gonzalez Manuel Jr @ 296-3339 1106 Santana Damaso Jr @ 294-7190 1107 Delphus Leo @ 296-5543 1110 Casas Davie Mrs 1111 Hayes John A @ 294-0358 1114 Hilson John B @ 296-8036 1115 Woehrle Richd H @ 296-8682 1118 Atkinson John @ 1119 Kerr Richd A @ 296-5102 1122 Jenkins Albert @ 296-2848

1123 Cabrera Peter V @ 296-6634

1202	House Enid B Mrs ◎ 296-8710
1203	Conti Robt © 294-9397
	Malsheimer John H Jr ®
	296-6486
1207	Godwin Annis M @ 294-0916
1210	Gentry Bernard H @
1211	Erwin Robt L @ 296-8349
	Gentry Bonnie
1215	Bazo Helga M Mrs © 296-9775
1218	Robins Celia
1219	Jones Alice J @ 294-0517
NU	MBERS REVERSED
3435	Domaschenz Walter O © 294-4284
3436	Vacant
3425	Grellet Laura Mrs © 296-3251
3415	Sawyer Elena M Mrs © 296-8732
3416	Thompson Charles J ⊚ 294-1876
3405	Sawyer Nelson A © 294-7379
RO	I ST -FROM N OSEVELT BLVD EAST 1

5

ZIP CODE 33040 830 Carey Clyde J @ 831 Ramirez Miguel A @ 296-5002 16TH TER BEGINS 17TH TER BEGINS 905 Jimenez Manuel A 296-3659 906 Phillips Willis L @ 294-7098 909 Teijido Jose @ 910 Hall Gregory L 914 Oropeza Pablo J 294-3322 NORTH SIDE DR INTERSECTS 1000 Fable Helen @ 1001 Kicklighter Carl K @ 294-6056 1006 Demblowski Dolores A @ 1009 Schoneck Dan 294-1215 1010 Wells Erma L @

1013 Gates Mary E Mrs

NORTHSIDE DR-Contd	302 Parnell Bonita
14TH ST INTERSECTS	303 Fuller Frank
3131 Southeast Bank N A (br)	304 Stone Roy
292-6650	305 Jewell Harry F 296-2209
3305 Vacant	306 No Return
3312 Casa Solana Condominium	307★Murphree H D 296-4910
294-6262	308 Vacant
101★Allen David S 294-1592	309 Richmond John 296-6333
102 Vacant	310★Cilley David R 296-8590
103 Harden Wm 296-4362	311 ★ Long John 296-7902
104 Tosch	312 Darby
105 Mc Coy 296-3265	313 Stromholt
106 Sehmork Susan	314 Johnson Wm M
107 Cavenagh C	315 Egan Frank B 294-5831
108 Realty & Management &	316★Mimi Cindy
Assoc 294-6262	318 Vacant
109★Heindl Kim R	401 Adams
110 May Mike	402 Mc Namara Jos H
111 Mc Cord Dottie @	294-4937
294-7314	403 Richmond Frank 296-4463
112 Vacant	404 Wiatrowski
113 Woodall Minor E III	405 Pellicier
114★Ruzinsky Martin	406 Daswaney Arjan
296-0555	407 Condos Rigas @ 296-9645
115 Carroll	408 Easton Jeen 294-1378
116 Erickson Roth ⊚	409 Guradd Gorge
294-8968	410 Vacant
201 Marcia J J 294-6383	411 Tong H K @ 294-4707
202★Seaman Barbara ⊚	412★Kell J
294-6534	413 Evans Ann 296-3415
203 Higgens	414 Macecevic
204 Kosowski	415 Godoy
205 Kaufman	416 Farrington
206 Vacant	501 Hall G 295-8016
207★Kayian Harry 296-0176	502 Wallace G
208 Mulvaney Wm @	503 Mc Sule Lorry
294-2839	504★Rolevicz Timothy
209 Vacant	294-7655
210 Bailey Susan P 296-0406	505 Ford J
211 Barbarro Anna 294-5484	506 Savill Albert 294-4722
212 Scott Mina @	507 Bowen Ron
213 Appelrouth Rachel	508 Hawkins
296-3714	509 Horton Peter @ 294-0316
214 Lambert La Donna	510★Thompson Dorothy
215 Windover Steve 294-6306	294-3944
216 Evans Dottie G @	511 Mikesell Sherri
296-3415	512 Harris Phyllis
301 Doyle Jeffrey M ◎	513 Leoparto Collard
296-5710	514 Lacey

<u>Target Street</u> <u>Cross Street</u>

<u>Source</u>

Polk's City Directory

	110	
NO	RTHSIDE DR-Contd	16 Mills Arthur
	515 Martins	16a Realty & Management
1	516 No Return	Associates
	601 Mc Kinstry S	17 Bracken
1	602★Burzynski E T ◎	18 Kainan J V
1	296-4930	21 Hepburn Flo
	603 Comstock Gerald 294-6378	22 Henderson Joe
	604 Finney	22a★Medina Francisco
	605 Ratcliff C	296-9641
	606 Heilemann H	23 Mayfield Bill J
	607 Corbett Glenn R 296-4579	23a No Return
	608 Prevatt	24 Crittenden Bill
	609★Breeze B F © 296-0035	25 Keswani Ron
	610 Corsi Joe 296-7038	25a No Return
1	611 Hoksch	26 Deevan Frank
	612 Hren Boulis ®	27 Chulani Govina
1	613 Johnson Arnett C ®	27a Groggan Thos
	296-2865	28 No Return
	614 Colson J	28a Vacant
	615 Lemich	29 Bass Clay
	616 Fedesch F 294-6317	29a U S P A-I R A financial
	702★Siuta	planning 296-9609
	703 No Return	30 Vacant
	704 No Return	31★Kiplinger M Mrs 296-5766
10	705★Fleck	32 No Return
		33 Kesar David 296-0211
	706 Taylor Lucas 294-1621	
	707 Shahan Philip 296-4667 708 Filkins Deborah 294-6813	34 Velaquez David 296-6340 35 Sammonds Gilbert
		36 Vacant
	709 Chaplin Chas © 294-8584 710 Burke	41 Nall Michl
	711 Morrison Dorothy ©	42 Engel Henry
	294-8548 712 Shell	43★Simpson John © 296-7324
		44 Sharpe Randall
	713 Berquisot	45 Bodiford Raymond O 46 Warner H
	714 Perry Jas 294-7416	47 Hartrick C
	715 Collins Claude 294-8541	
	716★Wayland Paul D	48 No Return 51 Herbst Geo
0405	296-6696 No Return	
A. T. O. T. T.		52 Connell James L 296-4432
3314	Solana Village 294-2455	53 Grantham Edw
100	11 Vacant	54 Cline Peggy 296-6383
117	11a Grizzle Arth J 294-5559	55 Greene Timothy O ®
1	12 Robinson Thos H Jr	294-8501 56 Toylor James 204 8222
	296-9708	56 Taylor Jerry 294-8233
	13 Johnson J	61 Malone John
-	14 Vacant	62 Laliberte James
	15a Key West Towers Inc	63 Auerbach Barry
	real est 294-6262	64 Sandoval Janet 294-0071
	15 Eid Steve	65 Kerr Henry 296-4372

1987

NORTHSIDE DR

NORTHSIDE DR-Contd 66 Brennan Franklin J 296-7953 67 Brody D 294-1960 68 Jennelle Vincent 296-8892 71 Dahlstrom J Neil 72 Hitchcock Paul D 73 Richardson Audrey 74 Secton Gladys 75 Swift Imogene 76 Akers Basil 81 Lawrence Jeff 82 Kerns Sharon 83 Albury Wm 84 Bird Richd 85 Entin Alvin 86 Osborne Phillip 88 Otteson Constance 91 Alkise Steven 92 Jeung Yiu S 294-1720 93 Pent Stefan 294-5662 94 Mc Mahon John C IV 95 No Return 96★Brammertz Irene G @ 294-3137 97 No Return 98 Halbert Thos 124★Stacer Richd K 125★Wyker Walter J 294-6169 131★Vignaux Theodore A @ Leisure Vacation Services Of Florida Keys 294-8077 3424 Church Of Jesus Christ Of Latter Day Saints 294-9400 16TH TER INTERSECTS 3425 Gabriel Carl M @ 296-5930 17TH ST INTERSECTS 3515 Wells Sibley Mrs @ 296-2946 3525★Trabucchi John A @ 3539 ★Boulon John F @ 296-4295 17TH TER INTERSECTS 3601 Petersen Dale K @ 296-8723 3604 Elwood Bert W @ 294-3406 3605 Hoeffer Tracy 296-4780 3608 Pinder Joseph H @ 294-3589 3609 Tong H Kwun @ 294-0590

3612 Koller Ruth J @ 294-0928

Octo Venera Palais M Mas @
3613 Vargas Dulcie M Mrs © 294-4088
3616 Vasquez Alfredo @
3617 Plowman Francine M Mrs ◎ 294-2760
3618 Gerhard Dorothy K Mrs ⊚ 296-2672
3621 Peak Thos @ 296-5408
3625★Evans Wm winter res
3629 No Return
3700 Fernandez Rene E ◎
294-1524
3704★Guiterrez Ramona ®
3708★Vidal Fermin @ 296-2201
3712 Sawyer Charles D @
294-5705
3716 Cruz Tony O ◎
18TH TER INTERSECTS
3720 Hawthorn B @ 294-2925
3800 Quesada Armando carp @
294-9281
20TH ST BEGINS
White the second
18
OCEAN SPRAY TRLR CT
OCEAN SPRAY TRLR CT
OCEAN SPRAY TRLR CT -LOCATED ON MALONEY AV
OCEAN SPRAY TRLR CT -LOCATED ON MALONEY
OCEAN SPRAY TRLR CT -LOCATED ON MALONEY AV ZIP CODE 33040 LOTS
OCEAN SPRAY TRLR CT -LOCATED ON MALONEY AV ZIP CODE 33040 LOTS 1 Transient
OCEAN SPRAY TRLR CT -LOCATED ON MALONEY AV ZIP CODE 33040 LOTS
OCEAN SPRAY TRLR CT -LOCATED ON MALONEY AV ZIP CODE 33040 LOTS 1 Transient
OCEAN SPRAY TRLR CT -LOCATED ON MALONEY AV ZIP CODE 33040 LOTS 1 Transient 4 Garrison Doris M
OCEAN SPRAY TRLR CT -LOCATED ON MALONEY AV ZIP CODE 33040 LOTS 1 Transient 4 Garrison Doris M 5 Transient
OCEAN SPRAY TRLR CT -LOCATED ON MALONEY AV ZIP CODE 33040 LOTS 1 Transient 4 Garrison Doris M 5 Transient 10 Transient OLIVIA ST -FROM FORT ST
OCEAN SPRAY TRLR CT -LOCATED ON MALONEY AV ZIP CODE 33040 LOTS 1 Transient 4 Garrison Doris M 5 Transient 10 Transient OLIVIA ST -FROM FORT ST EAST 1 NORTH OF
OCEAN SPRAY TRLR CT -LOCATED ON MALONEY AV ZIP CODE 33040 LOTS 1 Transient 4 Garrison Doris M 5 Transient 10 Transient OLIVIA ST -FROM FORT ST
OCEAN SPRAY TRLR CT -LOCATED ON MALONEY AV ZIP CODE 33040 LOTS 1 Transient 4 Garrison Doris M 5 Transient 10 Transient OLIVIA ST -FROM FORT ST EAST 1 NORTH OF TRUMAN AV
OCEAN SPRAY TRLR CT -LOCATED ON MALONEY AV ZIP CODE 33040 LOTS 1 Transient 4 Garrison Doris M 5 Transient 10 Transient OLIVIA ST -FROM FORT ST EAST 1 NORTH OF

102★Herring Gail ◎

Rear Vacant

Rear Vacant

103 County Public Health Unit

106 Baker Nathaniel 294-0363

(Nutrition Prog)

16TH TER 1984

15 16TH TER -FROM 900 17TH ST SOUTH ZIP CODE 33040 17TH ST INTERSECTS 900 Dekker Joleen H Mrs @ 905 Blackwell John F III @ 296-3751 906*Christain Raymond @ 294-9380 909 Balbontin Joseph R @ 910 Golden Giesela M NORTHSIDE ST INTERSECTS 1000 Edwards Ray F @ 296-2783 1001 Vargas Lionel D ⊚ 294-1732 1006 Domenech Joseph A @ 294-3305 1010 Clawson Walter C Jr @ 294-3687 1011 Johnson J B @ 1014 Sawver J B @ 294-7963 1015 Garcia Albert A @ 294-3454 1018 Powell Galfira Mrs @ 1019 Thorn Isabel A @ 296-5605 1024 Phillips Cynthia Mrs @ 1025 * Adams Jas B @ 1102 Vagnini Thos J @ 1103 City Window Cleaning Services 296-3339 Gonzalez Manuel Jr @ 1106 Santana Damaso Jr © 294-7190 1107 Delphus Leo @ 296-5543

1207 Godwin Annis M @ 294-0916 1210 Gentry Bernard H @ 294-3930 1211 Erwin Robt L @ 296-8349 1214*Fauquenot D 294-3389 1215 Bazo Helga M Mrs @ 296-9775 1218 Woehrle John F ⊚ 294-9738 1219 Jones Alice J @ 294-0517 NUMBERS REVERSED 3435 Domaschenz Walter O @ 294-4284 3436 Cavanagh Jerome M 294-6103 3425 Grellet Albert @ 296-3251 3415 Sawyer Elina Mrs @ 296-8732 3416 Thompson Charles J @ 294-1876 3405 Sawyer Nelson A @ 294-7379

15

17TH ST -FROM N ROOSEVELT BLVD EAST 1 NORTH OF 13TH ST

ZIP CODE 33040 830 Carey Clyde J @ 831 Ramirez Miguel A @ 296-5002 16TH TER BEGINS 17TH TER BEGINS 905*Woodman Brian 296-3376 906 Phillips Willis L @ 294-0021 909 Teijido Jose @ 910 Davila Cesar J 914*Oropeza Pablo J 294-3322 NORTH SIDE DR INTERSECTS 1000 Fable Helen 1001 Kicklighter Carl K @ 294-6056 1006 Demblowski Dolores A @ 1009 Schoneck Dan 294-1215 1010 Wells Erma L @ 1013 Gates Donald L 1014 ★Del Pino Geo Jr © 294-0830 1017 No Return 1018

★Brittain Russell 294-3158

1110 ★ Casado C G Mrs ⊚

1115 Woehrle Richd H @

296-7040

1119 Kerr Richd A @ 296-5102

1111 Haves John A @ 294-0358

1114 Hilson John B @ 296-8036

1122 Jenkins Albert @ 296-2848

1123 Cabrera Peter V @ 296-6634

1202 House Enid B Mrs ⊚ 296-8710

1203 Blenck Richd @ 294-2194

1206 Malsheimer Harriet Mrs © 296-6486

Source
Polk's City Directory

NORTHSIDE DR 1984

NORTHSIDE DR —FROM 920

KENNEDY DR NORTH

ZIP CODE 33040 14TH ST INTERSECTS

3131 Southeast Bank N A (br) 294-4601

3305 Vacant

3312 Casa Solana Condominium

294-6262

101★Kurr Kenneth

102 Vacant

103 Vacant

104 * Armad Susan

105 Mc Coy

106 Vacant

107 Vacant

108 Realty Mangement &

Assoc 294-6262

109*Lynch Jerry 294-1721

WANT THE WANT CHARTETER

<u>Source</u> Polk's City Directory

	CONTRACT INVASOR OF THE PARTY O
NORTHSIDE DR—Contd	401★Bunch Janet
110★May Mike	402 De Poo Jacquelyn L Mrs
111★Mc Cord Dottie ⊚	294-6812
294-7314	403★Richmond Frank
112★Collins Mark	296-4463
113★Downing Jan	404 Shaw John @ 294-6387
114★Henderson Jos 294-0725	405★Barbaro Anna 294-5484
115 Vacant	406★Sottile Patricia
116★Mason Robt W ⊚	407★Condos Rigas ⊚
294-8968	296-9645
201*Yongue Diane 294-0770	408★Armstrong Gary
202★Delgado Skip ⊚	294-6208
294-0125	409 Vacant
203 Burke Joseph F 294-5671	410 Vacant
205★Pritzker Boris ⊚	411★Hitchock Paul ⊚
206 Vacant	294-0590
207 Maier Anton Jr 294-2695	412*Tong Tommy 294-0590
208 Mulvaney Wm ©	414 Vacant
209 Vacant	415★Hepburn Flo
210 Berez	416*Pendergast Madeline ©
211 Beckhaus Lawrence	294-9735
294-8860	501 * Short
	502 Vacant
212 Montsalvatge Stephanie © 294-5481	503 Mowe John
213*Appelrouth Rachel	504 Vacant
296-3714	505+Swill Albert 204 4722
214*Hancock Bill	506*Savill Albert 294-4722
215*Stern Arnold C	507 Vacant
216*Evans Dottie G	508 Vacant
296-3415	509 Horton Peter ⊚ 294-031€
301 Doyle Jeffrey M ⊚	510★Long Russell
296-5710	511*Mikesell Sherri
302★Parnell Bonita	512*Nelms Trace 294-8112
303★Mani	513 Vacant
304★Stone Roy	514*Sievers
305 Jewell Harry F 296-2209	515★Martins Calvo ⊚
306 Waite Monelle ©	294-4549
294-6930	516*Rodriquez Ricky
307 Berquist	601 Diaz
308 Beldotti Patricia Mrs ©	602 Levy Richard @ 294-948
296-3475	603 Comstock Gerald 294-637
309*Richmond John 296-6333	604 Vacant
310★Collins Jeff 296-6398	605*Bunch Sam 296-8728
311★O'Connley Robt 294-3197	606 Vacant
312 Vacant	607 Vacant .
313*Cox Paul 296-7114	608★Prevott Ernest ⊚
314 Johnson Wm M	294-0048
315★Egan Frank 294-5831	609★Debevek Frank ⊚
318 Vacant	294-0695

27★Pinder Donna 28★Jagasia Kamal
THE PARTY OF THE P
29★Cannon Jon
29a U S P A-I R A financial
planning 296-9609
30*Blankenship Larry S
294-7164
31*Vermette Anna S
296-5283
32*Martin Mary
33*Kesar David 296-0211
34*Gabrels Miriam B
296-6340
35*Sammonds Gilbert
36 Vacant
41*Welch David
42*Engel Henry
43★Breeze Brenda
44*Sharpe Randall
45*Bodiford Raymond O
46★Glass Herb
47★Wites Jack
48 Vacant
Church Of Jesus Christ Of
Latter Day Saints 294-9400
H TER INTERSECTS
Gabriel Carl M @ 296-5930
H ST INTERSECTS
Wells Sibley Mrs @ 296-2946
Page Vernon C ⊚ 294-7101
Keefover John
H TER INTERSECTS
Petersen Dale K © 296-8723
Elwood Bert W @ 294-3406
No Return
Pinder Joseph H @ 294-3589
Tong H Kwun ⊚ 294-0590
Koller Ruth J ⊚ 294-0928
Vargas Dulcie M Mrs ©
294-4088
Vasquez Alfredo ⊚
Plowman Francine M Mrs © 294-2760
Gerhard Dorothy K Mrs @
296-2672
296-2672 Peak Thos © 296-5408
1

Polk's City Directory

NORTHSIDE DR—Contd	
3700 Fernandez Rene E ⊚ 294-1524	
3704 No Return	
3708 Price Robt E @ 294-6572	
3712 Sawyer Charles D ⊚ 294-5705	
3716 Cruz Tony O @	
18TH TER INTERSECTS	
3720★Hawthorn B @ 294-2925	
3800 Quesada Armando carp © 294-9281	
20TH ST BEGINS	

16TH TER 1980

13

16TH TER-Contd 900 Dekker Joleen H Mrs @ 294-2218 905 Blackwell John F III @ 296-3751 906 Cassaw Danl H 294-5017 909 Balbontin Joseph R 910 Golden Giesela M NORTHSIDE ST INTERSECTS 1000 Edwards Ray F @ 296-2783 1001 Vargas Lionel D @ 294-1732 1006 Domenech Joseph A ⊚ 294-3305 1010 Clawson Walter C Jr @ 294-3687 1011 Johnson J B @ 294-9285 1014★Sawyer J B 1015 Garcia Albert A @ 294-3454 1018 Powell Stacy E @ 294-6158 1019 Thorn Isabel A @ 296-5605 1024 No Return 1025 Zerba Ravmond Jr 296-9733 1102 Vagnini Thos J 294-1973 1103 City Window Cleaning Services 296-3339 Gonzalez Manuel Jr @ 1106 Jackson Judy © 294-3028 1107 Delphus Leo 296-2164 1110★Casas Davie Mrs 1111 Haves John A @ 294-0358 1114 Hilson John B @ 296-8036 1115 Woehrle Richd H 296-8682 1118 Atkinson John @ 1119 Kerr Richd A @ 296-5412 1122 Jenkins Albert @ 296-5409 1123 Cabrera Peter V @ 296-6634 1202 House Enid B Mrs @ 296-8710 1203★Blenck Richd ⊚ 1206 Malsheimer Harriet Mrs 296-6486 1207 Godwin Harold E @ 294-0916 1210 Gentry Bernard H @ 294-3930 1211 Erwin Robt L @ 296-8349 1214★Braude Marge 1215 Bazo Helga M Mrs @ 296-9775

1218*Woehrle John
1219 Jones Alice J 294-0517
1224 Adair Michael D exp
NUMBERS REVERSED
3435 Domaschenz Walter O ©
294-4284
3436*Goulett Al
3425 Grellet Albert © 296-3251
3415 Sawyer Elina Mrs ©
296-8732
3416 Thompson Charles J ©
294-1876
3405 Sawyer Nelson A ©
294-7379

15

17TH ST —FROM N ROOSEVELT BLVD EAST 1 NORTH OF 13TH ST

ZIP CODE 33040 830★Carey Clyde J ⊚ 831 Ramirez Miguel A @ 296-5002 16TH TER BEGINS 17TH TER BEGINS 905 Transient 906★Phillips Willis L © 294-0021 909 Sawyer Jed V @ 294-1569 910 Davila Cesar J 914 No Return NORTH SIDE DR INTERSECTS 1000★Fable Helen 1001 Kicklighter Carl K @ 294-6056 1006 Demblowski Dolores A @ 1009 No Return 1010★Sanchez Perfecto ⊚ 294-0323 1013 Gates Donald L 1014 Ramirez Georgina 1017 Shale Isaac ⋆Del Pino Geo Jr 294-0838 1018 Summerland Electric contrs 294-4633 *Losley F A ⊚ 294-6933 *Alfonso Dalia L Mrs 296-6192

1021 Calleja Mario @ 294-4175

1024 Alting Clarence J 294-0182

NORTHSIDE DR 1980

106

NORTHSIDE DR-Contd 3131 Florida First National Bank Of The Florida Keys (br) 294-4601 3305 Key West Tropicals nurserymn 296-2445 3312 Casa Salama Apartments 294-6262 308 * Cates Allene @ 294-4946 314**★**Johnson Wm M 315★Gracik Phillip G 411 ★Tong Tommy ® 412★Folsom Thos A ⊚ 705★Steller Charles E ⊚ 709★Washbish Donald A 711*Steller Murray H @ **★Collins John R** ⊚ **★Doyle Jeffrey** ⊚ *Eid Steve **★Jacobsen Bob © 294-3626** *Mc Carthy James H ⊚ 296-8013 *Reeves Clay @ 3405 Milton Wm W @ 296-8925 3424 Church Of Jesus Christ Of Latter Day Saints 294-2812 16TH TER INTERSECTS 3425 Gabriel Carl M @ 296-5930 17TH ST INTERSECTS 3515 Wells Ernest @ 296-2946 3525 Page Vernon C @ 294-7101 3535 Conrady Bert G 3539 Touster Lillian Mrs @ 17TH TER INTERSECTS 3601 Petersen Dale K @ 296-8723 3604 Elwood Bert W @ 294-3406 3605 Hoeffer Richd E Jr @ 294-2786 3608 Pinder Joseph H @ 294-3589 3609 Dupee Donald E @ 294-0053 3612 Koller Sven H @ 294-0928 3613 Vargas Dulcie M Mrs © 294-4088 3616★Vasquez Alfredo © 3617 Plowman Francine M Mrs @ 294-2760 3618 Gerhard John R @ 296-2672 3621 ★Peak Thos © 296-5408

3615 Harrell Luise

294-1524
3704 Vacant
3708 Cade Arth W ©
3712 Sawyer Charles D ©
294-5705
3716 Cruz Tony O ©
18TH TER INTERSECTS
3720 Pulkkinen Davis S ©
296-9588
3800 Quesada Armando carp ©
294-7428
20TH ST BEGINS

3700 Fernandez Rene E @

OCEAN SPRAY TRLR CT

LOCATED ON MALONEY

AV

ZIP CODE 33040 LOTS 1*Pettus Jas L 4 Transient (4-14)

ZIP CODE 33040

OLIVIA ST —FROM FORT ST EAST 1 NORTH OF TRUMAN AV

100 Goldsmith Iva M Mrs @ 296-6707 102 Roberts Matilda Mrs 106 Gibson Malvise Mrs 296-2695 110 Green Omego 112 Portier James A Jr 114 Avery Michl 294-8212 EMMA ST INTERSECTS 203 Vacant 204 Allen Harold E 294-0510 206 Quintano Blondie @ 208 Saunders Alf L @ HUTCHINSON LA BEGINS 209 Allen Verdelle Campbell Reuben 294-1402 210 Major Charles @ 294-5310 211 Demeritt Julia 217*Murphy Michl

Polk's City Directory

16TH TER

1975

15

16TH TER —FROM 900 17TH ST SOUTH

ZIP CODE 33040 17TH ST INTERSECTS

900 Dekker Joleen H Mrs © 294-2218

905 Blackwell John F III © 296-3751

906 Mc Keown J Bruce © 294-5019

909 Balbontin Joseph R @

910 Phillips Clarence W © 296-9503

NORTHSIDE ST INTERSECTS

1000 Edwards Ray F @ 296-2783

1001 Vargas Lionel D @ 294-1732

16TH TER 1975

16TH TER—Contd 1006 Domenech Joseph A ©	3415 Sawyer Elina Mrs @ 296-8732
294-3305 1010 Clawson Walter C Jr ©	3416 Thompson Charles J © 294-1876
294-3687 1011 * Johnson J B © 294-9285	3405 Sawyer Nelson A @ 294-7379
1014 Hoppmeyer Roy E © 294-1224	15
1015 Garcia Albert A @ 294-3454	17TH ST —FROM N
1018 Powell Stacy E @ 294-6158	ROOSEVELT BLVD EAST 1
1019 Thorn Floyd J ⊚ 296-5605	NORTH OF 13TH ST
1024 Poppell T A 294-5309	
1025 Thomson Frank W ⊚	ZIP CODE 33040
294-6437	830 Jeffcoat Jack C Jr ©
1102 Flinn Jack L ⊚ 294-3027	294-4710
1103 City Window Cleaning Services 296-3339	831 Ramirez Miguel A @ 296-5002 16TH TER BEGINS
Gonzalez Manuel Jr ®	17TH TER BEGINS
1106 * Martin Paul C @ 294-3581	905 * Sharp Ronny D 294-0064 906 Medlock Claire W Mrs ©
1107 Delphus Leo J © 296-2164 1110 Hood Harry L ©	294-0021
1111 * Eden Nathan E @ 296-9791	909 Torres Jose © 294-9459
1114 Hilson John B @ 296-8036	910 * Brye Mary L Mrs
1115 * Rickard F B 294-3667	914 Oropeza Pablo J © 294-3322
1118 Atkinson John ©	NORTH SIDE DR INTERSECTS
1119 Kerr Richard A ⊚ 296-5412 1122 Jenkins Albert D ⊚	1000 Demblowski Dolores © 296-8266
296-5409	1001 Kicklighter Carl K ©
1123 Cabrera Peter V @ 296-6634	294-6056 .
1202 House Enid B Mrs © 296-8710	1006 Almyda Leona H Mrs © 296-3874
1203 Briggs Jesse L ⊚ 294-1944 1206 Malsheimer Harriet Mrs	1009 * Przelomsky Henry R 296-8771
296-6486	1010 Wells Charles W ⊚ 296-9914
1207 Godwin Harold E ®	1013 Gates Donald L 296-6285
294-0916	1014 Del Pino Geo Jr © 294-0838
1210 Gentry Bernard H ⊚	1017 ★ Doctor Arnett T ⊚
294-3930	1018 Cotton Robt F @ 294-3481
1211 Erwin Robt L @ 296-8349	1021 Calleja Mario @ 294-4175
1214 No Return	1024 Mc Alister Forrest G ©
1215 Bazo Frank A @ 296-9775	296-6746
1218 * Fowler Howard G 296-6770	1101 * Garbett Wm S 29-6280
1219 Jones Alice J 294-0517	1105 Mims Jeanette D Mrs ©
1224 Albright Michael D exp cos	1106 Carey Benj E @ 296-8938
NUMBERS REVERSED	1109 Gregory Douglas R ⊚ 296-5906
3435 Domaschenz Walter D © 294-4284	1110 Pinder Gary B © 294-9923
3436 Long Wm P 294-0401	1110 Finder Gary B © 294-9923
3425 Grellet Albert © 296-3251	1114 Wells Charles 294-3660

Source
Polk's City Directory

1975

NORTHSIDE DR

15

NORTHSIDE DR —FROM 920 KENNEDY DR NORTH

ZIP CODE 33040 14TH ST INTERSECTS

3269 * Leonard Ronald E © 294-6800

3312 Aldersgate Retirement Center 294-6262

3405 Vacant

3424 Church Of Jesus Christ Of Latter Day Saints 294-9400

16TH TER INTERSECTS

3425 Gabriel Carl M @ 296-5930

17TH ST INTERSECTS

3515 Wells Ernest @ 296-2946

3525 Hile Wm D @ 294-3356

3539 * Touster B

17TH TER INTERSECTS

3601 Petersen Dale K @ 296-8723

3604 Elwood Bert W @ 294-3406

3605 Hoeffer Richd E Jr © 294-2786

3608 Pinder Joseph H @ 294-0108

3609 Dupee Donald E @ 294-0053

3612 Koller Sven H @ 294-0928

3613 Vargas Dulcie G Mrs © 294-4088

3616 King Charles C ⊚ 294-7271

3617 Plowman Houston L © 294-2760

	106
NORTHSIDE DR—Contd	
3618 Gerhard Dorothy K Mrs © 296-2672	
3621 Peak Thos J pntr contr © 296-5408	
3625 * Elwood Ruth R Mrs © 296-5241	
3700 Fernandez Rene E © 294-1524	
3704 Caso Diego L @ 294-2037	
3708 Cade Arth W @ 296-2408	
3712 Sawyer Charles D © 294-5705	
3716 Cruz Tony O ©	
18TH TER INTERSECTS	
3720 * Shannon Frank X © 294-7307	
3800 * Quesada Armando carp 294-6929	
20TH ST BEGINS	

Target Street

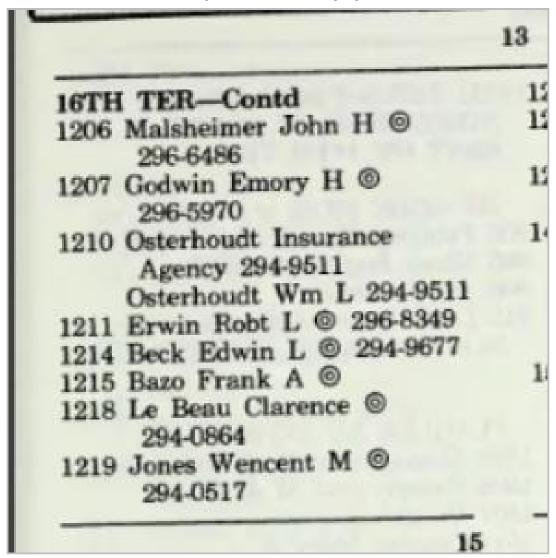
Cross Street

Source
Polk's City Directory

16TH TER 1970

15 16TH TER -FROM 900 17TH ST SOUTH ZIP CODE 33040 NUMBERS IRREGULAR 3405 Sawyer Berlin A Jr @ 296-8732 3415 Vacant 3416 Thompson Charles J @ 294-3314 3425 Griffith Lorena R Mrs @ 3435 Domaschenz Walter D @ 294-4284 3436 Long W Palmer @ 294-4545 17TH ST INTERSECTS 900 Dekker Joleen H Mrs 294-2218 905 Stiles Ralph J 296-5872 906 Schontag Richd 294-4217 909 Balbontin Joseph R @ 910 Chambers J Thos 296-5713 NORTHSIDE ST INTERSECTS 1000 Mc Call Roderick M 296-5238 1001 Vargas Lionel D @ 294-1732 1006 Domench Joseph 294-3305 1010 Clawson Walter C Jr © 294-3687 1011 Hurt Donald @ 1014 Vacant 1015 Garcia Jose R 1018 Lawler John D @ 296-3963 1019 Thorn Floyd J @ 296-3579 1024 Vacant 1025 Maynard David 294-1532 1102 Flinn Jack L @ 1103 City Window Cleaning Co 296-3339 Gonzalez Manuel Jr @ 1106 Carey Wm A Jr 1107 Vacant 1110 Vacant 1111 Clemons Gerald H @ 296-2777 1114 Hilson John B © 296-8036 1115 Bowers Paul E @ 296-5343 1118 George Robert 294-2463 1119 Kerr Richard A @ 296-5412 1122 Jenkins Albert D @ 296-5409 1123 Sawyer Nelson A @ 294-3802 1202 House Herbert B @ 296-8710 1203 Briggs Jesse L @ 294-1944

16TH TER 1970



Polk's City Directory

NORTHSIDE DR

1970

NORTHSIDE DR —FROM 1000 16TH TER EAST 1 SOUTH OF N ROOSEVELT BLVD ZIP CODE 33040 3405 Cullop Herman 16TH TER INTERSECTS 3425 Gabriel Carl 296-5930 3515 Wells Ernest © 296-2946

NORTHSIDE DR 1970

100

NORTHSIDE DR—Contd
3525 Hutchinson Edw S 111 © 294-2890
3539 Touster Florence
17TH TER INTERSECTS
3601 Petersen Dale K ⊚
3604 Elwood Bert W @ 294-340
3605 Hoeffer Richd E Jr © 294-2786
3608 Pinder Joseph H © 294-0108
3609 Dupee Donald E © 294-0053
3612 Kohler Sven @ 294-0482
3613 Vargas Rogelio @ 294-408
3616 King Charles
3617 Plowman Houston L @ 294-2760
3618 Gerhard John R 296-2672
3621 Peak Thos J pntr contr © 296-5408
3625 Elwood Harry L ⊚ 296-5241
3629 Sawyer Geo M @ 294-9974

16TH TER 1965

15 16TH TERRACE - From 900 17th South 900 Burts Louis M @ 294-4971 905 Kujawski Theo D @ 296-8382 906 Cox David B @ 294-4878 296-6878 909 Balbontin Jose © 910 Bussell Robt B @ 296-9633 1000 McCall R M ⊚ 296-5238 1001 Burns Martin B @ 294-1446 1006 Domenech Joseph A @ 294-3305 1010 Clawson Walter jr @ 294-3687 1011 Sanderson Roberta O Mrs © 296-8251 1014 Whortan Lawrence L @ 296-8890 1015 Vacant 1018 Jones Malcolm K @ 294-3980 1019 Thorn Floyd J ⊚ 296-3579 1024 Conaway Merel W @ 294-4887 1025 Bezanilla Jose G © 296-2839 1102 Flinn Jack L @ 294-3027 1103 Gonzalez Manuel jr @ 296-3339 City Window Cln Co 296-3339 1106 Siddall Dale G @ 294-3488 1107 Ivy Richd G @ 294-4630 1110 Hood Harry L ⊚ 296-5933 1111 McCartney John W @ 296-2221 1114 Maynes Fredk P @ 1115 Bowers Paul E @

Polk's City Directory

16TH TER 1965

16th Terrace—Contd 1118 Barlaan Alejandro @ 294-1442 1119 Luhrs Larry L @ 294-4017 1122 Jenkins Albert D @ 296-5409 1202 House Herbert B ⊚ 296-8710 1203 Briggs Jesse L ⊚ 294-1944 1206 Young Thos T @ 1207 Zagray Henry S @ 296-5823 1210 Morning Gregory H ⊚ 1214 Anderson Lucille @ 296-3674 1211 Erwin Robt L @ 296-8349 1215 Bazo Frank A @ 1218 Schoneck Dan H @ 294-1215 3405-15 Under constn 3416 Thompson Chas J @ 294-3314 3425 Griffith Lorena R Mrs @ 3435 Domaschenz Walter 294-3755 3436 Chase Ronald H @ 294-2264 17th intersects

<u>Source</u>

Polk's City Directory

NORTHSIDE DR 1965

3640 Vacant 15 NORTHSIDE DRIVE - From 16th ter east I south of Roosevelt blvd 3405 Fortin Richd G 294-2350 16th ter intersects 3425 Padron Robt R @ 296-3792 3515 Wells Ernest @ 296-2946 3525 Hutchinson Edw S III @ 294-2890 17th ter intersects 3601 Petersen Dale K @ 296-8723 3605 Hoeffer Richd E ir @ 294-2786 3609 Cates Alton K @ 3613 Vargas Rogelio @ 294-4088 3617 Plowman Houston L @ 294-2760 3621 Crump John A @ 296-6501 3625 Spurlock David J @ 296-2146

Target Street

Cross Street

<u>Source</u>

Polk's City Directory

NORTHSIDE DR 1965

3629 Sawyer Geo M © 294-1174
18th ter intersects

Source
Polk's City Directory

16TH TER

1962

15 16TH TERRACE - From 900 17th south 900 Truett Lewis W @ 296-6149 905 Kujoruski Teo D @ 296-8382 906 Lacey Sara C Mrs @ 294-3286 909 Balbontin Jose 910 Haynes Wm E @ 294-3619 3416 Thompson Chas J @ 294-3314 3425 Griffith Lorena R Mrs @ 296-2997 3435 Domarchenz Eleanor B Mrs @ 296-8095 Thomas Robt C @ 294-2264

Key West Citizen 3420 Northside Dr Key West, FL 33040

Inquiry Number: 5514948.3

December 18, 2018

Certified Sanborn® Map Report



6 Armstrong Road, 4th floor Shelton, CT 06484 Toll Free: 800.352.0050 www.edrnet.com

Certified Sanborn® Map Report

12/18/18

Site Name: Client Name:

Key West Citizen Tetra Tech Inc.
3420 Northside Dr 900 Trail Ridge Road
Key West, FL 33040 Aiken, SC 29803

Contact: Shauna Stotler



The Sanborn Library has been searched by EDR and maps covering the target property location as provided by Tetra Tech Inc. were identified for the years listed below. The Sanborn Library is the largest, most complete collection of fire insurance maps. The collection includes maps from Sanborn, Bromley, Perris & Browne, Hopkins, Barlow, and others. Only Environmental Data Resources Inc. (EDR) is authorized to grant rights for commercial reproduction of maps by the Sanborn Library LLC, the copyright holder for the collection. Results can be authenticated by visiting www.edrnet.com/sanborn.

The Sanborn Library is continually enhanced with newly identified map archives. This report accesses all maps in the collection as of the day this report was generated.

Certified Sanborn Results:

EDR Inquiry # 5514948.3

Certification # B5FC-4114-9750

PO# NA

Project Key West Citizen

UNMAPPED PROPERTY

This report certifies that the complete holdings of the Sanborn Library, LLC collection have been searched based on client supplied target property information, and fire insurance maps covering the target property were not found.



Sanborn® Library search results

Certification #: B5FC-4114-9750

The Sanborn Library includes more than 1.2 million fire insurance maps from Sanborn, Bromley, Perris & Browne, Hopkins, Barlow and others which track historical property usage in approximately 12,000 American cities and towns. Collections searched:

✓ Library of Congress

University Publications of America

✓ EDR Private Collection

The Sanborn Library LLC Since 1866™

Limited Permission To Make Copies

Tetra Tech Inc. (the client) is permitted to make up to FIVE photocopies of this Sanborn Map transmittal and each fire insurance map accompanying this report solely for the limited use of its customer. No one other than the client is authorized to make copies. Upon request made directly to an EDR Account Executive, the client may be permitted to make a limited number of additional photocopies. This permission is conditioned upon compliance by the client, its customer and their agents with EDR's copyright policy; a copy of which is available upon request.

Disclaimer - Copyright and Trademark Notice

This Report contains certain information obtained from a variety of public and other sources reasonably available to Environmental Data Resources, Inc. It cannot be concluded from this Report that coverage information for the target and surrounding properties does not exist from other sources. NO WARRANTY EXPRESSED OR IMPLIED, IS MADE WHATSOEVER IN CONNECTION WITH THIS REPORT. ENVIRONMENTAL DATA RESOURCES, INC. SPECIFICALLY DISCLAIMS THE MAKING OF ANY SUCH WARRANTIES, INCLUDING WITHOUT LIMITATION, MERCHANTABILITY OR FITNESS FOR A PARTICULAR USE OR PURPOSE. ALL RISK IS ASSUMED BY THE USER. IN NO EVENT SHALL ENVIRONMENTAL DATA RESOURCES, INC. BE LIABLE TO ANYONE, WHETHER ARISING OUT OF ERRORS OR OMISSIONS, NEGLIGENCE, ACCIDENT OR ANY OTHER CAUSE, FOR ANY LOSS OF DAMAGE, INCLUDING, WITHOUT LIMITATION, SPECIAL, INCIDENTAL, CONSEQUENTIAL, OR EXEMPLARY DAMAGES. ANY LIABILITY ON THE PART OF ENVIRONMENTAL DATA RESOURCES, INC. IS STRICTLY LIMITED TO A REFUND OF THE AMOUNT PAID FOR THIS REPORT. Purchaser accepts this Report "AS IS". Any analyses, estimates, ratings, environmental risk levels or risk codes provided in this Report are provided for illustrative purposes only, and are not intended to provide, nor should they be interpreted as providing any facts regarding, or prediction or forecast of, any environmental risk for any property. Only a Phase I Environmental Site Assessment performed by an environmental professional can provide information regarding the environmental risk for any property. Additionally, the information provided in this Report is not to be construed as legal advice.

Copyright 2018 by Environmental Data Resources, Inc. All rights reserved. Reproduction in any media or format, in whole or in part, of any report or map of Environmental Data Resources, Inc., or its affiliates, is prohibited without prior written permission.

EDR and its logos (including Sanborn and Sanborn Map) are trademarks of Environmental Data Resources, Inc. or its affiliates. All other trademarks used herein are the property of their respective owners.

page 2

Key West Citizen 3420 Northside Dr

Key West, FL 33040

Inquiry Number: 5514948.2s

December 22, 2018

EDR Vapor Encroachment Screen

Prepared using EDR's Vapor Encroachment Worksheet

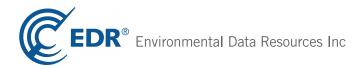


TABLE OF CONTENTS

SECTION	PAGE
Executive Summary	ES1
Primary Map	2
Secondary Map	3
Map Findings	4
Record Sources and Currency	GR-1

Thank you for your business. Please contact EDR at 1-800-352-0050 with any questions or comments.

Disclaimer - Copyright and Trademark Notice

The EDR Vapor Encroachment Worksheet enables EDR's customers to make certain online modifications that effects maps, text and calculations contained in this Report. As a result, maps, text and calculations contained in this Report may have been so modified. EDR has not taken any action to verify any such modifications, and this report and the findings set forth herein must be read in light of this fact. Environmental Data Resources shall not be responsible for any customer's decision to include or not include in any final report any records determined to be within the relevant minimum search distances.

This report contains information obtained from a variety of public and other sources reasonably available to Environmental Data Resources, Inc. It cannot be concluded from this Report that coverage information for the target and surrounding properties does not exist from other sources. NO WARRANTY EXPRESSED OR IMPLIED, IS MADE WHATSOEVER IN CONNECTION WITH THIS REPORT. ENVIRONMENTAL DATA RESOURCES, INC. SPECIFICALLY DISCLAIMS THE MAKING OF ANYSUCH WARRANTIES, INCLUDING WITHOUT LIMITATION, MERCHANTABILITY OR FITNESS FOR A PARTICULAR USE OR PURPOSE. ALL RISK IS ASSUMED BY THE USER. IN NO EVENT SHALL ENVIRONMENTAL DATA RESOURCES, INC. BE LIABLE TO ANYONE, WHETHER ARISING OUT OF ERRORS OR OMISSIONS, NEGLIGENCE, ACCIDENT OR ANY OTHER CAUSE, FOR ANY LOSS OR DAMAGE, INCLUDING, WITHOUT LIMITATION, SPECIAL, INCIDENTAL, CONSEQUENTIAL, OR EXEMPLARY DAMAGES.ANY LIABILITY ON THE PART OF ENVIRONMENTAL DATA RESOURCES, INC. IS STRICTLY LIMITED TO A REFUND OF THE AMOUNT PAID FOR THIS REPORT.
Purchaser accepts this report "AS IS". Any analyses, estimates, ratings, or risk codes provided in this report are provided for illustrative purposes only, and are not intended to provide, nor should they be interpreted as providing any facts regarding, or prediction or forecast of, any environmental risk for any property. Only a Phase I Environmental Site Assessment performed by an environmental professional can produce information regarding the environmental risk for any property. Additionally, the

Copyright 2018 by Environmental Data Resources, Inc. All rights reserved. Reproduction in any media or format, in whole or in part, of any report or map of Environmental Data Resources, Inc., or its affiliates, is prohibited without prior written permission.

information provided in this Report is not to be construed as legal advice.

EDR and its logos (including Sanborn and Sanborn Map) are trademarks of Environmental Data Resources, Inc. or its affiliates. All other trademarks used herein are the property of their respective owners.

A search of available environmental records was conducted by EDR. The report was designed to assist parties seeking to meet the search requirements of the ASTM Standard Practice for Assessment of Vapor Encroachment into Structures on Property Involved in Real Estate Transactions (E 2600).

STANDARD ENVIRONMENTAL RECORDS	Default Area of Concern (Miles)*	property	1/10	> 1/10
Federal NPL site list	1.0	0	0	0
Federal Delisted NPL site list	1.0	0	0	0
Federal CERCLIS list	0.5	0	0	0
Federal CERCLIS NFRAP site list	0.5	0	0	0
Federal RCRA CORRACTS facilities list	1.0	0	0	0
Federal RCRA non-CORRACTS TSD facilities list	0.5	0	0	0
Federal RCRA generators list	0.25	0	0	0
Federal institutional controls / engineering controls registries	0.5	0	0	0
Federal ERNS list	property	0	-	-
State- and tribal - equivalent NPL	not searched	-	-	-
State- and tribal - equivalent CERCLIS	1.0	0	0	0
State and tribal landfill and/or solid waste disposal site lists	0.5	0	0	0
State and tribal leaking storage tank lists	0.5	0	0	0
State and tribal registered storage tank lists	0.25	0	0	0
State and tribal institutional control / engineering control registries	0.5	0	0	1
State and tribal voluntary cleanup sites	0.5	0	0	0
State and tribal Brownfields sites	0.5	0	0	0

ADDITIONAL ENVIRONMENTAL RECORDS

Local Brownfield lists	0.5	0	0	0
Local Lists of Landfill / Solid Waste Disposal Sites	0.5	0	0	0
Local Lists of Hazardous waste / Contaminated Sites	1.0	0	0	0
Local Lists of Registered Storage Tanks	not searched	-	-	-
Local Land Records	property	0	-	-
Records of Emergency Release Reports	property	0	-	-
Other Ascertainable Records	1.0	2	0	1
	1	1		

EDR HIGH RISK HISTORICAL RECORDS

EDR Exclusive Records	1.0	0	0	0
Exclusive Recovered Govt. Archives	property	0	-	-

EDR RECOVERED GOVERNMENT ARCHIVES

EDR Exclusive Records	1.0	0	0	0	
Exclusive Recovered Govt. Archives	property	0	-	-	

^{*}The Default Area of Concern may be adjusted by the environmental professional using experience and professional judgement. Each category may include several databases, and each database may have a different distance. A list of individual databases is provided at the back of this report.

TARGET PROPERTY INFORMATION

ADDRESS

KEY WEST CITIZEN 3420 NORTHSIDE DR KEY WEST, FL 33040

COORDINATES

Latitude (North): 24.569345 - 24° 34′ 9.643707″ Longitude (West): 81.76177 - 81° 45′ 42.37976″ Elevation: 1 ft. above sea level

TARGET PROPERTY SEARCH RESULTS

The target property was identified in the following records.

Site Database(s)

THE CITIZEN

3420 NORTHSIDE DR

KEY WEST, FL 33040-4254

RCRA NonGen / NLR

EPA ID:: FLR000215483

THE CITIZEN

3420 NORTHSIDE DR

Registry ID:: 110064674598

KEY WEST, FL 33040 ECHO

Registry ID: 110064674598

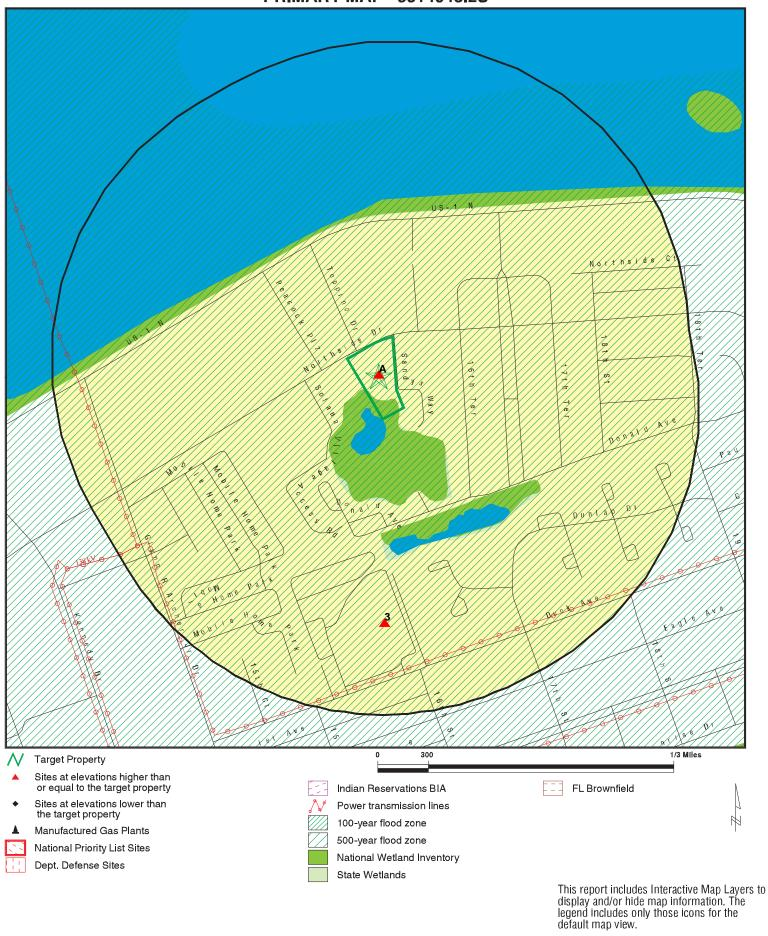
SEARCH RESULTS

Unmappable (orphan) sites are not considered in the foregoing analysis.

STANDARD ENVIRONMENTAL RECORDS

Name	Address	Dist/Dir	Map ID	Page
FORMER NAS ZONE G - POINCIANA HOUSING DWM CONTAM: DWM CONTAM INST CONTROL: Inst Control	NAS KEY WEST	1/10 - 1/3 S	A 3	8
ADDITIONAL ENVIRONMENTAL RECORDS				
Name	Address	Dist/Dir	Map ID	Page
THE CITIZEN RCRA NonGen / NLR: RCRA NonGen / NLR	3420 NORTHSIDE DR	Property	▲ A1	8
THE CITIZEN FINDS: FINDS ECHO: ECHO	3420 NORTHSIDE DR	Property	▲ A2	8
FORMER NAS ZONE G - POINCIANA HOUSING DWM CONTAM: DWM CONTAM INST CONTROL: Inst Control	NAS KEY WEST	1/10 - 1/3 S	▲3	8
EDR HIGH RISK HISTORICAL RECORDS				
Name	Address	Dist/Dir	Map ID	Page
Not Reported				
EDR RECOVERED GOVERNMENT ARCHIVES				
Name	Address	Dist/Dir	Map ID	Page
Not Reported				

PRIMARY MAP - 5514948.2S



Copyright © 2018 EDR, Inc. © 2015 TomTom Rel. 2015.

December 18, 2018 10:45 am

Tetra Tech Inc.

Shauna Stotler

CLIENT: CONTACT:

DATE:

INQUIRY#: 5514948.2s

SITE NAME: Key West Citizen

3420 Northside Dr

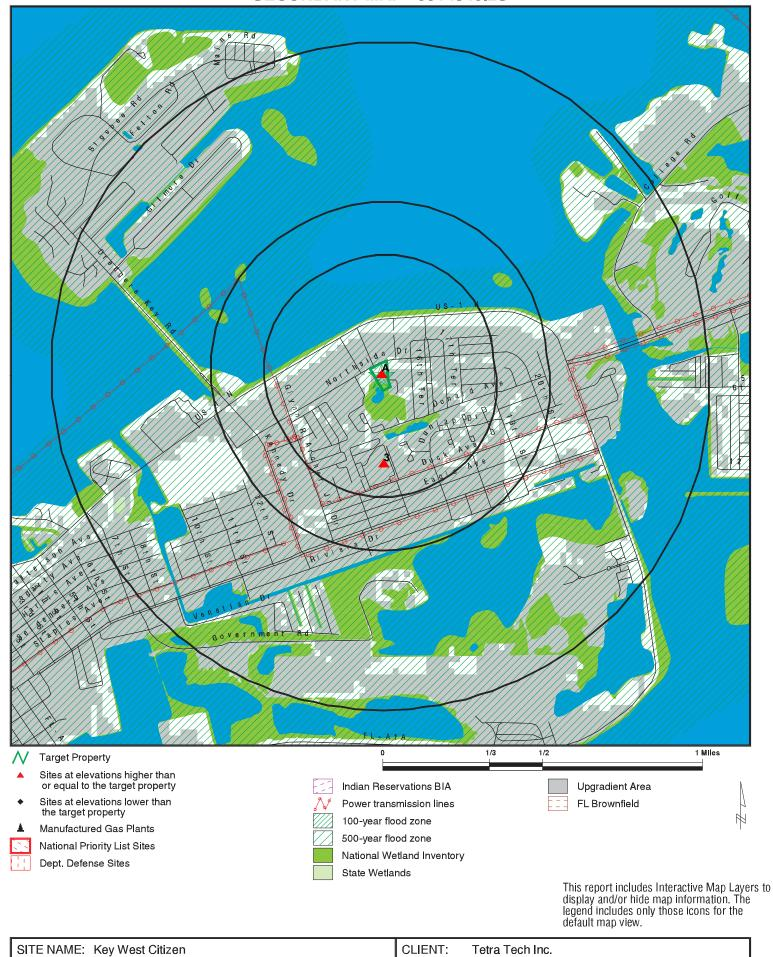
Key West FL 33040

24.569345 / 81.76177

ADDRESS:

LAT/LONG:

SECONDARY MAP - 5514948.2S



CLIENT: CONTACT: ADDRESS: 3420 Northside Dr Shauna Stotler Key West FL 33040 INQUIRY#: 5514948.2s LAT/LONG: 24.569345 / 81.76177

DATE: December 18, 2018 10:42 am

MAP FINDINGS

LEGEND

FACILITY NAME FACILITY ADDRESS, CITY, ST, ZIP EDR SITE ID NUMBER					
◆ MAP ID#	Direction Distance Range Relative Elevation	(Distance feet / miles) Feet Above Sea Level	ASTM 2600 Record Sources found in this report. Each database searched has been assigned to one or more categories. For detailed information about categorization, see the section of the report Records Searched and Currency.		
Worksheet: Comments:					
Comments may be added on the online Vapor Encroachment Worksheet.					

DATABASE ACRONYM: Applicable categories (A hoverbox with database description).

THE CITIZEN 3420 NORTHSIDE	DR, KEY WEST, FL, 33040-4254	1018155522
	Target Property	Other Ascertainable Records
▲ A1	1 ft. Above Sea Level	

Worksheet:

THE CITIZEN 3420 NORTHSIDE	DR, KEY WEST, FL, 33040	1018124063
. 40	Target Property	Other Ascertainable Records
▲ A2	1 ft. Above Sea Level	

Worksheet:

	NE G - POINCIANA I KEY WEST, FL, 3304		S114562755
	S 1/10 - 1/3	(1220 ft. / 0.231 mi.)	State and tribal institutional control / engineering control registries
A 3	Equal Elevation	1 ft. Above Sea Level	Other Ascertainable Records

Worksheet:

St Acronym	Full Name	Government Agency	Gov Date	Arvl. Date	Active Date
ENVIRONMENTAL RECORDS					
Federal NPL site list					
US NPL	National Priority List	EPA	11/14/2018	11/27/2018	12/07/2018
US Proposed NPL	Proposed National Priority List Sites	EPA EPA	11/14/2018	11/27/2018	12/07/2018
US NPL LIENS	Federal Superfund Liens	EPA	10/15/1991	02/02/1994	03/30/1994
Federal CERCLIS list				/0=/00.40	
US SEMS	Superfund Enterprise Management System	EPA	11/14/2018	11/27/2018	12/07/2018
Federal RCRA CORRACTS facilities I	list				
US CORRACTS	Corrective Action Report	EPA	03/01/2018	03/28/2018	06/22/2018
Federal RCRA TSD facilities list					
US RCRA-TSDF	RCRA - Treatment, Storage and Disposal	Environmental Protection Agency	03/01/2018	03/28/2018	06/22/2018
Federal RCRA generators list					
US RCRA-LQG	RCRA - Large Quantity Generators	Environmental Protection Agency	03/01/2018	03/28/2018	06/22/2018
US RCRA-SQG	RCRA - Small Quantity Generators	Environmental Protection Agency	03/01/2018	03/28/2018	06/22/2018
US RCRA-CESQG	RCRA - Conditionally Exempt Small Quantity Generators	Environmental Protection Agency	03/01/2018	03/28/2018	06/22/2018
Federal institutional controls / engine					
US LUCIS	Land Use Control Information System	Department of the Navy	10/17/2018	10/25/2018	12/07/2018
US US ENG CONTROLS	Engineering Controls Sites List	Environmental Protection Agency	07/31/2018	08/28/2018	09/14/2018
US US INST CONTROL	Sites with Institutional Controls	Environmental Protection Agency	07/31/2018	08/28/2018	09/14/2018
Federal ERNS list					
US ERNS	Emergency Response Notification System	National Response Center, United States Coast	09/24/2018	09/25/2018	11/09/2018
State and tribal - equivalent CERCLIS	5				
FL SHWS	Florida's State-Funded Action Sites	Department of Environmental Protection	02/01/2018	02/21/2018	04/09/2018
Ctate and tribal landfill / solid waste	diamagal				
State and tribal landfill / solid waste of FL SWF/LF	Solid Waste Facility Database	Department of Environmental Protection	07/16/2018	07/18/2018	08/22/2018
12 0111/21	Solid Waste Fashing Batabase	Dopartinon of Environmental Protection	01710/2010	01710/2010	00/22/2010
State and tribal leaking storage tank					
FL LUST	Petroleum Contamination Detail Report	Department of Environmental Protection	10/16/2018	10/30/2018	12/05/2018
FL LAST	Leaking Aboveground Storage Tank Listing	Department of Environmental Protection	10/29/2018	11/01/2018	12/05/2018
US INDIAN LUST R5	Leaking Underground Storage Tanks on Indian Land	EPA, Region 5	04/12/2018	05/18/2018	07/20/2018
US INDIAN LUST R10	Leaking Underground Storage Tanks on Indian Land	EPA Region 10	04/12/2018	05/18/2018	07/20/2018
US INDIAN LUST R9	Leaking Underground Storage Tanks on Indian Land	Environmental Protection Agency	04/10/2018	05/18/2018	07/20/2018
US INDIAN LUST R8	Leaking Underground Storage Tanks on Indian Land	EPA Region 8	04/25/2018	05/18/2018	07/20/2018
US INDIAN LUST R7	Leaking Underground Storage Tanks on Indian Land	EPA Region 7	04/24/2018	05/18/2018	07/20/2018
US INDIAN LUST R6	Leaking Underground Storage Tanks on Indian Land	EPA Region 6	04/01/2018	05/18/2018	07/20/2018
US INDIAN LUST R4	Leaking Underground Storage Tanks on Indian Land	EPA Region 4	05/08/2018	05/18/2018	07/20/2018
US INDIAN LUST R1	Leaking Underground Storage Tanks on Indian Land	EPA Region 1	04/13/2018	05/18/2018	07/20/2018

St	Acronym	Full Name	Government Agency	Gov Date	Arvl. Date	Active Date			
Sta	State and tribal registered storage tank lists								
FL	TANKS	Storage Tank Facility List	Department of Environmental Protection	10/16/2018	10/30/2018	12/05/2018			
FL	UST	Storage Tank Facility Information	Department of Environmental Protection	10/16/2018	10/30/2018	12/05/2018			
FL	AST	Storage Tank Facility Information	Department of Environmental Protection	10/16/2018	10/30/2018	12/05/2018			
US	INDIAN UST R9	Underground Storage Tanks on Indian Land	EPA Region 9	04/10/2018	05/18/2018	07/20/2018			
US	INDIAN UST R4	Underground Storage Tanks on Indian Land	EPA Region 4	05/08/2018	05/18/2018	07/20/2018			
US	INDIAN UST R6	Underground Storage Tanks on Indian Land	EPA Region 6	04/01/2018	05/18/2018	07/20/2018			
US	INDIAN UST R5	Underground Storage Tanks on Indian Land	EPA Region 5	04/12/2018	05/18/2018	07/20/2018			
US	INDIAN UST R1	Underground Storage Tanks on Indian Land	EPA, Region 1	04/13/2018	05/18/2018	07/20/2018			
US	INDIAN UST R7	Underground Storage Tanks on Indian Land	EPA Region 7	04/24/2018	05/18/2018	07/20/2018			
US	INDIAN UST R10	Underground Storage Tanks on Indian Land	EPA Region 10	04/12/2018	05/18/2018	07/20/2018			
US	INDIAN UST R8	Underground Storage Tanks on Indian Land	EPA Region 8	04/25/2018	05/18/2018	07/20/2018			
US	FEMA UST	Underground Storage Tank Listing	FEMA	05/15/2017	05/30/2017	10/13/2017			
	FF TANKS	Federal Facilities Listing	Department of Environmental Protection	09/25/2018	09/27/2018	10/02/2018			
			Department of Environmental Protection	09/23/2016	09/21/2010	10/02/2010			
	te and tribal institutional control /								
FL	ENG CONTROLS	Institutional Controls Registry	Department of Environmental Protection	10/01/2018	10/02/2018	10/29/2018			
FL	Inst Control	Institutional Controls Registry	Department of Environmental Protection	10/01/2018	10/02/2018	10/29/2018			
Sta	te and tribal voluntary cleanup site	es							
US	INDIAN VCP R7	Voluntary Cleanup Priority Lisitng	EPA, Region 7	03/20/2008	04/22/2008	05/19/2008			
US	INDIAN VCP R1	Voluntary Cleanup Priority Listing	EPA, Region 1	07/27/2015	09/29/2015	02/18/2016			
FL	VCP	Voluntary Cleanup Sites	Department of Environmental Protection	08/29/2018	09/04/2018	09/21/2018			
Sta	te and tribal Brownfields sites								
FL	BROWNFIELDS	Brownfields Sites Database	Department of Environmental Protection	04/06/2018	07/05/2018	07/09/2018			
FL	BSRA	Brownfield Site Rehabilitation Agreements Listing	Department of Environmental Protection	04/25/2018	07/05/2018	07/09/2018			
FL	BROWNFIELDS AREAS	Brownfields Areas Database	Department of Environmental Protection	02/28/2018	04/04/2018	04/30/2018			
Oth	er Records								
US	CONSENT	Superfund (CERCLA) Consent Decrees	Department of Justice, Consent Decree Library	09/30/2018	10/12/2018	12/07/2018			
US	ROD	Records Of Decision	EPA	08/13/2018	10/04/2018	11/16/2018			
US	LIENS 2	CERCLA Lien Information	Environmental Protection Agency	08/13/2018	10/04/2018	11/16/2018			
US	DEBRIS REGION 9	Torres Martinez Reservation Illegal Dump Site Locations	EPA, Region 9	01/12/2009	05/07/2009	09/21/2009			
FL	SWRCY	Recycling Centers	Department of Environmental Protection	01/10/2018	02/16/2018	04/09/2018			
US	LEAD SMELTER 2	Lead Smelter Sites	American Journal of Public Health	04/05/2001	10/27/2010	12/02/2010			
US	LEAD SMELTER 1	Lead Smelter Sites	Environmental Protection Agency	08/13/2018	10/04/2018	11/16/2018			
US	2020 COR ACTION	2020 Corrective Action Program List	Environmental Protection Agency	09/30/2017	05/08/2018	07/20/2018			
US	US HIST CDL	National Clandestine Laboratory Register	Drug Enforcement Administration	09/21/2018	09/21/2018	11/09/2018			
US	FUSRAP	Formerly Utilized Sites Remedial Action Program	Department of Energy	08/08/2017	09/11/2018	09/14/2018			
US	EPA WATCH LIST	EPA WATCH LIST	Environmental Protection Agency	08/30/2017	03/21/2014	06/17/2014			
US	US FIN ASSUR	Financial Assurance Information	Environmental Protection Agency	08/31/2018	09/25/2018	11/09/2018			
US	US AIRS MINOR		EPA	10/12/2016	10/26/2016	02/03/2017			
		Air Facility System Data	EPA EPA			02/03/2017			
US	US AIRS (AFS)	Aerometric Information Retrieval System Facility Subsystem (10/12/2016	10/26/2016				
US	PCB TRANSFORMER	PCB Transformer Registration Database	Environmental Protection Agency	05/24/2017	11/30/2017	12/15/2017			
US	SCRD DRYCLEANERS	State Coalition for Remediation of Drycleaners Listing	Environmental Protection Agency	01/01/2017	02/03/2017	04/07/2017			

St	Acronym	Full Name	Government Agency	Gov Date	Arvl. Date	Active Date
US	COAL ASH EPA	Coal Combustion Residues Surface Impoundments List	Environmental Protection Agency	07/01/2014	09/10/2014	10/20/2014
US	COAL ASH DOE	Steam-Electric Plant Operation Data	Department of Energy	12/31/2005	08/07/2009	10/22/2009
US	Delisted NPL	National Priority List Deletions	EPA	11/14/2018	11/27/2018	12/07/2018
US	SEMS-ARCHIVE	Superfund Enterprise Management System Archive	EPA	11/14/2018	11/28/2018	12/07/2018
US	RCRA NonGen / NLR	RCRA - Non Generators / No Longer Regulated	Environmental Protection Agency	03/01/2018	03/28/2018	06/22/2018
US	HMIRS	Hazardous Materials Information Reporting System	U.S. Department of Transportation	03/26/2018	03/27/2018	06/08/2018
US	DOT OPS	Incident and Accident Data	Department of Transporation, Office of Pipeli	07/31/2012	08/07/2012	09/18/2012
US	US CDL	Clandestine Drug Labs	Drug Enforcement Administration	09/21/2018	09/21/2018	11/09/2018
US	US BROWNFIELDS	A Listing of Brownfields Sites	Environmental Protection Agency	09/18/2018	09/18/2018	11/09/2018
US	DOD	Department of Defense Sites	USGS	12/31/2005	11/10/2006	01/11/2007
US	FEDLAND	Federal and Indian Lands	U.S. Geological Survey	12/31/2005	02/06/2006	01/11/2007
US	FUDS	Formerly Used Defense Sites	U.S. Army Corps of Engineers	01/31/2015	07/08/2015	10/13/2015
US	UMTRA	Uranium Mill Tailings Sites	Department of Energy	06/23/2017	10/11/2017	11/03/2017
US	ODI	Open Dump Inventory	Environmental Protection Agency	06/30/1985	08/09/2004	09/17/2004
US	US MINES	Mines Master Index File	Department of Labor, Mine Safety and Health A	08/01/2018	08/29/2018	10/05/2018
US	US MINES 2	Ferrous and Nonferrous Metal Mines Database Listing	USGS	12/05/2005	02/29/2008	04/18/2008
US	US MINES 3	Active Mines & Mineral Plants Database Listing	USGS	04/14/2011	06/08/2011	09/13/2011
US	PRP	Potentially Responsible Parties	EPA	08/13/2018	10/04/2018	11/09/2018
US	TRIS	Toxic Chemical Release Inventory System	EPA	12/31/2016	01/10/2018	01/12/2018
US	TSCA	Toxic Substances Control Act	EPA	12/31/2016	06/21/2017	01/05/2018
US	FTTS	FIFRA/ TSCA Tracking System - FIFRA (Federal Insecticide, Fu	EPA/Office of Prevention, Pesticides and Toxi	04/09/2009	04/16/2009	05/11/2009
US	FTTS INSP	FIFRA/ TSCA Tracking System - FIFRA (Federal Insecticide, Fu	EPA	04/09/2009	04/16/2009	05/11/2009
US	HIST FTTS	FIFRA/TSCA Tracking System Administrative Case Listing	Environmental Protection Agency	10/19/2006	03/01/2007	04/10/2007
US	HIST FTTS INSP	FIFRA/TSCA Tracking System Inspection & Enforcement Case Lis	Environmental Protection Agency	10/19/2006	03/01/2007	04/10/2007
US	SSTS	Section 7 Tracking Systems	EPA	12/31/2009	12/10/2010	02/25/2011
US	ICIS	Integrated Compliance Information System	Environmental Protection Agency	11/18/2016	11/23/2016	02/10/2017
US	PADS	PCB Activity Database System	EPA	09/14/2018	10/11/2018	12/07/2018
US	MLTS	Material Licensing Tracking System	Nuclear Regulatory Commission	08/30/2016	09/08/2016	10/21/2016
US	RADINFO	Radiation Information Database	Environmental Protection Agency	10/02/2018	10/03/2018	11/09/2018
US	FINDS	Facility Index System/Facility Registry System	EPA	08/07/2018	09/05/2018	10/05/2018
US	RAATS	RCRA Administrative Action Tracking System	EPA	04/17/1995	07/03/1995	08/07/1995
US	RMP	Risk Management Plans	Environmental Protection Agency	08/01/2018	08/22/2018	10/05/2018
US	BRS	Biennial Reporting System	EPA/NTIS	12/31/2015	02/22/2017	09/28/2017
US	PWS	Public Water System Data	EPA	12/17/2013	01/09/2014	10/15/2014
US	INDIAN RESERV	Indian Reservations	USGS	12/31/2014	07/14/2015	01/10/2017
US	INDIAN ODI	Report on the Status of Open Dumps on Indian Lands	Environmental Protection Agency	12/31/1998	12/03/2007	01/24/2008
FL	AIRS	Permitted Facilities Listing	Department of Environmental Protection	10/29/2018	11/01/2018	12/05/2018
FL	ASBESTOS	Asbestos Notification Listing	Department of Environmental Protection	11/19/2018	11/19/2018	12/06/2018
FL	CLEANUP SITES	DEP Cleanup Sites - Contamination Locator Map Listing	Department of Environmental Protection	10/16/2018	10/16/2018	10/29/2018
FL	DEDB	Ethylene Dibromide Database Results	Department of Environmental Protection	10/29/2018	10/30/2018	12/05/2018
FL	DRYCLEANERS	Drycleaning Facilities	Department of Environmental Protection	10/16/2018	10/24/2018	10/29/2018
FL	DWM CONTAM	DWM CONTAMINATED SITES	Department of Environmental Protection	09/30/2017	10/31/2017	01/19/2018
FL	Financial Assurance 1	Financial Assurance Information Listing	Department of Environmental Protection	10/31/2018	11/01/2018	12/05/2018
FL	Financial Assurance 2	Financial Assurance Information Listing	Department of Environmental Protection	09/28/2018	10/30/2018	12/05/2018
FL	Financial Assurance 3	Financial Assurance Information Listing	Department of Environmental Protection	10/16/2018	10/30/2018	12/06/2018
FL	FL Cattle Dip. Vats	Cattle Dipping Vats	Department of Environmental Protection	01/19/2017	01/09/2018	01/19/2018
	PRIORITYCLEANERS	Priority Ranking List	Department of Environmental Protection		11/14/2018	12/06/2018
	2 <u> </u>	· · · · · · · · · · · · · · · · · · ·	-1			

St	Acronym	Full Name	Government Agency	Gov Date	Arvl. Date	Active Date
FL	RESP PARTY	Responsible Party Sites Listing	Department of Environmental Protection	10/01/2018	10/02/2018	10/29/2018
FL	SITE INV SITES	Site Investigation Section Sites Listing	Department of Environmental Protection	11/19/2018	11/19/2018	12/06/2018
FL	FL SITES	Sites List	Department of Environmental Protection	12/31/1989	05/09/1994	08/04/1994
FL	SPILLS	Oil and Hazardous Materials Incidents	Department of Environmental Protection	10/16/2018	10/18/2018	10/29/2018
FL	SPILLS 80	SPILLS80 data from FirstSearch	FirstSearch	09/01/2001	01/03/2013	03/06/2013
FL	SPILLS 90	SPILLS90 data from FirstSearch	FirstSearch	12/10/2012	01/03/2013	03/04/2013
FL	TIER 2	Tier 2 Facility Listing	Department of Environmental Protection	12/31/2017	07/24/2018	08/22/2018
FL	UIC	Underground Injection Wells Database Listing	Department of Environmental Protection	10/22/2018	10/23/2018	10/29/2018
FL	WASTEWATER	Wastewater Facility Regulation Database	Department of Environmental Protection	11/01/2018	11/06/2018	12/06/2018
US	ABANDONED MINES	Abandoned Mines	Department of Interior	09/10/2018	09/11/2018	09/14/2018
US	IHS OPEN DUMPS	Open Dumps on Indian Land	Department of Health & Human Serivces, Indian	04/01/2014	08/06/2014	01/29/2015
US	DOCKET HWC	Hazardous Waste Compliance Docket Listing	Environmental Protection Agency	05/31/2018	07/26/2018	10/05/2018
US	UXO	Unexploded Ordnance Sites	Department of Defense	09/30/2017	06/19/2018	09/14/2018
US	ECHO	Enforcement & Compliance History Information	Environmental Protection Agency	09/02/2018	09/05/2018	09/14/2018
US	FUELS PROGRAM	EPA Fuels Program Registered Listing	EPA	08/22/2018	08/22/2018	10/05/2018
	FORICAL USE RECORDS		EDD 1			
US	EDR MGP	EDR Proprietary Manufactured Gas Plants	EDR, Inc.			
US	EDR Hist Auto	EDR Exclusive Historical Auto Stations	EDR, Inc.			
US	EDR Hist Cleaner	EDR Exclusive Historical Cleaners	EDR, Inc.		07/04/0040	40/00/0040
FL	RGA HWS	Recovered Government Archive State Hazardous Waste Facilitie	Department of Environmental Protection		07/01/2013	12/30/2013
FL	RGA LUST	Recovered Government Archive Solid Waste Facilities List	Department of Environmental Protection		07/01/2013	01/10/2014
FL	RGA LUST	Recovered Government Archive Leaking Underground Storage Tan	Department of Environmental Protection		07/01/2013	12/30/2013
	INTY RECORDS					
FL	FACILITY LIST ALACHUA	Facility List	Alachua County Environmental Protection Depar	03/22/2018	03/27/2018	04/05/2018
FL	AST BROWARD	Aboveground Storage Tanks	Broward County Environmental Protection Depar	06/04/2018	06/08/2018	07/12/2018
FL	HAZMAT BROWARD	Hazardous Material Sites	Broward County Environmental Protection Depar	06/04/2018	06/08/2018	07/12/2018
FL	UST BROWARD	Underground Storage Tanks	Broward County Environmental Protection Depar	06/04/2018	06/08/2018	07/12/2018
FL	LF HILLSBOROUGH	Hillsborough County LF	Hillsborough County Environmental Protection	01/04/2018	01/09/2018	01/22/2018
FL	DADE CO AP	Air Permit Sites	Department of Environmental Resources Managem	05/29/2018	05/30/2018	07/13/2018
FL	DADE CO AW	Agricultural Waste Listing	Miami-Dade County Division of Environmental R	08/27/2018	08/28/2018	09/20/2018
FL	DADE CO LW	Liquid Waste Transporter List	DERM	05/29/2018	05/30/2018	07/13/2018
FL	DADE GTO	Grease Trap Sites	Dade County Dept. of Env. Resources Mgmt.	05/29/2018	05/30/2018	07/17/2018
FL	DADE MOP	Marine Facilities Operating Permit	DERM	08/27/2018	08/28/2018	09/20/2018
FL	DADE MRE	Maimi River Enforcement	DERM	06/05/2013	06/06/2013	08/06/2013
FL	DADE_HWS	Hazardous Waste Sites	Dade County Department of Environmental Resou	08/27/2018	08/28/2018	09/20/2018
FL	DADE_IW2_4	Industrial Waste Type 2-4 Sites	Department of Environmental Resources Managem	08/27/2018	08/28/2018	09/20/2018
FL	DADE_IW5	Industrial Waste Type 5 Sites	Department of Environmental Resources Managem		08/28/2018	09/20/2018
FL	DADE_IW6	Industrial Waste Type 6	Department of Environmental Resources Managem		08/28/2018	09/21/2018
FL	DADE_IWP	Industrial Waste Permit Sites	Department of Environmental Resources Managem		08/28/2018	09/21/2018
FL	ENF	Enforcement Case Tracking System Sites	,		08/28/2018	09/21/2018
FL	SPILLS DADE	Fuel Spills Cases	Department of Environmental Resources Managem		01/13/2009	02/05/2009
FL	UST DADE	Storage Tanks	Department of Environmental Resource Manageme		08/28/2018	09/21/2018
FL	LF PALM BEACH	Palm Beach County LF	Palm Beach County Solid Waste Authority	09/01/2011	09/20/2011	10/10/2011

St Acronym Full Name Government Agency Gov Date Arvl. Date Active Date

STREET AND ADDRESS INFORMATION

© 2015 TomTom North America, Inc. All rights reserved. This material is proprietary and the subject of copyright protection and other intellectual property rights owned by or licensed to Tele Atlas North America, Inc. The use of this material is subject to the terms of a license agreement. You will be held liable for any unauthorized copying or disclosure of this material.