



## CONTENTS

- 3 1) INTRODUCTION
- 6 2) BIKING AND WALKING IN KEY WEST AND STOCK ISLAND
  - 11 Field Assessment
- 14 3) ENGAGING THE COMMUNITY
  - 14 Phase I
  - 21 Phase II
- 23 4) MULTIMODAL CONNECTIVITY ACTIONS
  - 25 Technology
  - 26 Shared Mobility
  - 27 Transit
  - 29 Getting There and Back
- 31 5) VISION OF THE FUTURE
   NETWORK AND FACILITY
  RECOMMENDATIONS
  - 32 Bicycle Network
  - 37 Pedestrian Network

## 40 6) COMPLETE STREETS RESOURCE GUIDE

- 42 Advisory Bike Lanes
- 44 Pedestrian and Bicyclist Priority Streets
- 46 Separated Bike Lanes
- 48 Bike Boulevards
- 50 Off-Street Path Connections
- 52 Other Facilities

## 54 7) MOVING FORWARD - PROGRAMS AND POLICIES

- **54** The 5 Es
- 54 "Big Splash" Programs
- **60** Policy Best Practices

## 63 8) BUILDING THE NETWORK IMPLEMENTATION

- 64 Implementation Packages
- 76 Maintenance
- 77 Funding
- 81 Phased Action Items
- 82 Evaluating Performance

## ACKNOWLEDGEMENTS

The successful completion of the City of Key West Bicycle and Pedestrian Master Plan was possible because of the commitment, dedication, and collaboration of many people. The Project Team would like to express our sincere appreciation and gratitude to all who participated in the study.

Teri Johnston, Mayor

#### **City Commissioners**

District I – Jimmy Weekley

District II - Samuel Kaufman

District III - Billy Wardlow

District IV – Gregory Davila

District V – Mary Lou Hoover

District VI - Clayton Lopez

#### **Project Advisory Team**

Phil Steinmiller, FDOT District 6

Tim Carter, Engineering Department, City of Key West

Officer Joe Stockton, Police Department, City of Key West

John Wilkins, Parking Department, City of Key West

Judith Clark, Director of Engineering, Monroe County Roger McVeigh, Key West Tri Club

Evan Haskell, Owner, We Cycle Bike Shop

Melson Maxime, Owner, Paradise Bike Tours

Lucy Carleton, Sustainability Advisory Board

Shelia M. Cullen, City's Ambassador Program

Alison Morales, Monroe County Health Department

Elizabeth Stacey, Bicycle/Pedestrian & ADA Coordinator, FDOT

Christopher Ellis

Jack Anderson

Kevin Broomell

T.O. Johnson

Sharon Brophy

#### **City Project Manager**

Alison Higgins, Sustainability Coordinator, City of Key West

#### **City Staff**

Jim Bouquet, previous Engineering Director

Rod Delostrinos, Transportation Director

Kelley Crowe, City Engineer

Vanessa Sellers, Planner

Chris Hamilton, previous Bicycle Pedestrian Coordinator

#### Parking and Alternative Transportation Group

**Gregory Davila** 

Dana Day

Eric Dewiler

Roger McVeigh

Wallace Reid Moore, Jr.

James Sutton

Allan Tidball

#### **Consultant Team**

Toole Design Group

Street Plans Collaborative

Kimley-Horn Associates

# INTRODUCTION



City leaders and residents are seeking to make Key West a world-class location for bicycling and walking. Many residents and visitors already ride bicycles in the city, both for recreation and transportation, and all residents and visitors are pedestrians at one time or another, even if they make most of their trip via transit or automobile or bicycle. This Master Plan equips the City with a practical vision of a safe, connected, and comfortable network to serve residents. workers, and tourists alike. Implementation of the Plan recommendations will result in a solid foundation upon which Key West can continue building the premier biking and walking friendly city in Florida.

#### Why is Key West interested in biking and walking?

The City of Key West benefits in many ways from the number of people who walk and bicycle. Residents and tourists alike 'take to the streets' to travel to school and work, and to partake in much of what the island has to offer. While the City has worked to created safe and comfortable walking and bicycling facilities, and to balance all modes, it has reached a tipping point. For more than a decade, the City of Key West has ranked 1st out of 97 Florida communities with a population between 15,000 and 75,000 in bicycle injuries and fatalities, and waivers between 3rd and 12th place for pedestrian injuries and fatalities.

However, according to the U.S. Census Bureaus'
American Community Survey, an average of 15
percent of Key West residents bike to work, making
the City the 3rd in the nation for bike commuting in
2013. An additional 7.5 percent of the population
walks to work, not to mention the many tourists who
catch the walking and biking bug as soon as they
arrive. Combining this extremely high ridership with
renewed interest in walking and biking comes with
the challenge of developing new infrastructure in a
relatively urbanized, built-out environment. Yet, the
existing roadway network is dense, flat and has a
great deal of redundancy; providing opportunities

for the development of on-road bicycle facilities that serve the everyday cycling needs of residents and visitors.

Stock Island is also incorporated into the master plan network. At half the size of Key West, the island's close-proximity makes it a natural connection for residents and increasingly a point of interest for visitors. The Plan provides easily navigable connections between and within these islands that will enhance biking and walking for both.

The City has many important assets that can be key to building strong bicycle and walking mode shares for daily transportation and recreation including:

- A strong share of the region's jobs and accessible employment sites
- A traditional downtown with a strong mix of commercial and residential land uses
- · In-city recreation and entertainment destinations
- A compact size (it is only 4-miles north to south and 2-miles east to west)
- · A well-connected street grid
- Flat terrain
- · World-class weather

Given the island's sensitive environmental conditions and recognizing transportation as contributing 28 percent of the communities' greenhouse gases, this plan considers recommendations of the 2009 Key West Climate Action Plan to develop a sustainable future.

#### **Recent Acheivements**

The City has already started its transformation with a host of bicycle, pedestrian and transit friendly projects and initiatives including:

- Hiring a new Mutimodal Transportation Coordinator: Replacing the past Bicycle/ Pedestrian Transportation Coordinator is currently in process.
- Parking and Alternative Transportation Group— Report and Recommendations: A citizen advisory group made 25 recommendations to improve multimodal transportation in the city.
- Duval Loop: A new (free) bus route that serves 6,000 users every week. Within the first three months of operation, there was a 300% increase in ridership.
- Car Free Key West Social Media: A new Facebook page (almost 4,000 subscribers) and improved website for education and community outreach.
- Bike Florida Grant: Funding to hire a marketing firm to develop branding, make maps and brochures, and engage the community.
- South Florida Commuter Services: Promoting bike-walk-transit options and commuter benefits program to large employers in the area.
- Improved Bicycle Lanes on Cow Key Bridge:
   Recently improved by the Florida Department of
   Transportation (FDOT) through consultation with
   the City.
- **Bicycle Parking:** Doubled funding for bicycle racks to \$30,000 per year.

#### Purpose of the Plan

The plan that follows offers a strategic look at the City's active transportation network to ensure Key West's economic and cultural vitality as well as its community wellbeing continues to thrive. Through implementation of the plan's strategies and recommendations, Key West will be able to demonstrate the environmental, economic and health benefits of human-powered transport.

#### Vision

The project vision provides a bold view of the future and guides the planning process and recommendations throughout the project.

Key West is a vibrant biking and walking friendly community due to its innovative, collaborative and consistent work to establish connectivity, safety, and comfort on streets and other paths. Multi-modal mobility options support the quality of life and economic vitality for the City, its residents, businesses, and visitors.

Goals provide focus on priorities of the community:

**GOAL 1:** Accessibility and Mobility

**GOAL 2:** Safety and Comfort

**GOAL 3:** Sustainability and Stewardship

#### **Plan Structure**

The Key West Bicycle and Pedestrian Master Transportation Plan contains the following elements:

### Chapter 2: Biking and Walking in Key West and Stock Island

This chapter summarizes the existing conditions that affect the way people walk and bike throughout Key West and Stock Island. The findings were used to identify challenges and opportunities for improving walking and biking on the island.

#### **Chapter 3: Engaging the Community**

This chapter summarizes the multiple strategies used to communicate the purpose of the plan and elicit feedback from as many people as possible.

#### **Chapter 4: Multimodal Connectivity Actions**

This chapter summarizes set of actions that explore how walking and biking fit in with other modes of travel, giving travelers multiple choices. Technology, policies and infrastructure that benefit transit availability, driver behaviors, and commuter last mile options will greatly enhance the safety and usability of the bike and pedestrian networks.

### Chapter 5: Vision of the Future - Network and Facility Recommendations

This chapter provides an overview of the planning process and detailed look at the short-term and vision bicycle network including facility recommendations, route comparisons and

cost estimates, as well as a review of specific pedestrian improvements at vital intersections in the network.

#### **Chapter 6: Complete Streets Resource Guide**

This chapter provides a scenario-based approach to design guidance, applying common facilities to five locations in Key West that can be adapted throughout the city as well as summary information for four other facilities and a list of state-of-the art resources.

#### Chapter 7: Moving Forward – Programs and Policies

This chapter describes high-impact actions that Key West can take to move bicycle and pedestrian policies and programs forward.

These recommendations support the bicycle and pedestrian network and design recommendations and make it easier for people to get around the island by walking or bicycling.

#### Chapter 8: Building the Network - Implementation

This chapter identifies the projects, procedures and funding mechanisms needed to implement the recommendations set forth in the previous chapters including conceptual design of a proposed high-priority project to jump start implementation.

#### **Appendices**

The appendices provide more details on the plan development process and recommendations.

# BIKING AND WALKING IN KEY WEST AND STOCK ISLAND



To assess conditions that affect how people walk and bike, the study team reviewed transportation data, planning documents, and conducted a thorough field assessment of all streets and high use intersections to identify challenges and opportunities for improving walking and biking.

#### **Transportation Network**

Flat and 4.2 square miles, Key West and Stock Island are an ideal size for biking and walking. This is reflected in the high percentage of residents that commute to work on foot or by bicycle – a combined 22 percent in 2016. Key West's small size also presents challenges in the form of traffic congestion, high demand for parking, and limited right-of-way widths for dedicated bicycle and pedestrian facilities. Roads in Key West are owned and maintained by one of three entities. The State of Florida maintains US 1 and South Roosevelt Boulevard. Monroe County maintains other major roads including Duval Street, Flagler Avenue, Whitehead Street, Eaton Street, First Street, Bertha Street and Palm Avenue. The remaining streets, comprising approximately 80 miles of the street network, are maintained by the City of Key West.

Key West has a nascent bike network consisting of the Florida Keys Overseas Heritage Trail and a handful of bike lanes. Few of the existing facilities connect to one another, meaning that most bike trips require sharing lanes with motor vehicles.

#### **Previous Planning Studies**

The study team reviewed the following planning studies and reports to gain a better understanding of the existing conditions in Key West and identify gaps in existing policies and programs. The existing plans reveal a history of support for improved walking and biking conditions; the relevant information from each plan is summarized below.

## 1996 Key West Bicycle and Pedestrian Strategic Plan

The first bicycle and pedestrian plan for Key West, this document identified four types of bicyclists in Key West (commuters, recreational users, students and tourists), and defined standards for basic bike facilities including: bike lanes, bike paths, bike routes, and "intermodal ways" (multiuse paths). Bicycle facility design has evolved considerably in the last twenty years, rendering some of these standards obsolete. To learn more about current best practices in bike facility design, see Chapter 6.

#### 2010 Key West Bicycle Plan

The 2010 Bicycle Plan builds on the 1996 plan by setting several goals towards achieving a bicycle-friendly Key West. However, it lacks an implementation plan, and was never adopted.

**Vision:** Key West is a preeminent bicycle-friendly community with an international reputation as a safe, convenient place for bicyclists of all skill levels and where bicycling is a major form of transportation and recreation for residents and visitors.

The plan is organized around five goals, with multiple supporting policies each.

**Goal 1:** Establish bicycles as a major mode of transportation for visitors and residents of Key West.

 Integrate bicycle use with other modes of transportation including but not limited to transit, automobiles, pedestrians, taxi cabs, cruising yachts, ferries, bus companies and planes.

**Goal 2:** Establish bicycle recreation as a major attraction and amenity for visitors and residents of Key West.

**Goal 3:** Key West shall be a safe place for bicyclists of all skill levels.

 The city will regularly maintain the bicycle network that reduces conflicts between bicyclists, pedestrians, and automobiles.

**Goal 4:** Key West, the southernmost city in the continental United States, shall achieve a national and international reputation as being a community that accommodates bicycles.

 The city will apply for recognition as a bicycle friendly community by the League of American Bicyclists.

**Goal 5.** The city shall regularly review and advance the Bicycle Master Plan by annually updating a Bicycle Action Plan.







Bicycle and pedestrian facilities around Key West

 The City of Key West will maintain statistics about bicycle use within the City and coordinate such data with information about other modes of transportation.

#### 2005 Multimodal Parking Study

This plan mentions bicycle parking briefly in its larger discussion of motor vehicle parking supply and policies in Key West, and recommends promoting bicycling and walking for transportation to reduce parking demand. The study also includes minimum bicycle parking requirements by land use type, and describes the residential parking permit program which reserves on-street parking spaces for residents in Old Town.

#### **Climate Action Plan 2009**

The Local Climate Action Plan (CAP) recommends policies and measures to achieve a 15 percent reduction from baseline 2005 levels of greenhouse gas emissions by 2015. Strategies include increased energy efficiency, waste diversion, alternative transportation, building efficiencies, and carbon sequestration. The CAP has several recommendations related to biking and walking including:

- Implement the full Bicycle/Pedestrian Plan as approved by the City Commission, along with recommendations listed in the actions section of this plan including curb cuts, safe sidewalks, increase bicycle parking and bike racks at every Lower Keys shuttle bus stop.
- Require special events receiving permits from the City Commission to include a plan

- to promote transit, pedestrians, bicycles and shared rides. Such a plan would include alternative modes of travel in event publicity, providing additional bicycle parking, provide satellite locations for people to park and ride transit and adding temporary transit service to meet additional demand.
- Bicycle Pedestrian Challenge: This project will
  promote walking and biking to reduce vehicle
  miles traveled by enhancing the walk-ability of
  the island, through programs and improved bike
  trails, routes and sidewalk infrastructure. The
  Challenge has a targeted outcome of increasing
  the number of people commuting by bike to work
  and school by 200, and a total of 27 action steps
  that parallel the recommendations in the 2010
  Key West Bicycle Plan (unadopted).

#### 2013 Key West Comprehensive Plan

Bicyclist and pedestrians are considered along with motor vehicles and transit in development and land use regulations. Key West's Land Development Regulations were last updated in 2000, and should be updated to better reflect the stated goals of the Comprehensive Plan.

Policy 2-1.1.3 - The City recognizes that its
development characteristics make expansion
of capacity of the roadway system prohibitive.
The City will therefore prioritize multi-modal
transportation improvements (i.e. transit,
air, boat, bicycles, pedestrianism, mixed-use
development) as its primary strategies for
addressing current and projected transportation
needs.

- Policy 2-1.3.2 The City will coordinate transportation network improvements with Monroe County and the Florida Department of Transportation.
- Objective 2-1.4 The City shall utilize State and Federal grants to continue to improve bicycle and pedestrian facilities throughout the City.

The Transportation Element of the Comprehensive Plan includes Level of Service standards for bicyclists and pedestrians however, they apply only to roadways with designated bicycle and pedestrian facilities, which comprise a small percentage of the city's roads. The City's standards are based on those outlined in the 1994 article "Bicycle and Pedestrian Levels of Service Performance Measures and Standards for Congestion Management Systems" by Linda B. Dixon.

National best practices in bicycle planning have moved towards "Level of Traffic Stress" analysis for bicycle facilities in lieu of Bicycle Level of Service to more accurately reflect the conditions that influence the decision to bike. See the callout box on the next page for more information.

## **Key West Transit Development Plan Update (2015-2024)**

Combining walking, biking and transit expands the range people can travel without a personal vehicle. The Transit Development Plan recognizes this and promotes multimodal trip chaining. Public comments received during the development of the plan indicate "passengers would like bike racks on the Lower Keys shuttles, bike lockers at the bus

#### **Level of Traffic Stress**

**People for Bikes**, a national bicycle advocacy organization, has developed a Bike Network Analysis (BNA) scoring tool to evaluate bike networks in cities across the United States.

#### From their website:

The Bike Network Analysis (BNA) score is an evolving project to measure how well bike networks connect people with the places they want to go. Because most people are interested in biking only when it's a low-stress option, our maps recognize only low-stress biking connections.

The BNA relies on the concept of a low-stress bike network. The concept of Traffic Stress has emerged as a useful way to think of bicycle facilities in terms of the types of users who would be comfortable riding on them in a given situation.

In practical terms, this is intended to correspond with the comfort level of a typical adult with an interest in riding a bicycle but who is concerned about interactions with vehicular traffic.

Key West receives an overall score of 55 (out of 100), the highest of any city in Florida. The score



is based on level of traffic stress and destination access, i.e. how many destinations can be accessed via low stress routes. An explanation of the full methology is available <u>online</u>.

The map above is a visual representation of the high (red) and low (blue) stress streets in Key West and Stock Island. The recommendations in this plan seek to increase the number of low

stress routes by providing more separation between modes on the high stress roadways and addressing potential conflicts at intersections currently serving as barriers along otherwise low stress routes. The network recommendations begin in Chapter 5. stops, and bike share programs. When the bike racks on the city routes are full, passengers are unable to bring their bike on the trip and sometimes do not feel comfortable leaving the bicycle at the bus stop, even when secured." Multimodal connectivity is explored in more detail in Chapter 5.

## 2030 Comprehensive Plan Monroe County

The Monroe County Comprehensive Plan includes several policies that support a robust multi-modal transportation system, focusing on changes to the current development code.

- Policy 301.3.2 The County shall require that any development, occurring on or adjacent to the location of a planned bicycle or pedestrian facility as identified by the County, provide for the construction of that portion of the facility occurring within or adjacent to the development. If the facility has already been built, or if it will be constructed by an external agency, the development shall be connected to the facility in a safe and convenient manner to ensure that it is part of the development's overall transportation system. For state owned bicycle or pedestrian facilities a connection permit shall be required.
- Policy 401.1.2 Within one (1) year of the adoption of the 2030 Comprehensive Plan, Monroe County shall adopt land development regulations to encourage developers of major trip generators to provide transit facilities, pedestrian/bicycle paths, bicycle racks and

- parking, and carpool facilities.
- Policy 1503.1.3 Within (5) years after the adoption of the 2030 Comprehensive Plan, Monroe County shall update the Land Development Code to increase bicycle and pedestrian-friendly development with more transportation options and increase the construction of energy efficient and climate resilient structures.

#### Trail along Atlantic Boulevard



#### **Field Assessment**

Reading plans and conducting desktop review of existing conditions helped the study team prepare for the in-person field assessment of biking and walking conditions. The team developed two field assessment tools: base maps from GIS data provided by the City, Monroe County, and Florida Department of Transportation; and a smartphone survey to collect and store data and photographs right-of-way characteristics along every corridor PEDESTRIAN CRASHES **BICYCLE CRASHES** and at select intersections. The experiences of the study team and data collected during the field assessment informed the network recommendations in Chapter 5. 17 FIELDWORK INTERSECTIONS

#### **Intersection Characteristics**

Crash data was used to develop a heatmap of all the intersections in the city; the study team focused on the 50 intersections with the most crashes during the field assessment. The 50 intersections are located throughout Key West and Stock Island on all types of streets. During the field assessment, the study team looked at accessibility, lighting, comfort, and safety. Many intersections in Key West would benefit from additional lighting, reconstructed ADA-compliant curb ramps, additional marked crosswalks, and longer pedestrian crossing times. Other intersection characteristics are summarized by three general locations below: Old Town, Roosevelt Boulevard, and Connector Roads.




#### **Old Town Intersections**

The intersections in Old Town have the highest volumes of pedestrians and bicyclists. While these intersections have relatively short crossing distances, on-street parking can limit sightlines for all users. Some corners, especially along the Duval Street corridor, lack sufficient space for the numbers of pedestrians waiting for signals to change.



#### **Roosevelt Boulevard Crossings**

The Florida Overseas Heritage Trail along North and South Roosevelt Boulevard is located on the ocean side of the road with destinations and connecting streets on the inland side. Pedestrians and bicyclists wishing to cross North and South Roosevelt Boulevard have to contend with multiple lanes of motor vehicle traffic in each direction and must travel long distances to cross at signalized intersections. In February 2019, FDOT is scheduled to add High Intensity Activated Crosswalks (HAWKs) and lighting at five exsiting midblock crossings along N Roosevelt Boulevard.



#### **Connector Road Intersections**

If the intersections in Old Town and along Roosevelt Boulevard are removed from the map, most of the remaining intersections are located on connector roads like Bertha Avenue/1st Street, Flagler Avenue and White Street. These streets carry relatively high volumes of motor vehicles and feature a disconnected network of bike lanes on some segments. Many of the signalized intersections are missing pedestrian signals and there are few, if any marked crossings between intersections.

#### **Corridor Characteristics**

In conjunction with the intersection assessments, the Team reviewed over 100 miles of roadways, collecting data on posted speed limits, street width, the number of travel lanes, noting the presence of on-street parking, sidewalks, bicycle facilities, and lighting. The assessment included most of the public right-of-way on Key West and Stock Island. The Team noted several areas with missing or obstructed sidewalks, and a general absence of dedicated bicycle facilities.

#### **Arterials and Connectors**

The largest streets in Key West, the arterials and connectors carry the highest volumes of traffic at higher speeds than local streets. Most arterials and connectors have sidewalks on both sides of the street forming a continuous pedestrian network. Few arterials and collectors have designated bicycle facilities, so there is not a continuous bicycle network on these streets.

#### **Local Streets**

Local streets have lower traffic volumes and speeds. They are often narrow, with pavement widths between 18 and 20 feet and gravel parking lanes on one or both sides. Although most lack sidewalks, they are generally comfortable places to walk and bike in the street. In 2017, the City Commission passed an ordinance lowering speed limits on approximately 9.5 miles of local roads. This change will be completed in spring of 2019. Where local streets intersect, traffic is often controlled by 4-way stop signs which can discourage bicycling by inhibiting a bicyclist's momentum. The crossings of arterials and connectors to continue traveling on a local street can be challenging for all modes, and can create another barrier to bicycling and walking.

#### **Summary of Existing Conditions**

The study of existing conditions revealed a solid base of support for biking and walking in the city's planning documents and policies, as well as some challenges created by the lack of dedicated bicycle facilities and current street designs. The recommendations of this plan build upon the strengths of previous efforts and address the challenges through designs that better accommodate all modes.





Northside Drive (top) and 15th Street (bottom)

## 3 ENGAGING THE COMMUNITY

Multiple strategies were used to communicate the purpose of the plan and elicit feedback from the public. There was a balance between online and in-person approaches including public open houses, stakeholder interviews, comment boards, email surveys, and an online, interactive map. This chapter summarizes the input received from these activities.

Note: Progress on the plan was suspended in fall 2017 with Hurricane Maria and staffing changes at the City of Key West, with the project resuming in early 2018. The public engagement activities detailed in this chapter are organized into phases: Phase I includes the activities prior to the hiatus, while Phase II includes those that have occurred most recently.

#### Phase I

The planning process began in February 2017 with the launch of an interactive, online map and updated website content for Car Free Key West (see page 28), followed closely by the first meeting of the Advisory Team in March. This first meeting introduced the project and set in motion preparations for a week-long site visit in May. The preparations for the site visit included scheduling meetings, identifying locations for the 'Common Sense Comment Boards' that would allow passerby to provide comments on their own schedule, and developing the survey and methodology for the fieldwork taking place the same week.



**Public Open House** 

#### Public Engagement, Week of May 1, 2017

DAY	EVENTS
Tuesday	Advisory Team Meeting Bike Ride City Commission Meeting
Wednesday	Interviews with City Leadership
Thursday	Public Open House

Key West residents had several opportunities to ask questions and provide comments during the study team's week-long site visit in early May 2017. The events below were advertised in advance on the City's website, the Car Free Key West website and social media pages, in the local newspaper, and on local radio stations.

#### **Advisory Team Meeting**

The Advisory Team met twice during the week, with the first meeting taking place on Tuesday, May 2, 2017. The meeting was held at City Hall and included a project status update; a review of the plan's vision, goals and objectives; an overview of the week's events, and a discussion about project priorities moving forward. Advisory Team members were encouraged to participate in other events throughout the week to show their support for the plan. The Advisory Team also provided comments on a large-scale Existing Conditions map, which helped inform the development of the bicycle network.

The second Advisory Team Meeting took place during the public Open House at the Florida Keys Eco-Discovery Center. This informal meeting was open to the public in addition to members of the Advisory Team. See the Public Open House section below for more detail.

## City Commission Meeting and Bike Ride

On Tuesday, May 2, 2017, Jeff Ciabotti of Toole Design presented on the Bicycle and Pedestrian Master Plan process at the City Commission meeting. The Mayor, City Commissioners, city staff and the assembled audience were introduced to the study team, challenges and opportunities, work to date and a summary of the week's activities. The 10-minute presentation focused on the plan's

content: infrastructure, policy, and program recommendations that can be implemented quickly to improve access, mobility, comfort and safety, and in support of Key West's sustainability goals.

Before the meeting, a group of local bicycle and pedestrian advocates gathered at the White Street Pier to ride to the meeting together. The ride had approximately a dozen participants, including Advisory Team members, local business owners, and members of the study team. The ride ended in front of City Hall for a photo and small group conversations before everyone moved inside for the meeting. During the presentation, Advisory Team members and ride participants were asked to stand and be recognized for their continuing role in the project.



Bike ride participants gather at City Hall

#### Interviews with City Leadership

The project team met one-on-one or in small group settings with City leaders with the power to approve and implement the plan, including:

- Elected Officials: Mayor Craig Cates and City Commissioners Samuel Kaufman, Clayton Lopez, Richard Payne, Margaret Romero, Billy Wardlow, and Jimmy Weekley
- City Staff: City Manager Jim Scholl, Assistant City Manager Greg Veliz and Finance Director Mark Finnigan

The conversations began with a set of standard questions to get participants talking about walking and biking in Key West.

- What have been your experiences (positive or negative) while biking/walking in Key West?
- What are the most pressing issues for bicycling and walking safely in Key West?
- What are the most important outcomes you would like to see from this planning process?
- What would be an ideal pilot project to come out of this plan?

Throughout the conversations, there was broad support for more education for all road users, including students biking to school. Participants requested easy-to-remember messaging, and suggested working with established community groups to help distribute the information. There was also some concern that bicycling was being promoted at the expense of other modes and the public may not be aware of the difference between

Car-Free Key West and the Bicycle and Pedestrian Master Plan.

Parking, for both motor vehicles and bicycles, was another common conversation topic. Building parking structures in Old Town is controversial due to debates about appropriate locations and whether parking structures are in keeping with the area's historic architecture. Bike parking is at a premium as well, with poorly parked bicycles often blocking the sidewalk.

Lastly, these interviews provided insights into the city's budgeting process. The city cash funds all capital projects, and parking revenue contributes a substantial portion of the city's revenues. The study team also learned about potential opportunities to implement bicycle facility recommendations during routine repaving or restriping projects.

#### **Public Open House**

A public Open House was held at the Florida Keys Eco-Discovery Center. The consultant team provided an update on the work accomplished during the week and answered questions from the audience. Before and after the report out, attendees were encouraged to provide their comments and feedback at various stations around the room. The stations included:

- Paper and digital maps
- Voting on preferred bicycle facilities
- · Design your own street cross-section
- · Comment Boards







**Public Open House** 





In addition to the in-person events, residents and visitors could provide feedback via comment boards posted around the island and an interactive, online map.

#### **Common Sense Comment Boards**

The Common Sense Comment Boards were 36-inch by 48-inch poster boards set up in eight locations around Key West and Stock Island. The large size and bright colors matching the branding for the Plan ensured the boards were visible at a distance and would attract the attention of passerby. Most boards were hosted by local businesses, apart from one board at City Hall and another board at the bicycle and pedestrian bridge on Staples Avenue. The board on the Staples Avenue bridge was not monitored and disappeared twice during the week-long site visit. The boards at Faustos, City Hall and Hogfish were the most popular, generating almost half of all responses. Another third of the total responses came from the comment board on display at the Open House.

Each board featured information about the plan, instructions, and sets of cards with questions about six topics related to walking and biking. Passerby could choose to respond to as many questions as they wanted under the topics of Barriers to Walking, Complete Streets, Connectivity, Mobility, Safety, and Wayfinding. The questions related to Safety and Complete Streets received the most responses; Barriers to Walking and Wayfinding received the fewest.

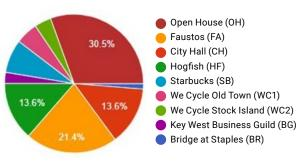


**Comment board locations** 

The responses were consistent with many of the things heard in the stakeholder interviews, and showed further support for changes in programs and roadway design to support more walking and biking. Most respondents felt that walking and biking served their mobility needs, but a much smaller group felt the same way about transit. The responses to the Safety question indicated that the perception of safety while walking is higher than the perception of safety while biking. On the Complete Streets question, over 70 percent responded that streets in Key West should be redesigned to "better accommodate people bicycling, walking and taking transit."

#### **Summary of Comment Board Responses**

## RESPONSES BY LOCATION



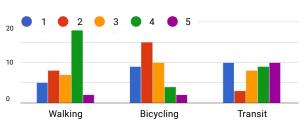
**Total = 155** 

**Total = 155** 

## SAFETY

On your average trip in Key West, rate on a scale of 1 to 5 (5 being the safest), how safe from a crash or injury do you feel?

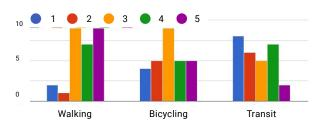
**Total = 40** 



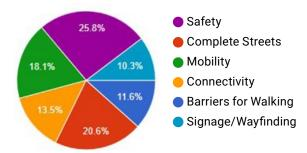
## MOBILITY

On a scale of 1 to 5 (1=not well, 5=very well) how well does each of these 3 transportation modes meet your mobility needs?

Total = 28



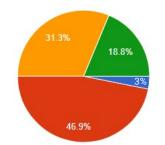
## RESPONSES BY TOPIC



## COMPLETE STREETS

Which statement most closely matches how you feel about Complete Streets in Key West and Stock Island?

Total = 32



- Many streets could be changed to better accommodate people bicycling, walking and taking transit
- Nearly all the larger streets need to be redesigned per Complete Streets...
- Complete Streets can help make some streets and intersections safer...
- Most streets are fine the way they are and don't need to be subjected to a Complete Streets overhaul

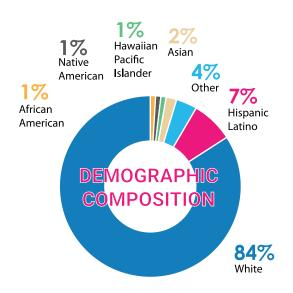
#### Wikimap

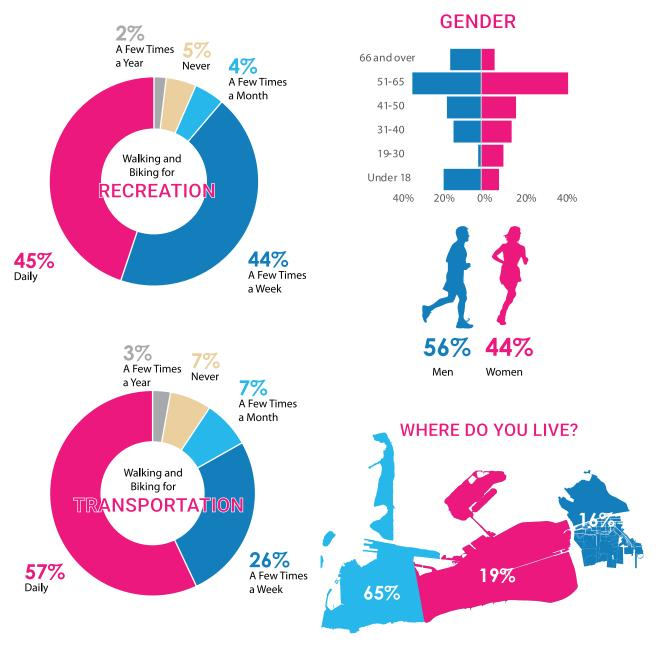
The digital counterpart to the Common Sense Comment Boards was an interactive, online map (wikimap). Using lines and points, wikimap users were asked to identify destinations, barriers, and difficult routes for biking and walking. Users were also asked to provide information about their preferred routes. A total of 213 users created 85 line comments and 160 point comments on the wikimap while it was live from February through September 2017.

#### **Summary of Wikimap Responses**

Before adding their comments to the map, users were asked to complete a short survey to help the study team understand their background, walking and bicycling habits, and place of residence.

The following is a summary of demographic characteristics from respondents:





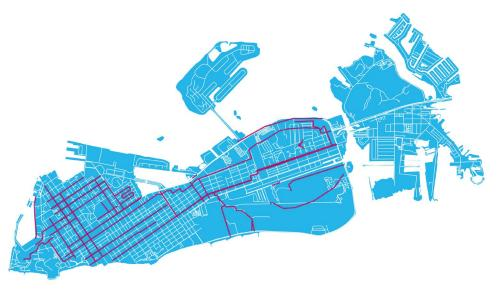
#### **Routes for Walking and Biking**

Users generated 55 line comments related to routes people found difficult to walk or bike. Corridors receiving the highest number of comments are shown in pink on the map.

Many of the larger state- and county-maintained corridors including North and South Roosevelt Boulevard, Flagler Avenue, and US 1 are the most difficult routes to walk and bike. Additionally, Duval Street, Simonton Street and Thomas Street were also identified as difficult routes for walking and biking. The majority of comments on the difficult routes focused on the lack of connected facilities across the city.

Users could also draw in lines representing their desired routes. For example, wikimap users would like to see a trail connection from South Roosevelt Boulevard to connect across the salt flats to Government Boulevard and Flagler Avenue. In a similar vein, a comfortable connection between the northern and southern sections of Roosevelt Boulevard was also noted.





#### **Barriers for Walking and Biking**

Wikimap users added 141 point comments noting specific locations that represent barriers for people biking and walking. Areas receiving the highest number of comments are shown in the boldest pink on the map.

As with the difficult routes for biking and walking, barriers to walking and biking were concentrated on the larger state- and county-maintained roadways (Roosevelt Boulevard, Palm Avenue, Truman Avenue). The intersections receiving the most comments included N. Roosevelt Boulevard and US 1, N. Roosevelt Boulevard and Duck Avenue, N. Roosevelt Boulevard and Kennedy Drive, and Truman Avenue and White Street.

The most common barriers were signal timing issues (not enough time for bicycles and pedestrians to cross the street), the lack of accessible curb ramps, conflicts between other people walking or biking, and insufficient lighting.

#### Phase II

While Phase I included broad public engagement activities, Phase II featured a more targeted approach with key stakeholders. These stakeholders included the Parking and Alternative Transportation Group, a small group of multimodal connectivity survey respondents, and the Bicycle and Pedestrian Master Plan Advisory Team.

#### **Multimodal Connectivity Surveys**

Increasing the number of trips made by walking, bicycling, or transit in Key West requires elevating the public consciousness and understanding of these modes. Connectivity also relates to the seamlesness of transferring between modes. Bicycles are not the sole answer. The 1,300 Lower Keys residents that commute into Key West from beyond Stock Island cannot be expected to bike in regularly. But, they could ride the bus in, and then grab a bike share for the final mile. The same can be said for tourists visiting from other Keys locations. If they travel via transit, then it's easier to convince them to bike and walk around town.

To better understand the current thinking related to transportation on Key West, the study team sent emails with links to online surveys to a group of 69 Key West residents, business owners, and employees. Participants represented all areas of Key West, Stock Island and other lower Keys; a mix of ages between 10 and 65+; and those in school, working, retired, or otherwise engaged in the Key West community. A total of five surveys was distributed, one for each of the following topics: Safety, Technology, Shared Economies, Transit, and Getting There and Back. The results of these surveys and recommendations for improving multimodal connectivity in Key West are summarized in Chapter 4.

#### **Bicycle Network Review**

When the draft bicycle network was first presented to the Plan's Advisory Team in August 2017, its members requested more time to review the network in detail. The team met as a group several times to review recommendations block-by-block and provided their comments to the study team. This vetting process helped produce the network presented in Chapter 5.

#### Parking and Alternative Transportation Group

In August 2017, the City Commission formed the Parking and Alternative Transportation Group (Group) to establish a temporary advisory board to make recommendations to the City Commission and Staff for the improvement of parking and alleviation of congestion, especially in the Old Town area of the Island. The Group's charter was to accumulate information, review effective strategies in other communities, formulate suggestions and recommendations to alleviate congestion, encourage public transportation, reduce reliance on personal vehicle use and improve parking availability.

The Group submitted their final report to the City Commission on June 19, 2018. The 25 actions and recommendations included nine aimed at longer-term fixes, 16 involve changes that can be made quickly, including increasing the number of residential parking spots, increasing hourly charges in parking lots and at meters, and implementing a single, standard 20 MPH speed limit on city owned roads. Many of the Group's recommendations provide important guidance for developing balanced multimodal transportation and support the findings of this Master Plan.

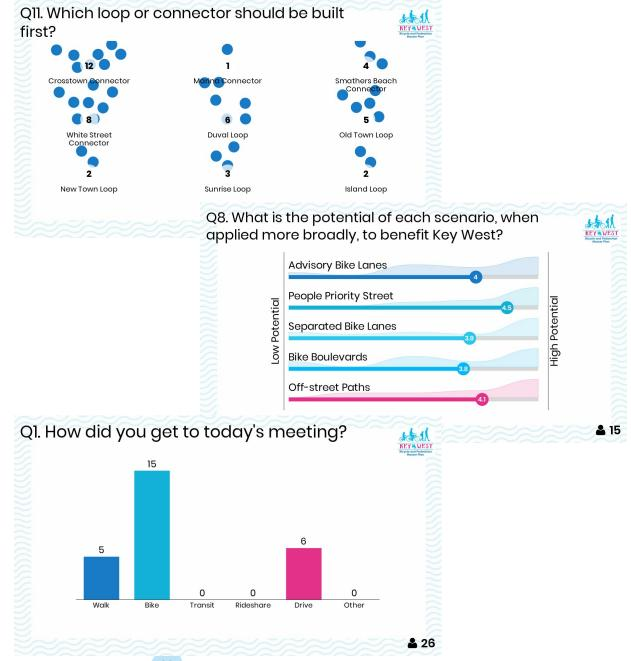
For more information on the Group's recommendations, please visit https://drive.google.com/file/d/140UvZU6-imrLCbHCANwzCT3TMXT2-dNy/view.

## Presentation of Recommendations

The Project Team returned to Key West in December 2018 to present the draft plan to the Advisory Team and to the City's Sustainability Advisory Board. The Advisory Team meeting took place on December 12 at City Hall. The Team presented the draft plan, reviewing the highlights from each chapter, and asking for feedback on the recommendations and proposed implementation framework. The meeting concluded with an overview of the agenda for the Sustainability Advisory Board and Public Meeting the following evening.

On December 13, 2018, the Sustainability Advisory Board and the public received a similar presentation to the one given to the Plan Advisory Team, and was provided with an opportunity to ask questions. After the presentation, board members and the general public were invited to learn more and discuss the plan's recommendations at several stations located around the room. Everyone was asked to provide feedback via an online survey. The survey results were collected and displayed in real time on the monitors in the front of the room.

The draft plan and the link to online survey questions were posted on the project website for two weeks following the meeting. The comment period ended on December 28, 2018. Selected responses are included here; all of the responses are available as an appendix. Please contact the City of Key West.



## MULTIMODAL CONNECTIVITY ACTIONS



Nationally, transportation networks (bike, pedestrian, transit and car) are often treated as separate systems, with little effort to sync them up as a whole. While most short trips will involve only one mode of travel, longer trips necessitate an integration of options if they are to rival the ease of driving a single passenger vehicle. Solving the multimodal puzzle is the key to successfully reach the tourists that drive as well as locals that commute in and out of Key West twice a day. A well-functioning multimodal network can result in an efficient use of all transportation facilities, which makes getting into and around the City easier and safer.

#### Did you know?

2,800 workers commute into Key West; 1,300 of them travel from beyond Stock Island.

Most of the winter, 60-80% of drivers are tourists.

Source: Monroe County Origin - Destination Study, October 2018

## What is a Multimodal Connectivity Plan?

A Multimodal Connectivity Plan (MCP) is a set of actions that support mobility. While the plan affects each mode of travel, it also makes multimodal travel easier. In fact, a multimodal connectivity plan assumes many trips will be made using more than one mode of travel. The MCP includes a mix of infrastructure, policy and program and technology elements. Consider each of these elements as Hardware, Software, and Orgware.

#### **Orgware**

Policies and Programs

#### Hardware

Infrastructure

#### Software

Education, Information, and Technology Key West's separate transportation systems share many of the same corridors, but the level of ease in transferring between systems and the usability of each system is uneven. To learn more about what would create a truly multimodal transportation network, the study team asked a group of 69 Key West residents, business owners and employees about their experiences in five areas: Safety, Technology, Shared Economies, Transit, and Getting There and Back. Participants represented all areas of Key West, Stock Island and other lower Keys; a mix of ages between 10 and 65+, and those in school, working, retired, or otherwise engaged in the Key West community.

The online survey responses provide guidance for Hardware, Software, and Orgware to be developed and implemented.

#### Safety

Safety is often on the minds of those traveling in Key West, regardless of mode of travel. Residents, employees, and tourists alike can feel at risk of a crash and often cite others for not traveling in safe ways. In reality, addressing safety concerns is everyone's responsibility using orgware, software, and hardware solutions.

#### What we asked about

 The extent to which motorists speeding creates safety concerns.

- The extent to which other behaviors by motorists, pedestrians and bicyclists create safety concerns. These behaviors include:
  - walking on don't walk
  - traveling through red lights
  - not stopping for pedestrians in the crosswalk
  - turning right on red when it is not allowed
  - turning right on red when pedestrians are crossing
  - distracted driving, walking, and bicycling
- The most effective tactics for reducing unsafe behavior by motorists, pedestrians and bicyclists, and especially if public education campaigns are effective.
- How much of a concern bicycle thefts are for those who bicycle.



Responses to open-ended survey question related to safety

#### What we learned

There is strong desire for more enforcement of the laws that govern traveling in the in the public right-of-way. This includes speed enforcement, proper parking enforcement to provide clear routes, ensuring every bicycle is equipped front and rear lights, and more efforts to reduce bicycle thefts.

There is also a desire for more public education such as a media campaign that is tied to enforcement.

Certain infrastructure changes that can reduce the risk of a crash should be implemented.

## What this means for multimodal connectivity and the master plan

The city should invest in enforcement campaigns. These campaigns should be sustained over time so that targeted behaviors change.

A bicycle parking plan that includes secure bicycle parking should be developed. The plan would benefit from participation by business and other non-pubic organizations.

Identify and make infrastructure changes to reduce the risk of crashes, especially due to speeding and poor sight lines. Research on infrastructure changes that reduce crash risk (also called crash reduction factors or CMFs) should be applied to identified locations. The Federal Highway Administration maintains an online CMF Clearinghouse at <a href="http://www.cmfclearinghouse.org/index.cfm">http://www.cmfclearinghouse.org/index.cfm</a>.

#### **Technology**

Technology, primarly through smartphones, is a mainstay of many people's lives. Smartphones are used to find a restaurant, make a reservation, map a route to the restaurant (by car, bicycle, on foot, or transit), pay for the cost of travel, pay for the meal, and write a perhaps write a review of the experience.

#### What we asked about

- Using Smart cards for passes for mulitple modes and to pay for bus fares, parking, etc.
- Using Smart phones for real time information especially when making travel modes choices.

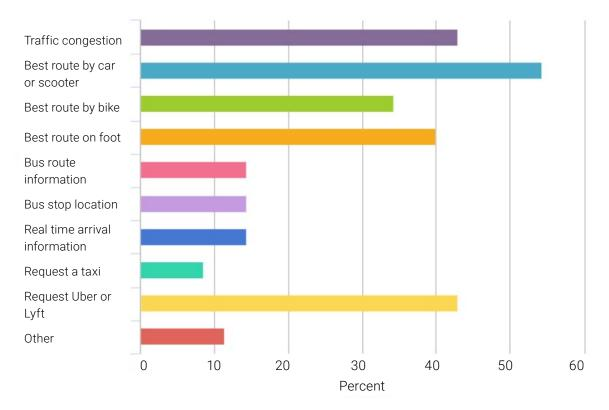
See the graph to the right for responses, such as learning about traffic congestion, finding the best route by mode, and knowing if the weather will affect the trip.

#### What we learned

Technology can help with travel choices, espcially for real time information, payments, and tracking use. However, only about half of respondents indicated they see the value in technology for these purposes.

Parking availability technology would help:

- Drivers know where to find parking without driving around and around
- Decide if walking or bicycling would be easier than driving and take less time
- Decide if taking the bus would be easier and take less time



#### How survey respondents use technology for their travel needs

Technology would help transit riders for basic trip planning, such as to learn:

- · If they can travel by bus to a destination.
- · How long the trip by bus will take
- If the bus route serves several destinations
- · The location of the closest bus stop
- When the next bus will arrive at a specific bus stop

## What does this mean for multimodal connectivity?

The best fit for using technology is to show:

- Available parking for cars and bicycles
- · Real time bus arrival
- · Reserve, lock and unlock secure bicycle parking

## What this means for multimodal connectivity and the master plan

The city should invest in technology that provides real time, online information about parking availability and prices for motor vehicles and bicycles.

Existing real-time bus information systems should be enhanced, with more locations where it can be displayed.

The city should partner with local businesses to determine the best fit for secure bike parking in public locations and on private property. One benefit of this approach is that the technology can ensure that employer-provided bicycle parking is available to their employees.

The city should determine the best fit for a single card and an app for payment and passes. Survey respondents prefer both a card and app, especially to find and reserve parking, and to pay and tip service providers.

#### **Shared Mobility**

Shared mobility is a large portion of sharing economies. While it may be a buzzword, it can have a real impact on people's travel choices.

#### What we asked about

The survey asked about ways residents use bike share, transportation network companies (TNC), and car- and van-pools. The study team wanted to know what types of mobility sharing approaches

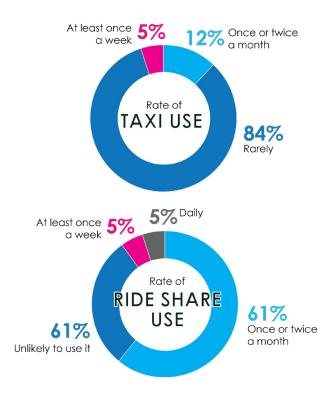
could provide needed mobility and reduce congestion during commute times and high tourist seasons.

#### What we learned

Taxis and TNCs. TNCs are generally preferred over taxis, however it is not clear what tourists' preferences are. A study of transportation mode choices by tourists completed in mid-2016 showed taxis having the smallest percentage of travel for those staying in and outside Old Town. Since the survey is before Uber and Lyft were permitted, it does not provide guidance on how these TNCs would affect taxis. The survey did find that the general poorer physical condition of taxis was of concern for tourists.

Those taking the survey show a preference for TNCs, however, the rate at which they use Uber or Lyft is not especially high.

**Bike share**. Bike share piqued an interest in 32% of respondents, who felt they would use it a couple of times per month.



Rate of taxi use compared to Uber or Lyft

#### What is shared mobility?

Shared mobility is arguably the most rapidly growing and evolving sector of the Sharing Economy. One-way and peer-to-peer car sharing, as well as ride sourcing, are amongst the many new entrants in the short-term, as-needed shared transportation milieu.

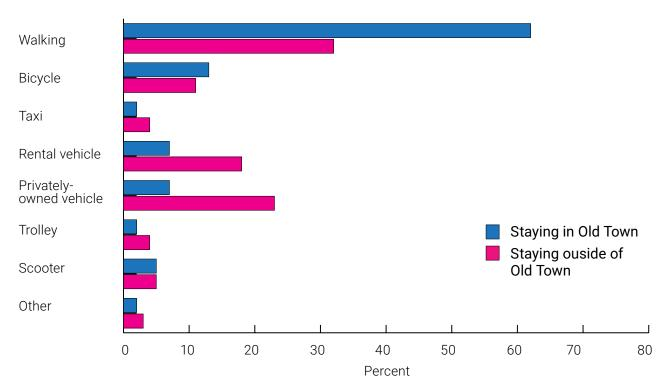
--One Earth, 2016 LocalGovSharingEcono.com Car and Van Pool. A car and van pool program could positively affect congestion. Over 90 percent of responses indicated such a program could have at least a modest, if not significant effect on congestion and could provide an alternative to using public transit. Important program features would be to allow for different work schedules, provide convenient parking, and a guaranteed ride home for emergencies or unexpected work schedule changes.

## What does this mean for multimodal connectivity?

**Taxis and TNCs**. Consider these as the same option; work with both entities to equalize the benefits they offer and diminishing the less attractive features of each. Provide adequate space for pick-up and dropoff that does not interfere with bicycle facilities, bus stops, or on-street parking.

Bike share. Transit options can be greatly enhanced by bike share linking high use stops with high visitation workplaces and retail spaces (groceries, pharmacies, etc). Consider working with transit and private sector employers to place bike share in areas frequented by locals such as bus stops, large workplaces, groceries, etc.

Car and Van pools. Develop a program modeled on successful programs in other communities. The program should provide matching services, a rent or buy vehicle option, low-cost financing for those staying with the program at least 12 months, and convenient parking. One idea received from the transit survey is applicable here: Ride share vans on the Uher model



**Location of Accommodations Impact Transportation Behavior** 

#### **Transit**

Transit service via fixed-route buses on Key West and longer distance bus service is related to sharing mobility. The difference is related to the size of the vehicle, i.e., its carrying capacity is much greater and thus can benefit more people.

#### What we asked

- · New ways to increase ridership
- New transit service aimed at reducing congestion

#### What we learned

**More is better**. This includes more and real-time information at bus stops, more frequent bus service, more places where bus service is a viable option, and more circular routes building off of the success of the Duval Loop.

**Less is better**. This includes fewer circuitous routes, lower fares, and shorter travel times between Key West and Big Pine Key.

## What does this mean for Multimodal Connectivity?

Of all the modes of travel covered, transit was the least used amongst those surveyed, with half of respondents never having tried a public bus. There were many highly ranked suggestions to improve the usability of transit, the most favored being: more frequency, faster travel, bus stop maps/route info, and direct routes.

The newly launched free and frequent Duval Loop does just that. With an intentionally direct route and only 15 minutes between buses, it moves an average of 34 people an hour, with 55% of riders reporting that the Loop replaced their need to drive to their destination.

These suggestions come at a great time for the FY19/20 update of the Transit Development Plan. It is highly suggested that the Bike Ped Master Plan be a staple in striving for the seamlessness of modalities in the Transit Development Plan. There are several ways to increase ridership and reduce congestion at the same time:

- Free trolley like Duval Loop
- · More subway style straight routes, back and forth
- · Direct/Express to Stock Island
- Be able to use your SunPass
- Ecopasses for affordable housing residents
- · Mini vans for more frequent bus service

These are just some of the options that should be considered in the Transportation Development Plan work that kicked off in November 2018 and will finish in 2019.

#### **South Florida Commuter Services**

South Florida Commuter Services (SFCS) is a contracted arm of FDOT that helps promote ride sharing options for commuters in Monroe, Miami-Dade, Broward, Palm Beach, Martin and St. Lucie Counties.

SFCS worked with the City's Bike/Ped Coordinator to launch the "Car-Free Key West" campaign, encouraging locals and tourists to "Lose the Keys and Find Key West". Car-Free became the umbrella brand that all alternative transportation options fell under, whether they be bicycle, pedestrian, transit, carpooling and ride-sharing.

On the heels of the Car-Free campaign launch, the City Commission approved the Transportation Alternatives Fund (TAF), whose coffers came from raising parking meter rates by \$1/hour. The first TAF project was the Duval Loop, a free and frequent new transit route that links prime tourist destinations. SFCS was a prime player in the design of the Duval Loop brand, from brochures, online presence, door to door business outreach, and even the bus wraps.

For FY19, in preparation for the 2020 FDOT Cow Key Bridge reconstruction, SFCS is working with the City to launch a robust carpooling program, bike share at all major bus stops, and inform the upcoming 2015-2024 Transit Development Plan process.





#### **Getting There and Back**

There are many things – big and small -- that motivate behavior change. Getting there and back may be motivated by safety, convenience, and lifestyle.

#### What we asked

- Parking needs and options for bicycles and motor vehicles.
- Strategies to create more walking and bicycling space
- · End of trip needs, especially for bicyclists
- Elements of effective Transportation Demand Management (TDM) programs

#### What we learned

Parking is a critical path issue, related to convenience and price. There is a trade-off between on-street parking and space needed for safer facilities for walking, bicycling and transit use. For example, when asked about the trade-off between convenient places to park their car and free parking, survey responses were not conclusive:

Likewise, the trade-off between on-street parking and shifting parking to garages, depends on the situation. Sixty percent of respondents are in favor of shifting parking to garages where removing on-street parking would create needed space for wider sidewalks, bicycle facilities, and transit stops.

Thirteen percent are not in favor of shifting parking to garages because garages are less convenient and there is plenty of room on the street for people to travel and park.



End-of-trip bicycle facilities are needed for bicycling commuters. This includes safe parking, lockers and showers.

An enhanced signage and way-finding plan should be considered.

A well-designed TDM program can help shift some people from cars to other modes (see the previous section, Shared Mobility).

## What this means for multimodal connectivity

An effective multimodal transportation system provides a balance of facilities for all modes. This does not mean that every street has the same layout. Context, available space, and strategic implementation are part of formulating a balanced system.

Because parking is such a critical path issue, a comprehensive parking plan may be one of the initial steps in multimodal planning.

Addressing parking is complex, involving factors that overlap, support and challenge each other. Additionally, determining a workable solution for parking is important for other modes, addressing safety needs, and supporting efforts such as TDM programs. More information can be found in Chapter 7.

#### Bringing it all together

When done well, multimodal connectivity offers people choices among different modes. The mode choice decision they make on any give trip varies by many factors such as the time of day, trip purpose, sense of safety and convenience, and information.

All modes of transportation can be enhanced when they are thought of as a whole, rather than as silo networks. The work of the City's internal Transportation Coordination Team, consisting of representatives from Engineering, Transit, Planning, Police, Parking and Sustainability is important in continuing the push toward a true shared network. The new hire of a Multimodal Coordinator to oversee this plan is a strategic move by the City of Key West toward making travel safer and more enjoyable for all travelers.

The orgware-software-hardware framework for understanding multimodal connectivity can also be used to develop strategies, such as:

#### **Orgware**

- Pricing policies matched to larger community goals
- TDM programs that partner employers and city government
- Architectural guidelines that preserve the character of Key West

#### **Hardware**

- Adequate and convenient parking for bicycles and motor vehicles
- Well-located, designed and safe bicycle routes
- · ADA-compliant walking routes
- Well-equipped bus stops

#### Software

- Technology that provides useful, timely information
- Technology that supports needs while traveling, such as security and payment
- Effective safety education and campaigns

## VISION OF THE FUTURE - NETWORK AND FACILITY RECOMMENDATIONS



The study team revisited the Plan's vision and goals as a first step in developing network and facility recommendations. To meet the first two goals, the proposed network needs to improve access and mobility, and be safe and comfortable for a wide range of users. Access and mobility mean the network should cover all of Key West and Stock Island. Residents should be able to access a high-comfort bicycle facility within a short distance of their home; safe and comfortable requires as much separation between modes as possible.

In addition to the Plan goals referenced above, bicycle network development was further influenced by Key West's popularity as a vacation destination. Key West and Stock Island host visitors from around the world, and the bicycling and walking networks should be inviting and easy to use. Providing world-class facilities for walking and biking would help make it easier for these visitors to get around without a car, improve safety, and reduce parking demand.

#### **PLAN VISION & GOALS**

Key West is a vibrant biking and walking friendly community due to its innovative, collaborative and consistent work to establish connectivity, safety, and comfort on streets and other paths.

Multi-modal mobility options support the quality of life and economic vitality for the City, its residents, businesses, and visitors

**GOAL 1**: Accessibility and Mobility

**GOAL 2**: Safety and Comfort

**GOAL 3**: Sustainability and Stewardship

More on the Plan's Vision and Goals can be found in Chapter 1.



#### **Bicyclists on Olivia Street**

To encourage more biking and walking, active transportation facilities should embrace the concept of "path as place," and make the trip just as enjoyable as the destination. The design of walking and biking facilities should take advantage of Key West's unique sense of place and sweeping ocean views while providing frequent benches, shade, and water fountains along the way.

Fully implementing a network that meets these goals will take dedicated funding, time, and a combination of physical and programmatic changes. This chapter presents the overall bicycle and pedestrian networks and changes to the physical environment that will make Key West a better place to walk and bike, while Chapter 7 provides further detail on programmatic and policy changes to support the physical network.

#### **Bicycle Network**

The Key West bicycle network consists of two elements: the routes bicyclists use to get from place to place and the bike facilities along these routes.

#### **Routes**

Routes are the paths people use while riding. Routes are affected by factors such as existing land use, available right-of-way, and operational characteristics that constrain or expand them. For example, in Key West, the density of development limits available space for bike facilities along desired routes. Bicycle facilities complete for space with the high demand for on-street parking and wider sidewalks. Combining the goals of this

project with the on the ground reality resulted in two networks for Key West: a Short-Term Network and a longer term Vision Network, maps for which are shown on the following two pages.

The routes for both networks are similar, but the facility types differ. The table below compares both proposed networks to the existing bicycle network. Both proposed networks increase connectivity for people on bikes, but only the Vision Network improves comfort by providing more separated facilities.

More details on both networks, such as the type of facility for each block along the proposed routes and cost estimates, are available as an appendix. Chapter 8 describes key projects and the implementation process.

#### Comparision of Existing and Recommended Bicycle Networks

	Existing	Short-Term	Vision
Connectivity	$\downarrow$	$\uparrow$	$\uparrow$
Comfort	$\downarrow$	$\downarrow$	<b>↑</b>
On-Street Parking	$\leftrightarrow$	$\leftrightarrow$	$\downarrow$
Cost	$\leftrightarrow$	$\uparrow$	$\uparrow$
Level of Effort	$\leftrightarrow$	$\leftrightarrow$	$\uparrow$

 $\leftrightarrow$  No change or neutral  $\uparrow$  Increase or high  $\downarrow$  Decrease or low

#### **Short-Term Network**

The Short-Term Network includes a limited number of dedicated bicycle facilities, instead relying on existing trails and signed bike routes to complete the network. It maintains on-street parking as it exists today, provides very little separation between modes, and can be implemented with pavement markings and signage for relatively low costs. Cost estimate details are provided in the appendices.

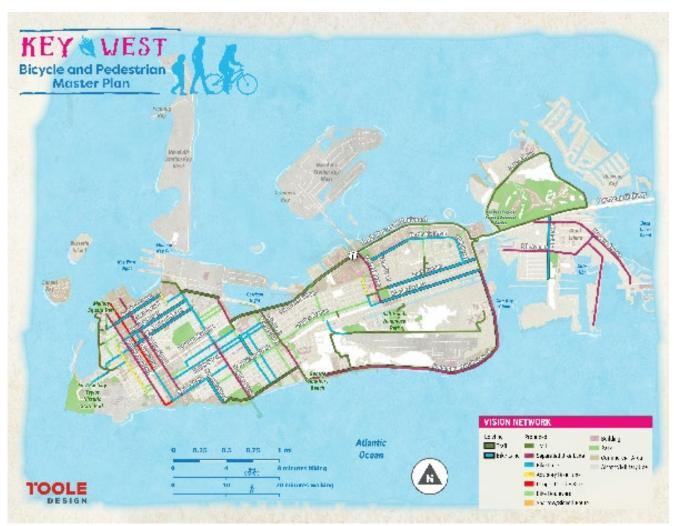


FACILITY TYPE	LENGTH (MILES)	COST
Advisory Bike Lane	1.7	\$96,000
Signed Route	15.2	\$432,600
Bike Lane (Striping only)	5.8	\$497,200
Bike Lanes (Lane Diet)	1.2	\$166,200
On Street Facility Total	23.9	\$1,191,800
Smathers Connector Trail	0.5	\$476,400
Government Rd Extension Trail	1.3	\$1,254,100
Overseas Heritage Trail	1.5	\$1,444,200
Fort Zachary to Mallory Square	0.8	\$770,700
17th Street Trail	0.1	\$76,100
Venetian Drive Trail	0.1	\$48,200
Off-Street Facility Total	4.3	\$4,069,700
On- and Off- Street Facility Total	28.2	\$5,261,500

Construction cost estimates were developed for the recommendations by identifying pay items and establishing rough quantities. Unit costs are based on historical cost data from FDOT, other state departments of transportation, and other sources and adjusted for inflation at an annual rate of 3%. The costs are intended to be general and used for planning purposes only.

#### **Vision Network**

The Vision Network features several new facility types, including separated bike lanes, people priority streets and bicycle boulevards. Implementing these types of facilities requires certain conditions must be met first, such as moving the curb line, installing traffic calming measures, and in some cases, creating off-street parking options. The level of separation between modes is much higher, as are implementation costs. Costs for the Vision Network are in addition to those calculated for the Short-Term Network; more detail is available in the appendices.



FACILITY TYPE	LENGTH (MILES)	COST
Advisory Bike Lane	0.6	\$35,200
Bike Boulevard (Striping, Signs)	2.8	\$240,100
Bike Boulevard (Traffic Calming)	1.9	\$682,300
Bike Lane (Lane Diet)	5.9	\$804,100
Bike Lanes (Widen Roads)	0.3	\$199,800
Widen Trail	2.8	\$1,123,000
New Trail	1.7	\$1,430,400
New Trail (with curb)	1.1	\$1,124,000
Separated Bike Lane (2-way)	9.3	\$9,012,000
People Priority Street	0.9	\$4,298,700
On- and Off- Street Facility Total	27.3	\$18,949,600

Construction cost estimates were developed for the recommendations by identifying pay items and establishing rough quantities. Unit costs are based on historical cost data from FDOT, other state departments of transportation, and other sources and adjusted for inflation at an annual rate of 3%. The costs are intended to be general and used for planning purposes only.

#### **Bicycle Facility Toolkit**

Bicycle facilities are specific infrastructure types that create a better environment for bicycling by emphasizing safety and connectivity. The ten facility types introduced here represent the array of facilities recommended in this plan to build a comfortable and connected bicycle network in Key West. Maps showing the locations of each proposed facility type are on the preceeding pages.

For more information on these facility types, including detailed design guidance, see:

- The AASHTO Guide to Bicycle Facilities
- · NACTO Urban Bikeway Design Guide
- FDOT Greenbook



A bicycle facility physically separated from traffic, but intended for shared use by a variety of groups, including pedestrians, bicyclists, and joggers.



A one-way bike lane along a roadway vertically separated from motor vehicle traffic by a curb, flex-posts, and/or parking.



A two-way bike lane along a roadway vertically separated from motor vehicle traffic by a curb, flex-posts, and/or parking. May be at sidewalk level, street level or intermediate height.



A bike lane with a painted buffer to increase space between bicycle riders and hazards such as passing traffic and car doors.



Used to increase visibility of bicyclists in conflict areas (e.g., at intersections).



Used where the width of a two-way street is too narrow for a standard bicycle lane. Most appropriate on streets with low traffic volumes.



Also referred to as sharrows, shared lane markings provide wayfinding guidance to bicyclists and alert drivers that bicyclists are likely to be operating in mixed traffic.



An on-street bicycle facility designated by striping, signing, and pavement markings. Bike lanes are separated from travel lane by a solid white line.



A street with low motorized traffic volumes and speeds, designated and designed to give bicyclists travel priority. Usually include traffic calming features to reduce speeds.

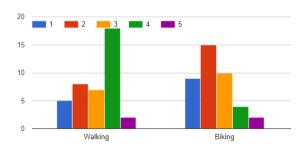


On these streets, all users travel in the same area. They typically lack vertical curbs, pavement markings and other elements that indicate motor vehicle priority and include elements that suggest pedestrian priority such as planters and seating.

#### **Pedestrian Network**

The existing pedestrian network in Key West is more developed than the existing bicycle network. Many streets in Old Town as well as the collector and arterial roads have sidewalks. Although not all sidewalks meet accessibility standards set forth by the Americans with Disabilities Act (ADA) with utility poles, parked cars, and other obstructions frequently blocking them, the difference between the quality of the existing pedestrian network and existing bicycle network is illustrated clearly in the responses to a Common Sense Comment Board question about perceived safety. Fifty percent of respondents felt safe (4 or 5 on the scale below) from crashes and injuries while walking, while only 15 percent felt the same while bicycling.

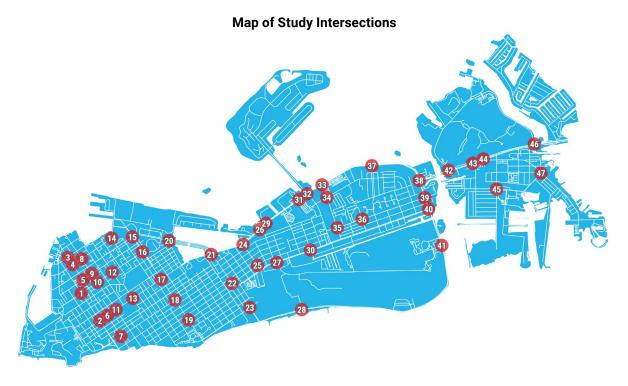
# On your average trip in Key West, rate on a scale of 1 to 5 (5 being the safest). How safe from a crash or injury do you feel?



#### **Approach**

To improve safety and comfort of pedestrians, the recommendations in this plan are focused on the most complex situations pedestrians encounter during their trips: intersections and mid-block crossings. The fieldwork team reviewed the fifty intersections with the highest number of crashes throughout the city. The most common issues found were lack of lighting, missing accessible curb ramps, lack of marked crossings, and short pedestrian signal timing.

The rest of this chapter includes an Intersection Toolkit that introduces specific infrastructure treatments that can improve safety and a summary of the recommended treatments for each high-crash intersection. Changes at these intersections should be implemented in conjunction with the development of the bicycle network. For example, improvements to the intersection of White Street and Eaton Street where an onstreet facility transitions to an off-street trail are critical to the completion of the Vision Network. Recommendations for specific intersections can be found in Chapter 8.



#### **Intersection Toolkit**

This toolkit highlights ten intersection treatments that improve the pedestrian experience at intersections. Not all treatments are appropriate at all intersections, and treatments are often combined for the best results. The recommended treatments for the high crash intersections are provided in Chapter 8.

For more information on these facility types, including detailed design guidance, see:

- AASHTO Guide for the Planning, Design, and Operation of Pedestrian Facilities
- FDOT Greenbook
- · FHWA Achieving Multimodal Networks
- · NACTO Urban Street Design Guide
- U.S. Access Board, Proposed Guidelines for Pedestrian Facilities in the Public Right-of-Way

# HAWK SIGNALS

The signal consists of two red lights above a single yellow light. The beacon is "dark," until a pedestrian activates the device. After displaying flashing and then steady yellow, the device displays a steady red to drivers and a "WALK" indication to pedestrians.

#### **LEADING PEDESTRIAN INTERVALS**



A leading pedestrian interval is programmed into the intersection signalization to provide pedestrians a few seconds of additional crossing time prior to the green signal for motor vehicles. This provides a head start for pedestrians to enter the crosswalk and be more visible to a motorist.

#### RIGHT TURN ON RED RESTRICTIONS



Right turn on red restrictions prohibit motorists from turning right until the signal is green. This can reduce the potential conflict between people walking and bicycling on the crosswalk and motorists turning.

#### **RAPID FLASHING BEACON**



A rapid flashing beacon is a warning device used at non-signalized intersections. The beacon is activated by pedestrians prior to crossing the street and warns drivers that there is a need to yield to a pedestrian.

#### **RAISED CROSSWALKS / INTERSECTIONS**



A raised crosswalk is a crosswalk on top of a speed hump or speed table. This improvement can make the crosswalk more visible to people driving and it requires them to travel at a slower speed when traveling over the crosswalk.



In-street pedestrian warning signs are placed in the crosswalk to slow vehicles and warn motorists of potential pedestrians.

# SIGNS INTERSECTION GEOMETRY

By tightening corner radii and changing pavement edges so intersections are more perpendicular, drivers are unable to coast through or turn at speeds that reduce their ability to see and stop in time for pedestrians.



Used most commonly at intersections of neighborhood streets, and when installed in a series along a street corridor, traffic circles can be effective at slowing people driving and reducing collisions.



A pedestrian refuge is an area in the crosswalk designated for pedestrians and uses a curb to create separation between people and motor vehicles and facilitate two-stage crossings.



Curb ramps are sloped areas at corners and crossings that connect the street to the sidewalk. The ADA standards for curb ramps require level landings and a grade of less than 8 percent.



Curb extensions extend into the street, shorten crossing distances, and improve visibility for both drivers and pedestrians. A curb extension creates additional space for curb ramps and landings where existing sidewalk space is narrow.

# 6 COMPLETE STREETS RESOURCE GUIDE



At five locations in Key West, a scenariobased approach was used to offer design guidance that can be adapted throughout the city. Each scenario was evaluated for safety, comfort, and connectivity to the larger network. This chapter includes the five scenarios and a list of state-of-the art resources.

#### What are Complete Streets?

Complete Street streets are built to accommodate the needs of all travelers, regardless of age or mobility. The term refers to the publicly-owned space between private property on either side of the street, and may include the sidewalk, curb and gutter, and roadway. 'Complete Streets' is used interchangeably with three things: a policy that leads to a process that results in a desired outcome.

The City of Key West's Comprehensive Plan adopted Complete Streets outcomes in 2013, but the Land Development Regulations are still in need of an update.

# What is a scenario-based Complete Streets Resource Guide?

The Complete Streets Resource Guide takes a new approach to offering design guidance for common facilities that support bicycling and walking. Instead of providing a comprehensive set of design guidelines, this Resource Guide is scenario-based, applying common facilities to five locations in Key West. The next page shows the five locations for which scenarios are included.\*

Complete Streets Guidelines typically include either single-facility guidance or guidance for a generic location. This can lead to questions about how to apply the guidelines locally.

This resource guide also includes summary information for four other facilities and a list of resources most commonly used by planners and engineers working toward walkable, bikeable, and transit-friendly cities.

\*Scenario locations are a portion of the street or intersection.

# Design Guidance and Scenarios

Five locations in Key West were selected to represent typical scenarios where new or expanded bicycle facilities are recommended in the Master Plan.

The guiding principles included in each scenario and design guidance are:

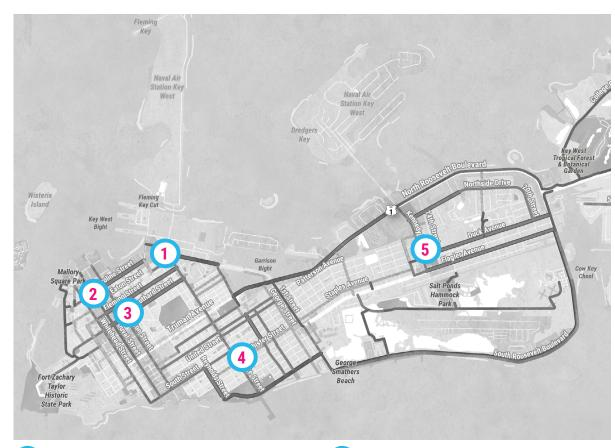
- Enhance network connectivity
- Reduce traveler stress
- Increase predictability (communicate right-of-way priority)
- Minimize exposure to conflicts
- Reduce speed at conflict points

#### 1 Advisory Bicycle Lanes

Scenario location: Grinnell Street just south of and including intersection at Caroline Street

# Pedestrian and Bicyclist Priority Streets

Scenario location: Duval Street, just north of Green Street and including intersection at Caroline Street



#### 3 Separated Bicycle Lanes

Scenario location: Simonton Street just south of and including intersection at Fleming Street

### 4 Bike Boulevards

Scenario location: Von Phister Street and White Street intersection

#### Off-Street Path Connections

Scenario location: Wickers Sports complex, connecting Duck at 12th Street and Seidenberg at Kennedy Street



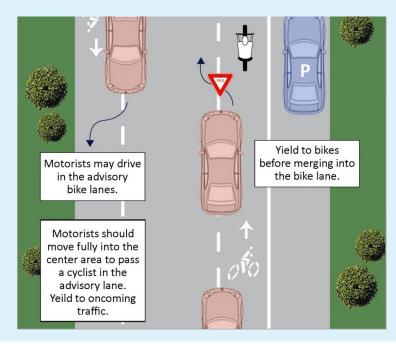
#### **Advisory Bike Lanes**

Advisory Bicycle Lanes are striped on narrow streets where motorized vehicles must share space with other vehicles and give the right of way to bicycles. A typical example allocates 18-feet or less for two-way motorized vehicles who must slow or wait until the bike lane is clear to pass. This innovative facility reprioritizes low-volume streets to better accommodate bicyclists and can be easily



implemented with new roadway striping. Implementation of these facilities requires a Request to Experiment from FHWA, but have been used successfully in Hanover, NH, Alexandria, VA, Boulder, CO and Burlington, VT.

**Typical context** is an urban residential neighborhood setting with low overall motor vehicle traffic speeds and volumes.



#### Where to Use

- Fewer than 5,000 average daily motor vehicle trips
- · Motor vehicle speeds less than 30 MPH
- Roadway too narrow for two standard bike lanes and two motor vehicle lanes
- · Few sightline obstructions
- Roadway widening or other operational changes not an option
- · Segment is part of connected network
- Pedestrians may use where sidewalks are missing or very narrow

#### What to Include

- · Two bike lanes
- A single, wide, two-way yield lane for motor vehicles, i.e., no center lane marking
- Optional:
  - Regulatory or warning signs
  - Parking
  - Channelization island

#### **Design Considerations**

- Use instead of shared lane markings
- Opt for a wider bike lane and narrower travel lane when possible
- When including parking, the maximum bike lane width on the side with parking helps reduce dooring
- Good public outreach will help educate users on how to use the street



# Sidewalk Bike Advisory (two-way) Bike Parking Sidewalk (optional) Lane Travel Lane (optional) (optional)

# **Advisory Bike Lane Scenario Location**

Grinnell Street, just south of and including intersection at Caroline Street



### Pedestrian and Bicyclist Priority Streets

Pedestrian and Bicyclist Priority Streets are designed and operated to maximize access to locations on the street on foot or bicycle. Streets can be closed to motorized vehicles at all times if alleys are available for deliveries. When alleys are not available, pedestrian and bicyclist priority streets can be open to all transportation modes for part of the day (to accommodate deliveries), then closed for the remainder of the day. Sidewalks, gutters and the roadway are typically at the same level, with a modest depression for drainage. Low motor vehicle speeds during times when motor vehicles are allowed make the street comfortable for all users.

**Typical context** is an urban setting with dense retail or mixed use and existing or expected high numbers of pedestrians and bicyclists, especially where tourism is a major economic driver. This bicycle and pedestrian priority street in Asheville, NC was designed with flexibility in mind.



#### Where to Use

- High level of retail activity or potential for retail activity
- Imbalance between pedestrian, bicycle and motor vehicle traffic and amount of space
- · Desire for outside retail or cafés
- Need to reduce conflicts between motor vehicles and people walking or bicycling
- Fairly consistent and compact land use that can benefit
- Loading and unloading needs can be resolved


#### What to Include

 Gateway features including signage, tabled intersections, and vertical elements such as bollards or planter boxes

- Change in surface materials, colors, and textures to delineate different street zones (preferably permeable)
- Tactile features and visual contract for people with no or low vision, using the International Standards Organization guidance (ISO.com)
- Regulatory signs regarding hours motor vehicles are allowed
- Streetscape elements such as lights, benches, space for café tables
- · Flush curbs with valley gutter
- A detectible edge treatment or change in surface texture so someone with a vision disability can distinguish a loading zone or parking area

#### **Design Considerations**

- Need for pavement treatments or other gateway features to mark limits of shared space
- Exclusive pedestrian space (comfort zone) with a pedestrian access route (PAR), if there is room
- Need to accommodate loading zones during permitted usage periods
- ADA compliance, especially for people with no or low vision
- Consider using valley gutters to handle storm water
- Desire for flexible space for cafés and other activities
- Include those with a range of vision disabilities at all phases of planning process
- Good public outreach will help educate users on how to use the street







# Pedestrian and Bicyclist Priority Street Scenario Location

Duval Street, just north of Front Street and including intersection at Wall Street

# 3

#### **Separated Bike Lanes**

Separated Bicycle Lanes enhance safety by adding physical separation between the bike lane and vehicular traffic. Low cost versions can be easily and economically installed by adding flex-posts in a 2 to 3-foot buffer area between the bicycle lane and adjacent travel lanes. Where on-street parking exists, parked cars can act as the buffer separating the bike lane from the moving vehicular traffic. For added beauty, many cities are using boxes filled with flowering plants which can be maintained by adjacent businesses and residents. Maintenance can be simple if the bike lane width is planned to accommodate the width of street-sweeping vehicles.

Two-way separated bike lanes are a best fit in some locations. Intersection design is especially important to provide clear information on how right and left turns are made for bicyclists traveling in either direction.

**Typical context** is an urban or suburban neighborhood setting with retail or mixed uses and higher motor vehicle traffic speeds and volumes. Design should accommodate driveways, especially for clear lines of sight for bicyclists and motorists.



#### Where to Use

- There is a goal of increasing bike mode share (people prefer separated bike lanes)
- Motor vehicle volumes and speeds result in safety concerns
- Roadway space can be reallocated for separated bike lanes without significantly affecting motor vehicle travel patterns
- The route is considered a critical segment of a connected network

#### What to Include

- · Bike lanes, one-way or two-way
- Buffer (also called separation): vertical, horizontal
- Pavement markings for bicylists
- Regulatory signs for biyclists and motorists
- Bicycle pathway continues through intersection
- Design around transit stops
- Consideration for loading and unloading (ADA and goods)
- ADA elements for pedestrians crossing bikeway


#### **Design Considerations**

- · Need, based on
  - Bicycling traffic volumes
  - Motor vehicle volumes and speed
  - Safety
  - Available space
  - One-way (each side of road)
     OR two-way (on one side of road)
  - Whether to keep or remove parking
- Bike lane width
- Good public outreach will help educate users on how to use the street



#### **Separated Bike Lane Scenario Location**

Simonton Street, just south of and including intersection at Fleming Street



	ONE	-WAY	TWO	-WAY
No. of bikes in peak hour	Recommended width (feet)	Minimum width (feet)	Recommended width (feet)	Minimum width (feet)
<150	6.5	5.0	10.0	8.0
150-750	8.0	6.5	11.0	10.0
>750	10.0	8.0	12.0	8.0



#### **Bike Boulevards**

**Bike Boulevards** (also known as Neighborhood Greenways) are established through a series of treatments applied along the street and at intersections with the intent to prioritize bicycle through-travel and reduce both the number of through motor vehicles and motor vehicle speeds. For example, fewer traffic controls at intersections reduce the number of times a bicyclist must stop.

**Typical context** is a residential neighborhood or an area with low density development and limited motor vehicle through traffic. Bike Boulevards are often used to provide a connection between two major travel routes, shortening the travel distance and time. These connections are usually already established by bicyclists; the treatments formalize them.



#### Where to Use

- Segment is a low stress alternative to parallel route
- Bicycle network planning shows benefits of designated route to connect two major bicycle routes
- There are benefits to formalizing an existing route
- Streetscape and traffic calming improvements will benefit the neighborhood
- Can improve bicycle and pedestrian access to specific destinations
- No or limited bus service and truck traffic
- · Thresholds:
  - Vehicle speeds of 20 MPH (85th percentile)
  - ADTs of 1,000 (target) to 2,000 (maximum)
  - 50 to 100 bicycle and pedestrian crossing opportunities per hour

#### What to Include

- Signs and markings, including regulatory, advisory, and branding
- Speed management features including bulbouts, median islands, textured paving, and chicanes
- Traffic diverters

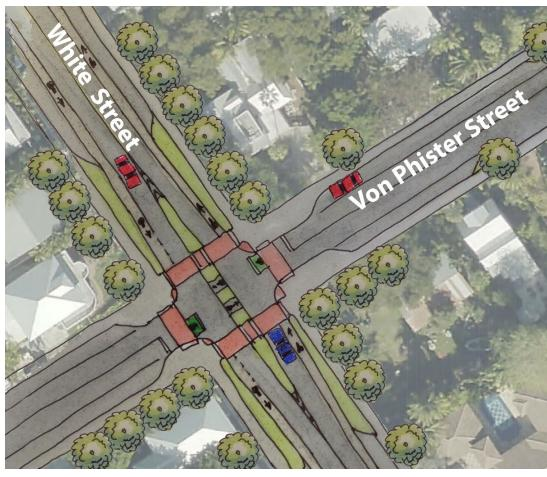
- Intersection treatments for major and minor crossings, including
  - Median refuge island (major crossing)
  - Rapid flash beacons (major crossing)
  - HAWK or half signal (major crossing)
  - Stop signs (minor crossing)
  - Neighborhood traffic circle (minor crossing)
- · Pavement markings and signs
- Street trees and green infrastructure

#### **Design Considerations**

- · Length of segment
- Connections for diverted motor vehicle traffic
- · Available right-of-way
- Presence of parking
- Configuration of connecting intersections
- Good public outreach will help educate users on how to use the street







#### **Bike Boulevard Scenario Location**

Von Phister Street and White Street intersection



#### **5** Off-Street Path Connections

**Off-street path connections** provide a direct route for bicyclists and pedestrians through developed parcels and along roads. Often these areas are public facilities, such as schools, parks or government complexes, but they can also be privately-owned multi-family housing.

Key design elements include the trail width, a path of travel that avoids conflicts with driveways and parking, the interface with sidewalks along the roadway and roadway crossings, and connections to on-road bicycle facilities.

The ultimate design should do the following:

- Create an intuitive user experience
- · Make trails easily accessible via curb cuts and ramps from street
- Let users know where trails go via wayfinding and maps
- Use gateway or trailhead features to make entrances and exits visible from on-street facilities
- Provide continuous, low-stress level of service

#### Where to Use


- A bike route is interrupted by a school, park, or other campus
- Alternate route is a longer distance and would place bicyclists along routes with the risk of conflict with motorists
- Existing pathway is circuitous or unclear
- Opportunity to establish a pathway on public or private property
- Pathway would benefit through and on-campus travel
- There are existing low stress connections at either end, or these connections can be established

#### What to Include

- Separation between bikeway and pedestrian pathway
- Elements similar to a two-way separated bike lane with minimum bikeway of 12-feet and pedestrian pathway of 8-feet
- Gateway signage and features, such as bollards
- Streetscape elements such as lights, benches, and wayfinding
- Bicycle parking for destinations along route

#### **Design Considerations**

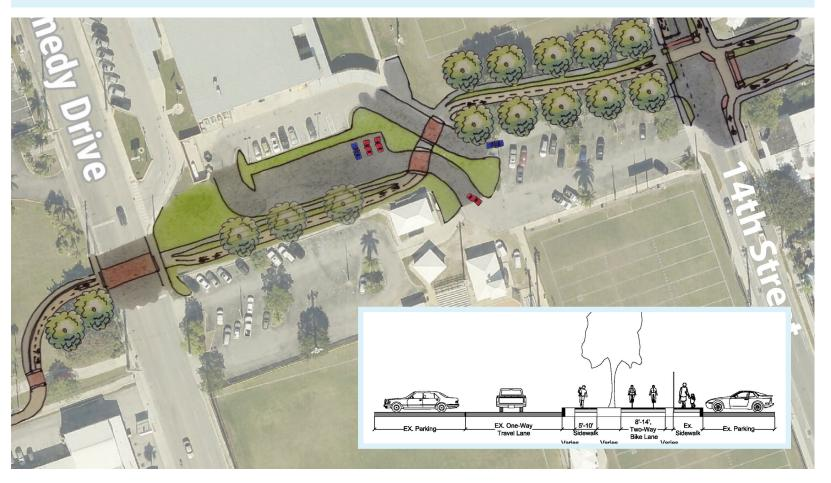
- There is a logical pathway or one already in use
- Ability to realign and re-establish existing facilities, i.e. develop a circulation plan that reflects new trail connection
- Design as multiuse trail if there is insufficient room for separate pedestrian pathway, OR use the following thresholds for a combined trail with <200 pedestrians and bicyclist per hour:
  - Up to 160: Combined with simple marking separation
  - 160-200: Combined with paving materials separation
- Minimum width combined or exclusive is 12-feet; standard is 16-feet



Sidepath with separate uses

#### **Off-Street Path Connection Scenario Location**

Between 14th Street and Seidenberg Avenue through Wickers Sports Complex



Additional detail for this location can be found on page 67.

#### **Other Facilities**

# Shared Lane Markings (or sharrows)

#### How to use:

- · Use when there is no other option
- Center marking on the bicyclists path of travel
- · Can accentuate with green paint
- May need additional striping through intersection

#### Considerations:

- · Allow space to avoid dooring
- Ensure good pavement quality along implied pathway before installing

#### **Potential Pilot Locations:**

- · South Street
- · Front Street



#### **Bike Boxes**

#### How to use:

- Create space for bicyclists to position themselves for left turns
- Recommended on streets with bike lanes and 2 or more travel lanes
- Can accentuate with green paint and additional striping through intersection

#### Considerations:

- Location of stop bar. Stop bars further from the intersection can improve sightlines
- · Impact on crosswalk location
- Signal timing, such a protected left for bicycles and motor vehicles

#### **Potential Pilot Locations:**

1st Street / N Roosevelt Boulevard



# Neighborhood Traffic Circles

#### How to use:

- In low density residential neighborhoods as part of a bicycle boulevard
- For streets with low posted speed limits commonly used by motorists as cut-throughs between two major streets
- At minor and uncontrolled intersections

#### Considerations:

- · Need for striped crosswalks
- Available lane width, especially to accommodate pedestrians who typically walk in the roadway
- Turning radius for larger vehicles (school buses and emergency vehicles)
- Planted center circle for storm water capture

#### **Potential Pilot Locations:**

- Staples Avenue
- · Von Phister Street

#### Fan or Wide Curb Ramps

#### How to use:

- · To create a large shared landing
- At locations with a high pedestrians traffic
- At locations where additional capacity is needed for mobility devices, strollers, luggage, etc.

#### Considerations:

- Likelihood of large vehicles encroaching on the ramp when turning
- · Must be aligned with crosswalks
- Slope of corner and may require a 'curb' between ramp and the sidewalk





#### Resources

#### **National**

- FHWA Achieving Multimodal Networks: Applying Design Flexibility & Reducing Conflicts
- FHWA Incorporating On-Road Bicycle Networks into Resurfacing Project
- FHWA Small Town and Rural Multimodal Networks Guide
- FHWA Memorandum on Bicycle and Pedestrian Facility Design Flexibility
- FHWA Case Studies in Delivering Safe, Comfortable and Connected Pedestrian and Bicycle Networks
- · ITE Protected Bikeways Guide
- NACTO Urban Street Design Guidelines
- NACTO Urban Bikeways Design Guidelines
- · Shared Use Paths
- U.S. Access Board Proposed Pedestrian Facilities in the Public Right-of-Way

#### State and Local

- · Florida DOT Complete Streets
  - Florida Greenbook (Manual of Uniform Minimum Standards for Design, Construction and Maintenance for Streets and Highways) - <a href="http://www.fdot.gov/roadway/FloridaGreenbook/FGB.shtm">http://www.fdot.gov/roadway/FloridaGreenbook/FGB.shtm</a>
  - Design Manual <a href="http://www.fdot.gov/roadway/">http://www.fdot.gov/roadway/</a>
     FDM/2018FDM.shtm
  - Brochure <a href="http://www.flcompletestreets.com/files/CSIHandbookBrochure.pdf">http://www.flcompletestreets.com/files/CSIHandbookBrochure.pdf</a>
- Pompano Beach http:// pompanobeachfl.gov/assets/ docs/pages/planning\_zoning/ PrintFinal\_Complete%20Streets. pdf
- Ft. Lauderdale <a href="http://www.fortlauderdale.gov/home/showdocument?id=3565">http://www.fortlauderdale.gov/home/showdocument?id=3565</a>
- Miami-Dade <a href="http://www.miamidade.gov/neatstreets/">http://www.miamidade.gov/neatstreets/</a>
   library/complete-streets-design-guidelines.pdf

#### **Complete Streets in Fort Lauderdale**

"By adopting a Complete Streets policy, the Fort Lauderdale City Commission has directed their transportation planners and engineers to routinely design and operate the entire right of way to enable safe access for all users, regardless of age, ability, or mode of transportation. This means that every transportation project will make the street network better and safer for drivers, transit users, pedestrians, and bicyclists – making Fort Lauderdale a better place to live."

**Sample project: NE 13th Street.** The public priorities for this project included: on-street parking, pedestrian-scale lighting, bike lanes, wider sidewalks, traffic calming, landscaping, additional marked crosswalks, and improved stormwater management.





# MOVING FORWARD -PROGRAMS AND POLICIES



This chapter describes two types of actions that Key West can take to move bicycle and pedestrian policies and programs forward. The first type, the "big splash" recommendations, focuses on strategic investments to encourage bicycling and walking in Key West, and would really accentuate the other recommendations in the plan. The second type of action is the more routine adoption of policy best practices, including those already adopted based on the recommendations from the Parking and Alternative Transportation Group (see page 62). Both types will help increase the attractiveness of walking and bicycling and improve Key West's standing as a Walk and Bicycle Friendly Community.

#### The 5 Es

Communities that apply for Walk and Bicycle Friendly status are assessed on the 5 Es: Education, Encouragement, Enforcement, Engineering, and Evaluation. The 5 Es represent the combination of infrastructure and non-infrastructure elements needed to enhance the environment for walking and bicycling. Each of the actions in this chapter has a label identifying which categories it belongs to, and more information about the 5 Es can be found on the following page.

#### "Big Splash" Programs

The first actions introduced in this chapter are ambitious and require a high level of investment and effort. They seek to shift the conventional thinking about transportation through conspicuous displays of progress.

#### The 5 Es

Active transportation planning and design is most successful when it touches on each of the 5 Es and includes Equity as a prioritizing factor throughout. The 5 Es are Education, Encouragement, Enforcement, Engineering, and Evaluation. Of these, all but Engineering - the design and construction of improvements to the built environment that improve safety and accessibility for people walking and biking – involve policies and programs.

Education is the array of programs that teach people of all ages how to walk and bike safely.

**Encouragement** programs get people excited about walking and biking, either by providing incentives for developing walking and biking habits or by creating the venue for walking and biking, like hosting a "fun run" or 5k race.

**Enforcement** programs help deter unsafe behaviors by people using all travel modes. In certain contexts, this could be a street team program where volunteers draw attention to inappropriate or unsafe behaviors. In other places, it may mean having law enforcement officers create speed enforcement zones to deter dangerous driving and share information about the rules of the road.

**Evaluation** programs include bicycle and pedestrian count activities, crash analysis, and others that help communities develop a sense of progress around active transportation performance measures. One popular evaluation method is conducting pedestrian and bicycle counts before and after a new active transportation facility is installed to measure the effects on local mobility and help make the case for additional investments.

Using an **Equity** lens when making decisions about active transportation programs helps improve access to safe walking and biking opportunities for traditionally underserved communities. It means developing programs that specifically reach out to and include voices that tend to be missing from the planning discourse and responding to their needs.

#### ACTION: Establish a multi-modal transfer center at the airport and on Stock Island.

Engineering / Encouragement

Based on a survey completed by Center for Urban Transportation Research (University of South Florida) and the City of Key West, 49% of visitors primarily walked during their visit, while 11.9% primarily used a rental car. A prior study found that 82% of visitors to Key West arrived with a vehicle. Rental cars are easy to get at the airport. Visitors who are interested in renting a bike, scooter, or golf cart must first exit the airport.

A multi-modal transfer center would allow visitors to use their preferred mobility option upon arrival. For those renting bikes, the rental fee would include the cost of vendors transporting luggage.

Considerations for establishing such a center include:

- · Determining if it is an allowable uses of airport property.
- Developing a process to determine who runs the bicycle rental venues, especially given the number of rental companies in town. One option is to model bicycle and scooter rentals on the rental car model, with counters for the various bicycle rental providers.
- Transporting luggage back and forth.
- Updating the airport circulation plan and expand pedestrian and bicyclise networks.
- Establishing bicycle connections from the airport to the bicycle network, including safe roadway crossings and wayfinding.



The starting point for many visitors to Key West

#### Similar examples:

Several years ago, a bicycle rental company promoted bike rentals with a compelling diorama at the Manchester, NH airport.

Some cities have bicycle stations that include rentals and repairs. Chicago's McDonald's Cycling Center (also known as Bike and Park, is located in Millennium Park, in the C Loop area. Washington, D.C. and San Francisco established bike stations at train stations. Portland, OR has a bicycle valet and rental station connecting to the Oregon Health Sciences University campus via their Aerial Tram.



Bike station at Washington DC's Union Station



Bicycle display at the Manchester, NH airport

#### **ACTION:** Demonstrate innovative street design through tactical urbanism pilot projects.



#### **Solution** / Encouagement / Engineering

Cities are constantly changing. Large scale urban transformations, such as museums, parks, and stadiums are high profile projects that typically generate attractive returns. However, such projects require a substantial investment of time and a considerable reserve of social and financial capital. Additionally, the long-term economic or social benefit of these projects is not always guaranteed.

This is why cities around the world are embracing the incremental approach and grassroots energy of "tactical urbanism" to implement street safety and neighborhood improvement projects. Tactical urbanism is a term used to describe a collection of low-cost, temporary changes to the built environment intended to improve local neighborhoods and public places. From plazas and parklets to open streets events and piloting complete streets designs, these initiatives are a



deliberate, phased approach to instigating change in the public realm. Tactical urbanism efforts can occur through formalized strategies, such as New York's Pavement to Plazas program or through small-scale projects that are rapidly implemented such as with San Francisco MTA's commitment to complete at least 24 traffic safety improvements within 24 months of adopting the Vision Zero framework. At the same time, tactical urbanism may occur through unsanctioned community efforts such as guerrilla crosswalks or bump-outs created overnight by frustrated residents or activists.

Taking a more formal approach would allow the city to test new concepts before making major political and economic commitments. The City already hosts many events that require street closures and turn Duval Street into a temporary pedestrian mall - a tactical urbanism event would complement these activities and serve to promote community change.



#### ACTION: Develop multi-modal wayfinding for Key West and Stock Island.

#### >>> Education / Encouragement

Wayfinding encompasses all the ways in which people orient themselves in physical space and navigate from place to place. It connects people to the places they want to go, while making them aware of places along the way. Wayfinding exists in many forms, including directional signage, mile markers, trail heads, informational signs, map kiosks, and pavement markings to reinforce signage.

An effective wayfinding system is based on the psychology of the traveler and uses the four Cs in its implementation: Continuous, Consistent, Clear, and Conspicuous.

- Continuous should take the traveler to the destination with 'confirming signs' placed frequently enough that the traveler knows s/he is headed correctly.
- Consistent information on the signs should be presented in the same order and with the same vocabulary.
- Clear the information should be easy to read and understand. Clear wayfinding signage limits the number of destinations and directional indicators on each sign.
- Conspicuous wayfinding signs should be easy to find. This means size and placement are important.

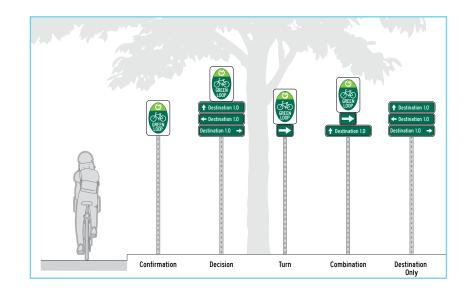
Wayfinding enhances the value of a bicycle or pedestrian network by helping people identify and follow desirable routes between destinations. Wayfinding can help overcome a barrier to entry for new or infrequent bicyclists, promote active travel, and provide additional information about travel time, relative distances, and connectivity.

Wayfinding can be used on shared-use paths or trails and along on-road bicycle facilities to support existing infrastructure. While wayfinding should not be considered a substitution for bicycle and pedestrian facilities, it is a cost-effective way to supplement bicycle and pedestrian networks by identifying routes and bringing attention to existing infrastructure. Wayfinding can also be used to support placemaking and create a sense of community and connectivity.

Simplicity is critical when designing a wayfinding sign. The most important information to include are destinations and directional arrows – left, right, through, or a combination. Adding mileage (to the nearest tenth of a mile) is the next most important piece of information on the sign, as it gives the user a sense of how far they need to travel.

Wayfinding can direct users to many different types of destinations, including:

- · on-street bikeways
- · commercial centers
- hospitals
- · parks and trails
- public transit stations
- · schools and universities



#### ACTION: Increase the quantity and quality of bicycle parking.

#### >>> Engineering / Encouragement

Bicycle parking and other end-of-trip facilities are essential elements in a bicycle transportation network. For example, people need to know that there will be a safe place to lock their bicycle at the end of their trip. The type of short-term and long-term bike parking also affects the placement.

#### **Bike Racks**

Bike racks come in many shapes and configurations. Regardless of the manufacturer or design, the best types of bike racks are those that perform well in several areas:

- Support the bicycle at two points above its center of gravity.
- · Are intuitive for first-time users.
- Accommodate high security U-shaped bike locks.
- Accommodate bicycles and attachments of a variety of shapes and sizes.
- · Lack protruding elements or sharp edges.

- Do not bend wheels or damage other bicycle parts.
- Do not require the user lift the bicycle off the ground (however, two-tiered bike racks are one way to increase the number of parking spots within a smaller footprint).

#### **Bike Parking Locations**

Bike parking should be located anywhere it will be used without affecting other uses or ADA compliance. As the demand for bicycle parking increases, the need to identify bicycle parking space also increases.

Variations in each type of parking are shown in the diagram below from the San Francisco MTA Bicycle Parking Guidelines. (A third category is temporary event parking.) Short-term parking should be provided near building entrances and close to bikeways. Bike corrals (groups of racks) may be provided in on-street parking spaces instead of car parking, or on curb extensions. Long-term parking should be in well-lit and visible locations close to the

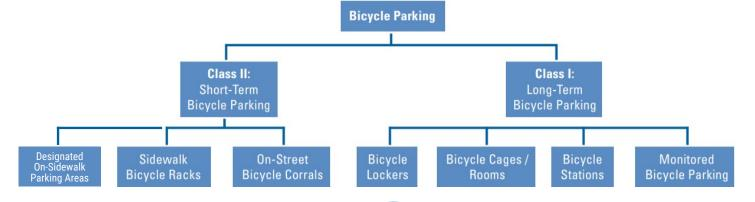
ground floor of a building (e.g., within one story of ground level).

#### **Bike Parking Quantities**

There should be enough bike racks or lockers to satisfy demand so bicycles are not parking where they should not. Guidelines for determining the number of parking spaces by development type generally are:

- For schools based on enrollment and staffing
- For residential developments based on number of units
- For retail or mixed use based on square feet
- For transit stations based on ridership and mode share targets.

For more guidance on bicycle parking best practices, see the Association of Pedestrian and Bicycle Professional's *Bicycle Parking Guidelines*, *2nd Edition* (2010) at <a href="https://www.apbp.org/page/publications.">https://www.apbp.org/page/publications.</a>



#### **ACTION:** Rethink the future of parking spaces.

#### >>> Engineering / Encouragement

As communities work to gain walkability and bikeability, and build-in sustainability to their infrastructure, parking for motor vehicles often becomes a sticking point. Cities everywhere are grappling with questions about where parking is located, how much it costs, and how these and other factors such as ride hailing services and changing demographics will affect parking demand. While no one can predict the future, many cities are already taking a proactive approach to reducing the demand for parking. Doing so not only frees up space within the public right-of-way for wider sidewalks and bicycle facilities, but can also help shift travel to other modes, reducing green house gas emissions and improving public health.

In addition to the best practices below, see the recommendations from the Parking and Alternative Transportation Group on page 62.

# Best Practices for Managing Existing Parking

#### **Smart Meters**

Smart meters provide more convenience for users, more flexibility for pricing, and the ability to collect parking data.

Compared to single space meters, multi-space meters reduce clutter on the street.

#### **Variable Pricing**

Variable pricing requires rates to be raised when spaces are difficult to find, for example along commercial corridors or during peak hours, and lowered when demand is low, such as in neighborhood business districts at off-peak hours or downtown during weekends. Variable pricing can also be used during special events to encourage people to take transit, walk, or bicycle.

Variable pricing should be considered when onstreet parking rates are substantially lower than garage or off-street parking rates in the area to reduce the incentive for drivers to circulate and find the best deal.

Pricing parking according to location and time of day can create unintended spillover into adjacent neighborhoods or districts if not implemented and managed properly. Parking policies may require coordination amongst adjacent districts to ensure community concerns of overflow parking are addressed.

#### **Repurposing Existing Parking**

One motor vehicle parking space can provide about 10 to 14 bicycle parking spaces and four to five motorcycle or scooter spaces, resulting in a more inclusive use of the space. When combined with online access, these alternative modes of travel can have the personalization, flexibility, and convenience of car-ownership; and the cost-efficiency, environmental awareness, and health benefits of public transportation.

# Strategies to Reduce Demand for Parking

- Zoning changes that allow for more shared parking
- · Parking cash out programs
- Providing free or discounted transit passes
- Priority parking for carpools or vanpools
- Provision of bike parking and amenities such as lockers and showers
- · Car sharing programs (e.g. Zipcar)
- Shuttle services from nearby transit stations or satellite parking lots
- Ride-matching services that help people identify potential carpool or vanpool partners
- Guaranteed ride home services that allow employees who don't bring a car to work to get a free ride home (usually via taxi) if they need to stay late, or if they need to leave unexpectedly in the middle of the day
- Charge for on-street parking in downtown or other busy areas, or increase the cost of parking to reflect the demand for parking (see charging for parking).
- Charge for student parking at high schools, especially if there is a fee for riding the bus.

Strategies on this page from the <u>City of Boston's</u>
<u>Complete Streets Design Guidelines</u> and the
<u>Metropolitan Area Planning Council.</u>

#### **Policy Best Practices**

Not all programmatic changes need to be large to be transformative. The following policy best practices and informal programs can also have a marked difference for those walking and bicycling.

# Bicycle and pedestrian routes through construction

>>> Engineering / Enforcement / Equity

Roadway and land development construction can affect normal traffic patterns by removing or reducing the width of sidewalks, bikeways, and motor vehicle travel lanes. In some cases, a priority placed on maintaining motor vehicle travel lanes comes at the expenses of sidewalks and bikeways. This can result in bicyclists traveling in motor vehicle lanes and pedestrians forced to make extra crossing to travel around a closed sidewalk. Florida law requires bicycle and pedestrian pathways be maintained in construction zones.

Local enforcement is needed to ensure that the accommodations occur from the beginning of



Bicycle boulevard in Vancouver, BC

the project and each day of the project. A clearer policy regarding maintaining bicycle and pedestrian pathways through work zones may be helpful. For example, Nashville, TN requires contractors to submit a traffic management plan that includes bicyclists and pedestrians for projects of less than 20 days and 20+ days. Key elements of the policy are: project length; adopted guidelines; compliance with ADA; approval process.

#### Other local government examples:

**Seattle, WA** provides regulations and guidance on work in the public right-of-way and its impact on pedestrians and bicyclists. Their Traffic Control Manual includes a chapter on pedestrian access during construction. Further, the City offers an online base map and GIS layers for developing a traffic control plan for construction projects.



Pedestrian route adjacent to construction

#### **Pedestrian Network Policies**

Engineering / Equity

Current design guidance provides information on how to build the pedestrian network, but a set of pedestrian network policies will help the city know what, when, and where to make those investments.

The policies should be grounded in the four principles below:

- Build safe, direct pathways,
- 2. Make sure the network is coherent, continuous and connected,
- 3. Allocate space to meet ADA requirements,
- 4. Build it to be used, maintain it so it is used.



Temporary curb ramp along pedestrian detour

Resulting policies may cover:

- Sidewalk standards for areas with high pedestrian volumes, especially to allocate more space for pedestrians from the right-of-way.
- Curb extensions on streets with on-street parking to better define on-street parking, reduce crossing distances, and make pedestrian more visible to motorists.
- Maximum distance between pedestrian crossings to encourage pedestrians to cross at designated locations.
- Mid-block crossing decision process and criteria.

#### **Public Awareness Campaigns**



The League of American Bicyclists looks for the following educational activites when reviewing Bicycle Friendly Community Applications. As the City pursues Silver Level Certification it should consider:

- Public awareness campaigns using Public Service Announcements and other media to make both motorists and cyclists aware of their rights and responsibilities.
- Motorist education program for professional drivers.
- Regular opportunities for adults to develop their bicycling skills, including riding in traffic.
- Bicycle education opportunities for children and youth outside of school through bike rodeos, youth recreation programs, helmet fit seminars or a Safety Town program.

#### **Fix-it Stations**



These way-side self-serve repair stations can help avoid a cycling trip mishap by offering air and tools.

While some people travel with tools for simple repairs, others do not, especially tourists or those using rental bicycles. Communities such as Cambridge, MA include information about Fix-it stations in their Bicycle Master Plans. Key West can take the lead on establishing guidelines for placement of Fix-it stations and develop partnership agreements with care-takers of nearby establishments.

A set of Fix-it stations placed at regular intervals are a popular way to encourage people to bike rather than drive. Recommended Fix-it station locations include along bikeways and trails, adjacent to bike parking, and near apartments, condominiums and hotels, and at bike shops and gas stations. Several bike rack manufacturers provide Fix-it stations.



#### **Bike Month**



The City of Key West has run a successful week-long Green Commute Challenge, involving 10-15 of the island's largest employers. Every employee has a chance to score points for their team, based on how green their commute is to and from work. To build on this, there are many other nationwide bike events that can involve smaller businesses as well.

Bike to Work Day and Bike Month are annual campaigns, usually held in May, to encourage people to bicycle to work and for other trips. These campaigns often include highly publicized rides, stations with information about bicycle commuting, and giveaways. Bike Month often involves the participation of local elected officials and other community leaders to generate publicity and show support for traveling by bicycling. Given the high number of visitors to Key West, the city should consider hosting a bicycle race during Bike Month to build momentum and enthusiasm for bicycling.



#### **Pedestrian and Bicycle Counts**



A growing number of cities, counties, and states conduct bicycle and pedestrian counts to track ridership, usage of facilities, and other purposes such as determining which facilities are most appropriate based on existing volumes. FDOT has recently begun a Statewide Non-Motorized Traffic Monitoring Program, and is installing counters throughout the state. The City should establish and maintain a good relationship with the program to increase installation of counters and investment from the state level.

Typically, counting programs include permanent counters and short-term, manual counting. Permanent counting refers to a count technology that is used to collect data 24 hours per day, such as a loop counter, video, or thermal imaging. Additionally, many cities conduct periodic short-term, manual counts, typically using volunteers or staff to collect data. We recommend that Key West begin a manual short-term counting program, and work with FDOT to install a permanent counter in a visible, highuse location, such as along a trail.



#### Recommendations from the Parking and Alternative Transportation Group

As described in Chapter 3, the city commission appointed the Parking and Alternative Transportation Group to formulate recommendations to alleviate congestion, encourage public transportation, reduce reliance on personal vehicle use and improve parking availability. Many of the group's multimodal recommendations will help make Key West a safer, more comfortable place to walk and bike. The city commission has already acted on many of the suggestions including important actions that support this plan:

Highlight of short-term recommendations already passed:

- Increased parking fines for parking violations from \$20 to \$35.
- Hire a multimodal transportation coordinator (complete the current recruitment effort).
- · Increase residential parking numbers per block.
- Increase parking fees with 50% of the new revenue going to the Alternative Transportation Fund and 50% to the General Fund
- Speed limits reduced to 20 MPH on all streets within the city limits with certain exceptions
- Continued emphasis on Alternative Transportation by re-establishing a working group to monitor progress

Highlight of long-term recommendations being considered:

- Bicycle parking and racks increase annual funding to replace/maintain and increase the number
  of bike racks
- Parking Capacity relocating parking to make more room for bike lanes
- · Car Share support the sharing economy
- Special Event Transportation Planning approve the new special events application
- · Overhaul Transit System frequent, simple service along main corridors of the city

For more information on the Group's recommendations, please visit https://drive.google.com/file/d/140UvZU6-imrLCbHCANwzCT3TMXT2-dNy/view.

# 8 BUILDING THE NETWORK - IMPLEMENTATION



This chapter identifies the projects, procedures and funding mechanisms needed to implement the recommendations set forth in the previous chapters. The implementation of this plan is a longterm investment in maintaining and expanding the use of active transportation in Key West.

As the city implements the plan, it needs to to consider available resources, concurrent construction projects and planning efforts, and public support. As changes may not be visible right away, it is important that this chapter be revisited regularly and adapted over time in response to changing conditions.

This chapter includes the following sections to help guide the implementation process:

- Implementation Packages
- Maintenance
- Funding
- · Phased Action Items
- · Evaluating Performance

# Implementation Packages

The network maps in Chapter 6 show the recommended bikeway types on many of the roads in Key West. The networks on these maps are comprised of numerous individual projects. The term "project" may refer to an entire corridor, a block or short segment, or a single intersection. Multiple factors influence how and when projects are constructed, including available funding and other planned changes to the physical environment.

The quickest and easiest projects to implement from this plan are the recommended Short-Term facilities on streets already listed in the City's Repaying Plan. The next projects to be implemented would coincide with the City's current Capital Improvement Progam (CIP) as shown on page 79. When other funding is available, projects should be advanced strategically based on their potential to acheive the goals of this plan.

The following pages present a series of Connectors and Loops, which form the core of the recommended bike network. Each Connector and Loop is a package of projects that when combined connect popular destinations and facilitate comfortable and efficient travel by bicycle. To fully realize the connectivity benefits, each Connector and Loop should be implemented in its entirety to the extent possible. The summaries presented here can help the City decide which routes to focus on first.

Each package has a distinct name that identifies the route and is presented like the Airport Connector on the next page. A map of the route showing the facility types in the Vision Network is accompanied by a summary of route characteristics and table of recommendations for each of the study intersections along the route (a map of all the study intersections can be found on page 37). The matrix at the bottom compares the package to existing conditions with regards to connectivity, comfort, changes to the on-street parking supply, cost, and level of effort required for implementation.

↔ No change or neutral↑ Increase or high↓ Decrease or low

#### Map Legend



#### **Cost Estimate Disclaimer**

Construction cost estimates were developed for the recommendations by identifying pay items and establishing rough quantities. Unit costs are based on historical cost data from FDOT, other state departments of transportation, and other sources and adjusted for inflation at an annual rate of 3%. The costs are intended to be general and used for planning purposes only.

**Airport Connector Crosstown Connector Marina Connector Smathers Beach Connector White Street Connector Duval Loop Old Town Loop New Town Loop Sunrise Loop Island Loop** 

## Airport Connector



#### Length

• 0.3 miles

#### **Facility Types**

- Short-Term Signed Route,
- Vision Bike Lane, Trail

#### Implementation **Actions**

- · Add bike lane
- Construct new trail

#### **Cost Estimate**

• \$810,900

- Key West International Airport
- Sea Side
- Hotels

Connectivity	Comfort	On-Street Parking	Cost	Level of Effort
<b>↑</b>	<b>↑</b>	$\leftrightarrow$	1	<b>↑</b>



MAP ID	INTERSECTION	INTERSECTION RECOMMENDATIONS
27	Government Rd/Flagler Ave	Install pedesrtian refuge (at least 6 ft width) using existing median, Install/upgrade crosswalks, Install curb ramps

#### **Crosstown Connector**



#### Length

• 3.5 miles

#### **Facility Types**

- Short-Term Bike Lane, Signed Route
- Vision Bike Boulevard, Bike Lane, People Priority Street, Trail

# Implementation Actions

- · Create off-street parking
- Traffic calming
- · Construct new trail

#### **Cost Estimate**

• \$1,496,500

- · Key West Housing Authority
- Monroe County School District
- FDOT





MAP ID	INTERSECTION	INTERSECTION RECOMMENDATIONS
22	First St/Staples Ave	Install curb ramps, Install curb extensions, Install high visibility crosswalk
25	5th St/Staples Ave	Install crosswalks, Install curb ramps, Install curb extensions to address sight distance issues
35	14th St/Duck Ave	Install pedestrian signals and pedestrian actuators, Install high visibility crosswalk
36	16th St/Duck Ave	Add wayfinding

#### **Design Concept**

A critical segment of the Crosstown Connector is the route through the Wickers Sports Complex, connecting the bike lanes on Duck Avenue to the bike boulevard on Staples Avenue.

Currently, bicyclists must navigate through offset intersections and parking lots to make the connection. The scenario used in the Complete Streets Resource Guide for the multi-use trail was the Wickers Sports Complex. A formal trail through the complex is a high priority project so the conceptual design presented in the Complete Streets Resource Guide was taken to the next level of design here.

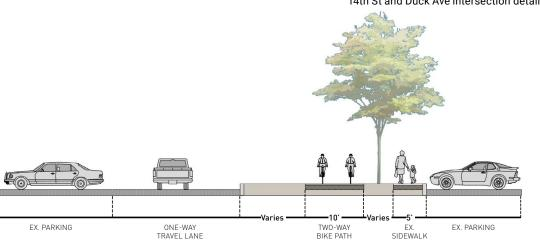
#### **Design Recommendations:**

- Build 10-foot wide trail through the Wickers Sports Complex parking lot.
- · Install 6-foot wide sidewalk adjacent to the trail.
- Provide a minimum 2-foot paved or planted buffer between the proposed sidewalk and trail through the Wickers Sports Complex parking lot.
- Install 15-foot wide crossings at Kennedy Drive, 14th Street, and Duck Avenue with stamped asphalt to accommodate the trail and sidewalk.
- Connect existing planting islands in the Wickers Sports Complex parking lot to create a more predictable traffic pattern and provide a refuge for crossing pedestrians and bicyclists.
- Use refuge islands, curb extensions, stamped asphalt crossings, and bike boxes to create more predictable traffic patterns and shorten pedestrian and bicyclist crossing distances.

#### **Cost Estimate**

• \$829,884





# Marina Connector 🐧

#### Length

• 1.5 miles

#### **Facility Types**

- Short-Term -Signed Route, Bike Lanes
- Vision Separated Bike Lanes

#### **Implementation Actions**

- · Consolidate parking on one side
- · New pavement markings
- Widen roadway

#### **On-Street** Level of Connectivity Comfort Cost **Effort Parking** $\downarrow$ $\leftrightarrow$ 1 1 $\leftrightarrow$

#### **Cost Estimate**

• \$1,538,100

- Monroe County
- FDOT

Foy Ret Topical Forms 8 Betwie of Goden  05555	30.0mm	Section 1		Sund Other Chest	
	000000000000000000000000000000000000000				
Trail Separated Bike Lane Bike Lane Advisory Bike Lane People Priority Street Bike Boulevard Sharrow/Signed Rout	1		Safe Safe Safe Safe Safe Safe Safe Safe		

MAP ID	INTERSECTION	INTERSECTION RECOMMENDATIONS
44	MacDonald Ave/Overseas Hwy	Modify pedestrian signal, Install pedestrian refuge (at least 6 ft. width)
47	1st St/Maloney Ave	Install protected intersection, Install curb ramps, Install curb extensions, Install high visibility crosswalks

# Smathers Beach Connector 2



#### Length

• 1.1 miles

#### **Facility Types**

• Short-Term -Signed Route, Trail

• Vision - Bike Boulevard, Bike Lanes, Trail

#### Implementation **Actions**

- · Construct new trail
- · New pavement markings
- Widen roadway

#### **Cost Estimate**

• \$629,600

- Monroe County
- FDEP
- FDOT

Connectivity	Comfort	On-Street Parking	Cost	Level of Effort
<b>↑</b>	<b>↑</b>	$\leftrightarrow$	<b>↑</b>	<b>↑</b>



MAP ID	INTERSECTION	INTERSECTION RECOMMENDATIONS
26	7th St/N Roosevelt Blvd	Install pedestrian refuge (at least 6 ft. width) Install Rapid Flashing Beacon
27	Government Rd/Flagler Ave	Install pedesrtian refuge (at least 6 ft width) using existing median, Install/upgrade crosswalks, Install curb ramps
28	New Trail/ S Roosevelt Blvd	Install crosswalks, Install curb ramps, Install Rapid Flashing Beacon

### White Street Connector III



#### Length

• 1.2 miles

#### **Facility Types**

- · Short-Term -Signed Route, Bike Lane
- Vision Bike Lane, Separated Bike Lane

#### Implementation **Actions**

- · Create off-street parking
- New pavement markings

#### **Cost Estimate**

• \$722,000

- Monroe County
- FDOT

Connectivity	Comfort	On-Street Parking	Cost	Level of Effort
$\leftrightarrow$	1	$\downarrow$	1	1



MAP ID	INTERSECTION	INTERSECTION RECOMMENDATIONS
15	White St/Eaton St	Install protected intersection, Reconstruct curb ramps, Install curb extensions, Install high visibility crosswalk
16	White St/Southard St	Install pedestrian signal
17	White St/Truman St	Install high visibility crosswalk, Reconstruct curb ramps
18	White St/United St	Install curb ramps Install pedestrian signals and actuators
19	White St/Flagler Ave	Install curb extensions, Install high visibility crosswalk, Install pedestrian signal, Install protected intersection

# Duval Loop



#### Length

• 2.1 miles

#### **Facility Types**

- · Short-Term -Signed Route, Bike Lane, People Priority Street
- Vision Separated Bike Lane, Bike Lane, People **Priority Street**

#### **Implementation Actions**

- Create off-street parking
- New one-way traffic pattern
- New pavement markings

#### **Cost Estimate**

\$2,553,500

- Monroe County
- FDOT

Connectivity	Comfort	On-Street Parking	Cost	Level of Effort
$\leftrightarrow$	<b>↑</b>	$\downarrow$	1	<b>↑</b>



MAP ID	INTERSECTION	INTERSECTION RECOMMENDATIONS
1	Simonton St/Southard St	Repair/replace crosswalk, Install pedestrian signal
2	Whitehead St/Truman St	Install curb extensions
4	Duval St/Caroline	Install curb ramps, Repair crosswalks, Install pedestrian signals
8	Simonton St/Caroline St	Repair/replace crosswalk, Install pedestrian signals, Install curb extensions
9	Simonton St/Fleming St	Repair/replace crosswalk
10	Simonton St/Southard St	Repair/replace crosswalk, Install pedestrian signal
11	Simonton St/Truman St	Upgrade curb ramps, Upgrade crosswalks

# Old Town Loop

#### Length

• 2.9 miles

#### **Facility Types**

- Short-Term -Advisory Bike Lane, Signed Route, Bike Lane, People Priority Street
- Vision Separated Bike Lane, Bike Lane, People Priority Street

#### **Implementation Actions**

- · Create off-street parking
- · New one-way traffic pattern
- New pavement markings

#### **Cost Estimate**

• \$2,187,600

- Monroe County
- FDOT

Connectivity Comfor	Comfort	On-Street Parking	Cost	Level of Effort	
$\leftrightarrow$	<b>↑</b>	$\downarrow$	<b>↑</b>	<b>↑</b>	

MAP ID	INTERSECTION	INTERSECTION RECOMMENDATIONS
1	Whitehead St/Southard St	Install curb ramps, Install high visibility crosswalk
2	Whitehead St/Truman St	Install curb extensions
4	Duval St/Caroline St	Install curb ramps, Repair crosswalks, Install pedestrian signals
8	Simonton St/Caroline St	Repair/replace crosswalk, Install pedestrian signals, Install curb extensions



MAP ID	INTERSECTION	INTERSECTION RECOMMENDATIONS
14	Grinnell St/Caroline St	Eliminate slip lane and expand plaza on north side of intersection
15	White St/Eaton St	Install protected intersection, Reconstruct curb ramps, Install curb extensions, Install high visibility crosswalk
16	White St/Southard St	Install pedestrian signal
18	White St/United St	Install curb ramps Install pedestrian signals and actuators

#### New Town Loop

#### Length

• 2.3 miles

#### **Facility Types**

- Short-Term -Advisory Bike Lane, Signed Route, Bike Lane
- Vision Separated Bike Lane, Bike Lane

# Implementation Actions

• Consolidate parking on one side

- · New pavement markings
- · Traffic Calming

#### **Cost Estimate**

· \$1,013,200

- Hotels
- Key West Housing Authority
- Monroe County
- FDOT



Connectivity	Comfort	On-Street Parking	Cost	Level of Effort	
$\leftrightarrow$	<b>↑</b>	$\leftrightarrow$	1	$\leftrightarrow$	

MAP ID	INTERSECTION	INTERSECTION RECOMMENDATIONS
34	14th St/Northside Dr	Install/replace curb ramps, Install pedestrian signals and pedestrian acuators
35	14th St/Duck Ave	Install pedestrian signals and pedestrian actuators, Install high visibility crosswalk
36	16th St/Duck Ave	Add wayfinding
37	17th St/N Roosevelt Blvd	Install pedestrian refuge (at least 6 ft. width) Install Rapid Flashing Beacon

## Sunrise Loop



#### Length

• 6 miles

#### **Facility Types**

- **Short-Term** -Signed Route, Trail, Bike Lanel
- Vision Separated Bike Lane, Trail

#### **Implementation Actions**

• Repurpose travel lanes

- New pavement markings
- Widen trail

#### **Cost Estimate**

• \$4,298,200

- Monroe County
- FDOT

Connectivity	Comfort	On-Street Parking	Cost	Level of Effort
1	1	$\leftrightarrow$	1	<b>↑</b>

MAP ID	INTERSECTION	INTERSECTION RECOMMENDATIONS
21	First St/N Roosevelt Blvd	Install protected intersection, Add Leading Pedestrian Interval
22	First St/Staples Ave	Install curb ramps, Install curb extensions, Install high visibility crosswalk
23	Bertha St/Atlantic Blvd	Install crosswalks, Install curb ramps, Install protected intersection on west side
24	5th St/N Roosevelt Blvd	Reduce turning radii (to create more waiting space at corner), Replace / upgrade pedestrian actuators, Install pedestrian refuge (at least 6 ft. width)
26	7th St/N Roosevelt Blvd	Install pedestrian refuge (at least 6 ft. width) Install Rapid Flashing Beacon
28	S Roosevelt Blvd	Install crosswalks, Install curb ramps, Install Rapid Flashing Beacon
29	Gulfview Dr/N Roosevelt Blvd	Reconstruct driveway with level sidewalk Provide one car length of space between level crossing and N Roosevelt Blvd
31	N Roosevelt Boulevard	Corridor-wide access management study
32	Kennedy Dr/N Roosevelt Blvd	Install protected intersection, Add Leading Pedestrian Interval
33	14th St/N Roosevelt Blvd	Install high visibility crosswalk
37	W College Rd/Overseas Hwy	Install curb ramps, Reduce turning radii (to create more waiting space at corner), Install high visibility crosswalk, Install pedestrian refuge (at least 6 ft. width)
38	Roosevelt Blvd/Overseas Hwy	Install crosswalk and curb ramps at southern approach
39	S Roosevelt Blvd/Duck Ave	Install Rapid Flashing Beacon, Install crosswalks, Install/replace curb ramps
40	S Roosevelt Blvd/Flagler Ave	Install crosswalks, Install curb ramps, Install curb extensions to solve sight distance issue at SW corner Add recessed left turn lane
41	S Roosevelt Blvd/Seaside Dr	Install high visibility crosswalk, Install pedestrian refuge (at least 6 ft. width)

# Island Loop T

#### Length

• 9.5 miles

#### **Facility Types**

- Short-Term -Signed Route, Trail, Bike Lane
- Vision Trail, Bike Lane, Bike Boulevard, Advisory Bike Lane, Bike Lane, Separated Bike Lane, People Priority Street

#### **Implementation Actions**

- · Create off-street parking
- · New pavement markings
- · Intersection redesign
- Widen trail

#### **Cost Estimate**

• \$9,739,800

#### **Partners**

- · Monroe County
- FDOT

Connectivity	Comfort	On-Street Parking	Cost	Level of Effort
1	<b>↑</b>	$\downarrow$	<b>↑</b>	<b>↑</b>

MAP ID	INTERSECTION	INTERSECTION RECOMMENDATIONS
20	Eisenhower Dr/Palm Ave	Reduce turning radii Install high visibility crosswalk
21	First St/N Roosevelt Blvd	Install protected intersection, Add Leading Pedestrian Interval
23	Bertha St/Atlantic Blvd	Install crosswalks, Install curb ramps, Install protected intersection on west side
42	W College Rd/Overseas Hwy	Install curb ramps, Reduce turning radii (to create more waiting space at corner), Install high visibility crosswalk, Install pedestrian refuge (at least 6 ft. width)

The majority of critical intersections on the Island Loop are also part of the Sunrise Loop, and are detailed on the previous page.



MAP ID	INTERSECTION	INTERSECTION RECOMMENDATIONS
43	Cross St/Overseas Hwy	Reduce turning radii (to create more waiting space at corner), Install high visibility crosswalk, Install pedestrian refuge (at least 6 ft. width)
44	MacDonald Ave/Overseas Hwy	Reduce turning radii (to create more waiting space at corner), Install high visibility crosswalk, Install pedestrian refuge (at least 6 ft. width)
45	5th St/5th Ave	Install curb ramps, Repair/replace crosswalk
46	E College Rd/Overseas Hwy	Install curb ramps, Reduce turning radii (to create more waiting space at corner), Install pedestrian signals and actuators, Install high visibility crosswalk
47	4th Ave/Maloney Ave	Install protected intersection, Install curb ramps, Install curb extensions, Install high visibility crosswalks



#### **Maintenance**

The long-term performance of the bicycle and pedestrian networks depends on both the construction of new facilities and an investment in continued maintenance. Maintaining bicycle and pedestrian facilities is critical to ensuring those facilities are accessible, safe, and functional. This section provides guidance on maintenance for bicycle and pedestrian facilities, including sidewalks, crosswalks, curb ramps, shared use paths, and bike lanes.

#### **Planning for Maintenance**

Creating a strong maintenance program begins in the design phase. The Public Works Department or other responsible agency should be party to discussions about the placement of infrastructure and its design, as well as maintenance investment decisions. Maintenance staff should help identify typical maintenance issues, such as areas with poor drainage or frequent public complaints. They may have suggestions for design elements that



can mitigate these issues or facilitate maintenance activities, and can provide estimates for ongoing maintenance costs for existing and proposed facilities.

#### **Pavement Preservation and Repair**

All types of bikeways and walkways will become damaged, worn, lifted, or cracked over time, and pavement preservation methods and repairs can help increase the lifespan of those facilities and delay the need for resurfacing or reconstruction. Many repairs will have an immediate beneficial impact on the safety of pedestrians and bicyclists by reducing hazards.

Sidewalks are the most common pedestrian facility and need on-going maintenance attention. Ignoring repairs will often result in tripping hazards for pedestrians. Short-term repair measures for concrete sidewalks include patching, grinding (or horizontal cutting), and wedges to temporarily deal with uneven sidewalk blocks. Mudjacking, or pumping dirt or filler below sunken sidewalk slabs, is also used to lift the pavement back to its



original position. Grinding and horizontal cutting methods are becoming more common and used when upheaved sidewalk pieces are showing minor vertical displacements.

Maintenance measures for on-road bikeways are similar to those needed for roadway maintenance. These measures include patching, micro surfacing, crack sealing, and seal coating. On shared-use paths, it is especially important to cut back intrusive tree roots and install root barriers or root trenches where appropriate to prevent surface breakup.

Additional guidance on standards for maintaining bicycle and pedestrian infrastructure can be found in the Florida Department of Transportation Manual of Minimum Standards for Design, Construction and Maintenance for Streets and Highways (commonly known as the Florida Green Book) <a href="https://www.fdot.gov/roadway/floridagreenbook/fgb.shtm">https://www.fdot.gov/roadway/floridagreenbook/fgb.shtm</a>.

#### Did you know?

Residents and visitors can report travel concerns through the City of Key West's <u>smartphone app</u>.

# Removing Overhanging Vegetation and Debris

As a preventative measure, cut back vegetation to prevent encroachment and increase visibility. Pedestrians and bicyclists should be visible to approaching motorists and not hidden by overgrown shrubs or low-hanging branches, which can also obscure signs. The City should enforce local ordinances requiring adjacent landowners to control vegetation, and allow road authorities to control vegetation that originates from private property.

Keeping on-road bikeway facilities free of debris is critical to maintain their functionality and protect the safety of bicyclists. On-road bikeways without vertical separation can be swept using standard street-sweeping methods. In general, separated bike lane widths of 8-feet or more will accommodate smaller street sweepers. If the Public Works Department does not have equipment that can fit within a separated bike lane, narrow sweepers may be needed to clear the separated bike lanes.

#### **Use Removable Buffers**

The type of buffer used for separation may impact the maintenance program. If removable vertical objects are used (such as soft-tip bollards), existing street sweeping vehicles could be used to maintain the bikeway. However, the up-front costs of purchasing narrow equipment may save money over time when considering the costs of additional time and labor to remove, repair or replace vertical objects.

#### **Funding**

The City of Key West cash funds transportation projects with local, state, and federal funding. Plan implementation will hinge on the ability to find funding sources from various public agencies and private organizations. This section highlights the most important potential funding sources for both infrastructure and programming.

#### **Federal and State Funding**

#### **Transportation Alternatives**

The Transportation Alternatives Set-aside (TA, formerly know as the Transportation Alternatives Program, or TAP) is one of the most common funding sources for active transportation projects, including Safe Routes to School (SRTS) projects. It provides federal funds to the Florida Department of Transportation for projects that advance bicycle, pedestrian, and recreational trail facilities. Federal authorizing legislation gives "states and MPOs...discretion about how to establish project priorities, or whether to fund (or not fund) particular categories. There is no requirement to consider all eligible TA Set-Aside activities equally."

FDOT has developed TA Set-Aside project eligibility guidance to clarify how FDOT interprets which specific projects are eligible in Florida. Its content is based on guidance from FHWA, and input from the Transportation Alternatives Working Group comprised of FDOT District representatives. The final decision on eligibility for the City's projects remains at the discretion of District 6, which

meets with MPO members and Monroe County Commissioners throughout the year to determine any projects they and their constituents would like to bring into the Work Program.

Between 2013 and 2018, the City of Key West used \$204,363 in TA funding for preliminary engineering and constructions projects related to pedestrian safety improvements. In the adopted five-year work program for District 6 so far, the City of Key West has been allocated \$2,121,920 for bike path/trail construction.

#### **Highway Safety Funds**

The FDOT State Safety Office awards subgrants to traffic safety partners who undertake priority area programs and activities to improve traffic safety and reduce crashes, serious injuries, and fatalities. Funding for these subgrants are apportioned to States annually from the National Highway Traffic Safety Administration (NHTSA) according to a formula based on population and road miles. Applications for this type of funding are open between January 1 and the last day of February. In 2018, the Key West Police Department received \$50,000 for a Safe Streets Motorcycle/Scooter Education and Enforcement Campaign.

#### **Scenic Highways**

The Florida Keys Scenic Highway runs from Mile Marker 110, north of Jewfish Creek Bridge, to Mile Marker 0 in Old Town Key West. Both the scenic highway and the Florida Keys Overseas Heritage Trail cross Key West on parallel routes. While the National Scenic Byways Program does not directly

fund designated highways, there are Florida-based programs that support scenic highways and other active transportation improvements relevant to this Plan.

#### Florida Highway Beautification Council Grant Program

The Florida Highway Beautification Council through the Department of Transportation provides funds for landscape beautification projects on Florida's roadways. The funding is a matching grant of 50 percent. <a href="https://www.fdot.gov/designsupport/highwaybeautification/default.shtm">https://www.fdot.gov/designsupport/highwaybeautification/default.shtm</a>

#### **Historic Preservation Grants**

The Division of Historical Resources under the Department of State provides funding not to exceed 50 percent with matching 50 percent coming from local funds or donated materials and services with a specific cost value. These funds should be used to assist in the identification and preservation of Florida's historic resources. The types of projects eligible for funding fall into three general categories: Acquisition and Development, Survey and Planning, and Community Education. <a href="https://dos.myflorida.com/historical/grants/">https://dos.myflorida.com/historical/grants/</a>

#### Florida Communities Trust Land Acquisition Grants, Loans and Matching Grants

The Florida Communities Trust as part of the Department of Community Affairs provides incentives to local governments to protect resources identified in their local government comprehensive plans. This protection involves the conservation of natural resources and resolving land-use issues by implementing conservation, recreation, open

space, and coastal management elements. <a href="https://floridadep.gov/lands/land-and-recreation-grants/content/fct-funding-resources-park-development">https://floridadep.gov/lands/land-and-recreation-grants/content/fct-funding-resources-park-development</a>

#### Florida Recreation and Development Assistance Grant Program

The Florida Department of Environmental Protection provides funds for the above program by the following breakdown of costs: no match for the first \$50,000 of program costs; 25 percent match for \$50,000 – \$150,000 of program costs; and 50 percent match for program costs over \$150,000. http://www.dep.state.fl.us/parks/oirs/default.htm

#### **Greenways and Rails-to-Trails Program**

The Office of Greenways and Trails in the Florida Department of Environmental Protection is responsible for developing and maintaining a comprehensive plan for a statewide system of greenways and trails. It also implements concepts of ecosystem management in creating multi-use recreational facilities where appropriate. <a href="http://dep.state.fl.us/gwt/">http://dep.state.fl.us/gwt/</a>

# Capital Improvement Programs

#### **City of Key West**

The City's Capital Improvement Program's (CIP) funding for street projects and programs—which primarily includes revenue bonds, local taxes, and state taxes includes \$24.5 million for right-of-way projects from fiscal year 2018 to fiscal year 2023. A list of these projects is included in the table at the right. Although not exclusively related to walking and bicycling, many of these projects include curb

ramps, sidewalks, and pavement markings that will enhance the active transportation network. See the chart on the following page.

#### **Monroe County**

Monroe County's capital improvement plan is a multi-year program that identifies capital projects to be funded during a five year period. The 2019-2023 capital plan total is currently \$298,421,423, and includes multiple projects in Key West and Stock Island.

- Higgs Beach Master Implementation Plan: Design, permitting, and construction of the relocation of Atlantic Avenue at Higgs Beach.
- 1st Street / Bertha: Drainage adjustments and coordination with the City of Key West and FDOT at 1st Avenue.
- Stock Island I: Repair/resurfacing of various roads on Stock Island including drainage improvements, installation of sidewalks in areas and lighting in areas.
- Stock Island II: Repair and rehabilitate MacDonald and Maloney Avenues.

To advance the implementation of the program, policy, and infrastructure recommendations in this plan, the City of Key West will need to look beyond its traditional funding sources. Other potential funding sources are described below.

#### **Impact Fees**

Municipalities can place impact fees on development projects, which require property developers to partially fund improvements required to accommodate growth in transportation demand generated by their development. Revenues from impact fees can fund bicycle projects such as shared use paths. Because impact fees are typically tied to a development's trip generation rates and vehicular traffic impacts, establishing a clear nexus between the impact fee and the project's impacts is critical.

#### **Improvement Districts**

Florida state law permits municipalities to create improvement districts where property owners are assessed for sidewalk maintenance. The City of Key West could establish a downtown business improvement district to create a revenue stream for maintaining, repairing, and replacing sidewalks in downtown.

#### **Parking Fees**

In December 2016, the City Commission raised parking meters by \$1 per hour and dedicated a split of that dollar towards the City's Transportation Alternatives Fund (TAF). These monies are for new projects, matches for grants and new infrastructure. It is not meant for annual maintenance, or routine expenses such as personnel or bike racks.

In 2018, the City Commission raised parking meters by an additional \$1 per hour and allocated the extra funds to the General Fund. The City's parking rates are now equal to that at private businesses in the area and are considered capped for the near future.

#### Transportation Related Right-of-Way Projects in Key West CIP 2018-2023

The projects listed here represent excellent opportunities to improve Key West's bicycling and walking infrastructure in the near term.

PROJECT	COMMITTED	FY 18/19	FY 19/20	FY20/21	FY 21/22	FY 22/23
10th Street Pocket Park	\$280,000					
631 Greene Street Redevelopment		\$75,000	\$100,000	\$2,550,000		
ADA Sidewalks		\$500,000	\$500,000	\$500,000	\$500,000	\$500,000
Amelia Bike Ped Improvments				\$200,000	\$350,000	\$350,000
Anglea Street Improvements		\$240,000				
Atlantic Blvd Relocation	\$75,000		\$650,000			
Bahama Village Connectivity: Southard				\$50,000		
Bertha First Street Reconstruction		\$125,000	\$950,000			
Bill Butler Park		\$90,000				
Bus Aprons	\$1,000,000					
Charterboat Row Sidewalks		\$75,000				
FY18 Shoulder Restoration	\$250,000					
FY2017 Pavement Striping	\$400,000					
FY2018 Paving Program	\$2,000,000					
Historic Seaport Common Area Enhancements	\$1,392,754	\$2,195,946				
Jose Marti Drive Reconstruction		\$50,000	\$1,000,000			
Paving Program		\$1,500,000	\$1,500,000	\$1,500,000	\$1,500,000	\$1,500,000
Pedestrian Mall	\$60,000					
					TOTAL	\$24,508,700

				Federal F	unding Source	es for Active	Transpotratio	n Projects			
Project Type	TIGER	TIFIA	FTA	ATI	CMAQ	NHPP	STBG	HSIP	TA	RTP	SRTS
Bicycle and pedestrian overpasses											
Bicycle parking											
Bicycle and pedestrian scale lighting		•									•
Crosswalks (new or retrofit)											
Curb ramps											
Bike lanes					•						
Paved shoulders											
Separated bike lanes	•				•	•	•		•		
Shared use paths											
Sidewalks (new or retrofit)	•								•		•
Signed routes											
Signs and signals	•	•			•				•		•
Streetscaping											
Traffic calming	•						•		•		•
Trail bridges											
Trail crossings	•							•			
Trail facilities (e.g. restrooms)											
Tunnels/underpasses	•										
<b>F</b> unds	may be used	for this activity	See pro	ogram-specific rictions		ible, but not c er project	competitive unl	ess part of a	Not eligibl	le	

TIGER: Transportation Investment Generating Economic Recovery Discretionary Grant program

TIFIA: Transportation Infrastructure Finance and Innovation Act (loans)

FTA: Federal Transit Administration Capital Funds

ATI: Associated Transit Improvement (1% set-aside of FTA)

CMAQ: Congestion Mitigation and Air Quality Improvement Program

NHPP: National Highway Performance Program

STBG: Surface Transportation Block Grant Program

HSIP: Highway Safety Improvement Program

TA: Transportation Alternatives Set-Aside (formerly Transportation Alternatives Program)

RTP: Recreational Trails Program

SRTS: Safe Routes to School Program / Activities

#### **Phased Action Items**

The action items below represent a phased approach to implementing the key recommendations of this plan.

SHORT TERM: I-4 YEARS					
CATEGORY	ACTION		CATEGORY	ACTION	
Goals	Bike/Walk Friendly: Silver Certification		Multi-Modal	Carpool Program / Bike Share Program / Pilot North Roosevelt Loop	
Safety	Enhance safety at 10 intersections		Tactical Urbanism	Pilot Duval Pedestrian Area	
Infrastructure	Fix It Stations, Bike Lockers		Complete	Crosstown Connector	
Policy / Planning	Incorporate Transportation Planning into Special Event permits		Streets Complete	Closstowii Collifector	
Policy /	Incorporate Complete Streets		Streets	Marina Connector	
Planning Policy /	Checklist for ROW projects Update Land Development		Complete Streets	Smathers Beach Connector	
Planning	Regulations		Complete	Hotel Collection Easement	
Policy / Planning	Request FDOT Corridor Management Study for North / South Roosevelt		Streets Complete Streets	Jose Marti	
Wayfinding	Design and implement a bicycle wayfinding system		Evaluation	Purchase and place bike/ped counters	
Wayfinding	Upload bike & transit routes into Google Maps		Evaluation	Plan next 5 years of projects (Medium Term)	

MEDIUM TERM: 5—9 YEARS				
CATEGORY	ACTION			
Goals	Bike/Walk Friendly: Gold Certification			
Safety	Enhance safety at 10 more intersections			
Policy/ Planning	Research off-street parking options			
Policy/ Planning	Research impact fees			
Multi-Modal	Multimodal features at airport and Stock Island			
Multi-Modal	Public Transit Overhaul / Car Share Pilot			
Complete Streets	White Street Connector			
Complete Streets	Sunrise Loop, Others			
Evaluation	Plan next 5 years of projects			

(Continued on next page)

#### LONG TERM: 10+ YEARS

CATEGORY	ACTION		
Safety	Enhance safety at 10 more intersections		
Policy/ Planning	Research impact fees		
Policy/ Planning	Increase off-street parking options		
Multi-Modal	Open KW Intermodal Center (KWIC) on Stock Island		
Complete Streets	Sunrise Loop (Vision)		
Complete Streets	Duval Loop, Others		
Evaluation	Collaborate with CUTR		
Evaluation	Plan next 5 years of projects		

#### ON-GOING

- · Goal: Vision Zero (Zero Traffic Deaths)
- Annual Bicycle Action Plan
- · Bike rack installation
- · Education and marketing
- · Enforcement in high traffic areas
- Collaborate with Center for Urban Transportation Reseach (CUTR)
- Collect evaluation data

#### **Evaluating Performance**

Providing more opportunities for bicycling and walking increasingly requires performance measures to help prioritize projects, evaluate appropriate facility types, and track project progress over time. The following evaluation metrics provide a framework for how the City can begin charting its progress towards making walking and biking safe, connected and comfortable.

This Plan recommends that city staff in collaboration with the Sustainability Board work together to establish baseline targets and revisit these metrics as new plans and priorities occur in the future.

#### Multimodal

- Establish citywide bicycle and pedestrian mode share goals – set milestones for 2020 and 2025
- Increase bicycle and pedestrian mode share target \_\_\_% increase per year

#### Safety

- Establish bicycle/ pedestrian and motor vehicle related fatal and injury crash rates – set milestones for 2020 and 2025
- Reduce rate of bicycle/ pedestrian and motor vehicle crashes – target \_\_\_% decrease per year

#### **Bicycle facilities**

- Increase miles of network built annually target \_\_\_% increase per year
- Increase amount of bicycle parking facilities annually

#### Education

 Track public education campaigns and programs that include targeted efforts for law enforcement, students, traditionally underserved populations and other key stakeholders with target outreach goals set for 2020 and 2025.

#### **Evaluation**

- Establish a continuous citywide bicycle and pedestrian counting program
- Obtain Silver Walk Friendly Community designation
- Obtain Silver Bicycle Friendly Community designation