

### Historic Architectural Review Commission Staff Report for Item 7

**To:** Chairman Bryan Green and Historic Architectural Review

**Commission Members** 

From: Kelly Perkins

HARC Planner II

Meeting Date: April 23, 2019

**Applicant:** Allied General Contractors

**Application Number:** 2019-0657

Address: #1216 Packer Street

### **Description of Work:**

Demolition of above ground cistern

### Site Facts:

1216 Packer Street is listed as a contributing resource in the survey. The building, as well as a rear cistern, first appears on the 1912 Sanborn map. The 1962 Sanborn map indicates that cistern might have been demolished as it was scratched out. It is evident that the existing cistern in the rear yard is historic and is in the same place as the old cistern on the Sanborn maps. Staff believes this is an error on the 1962 Sanborn map.

### **Ordinance Cited on Review:**

Section 102-217 (3), demolition for contributing and historic structures of the Land Development Regulations for the concrete cistern.

### **Staff Analysis**

The plan includes the demolition of a historic above ground cistern. The Sanborn maps from 1912 through 1962, depict a cistern on the rear yard of the property. Even though the 1962 Sanborn map

has the cistern etched out, staff believes this is the same structure, due to the age of the concrete. Therefore, staff will consider this structure to be a historic resource.

It is staff's opinion that the request for the proposed demolition of the above-ground cistern should be reviewed based by the demolition criteria of Chapter 102 Section 218 of the LDR's. The criteria state the following;

- (a) The historic architectural review commission shall issue a certificate of appropriateness for an application for demolition:
  - (1) If the subject of the application is a contributing or historic building or structure, then it should not be demolished unless its condition is irrevocably compromised by extreme deterioration or it does not meet any of the criteria of section 102-125(1) through (9).

The structure in question is not irrevocably compromised by extreme deterioration. There are some cracks throughout the structure.

The following is the criteria of section 102-125:

1. Embodies no distinctive characteristics of a type, period, or method of construction of aesthetic or historic significance in the city and is not a significant and distinguishable building entity whose components may lack individual distinction;

Staff opines that the structure has no distinctive characteristics of a type or method of construction. The structure was built for a utilitarian purpose and does not possess any architectural features.

2. Is not specifically associated with events that have made a significant contribution to local, state, or national history;

It is staff understanding that no significant events have ever happened in the site that has contributed to local, state, or national history.

3. Has no significant character, interest, or value as part of the development, heritage, or cultural characteristics of the city, state or nation, and is not associated with the life of a person significant in the past;

The structure in question has no significant value as part of a development, heritage, or cultural record of the city.

4. Is not the site of a historic event with a significant effect upon society;

The site is not associated to any significant event.

5. Does not exemplify the cultural, political, economic, social, or historic heritage of the city;

The structure in question is not an example of any social, cultural, or historic heritage of the city.

6. Does not portray the environment in an era of history characterized by a distinctive architectural style;

The structure in question is not an example of a distinctive architectural style.

7. If a part of or related to a square, park, or other distinctive area, nevertheless should not be developed or preserved according to a plan based on the area's historic, cultural, natural, or architectural motif;

The structure in question is not part of a park, square or distinctive area in the city.

8. Does not have a unique location or singular physical characteristic which represents an established and familiar visual feature of its neighborhood or of the city, and does not exemplify the best remaining architectural type in a neighborhood; and

The structure in question does not exemplify a remaining architectural type in its neighborhood and does not possess any significant visual features. There are other historic aboveground cisterns that would be considered better remaining examples.

9. Has not yielded, and is not likely to yield, information important in history.

The structure in question may yield some information in history, but is not the best example of its kind.

In conclusion, it is staff's opinion that the Commission can consider the request for demolition proposed in the plans as they comply with the criteria for demolition stated under the Land Development Regulations.

If the Commission approves the demolition of the above-grade cistern, a second reading will be required.

## APPLICATION

### COMBINATION APPLICATION: FLOODPLAIN, CONSTRUCTION AND HARC

\$50.00 APPLICATION FEE NON-REFUNDABLE



### City of Key West

1300 WHITE ST.

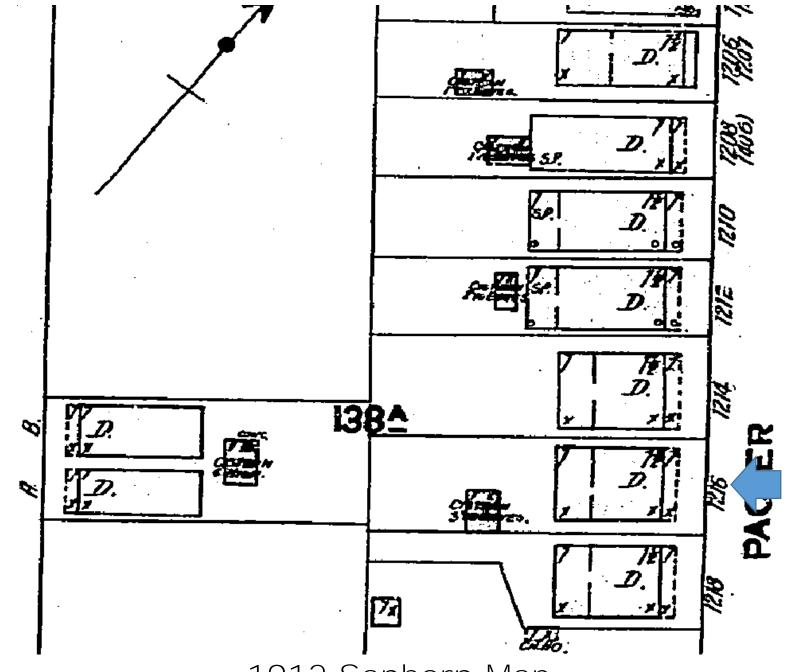
HARC PERMIT	NUMBER	BUILDING PERMIT NUMBER INITIAL & DATE				
FLOODPLAIN F	PERMIT	ZONING		REVISION#		
FLOOD ZONE	PANEL#	ELEV. L. FL.	SUBSTANTIAL	IMPROVEMENT	-	
			YES	NO	0/2	

ADDRESS OF PROPOSED PROJECT:  RE # OR ALTERNATE KEY:  NAME ON DEED:  OWNER'S MAILING ADDRESS:  ACCONTRACTOR'S CONTACT PERSON:  ARCHITECT / ENGINEER'S ADDRESS:  AUTHORIZED AGENT'S NAME:  AGENT'S ADDRESS:  ADDRESS:  ADDRESS:  AUTHORIZED AGENT'S NAME:  AGENT'S ADDRESS:  ADDRESS:  ADDRESS:  AUTHORIZED AGENT'S NAME:  AGENT'S ADDRESS:  AGENT FINAL  AGENT		, FLORIDA 33040 5.809.3956	FLOOD ZONE PANEL #	ELEVI EL	OUROTANIE	
ADDRESS OF PROPOSED PROJECT:  RE # OR ALTERNATE KEY:  NAME ON DEED:  OWNER'S MAILING ADDRESS:  OWNER'S MAILING ADDRESS:  OWNER'S MAILING ADDRESS:  CONTRACTOR'S COMPANY NAME:  CONTRACTOR'S COMPANY NAME:  CONTRACTOR'S CONTACT PERSON:  ARCHITECT / ENGINEER'S NAME:  ARCHITECT / ENGINEER'S NAME:  AGENT'S ADDRESS:  AUTHORIZED AGENT'S NAME:  AGENT'S ADDRESS:  HARC: PROJECT LOCATED IN HISTORIC DISTRICT OR IS CONTRIBUTING: PYES	loss to the state of	·	FAMEL#	ELEV. L. FL.		
NAME ON DEED:  OWNER'S MAILING ADDRESS:  CONTRACTOR COMPANY NAME:  CONTRACTOR'S CONTACT PERSON:  ARCHITECT / ENGINEER'S ADDRESS:  AUTHORIZED AGENT'S NAME:  AGENT'S ADDRESS:  AUTHORIZED AGENT'S NAME:  AGENT'S ADDRESS:  HARC: PROJECT LOCATED IN HISTORIC DISTRICT OR IS CONTRIBUTING: YES	ADDRESS OF PROPOSED PROJECT:	1216 Paks	ICST VID	1 2		
NAME ON DEED:  OWNER'S MAILING ADDRESS:  DAVIG TSULEY STATE  OWNER'S MAILING ADDRESS:  DAVIG TSULEY STATE  CONTRACTOR COMPANY NAME:  CONTRACTOR'S CONTACT PERSON:  ARCHITECT / ENGINEER'S NAME:  ARCHITECT / ENGINEER'S ADDRESS:  AUTHORIZED AGENT'S NAME:  AGENT'S ADDRESS:  AUTHORIZED AGENT'S NAME:  AGENT FHONE NUMBER  AGENT FHONE NUMBER  AGENT FHONE NUMBER  AGENT FHONE NUMBER  AGENT EMAIL  AGENT FHONE NUMBER  AGENT EMAIL  AGENT EMAIL  AGENT EMAIL  AGENT EMAIL  DETAILED. SPECIFIC PROJECT DESCRIPTION (The applicant further hereby acknowledges that the scope of work as described shall be the scope of work that is permitted by the City. Should further action be taken by the City for exceeding the scope of the description of work as described herein versus the scope of work shown on the plans or other documents submitted with the applicant further hereby acknowledges that the scope of work as described shall be controlling.  DETAILED. SPECIFIC PROJECT DESCRIPTION (The applicant further hereby acknowledges that the scope of work as described shall be controlling.)  DETAILED. SPECIFIC PROJECT DESCRIPTION (The applicant further hereby acknowledges that the scope of work as described shall be controlling.)  DETAILED. SPECIFIC PROJECT DESCRIPTION (The applicant further hereby acknowledges that the scope of work as described shall be controlling.)  DETAILED. SPECIFIC PROJECT DESCRIPTION (The applicant further hereby acknowledges that the scope of work as described shall be controlling.)  DETAILED. SPECIFIC PROJECT DESCRIPTION (The applicant further hereby acknowledges that the scope of work as described shall be controlling.)  DETAILED. SPECIFIC PROJECT DESCRIPTION (The applicant further hereby acknowledges that the scope of work as described shall be controlling.)  DETAILED. SPECIFIC PROJECT DESCRIPTION (The applicant further hereby acknowledges that the scope of work as described shall be controlling.)  DETAILED. SPECIFIC PROJECT DESCRIPTION (The applicant further hereby acknowledges that the scop	RE # OR ALTERNATE KEY:	0003197	2-00000		01-	
OWNERS MAILING ADDRESS:    21   Packer St   STATE	NAME ON DEED:	David Her	CIA		MBER // //	011
CONTRACTOR'S CONTACT PERSON:  ARCHITECT / ENGINEER'S NAME:  ARCHITECT / ENGINEER'S ADDRESS:  AUTHORIZED AGENT'S NAME:  AGENT'S ADDRESS:  HARC: PROJECT LOCATED IN HISTORIC DISTRICT OR IS CONTRIBUTING: YES NO (SEE PART C FOR HARC APPLICATION.)  CONTRACT PRICE FOR PROJECT OR EST. TOTAL FOR MAT'L., LABOR, OH & PROFIT:  FLORIDAS STATUTE 837.06: WHOEVER KNOWINGLY MAKES A FALSE STATEMENT IN WRITING AND WITH THE INTENT TO MISLEAD A PUBLIC SERVANT IN THE PERFORMANCE OF HIS OR HER OFFICIAL DUTY SHALL BE GUILTY OF A MISDEMEANOR OF THE SECOND DEGREE PUNISHABLE PER SECTION 775.083.  DETAILED. SPECIFIC PROJECT DESCRIPTION(The applicant further hereby acknowledges that the scope of work as described shall be the scope of work that is permitted by the City. Should further action be taken by the City for exceeding the scope of the description of work as described herein versus the scope of work shown on the plans or other documents submitted with the application, the DESCRIPTION of work shall be controlling.)  Printed name of property owner or agent or licensed contractor.  Signature:  VICANICAL CLERE  VERONICAC CLERE  VERON	OWNER'S MAILING ADDRESS:	1216 Packs	V K+		114-4	716
CONTRACTOR'S CONTACT PERSON:  ARCHITECT / ENGINEER'S NAME:  ARCHITECT / ENGINEER'S ADDRESS:  AUTHORIZED AGENT'S NAME:  AGENT'S ADDRESS:  HARC: PROJECT LOCATED IN HISTORIC DISTRICT OR IS CONTRIBUTING:  CONTRACT PRICE FOR PROJECT OR EST. TOTAL FOR MAT'L., LABOR, OH & PROFIT:  FLORIDA STATUTE 837.06: WHOEVER KNOWINGLY MAKES A FALSE STATEMENT IN WRITING AND WITH THE INTENT TO MISLED A PUBLIC SERVANT IN THE PERFORMANCE OF HIS OR HER OFFICIAL DUTY SHALL BE CULLTY OF A MISDEMEANOR OF THE SECOND DEGREE PUNISHABLE PER SECTION 775.082 OR 775.083.  DETAILED. SPECIFIC PROJECT DESCRIPTION (The applicant further hereby acknowledges that the scope of work as described shall be the scope of work that is permitted by the City. Should further action be taken by the City for exceeding the scope of the description of work as described herein versus the scope of work shown on the plans or other documents submitted with the application. The DESCRIPTION of work shall be controlling.  DEMO CONCENTS SLOVE SLO		CITY Kan West	7 01	STATE		ZIP 22014h
CONTRACTOR'S CONTACT PERSON:  ARCHITECT / ENGINEER'S NAME:  ARCHITECT / ENGINEER'S ADDRESS:  AUTHORIZED AGENT'S NAME:  AGENT'S ADDRESS:  HARC: PROJECT LOCATED IN HISTORIC DISTRICT OR IS CONTRIBUTING: YESNO (SEE PART C FOR HARC APPLICATION.)  CONTRACT PRICE FOR PROJECT OR EST. TOTAL FOR MAT'L., LABOR, OH & PROFIT:  FLORIDA STATU IE 897.08: WHOEVER KNOWINGLY MAKES A FALSE STATEMENT IN WRITING AND WITH THE INTENT TO MISLEAD A PUBLIC SERVANT IN THE PERFORMANCE OF HIS OR HER OFFICIAL DUTY SHALL BE GUILTY OF A MISDEMEANOR OF THE SECOND DEGREE PUNISHABLE PER SECTION 775.083.  DETAILED. SPECIFIC PROJECT DESCRIPTION (The applicant further hereby acknowledges that the scope of work as described shall be the scope of work that is permitted by the City. Should further action be taken by the City for exceeding the scope of the description of work as described herein versus the scope of work shown on the plans or other documents submitted with the application. The DESCRIPTION of work shall be controlling.)  Personally known or produced  AS AGENT PHONE MAMBER	CONTRACTOR COMPANY NAME:	Allied GENEY	al Contractor	CONTR PHONE NUI	WBER 2 2 -S	20090
ARCHITECT / ENGINEER'S NAME:  ARCHITECT / ENGINEER'S ADDRESS:  AUTHORIZED AGENT'S NAME:  AGENT'S ADDRESS:  AGENT'S ADDRESS:  HARC: PROJECT LOCATED IN HISTORIC DISTRICT OR IS CONTRIBUTING: YES NO (SEE PART C FOR HARC APPLICATION.)  CONTRACT PRICE FOR PROJECT OR EST. TOTAL FOR MAT'L., LABOR, OH & PROFIT:  FLORIDA STATUTE 87.06: WHOEVER KNOWINGLY MAKES A FALSE STATEMENT IN WRITING AND WITH THE INTENT TO MISLEAD A PUBLIC SERVANT IN THE PERFORMANCE OF HIS OR HER OFFICIAL DUTY SHALL BE GUILTY OF A MISDEMEANOR OF THE SECOND DEGREE PUNISHABLE PER SECTION 775.082 OR 775.083.  DETAILED, SPECIFIC PROJECT DESCRIPTION(The applicant further hereby acknowledges that the scope of work as described shall be the scope of work that is permitted by the City. Should further action be taken by the City for exceeding the scope of the description of work as described herein versus the scope of work shown on the plans or other documents submitted with the application, the DESCRIPTION of work shall be controlling.)  Printed name of property owner or agent or licensed contractor.  Signature.  VERONICA CLEARE  Outmission # GS 066380  **VERONICA CLEARE**  Outmission # GS 066380  **Express Printing of SS 066380  **Personally known or produced**  as identification.	CONTRACTOR'S CONTACT PERSON:	7.111-5 51.65	4 600 1144 01	000	17/-0	Hinst
ARCHITECT / ENGINEER'S ADDRESS:  AUTHORIZED AGENT'S NAME:  AGENT S ADDRESS:  HARC: PROJECT LOCATED IN HISTORIC DISTRICT OR IS CONTRIBUTING: YES	ARCHITECT / ENGINEER'S NAME:	Carlos Ra	98	A/E PHONE NUMBER	797-1	1870
AGENT'S ADDRESS:  AGENT EMAIL  HARC: PROJECT LOCATED IN HISTORIC DISTRICT OR IS CONTRIBUTING: YES	ARCHITECT / ENGINEER'S ADDRESS:	(	Pron.	A/E EMAIL	14	1010
HARC: PROJECT LOCATED IN HISTORIC DISTRICT OR IS CONTRIBUTING: YESNO (SEE PART C FOR HARC APPLICATION.)  CONTRACT PRICE FOR PROJECT OR EST. TOTAL FOR MAT'L., LABOR, OH & PROFIT:  FLORIDA STATUTE 837.06: WHOEVER KNOWINGLY MAKES A FALSE STATEMENT IN WRITING AND WITH THE INTENT TO MISLEAD A PUBLIC SERVANT IN THE PERFORMANCE OF HIS OR HER OFFICIAL DUTY SHALL BE GUILTY OF A MISDEMEANOR OF THE SECOND DEGREE PUNISHABLE PER SECTION 775.083.  DETAILED, SPECIFIC PROJECT DESCRIPTION(The applicant further hereby acknowledges that the scope of work as described shall be the scope of work that is permitted by the City. Should further action be taken by the City for exceeding the scope of the description of work as described herein versus the scope of work shown on the plans or other documents submitted with the application, the DESCRIPTION of work shall be controlling.)  Demo Concentration of work shall be controlling.)  Printed name of property owner or agent or licensed contractor.  Signature.  VERONICA CLEARE  Commission # GG 066380  Expérs January 25, 2021	AUTHORIZED AGENT'S NAME:		FEB 20	AGENT PHONE NUM	BER	
CONTRACT PRICE FOR PROJECT OR EST. TOTAL FOR MAT'L., LABOR, OH & PROFIT:  FLORIDA STATUTE 837.06: WHOEVER KNOWINGLY MAKES A FALSE STATEMENT IN WRITING AND WITH THE INTENT TO MISLEAD A PUBLIC SERVANT IN THE PERFORMANCE OF HIS OR HER OFFICIAL DUTY SHALL BE GUILTY OF A MISDEMEANOR OF THE SECOND DEGREE PUNISHABLE PER SECTION 775.082 OR 775.083.  DETAILED, SPECIFIC PROJECT DESCRIPTION(The applicant further hereby acknowledges that the scope of work as described shall be the scope of work that is permitted by the City. Should further action be taken by the City for exceeding the scope of the description of work as described herein versus the scope of work shown on the plans or other documents submitted with the application, the DESCRIPTION of work shall be controlling.)  Demo Content of States of Florida, Sound of Monroe, Sworn to and subscribed before me.  VINCENT HUMBERS  Notery Signature  VERONICA CLEARE  Commission # GG 086380  Sound That Toy Figh Insurance 810-386.7019  Personally known or produced  as identification.	AGENT'S ADDRESS:		·	AGENT EMAIL		
CONTRACT PRICE FOR PROJECT OR EST. TOTAL FOR MAT'L., LABOR, OH & PROFIT:  FLORIDA STATUTE 837.06: WHOEVER KNOWINGLY MAKES A FALSE STATEMENT IN WRITING AND WITH THE INTENT TO MISLEAD A PUBLIC SERVANT IN THE PERFORMANCE OF HIS OR HER OFFICIAL DUTY SHALL BE GUILTY OF A MISDEMEANOR OF THE SECOND DEGREE PUNISHABLE PER SECTION 775.082 OR 775.083.  DETAILED, SPECIFIC PROJECT DESCRIPTION(The applicant further hereby acknowledges that the scope of work as described shall be the scope of work that is permitted by the City. Should further action be taken by the City for exceeding the scope of the description of work as described herein versus the scope of work shown on the plans or other documents submitted with the application, the DESCRIPTION of work shall be controlling.)  Demo Content of States of Florida, Sound of Monroe, Sworn to and subscribed before me.  VINCENT HUMBERS  Notery Signature  VERONICA CLEARE  Commission # GG 086380  Sound That Toy Figh Insurance 810-386.7019  Personally known or produced  as identification.	HARC: PROJECT LOCATED IN HISTORIC	C DISTRICT OR IS CONTRIB	UTING: YESNO	SEE PART C FO	OR HARC API	PLICATION.)
DETAILED, SPECIFIC PROJECT DESCRIPTION(The applicant further hereby acknowledges that the scope of work as described shall be the scope of work that is permitted by the City. Should further action be taken by the City for exceeding the scope of the description of work as described herein versus the scope of work shown on the plans or other documents submitted with the application, the DESCRIPTION of work shall be controlling.)  Demo Concess of States of States of Florida, County of Monroe, Sworn to and subscribed before me.  Printed name of property owner or agent or licensed contractor.  Signature.  VERONICA CLEARE  Commission # 60 086380  Commission # 60 086380  Commission # 60 086380  Personally known or produced  as identification.  Sonded Thru Try Fain Insurance \$00-385-7019	CONTRACT PRICE FOR PROJECT OR E	ST. TOTAL FOR MAT'L., LAE	BOR, OH & PROFIT:	\$4,8	7 -	
DETAILED, SPECIFIC PROJECT DESCRIPTION(The applicant further hereby acknowledges that the scope of work as described shall be the scope of work that is permitted by the City. Should further action be taken by the City for exceeding the scope of the description of work as described herein versus the scope of work shown on the plans or other documents submitted with the application, the DESCRIPTION of work shall be controlling.)  Demo Covered Stabs 9602 ground Structure  Slabs +-3005 f Structure +- 16ft x 12ft, x 4ft.  Printed name of property owner or agent or licensed contractor.  Signature.  Vincent Homeon State of Florida, County of Monroe, Sworn to and subscribed before me.  VERONICA CLEARE  Commission # GG 086380  Expires Jenuary 25, 2021  Sonded Thru Truy Fish Insurance MOD-385-7019 In	FLORIDA STATUTE 837.06: WHOEVER KNOWINGLE PERFORMANCE OF HIS OR HER OFFICIAL DUTY.	LY MAKES A FALSE STATEMENT IN	WRITING AND WITH THE INTE	NT TO MISLEAD A	PUBLIC SERVAN	NT IN THE
Personally known or produced  Sold of work and its permitted by the City. Should further action be taken by the City for exceeding the scope of the description of work as described herein versus the scope of work shown on the plans or other documents submitted with the application, the DESCRIPTION of work shall be controlling.)  Demo Content of States of Plants of States of Florida, States of Florida, County of Monroe, Sworn to and Jubscribed Sefere me.  Vincent Hussel.  Personally known or produced  as identification.  Signature.  VERONICA CLEARE  Commission # GG 066380  Expires January 25, 2021						
Personally known or produced  application, the DESCRIPTION of work shall be controlling.)  Demo Content of the plans of other documents submitted with the Slabs 4 by a ground structure.  Slabs +-300sf structure +-16ft x 12ft x 4ft.  Printed name of property owner or agent or licensed contractor.  Signature.  VERONICA CLEARE  Commission # GG 086380  Expires January 25, 2021  Bonded Thrustory Fain Insurance & 2/20/17  Bonded Thrustory Fain Insurance & 2/20/17  Bonded Thrustory Fain Insurance & 2/20/17	and the title acobe of Molk (UNLIS DELWIN	rea ny the City. Should fuith	or action ha taken butter	A' (		_
Slabs +7-300sf Swucture +7-16ft x 12ft x 4ft.  Printed name of property owner or agent or licensed contractor.  Vincent Ameda  Notary Signature as to applicant. State of Florida, County of Monroe, Sworn to and Jubscribed before me.  VERONICA CLEARE  Commission # GG 086380  Expires January 25, 2021  Bonded Toru Trcy Fain Insurance 800-385-7019	accompanies work as accompanies lies fill	versus the scone of work sh	own on the plans or othe	r documents su	bmitted with	the
Notary Signature as to applicant. State of Florida, County of Monroe, Sworn to and Jubscribed Before me.  VERONICA CLEARE  Commission # GG 066380  Expires January 25, 2021  Bonded Thry Trey Fain Insurance 800-385-7019	DEMO CONEVISTE	slabs à aba	12 ground	Struce	Lave	
Notary Signature as to applicant. State of Florida, County of Monroe, Sworn to and Jubscribed Before me.  VERONICA CLEARE  Commission # GG 066380  Expires January 25, 2021  Bonded Thry Trey Fain Insurance 800-385-7019	5/glos +/-300sf	Structur	+2-16Ct	XIDA	X4A	
Notary Signature as to applicant. State of Florida, County of Monroe, Sworn to and Jubscribed Before me.  VERONICA CLEARE  Commission # GG 086380  Expires January 25, 2021  Bonded Thry Trey Fain Insurance 800-385-7019			/ 10-151	12   11	170	
Notary Signature as to applicant. State of Florida, County of Monroe, Sworn to and Jubscribed Before me.  VERONICA CLEARE  Commission # GG 086380  Expires January 25, 2021  Bonded Thry Trey Fain Insurance 800-385-7019	Drinted assess f		1	2		
VERONICA CLEARE Commission # GG 066380  Expires January 25, 2021  Bonded Thry Trey Fain Insurance 800-385-7019	Vincent Amede	2	1///	7	_	
Personally known or produced as identification.  Bonded Thru Trey Fain Insurance 800-385-7019	Notary Signature as to applicant. State of Florida	a, County of Monroe, Sworn to a		ADE.	7	
Personally known or produced as identification.  Bonded Thru Trey Fain Insurance 800-385-7019			Commission # G	3 066380	1 -1	. /.
	Personally known or produced Official Use Only:	as identification.			19	9//7

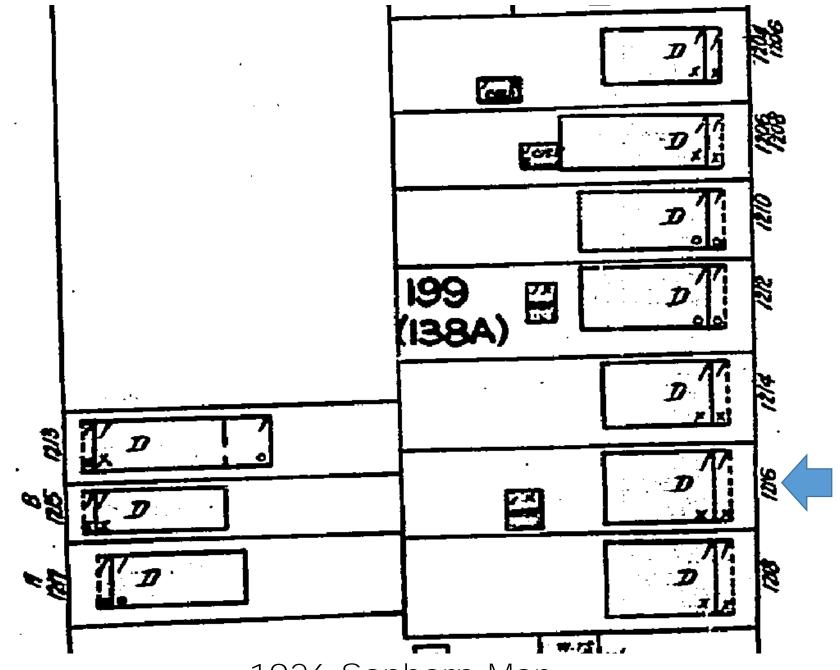
### PART C: HARC APPLICATION FOR A CERTIFICATE OF APPROPRIATENESS APPLICATION FEES: **PAINTING SINGLE FAMILY: \$10** STAFF APPROVAL: \$50 PLEASE ATTACH APPROPRIATE VARIANCES / RESOLUTIONS FROM HARC, PLANNING BOARD OR TREE COMMISSION. ATTENTION: NO BUILDING PERMITS WILL BE ISSUED PRIOR TO HARC APPROVAL. PLEASE SEND ELECTRONIC SUBMISSIONS TO: harc@cityofkeywest-fl.gov INDICATE TYPE OF CERTIFICATE. OF APPROPRIATENESS: GENERAL DEMOLITION \_\_SIGN \_\_PAINTING \_\_OTHER ADDITIONAL INFORMATION: Demo concusts PROJECT SPECIFICATIONS: PLEASE PROVIDE PHOTOS OF EXISTING CONDITIONS, PLANS, PRODUCT SAMPLES, TECHNICAL DATA ARCHITECTURAL FEATURES TO BE ALTERED: ORIGINAL MATERIAL: PROPOSED MATERIAL: **DEMOLITION: PLEASE FILL OUT THE HARC APPENDIX FOR PROPOSED DEMOLITION.** DEMOLITION OF HISTORIC STRUCTURES IS NOT ENCOURAGED BY THE HISTORIC ARCHITECTURAL REVIEW COMMISSION (HARC). TYPE OF SIGNAGE FRONTAGE LINEAL FEET OF FACADE SIGN SPECIFICATIONS SIGN COPY: PROPOSED MATERIALS: SIGNS WITH ILLUMINATION: TYPE OF LTG.: LTG. LINEAL FTG.: MAX. HGT. OF FONTS: **COLOR AND TOTAL LUMENS:** IF USING LIGHT FIXTURES PLEASE INDICATE HOW MANY: INCLUDE SPEC. SHEET WITH LOCATIONS AND COLORS. OFFICIAL USE ONLY: HARC STAFF OR COMMISSION REVIEW APPROVED \_\_\_\_\_ NOT APPROVED \_\_\_\_\_DEFERRED FOR FUTURE CONSIDERATION \_\_\_\_\_ TABLED FOR ADD'L. INFO. REASONS OR CONDITIONS: STAFF REVIEW COMMENTS:

HARC CHAIRPERSON SIGNATURE AND DATE:

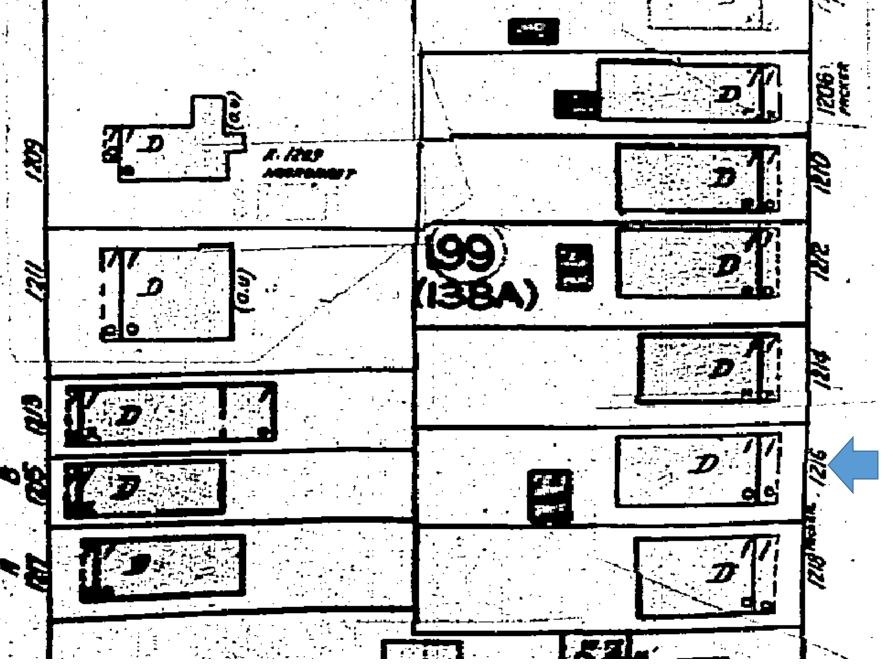
HARC PLANNER SIGNATURE AND DATE:



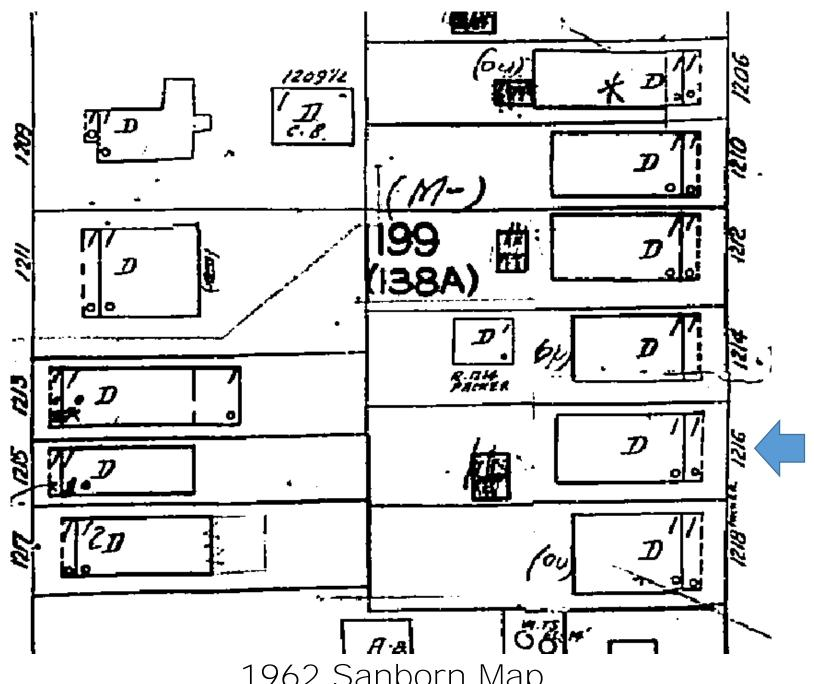
1912 Sanborn Map



1926 Sanborn Map



1948 Sanborn Map



1962 Sanborn Map

## PROJECT PHOTOS



Property Appraiser's Photograph, c.1965. Monroe County Public Library.


















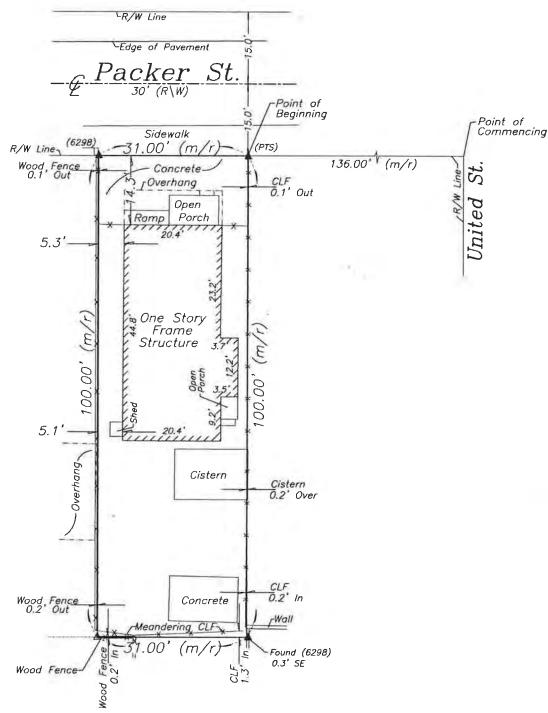


### Boundary Survey Map of part of Lots 4 \$ 5, Square 7, Tract 13, Island of Key West



### LEGEND

- Found 3/4" Iron Pipe (No ID)
- O Set 3/4" Iron Pipe w/cap (6298)
- Found 1/2" Iron Rod (No ID)
- ▲ Found Nail & Disc (6298)(PTS)
- Δ Set Nail & Disc (6298)
- (M) Measured
- (R) Record
- (M/R) Measured & Record
- C.B.S. Concrete Block Structure
- $R\backslash W$  Right of Way
- CLF Chain Link Fence
- € Centerline
- Ø Wood Utility Pole
- Concrete Utility Pole
- -P- Overhead Utility Lines



### NOTES:

- 1. The legal description shown hereon was furnished by the client or their agent.
- This survey does not determine or imply ownership.
  2. Underground foundations and utilities were not located.
- 3. All angles are 90° (Measured & Record) unless otherwise noted.
- 4. Street address: 1216 Packer Street, Key West, FL.
- 5. This survey is not valid without the signature and the original raised seal of a Florida licensed surveyor and mapper.
- 6. Lands shown hereon were not abstracted for rights-of-way, easements, ownership, or other instruments of record.
- 7. North Arrow is assumed and based on the legal description.
- 8. Date of field work: November 19, 2018
- 9. Ownership of fences is undeterminable, unless otherwise noted.
- 10. Adjoiners are not furnished.

BOUNDARY SURVEY OF: That portion of Lots Five (5) and Four (4), Square Seven (7), Tract Thirteen (13) being in Monroe County, Florida, on the Island of Key West and known and described as a portion of Lots Five (5) and Four (4) and Square Seven (7) of Tract Thirteen (13) according to Geo. C. Watson's Subdivision of a part of said Tract Thirteen (13) according to W. A. Whitehead's map or plan of the Island of Key West delineated in February, A. D. 1829. Commencing at a point One Hundred Thirty—Six (136) feet from the Southwesterly corner of United and Packer Streets and running thence along Packer Street in a Northwesterly direction a distance of Thirty—one (31) feet; thence at right angles in a Southeasterly direction Thirty—one (31) feet; thence at right angles in a Northeasterly direction One Hundred (100) feet to the place of beginning

BOUNDARY SURVEY FOR: David R. Henley;

United Wholesale Mortgage;

Spottswood, Spottswood & Sterling, PLLC;

Chicago Title Insurance Company;

I HEREBY CERTIFY that this survey was made under my responsible charge and meets the Standard of Practice as set forth by the Florida Board of Professional Surveyors & Mappers in Chapter 5J-17, Florida Administrative Code, pursuant to Section 472.027, Florida Statutes.

J. LYNN O'FLYNN, INC.

J. Lymn O'Flynn, PSM Florida Reg. #6298

November 22, 2018

THIS SURVEY
IS NOT
ASSIGNABLE

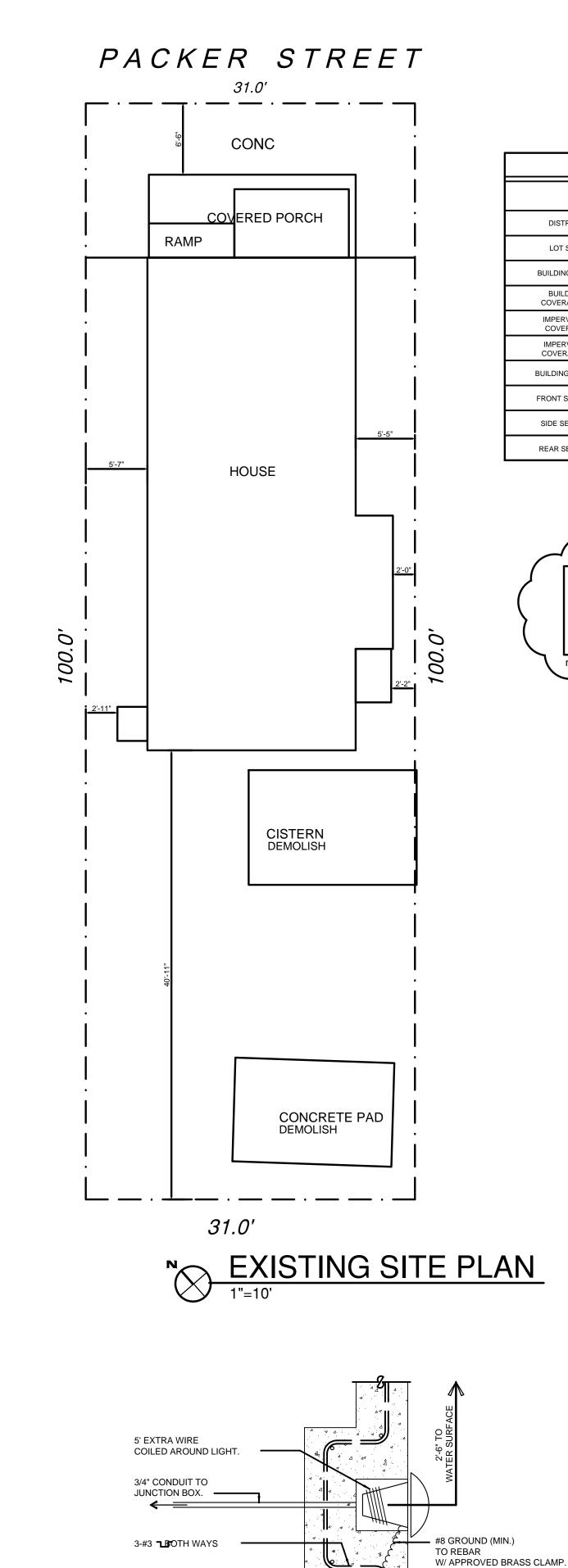




Professional Surveyor & Mapper PSM #6298

3430 Duck Ave., Key West, FL 33040 (305) 296-7422 FAX (305) 296-2244

## PROPOSED DESIGN



LIGHT DETAIL

### PACKER STREET 31.0'

CONC

COVERED PORCH

HOUSE

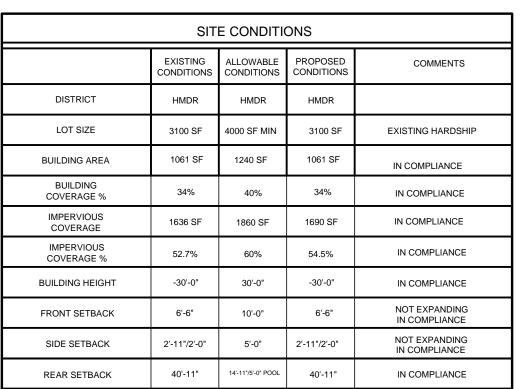
\_\_\_36"x48"X 4" CONC. PAD FOR POOL EQUIPMENT 10X10 WWM

PROVIDE ELECTRIC

RAMP

*'*0.

00



NOTE: SEE POOL SITE PLAN FOR DECK AREA POOL EQUIPMENT SHALL NOT BE MORE THAN 29.9" HIGH. CONTRACTOR MAY USE "STA-RITE" PLM SERIES CARTRIDGE FILTER OR SIMILAR SO LONG AS IT IS NOT MORE THAN 29.9 " HIGH. IT WILL NOT COUNT AS BUILDING COVERAGE rev 1 planning 3/6/2019

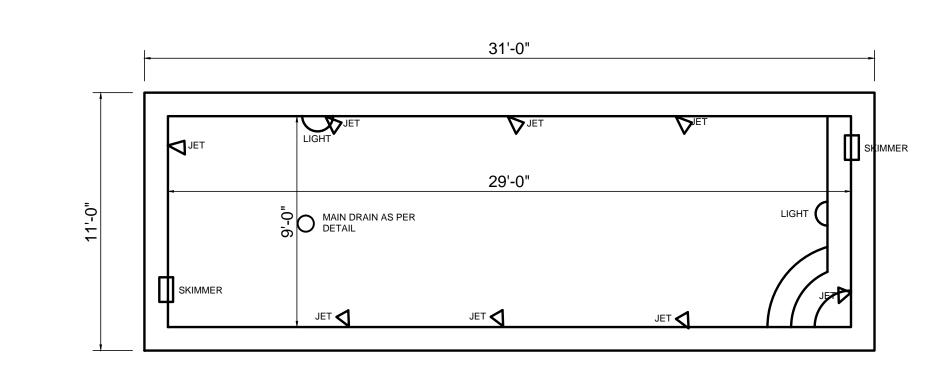
2" AIR VENT -

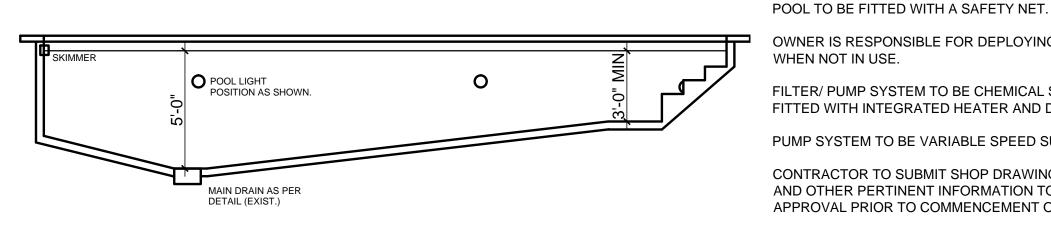
3-#3 **□\_B**OTH WAYS

2-#3 HOOPS

2" PVC. ——— PERFORATED

MAIN DRAIN





POOL EQUIPMENT SHALL NOT BE MORE

THAN 29.9" HIGH. CONTRACTOR MAY USE

THAN 29.9 " HIGH. IT WILL NOT COUNT AS

CROSS SECTION

BUILDING COVERAGE

"STA-RITE" PLM SERIES CARTRIDGE FILTER OR SIMILAR SO LONG AS IT IS NOT MORE

POOL SECTION

POOL DECK CALCULATIONS: ADD 170 SQFT IMPERVIOUS ALLOWABLE 340 SQFT ALLOWABLE AT 50% COVERAGE PERVIOUS STONE SET IN SAND. 324 SQFT OF DECK PROPOSED.

### 31.0' PROPOSED POOL /SITE PLAN 1"=10"

--- 12"x12" MAIN DRAIN.W/ ANTI ENTRAPMENT

GRATE SECURED

W/ TAMPERPROOF SCREWS.

—— 3/4" GRAVEL IN 3'x3' TRENCH. ———

FLOOD EVENT.

PROVIDE TWO BACKFLOW CHECK VALVES

TO PREVENT FLOATING OF POOL DURING A

PLASTER FINISH 6" 5,000 PSI. SHOTCRETE WALLS W/ #3 @10" O.C. SHOTCRETE FLOOR W/#3 @10" O.C. BOTH WAYS. (TYP.) BOTH WAYS. (TYP.) VACUUM LINE CLEAN COMPACTED FILI SEE SPEC. SHEET.



Revisions

rev 1 planning 3/6/2019

PUMP SYSTEM TO BE VARIABLE SPEED SUCTION PROOF.

SCOPE OF WORK IS TO ADD A SWIMMING POOL AND POOL

OWNER IS RESPONSIBLE FOR DEPLOYING SAFETY NET

FILTER/ PUMP SYSTEM TO BE CHEMICAL SALT SYSTEM FITTED WITH INTEGRATED HEATER AND DE FILTER.

CONTRACTOR TO SUBMIT SHOP DRAWINGS, SPECIFICATIONS AND OTHER PERTINENT INFORMATION TO ARCHITECT FOR APPROVAL PRIOR TO COMMENCEMENT OF WORK.

POOL TO BE EQUIPPED WITH THREE POOL LIGHTS, ONE SKIMMER ONE MAIN DRAIN SEE PLAN FOR LOCATION.

POOL LIGHTS TO BE SWITCHED TO SWITCH PROVIDED ON HOUSE. CONSULT WITH OWNER FOR OPTIONAL DEVICES.

COPING TO BE MINIMUM 8" TRAVERTINE OR EQUIVALENT COPING TO BE SELECTED BY OWNER.

POOL EDGE SHALL HAVE MINIMUM 6" TILE BAND AT WATERLINE.

POOL STEPS TO HAVE BULL NOSE.

POOL NOTES:

**EQUIPMENT** 

WHEN NOT IN USE.

PITCH POOL STEPS 1" TOWARD BOTTOM.

PROVIDE 75 AMP SUB PANEL FOR POOL ELECTRIC.

### DESIGN DATA: WIND VELOCITY: 180 MPH ASCE 10 - 05

VELOCITY PRESSURE: 48.1 P.S.F. WIND IMPORTANCE: 1.0 BUILDING CONDITION: ENCLOSED EXPOSURE CATEGORY: "C"

SOIL BEARING 2000 PSF (ASSUMED) COMPACT & TEST ALL FOOTINGS CONC. @ 28 DAYS 2500 PSI REINF. STL. - ASTM A615 GR 40 MORTAR TYPE "S"

CONC. MAS. - ASTM 90 OR ASTM C145 (1900 P.S.I. MIN.) GROUT - 3/8" MIN. AGGREGATE 2,000 PSI ROOF: LIVE LOAD - 40 PSI DEAD LOAD - 25 PSI

WIND PRESSURE COEFFICIENT(S) BASED ON ASCE 7-05

ALL WORK DEPICTED IN THESE DRAWINGS SHALL CONFORM TO REQUIREMENTS OF THE FOLLOWING CODES:

FLORIDA BUILDING CODE 2017 FLORIDA MECHANICAL CODE 2017 FLORIDA PLUMBING CODE 2017 NATIONAL ELECTRICAL CODE 2014 DESIGNED PER ASCE 7-10

Project Number 012018 Date 12/15/2018

Drawn By



То	be completed by KEYS /
Date Received:	2/DOLLA

### **METER LOCATION FORM**

UTILITY BOARD OF THE CITY OF KEY WEST, FLORIDA

Main Phone (305)295-1000 Customer Programs Phone (305) 295-1080 Customer Service Fax (305) 295-1085

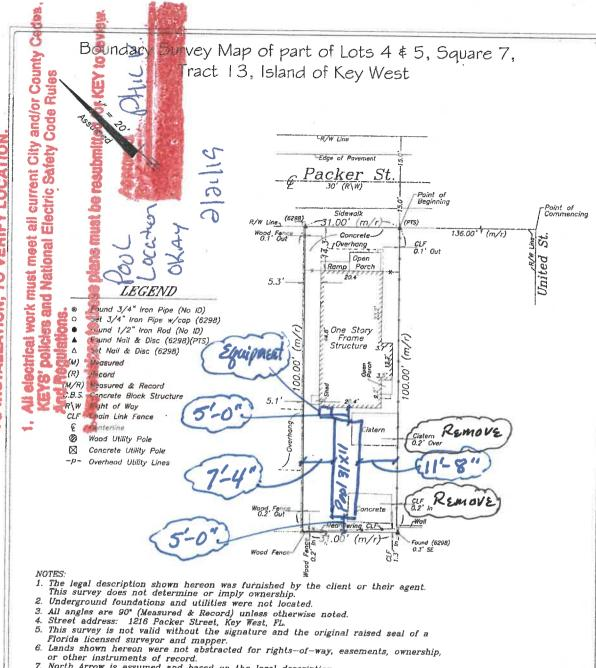
Customer Service Email: web.accounts@keysenergy.com

RECEIVED

FEB 2 0 2019

**CUSTOMER INFORMATION** 

Account # 3222380-11		New Service or Upgrade POOL PLANS	ENGINEERING DEPART
Customer Name DAVID REED HENLEY		Phone No. (843)714-4916	. — Врафорновической подовородного достой на подового
Legal Description: LotBlock	Street Address 1216 PA		
Subdivision		KEY WEST	
Mailing Address			
Email Address			
Electrical Contractor VINCE ALMEDA		Phone No. (305) 797-8673	
Service TypePanel Size		Voltage 120/240	
Single Phase YES	Three Phase		
Residential YES	Commercial	* 19. 4	
Pole No. C49-8 CONTACTICKEY Deposit WAIVED TO INSTALLAT	5120GINEERIA	R SERVICE EDS TO IG DE CYCLE GAIT 22 RIOR NONE CATION.	
Line Extension Charge	vork must meet a HaseTsational E	Il current City and/or County Ceda	<b>38</b> ,
Keys Energy Services will not responsibility to locate the	weatner nead according	to connect a service grop. It is the customers gly. All work must conform to NEC & NESC. the field by kg see party set	<u></u>
	KEYS' ENGINEERING	DEPARTMENT	
New Line Extension No Is project part of a CBRA area requiring special contract/pa	eded: Yes No No No No	Number of Fairs A Section and James of Bodon, and James of Bodon and B	
Chica Visua (Tan)		Profile View (Side)	
Contractor Requirements:  1. Plain View (Top)  2.	on OKAY	/	
Comments:			
Approximate Service Date:  KEYS Field Representative:  Field Contact Signature:		Date: 0 81	19



7. North Arrow is assumed and based on the legal description.
8. Date of field work: November 19, 2018
9. Ownership of fences is undeterminable, unless otherwise noted.
10. Adjoiners are not furnished.

BOUNDARY SURVEY OF: That portion of Lots Five (5) and Four (4), Square Seven (7), Tract Thirteen (13) being in Monroe County, Florida, on the Island of Key West and known and described as a portion of Lots Five (5) and Four (4) and Square Seven (7) of Tract Thirteen (13) according to Geo. C. Watson's Subdivision of a part of said Tract Thirteen (13) according to W. A. Whitehead's map or plan of the Island of Key West delineated in February, A. D. 1829. Commencing at a point One Hundred Thirty—Six (136) feet from the Southwesterly corner of United and Packer Streets and running thence along Packer Street in a Northwesterly direction a distance of Thirty—one (31) feet; thence at right angles in a Southwesterly direction One Hundred (100) feet; thence at right angles in a Southeasterly direction Thirty—one (31) feet; thence at right angles in a Northeasterly direction One Hundred (100) feet to the place of beginning feet to the place of beginning

BOUNDARY SURVEY FOR:

David R. Henley; United Wholesale Mortgage; Spottswood, Spottswood & Sterling, PLLC; Chicago Title Insurance Company;

I HEREBY CERTIFY that this survey was made under my responsible charge and meets the Standard of Practice as set forth by the Florida Board of Professional Surveyors & Mappers in Chapter 5J-17, Florida Administrative Code, pursuant to Section 472.027, Florida Statutes.

J. LYNN O'FLYNN, INC.

J. Lynn O'Flynn, PSM Florida Reg. #6298 November 22, 2018

THIS SURVEY IS NOT **ASSIGNABLE** 



The Historic Architectural Review Commission will hold a public hearing <u>at 5:30 p.m., April 23, 2019 at Key West</u> <u>City Hall, 1300 White Street</u>, Key West, Florida. The purpose of the hearing will be to consider a request for:

### NEW SWIMMING POOL AND CONCRETE DECK. DEMOLITION OF ABOVE GROUND CISTERN.

### FOR #1216 PACKER STREET

**Applicant – Allied General Contractors** 

**Applications #2019-0657 and #2019-0785** 

If you wish to see the application or have any questions, you may visit the Planning Department during regular office hours at 1300 White Street, call 305-809-3975 or visit our website at <a href="https://www.cityofkeywest-fl.gov">www.cityofkeywest-fl.gov</a>.

THIS NOTICE CAN NOT BE REMOVED FROM THE SITE UNTIL HARC FINAL DETERMINATION

ADA ASSISTANCE: It is the policy of the City of Key West to comply with all requirements of the Americans with Disabilities Act (ADA). Please call the TTY number at 800-955-8771 or 800-955-8770 (Voice) or the ADA Coordinator at 305-809-3731 at least five business days in advance for sign language interpreters, assistive listening devices, or materials in accessible format.

# PROPERTY APPRAISER INFORMATION



### Disclaimer

The Monroe County Property Appraiser's office maintains data on property within the County solely for the purpose of fulfilling its responsibility to secure a just valuation for ad valorem tax purposes of all property within the County. The Monroe County Property Appraiser's office cannot guarantee its accuracy for any other purpose. Likewise, data provided regarding one tax year may not be applicable in prior or subsequent years. By requesting such data, you hereby understand and agree that the data is intended for ad valorem tax purposes only and should not be relied on for any other purpose.

By continuing into this site you assert that you have read and agree to the above statement.

### Summary

Parcel ID 00031970-000000 Account# 1032751 Property ID 1032751 Millage Group 10KW

**Location Address** 1216 PACKER St, KEY WEST

KW G G WATSON SUB I-209 PT LOTS 4-5 SQR 7 TR 13 G10-218 **Legal Description** 

OR400-752/53 OR2938-1516D/C OR2938-1524 (Note: Not to be used on legal documents.)

Neighborhood

SINGLE FAMILY RESID (0100) **Property Class** 

Subdivision

Sec/Twp/Rng 05/68/25 Affordable

Housing



### Owner

HENLEY DAVID R 1216 Packer St Key West FL 33040

### **Valuation**

	2018	2017	2016	2015
+ Market Improvement Value	\$93,187	\$94,578	\$83,368	\$86,326
+ Market Misc Value	\$850	\$850	\$850	\$739
+ Market Land Value	\$444,075	\$444,075	\$477,686	\$401,233
= Just Market Value	\$538,112	\$539,503	\$561,904	\$488,298
= Total Assessed Value	\$138,219	\$135,377	\$132,593	\$131,671
- School Exempt Value	(\$25,500)	(\$25,500)	(\$25,500)	(\$25,500)
= School Taxable Value	\$112,719	\$109,877	\$107,093	\$106,171

### Land

Land Use	Number of Units	Unit Type	Frontage	Depth
RESIDENTIAL DRY (010D)	3.100.00	Square Foot	31	100

### **Buildings**

**Building ID Exterior Walls** B & B 1 STORY ELEV FOUNDATION Year Built 1933 Style **Building Type** S.F.R. - R1 / R1 EffectiveYearBuilt 2004 Foundation WD CONC PADS Gross Sq Ft 1064 Finished Sq Ft 948 Roof Type GABLE/HIP Stories 1 Floor Roof Coverage METAL Condition **AVERAGE** Flooring Type CONC S/B GRND NONE with 0% NONE Perimeter 138 **Heating Type Functional Obs** 0 Bedrooms 2 **Full Bathrooms** Economic Obs 0 1 Depreciation % 16 Half Bathrooms 0 WALL BD/WD WAL Interior Walls Grade 400 Number of Fire Pl

Code	Description	Sketch Area	Finished Area	Perimeter
FLA	FLOOR LIV AREA	948	948	138
OPF	OP PRCH FIN LL	116	0	66
TOTAL		1.064	948	204

1 of 4 4/17/2019, 2:26 PM

### Yard Items

Description	Year Built	Roll Year	Quantity	Units	Grade
CONC PATIO	1980	1981	1	210 SF	2

### Sales

Sale Date	Sale Price	Instrument	Instrument Number	Deed Book	Deed Page	Sale Qualification	Vacant or Improved
11/28/2018	\$625,000	Warranty Deed	2196570	2938	1524	01 - Qualified	Improved

### **Permits**

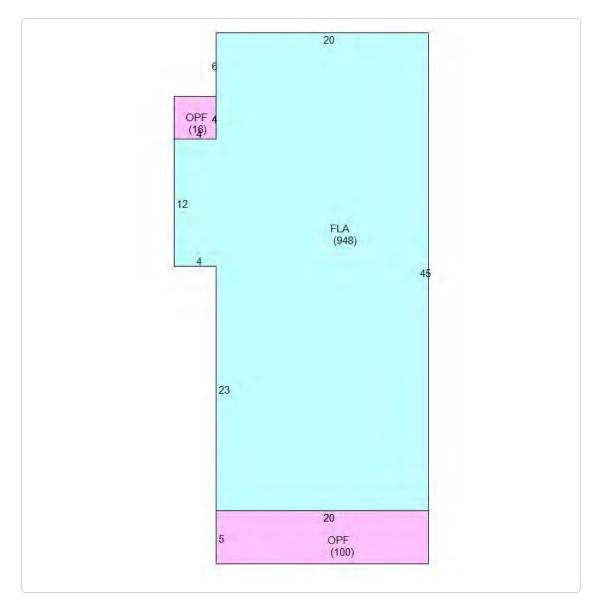
Notes <b>≑</b>	Permit Type	Amount <b>♦</b>	Date Completed	Date Issued	Number <b>≑</b>
EMERGENCY REMOVAL OF EXISTING WOOD SHED IS FALLING DOWN , CLEAN DEBRIS. SLAB TO REMAIN.		\$2,700	7/5/2010	8/14/2009	09-2488
UP-GRADE EXISTING SERVICE UP TO 150 AMP	Residential	\$2,300	3/18/2008	2/14/2008	08-0406
REMOVE AND REPLACE DAMAGED SHEATHING, FACIA AND SOFFITS FOR NEW ROOFING SYSTEM	Residential	\$2,400	3/18/2008	10/17/2007	07-4745
INSTALL 200 SF V-CRIMP ROOFING	Residential	\$2,225	3/18/2008	10/15/2007	07-4718

### **View Tax Info**

View Taxes for this Parcel

Sketches (click to enlarge)

2 of 4 4/17/2019, 2:26 PM



### **Photos**



3 of 4 4/17/2019, 2:26 PM

### Map



### **TRIM Notice**

Trim Notice

2018 Notices Only

 $\textbf{No data available for the following modules:} \ Commercial \ Buildings, \ Mobile \ Home \ Buildings, \ Exemptions.$ 

The Monroe County Property Appraiser's office maintains data on property within the County solely for the purpose of fulfilling its responsibility to secure a just valuation for ad valorem tax purposes of all property within the County. The Monroe County Property Appraiser's office cannot guarantee its accuracy for any other purpose. Likewise, data provided regarding one tax year may not be applicable in prior or subsequent years. By requesting such data, you hereby understand and agree that the



Last Data Upload: 4/17/2019, 5:42:39 AM Version 2.2.15

4 of 4 4/17/2019, 2:26 PM