

Historic Architectural Review Commission Staff Report for Item 2

To: Chairman Bryan Green and Historic Architectural Review

Commission Members

From: Enid Torregrosa, MSHP

Historic Preservation Planner

Meeting Date: June 19, 2019

Applicant: William Rowan, Architect

Application Number: H2019-0004

Address: #3 Lopez Lane

Description of Work

Renovations to main building and new dormer replacement. New gazebo with roof deck attached to side of main building with spiral staircase. New doors and renovations to accessory structures. Pool and deck reconfiguration.

Site Facts

The site under review is located at the end of Lopez Lane, where the main structure on the site is a frame vernacular single-family house listed as an altered-contributing resource to the historic district since 1982. The circa 1910 house is extremely altered as the south east portion of the gable roof was removed and a second floor was added and is called a "dormer" in the application. In addition, a one-story shed roof attached to the south side of the main house was removed. Staff has not been able to find approvals for such alterations, and as of 1972, the house configuration depicted in the 1962 Sanborn map was still in place. The front elevation of the main house is partially visible from the end of the lane, through a six-foot fence. On its south and east, the structure is surrounded by transient use structures.

On April 18, 2019, the Planning Board reviewed and approved the submitted plans for variance to exceed the maximum building coverage of 40% to 42%. Current building coverage is 37%. On May 28 the Commission motioned to postpone the submitted design.

Guidelines Cited on Review

- Guidelines for Roofing (page 26), specifically guideline 4.
- Guidelines for Dormers (page 27), specifically guidelines 2, 3, and 5.
- Guidelines for Additions (pages 37a-37k), specifically guidelines 1, 5, 6, 8, 9, 13, 14, 17, 21, 22, and 33.
- Guidelines for New Construction (pages 38a- 38q), specifically guidelines 1, 2, 5, 12, 18, and 21.

Staff Analysis

This staff report is for revised plans from a previous submittal. A Certificate of Appropriateness is under review for the replacement of an existing "dormer" which has altered the existing massing and roof form of an altered-contributing resource. The existing and new "dormer" has extended the first floor southeast wall. The design also includes the construction of an open side addition, at the same location as a historic one story-side addition used to be.

The new "dormer" will have the same width of the existing one, but will have two gable roofs at both ends, connected with a shed roof in the center. Windows on the first floor southeast elevation will be replaced with sliding doors.

The plan also includes renovations to non-historic accessory structures, including new windows and doors and the reconfiguration of the existing pool in order to accommodate the new open addition.

Consistency with Guidelines Cited Guidelines

This project proposes the replacement of an alteration to the main house, which has adversely affected character-defining features of a historic structure. With the current guidelines, the proposal will fail all cited regulations for additions and new construction. Moreover, the guidelines highly advise for the removal of non-historic additions that have altered character-defining features or that had changed original three-dimensional envelope of a building. During the last meeting, commissioners found the new proposed "dormer" to be a better design solution to what exists.

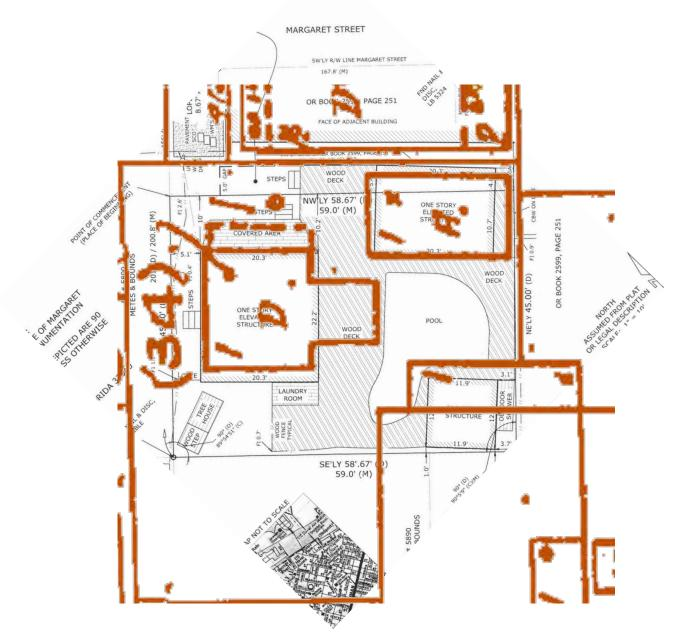
The proposed open side addition is located at the same location of a previous historic attached structure. Staff finds this addition to be conforming to cited guidelines.

An appropriate design will propose the reconstruction of the gable roof to its original form.



Aerial 1972 one-story gable roof with a one story shed attached to the south

Survey and 1962 Sanborn map



APPLICATION

HARC MAJOR PROJECTS CERTIFICATE OF APPROPRIATENESS

\$400 NON-REFUNDABLE BASE APPLICATION FEE - OTHER FEES MAY BE APPLICABLE



ADDRESS OF PROPOSED PROJECT:

City of Key West

1300 WHITE STREET KEY WEST, FLORIDA 33040

3 LOPEZ LANE

HARC COA# HARC 2019-0004	REVISION #	INITIAL & DATE WWW 2/27	
FLOOD ZONE	ZONING DISTRICT	BLDG PERMIT #	

A PRE-APPLICATION MEETING WITH HARC STAFF IS REQUIRED PRIOR TO SUBMITTAL

	MARK BROOK PHILLIPS	PHONE NUMBER 305 304 2020
OWNER'S MAILING ADDRESS:	800 FLEMING (REGR)	EMAIL
APPLICANT NAME:	WILLIAM ROWAN	PHONE NUMBER 305.394.4773
APPLICANT'S ADDRESS:	321 PEACON LANE	EMAIL wirowang anail.com
	KEY WEST, FL. 3304	0
APPLICANT'S SIGNATURE:	Mino Fr	DATE /28/19
ANY PERSON THAT MAKES CH	ANGES TO AN APPROVED CERTIFICATE OF APPROPRI	ATENESS MUST SUBMIT A NEW APPLICATION
WORK AND THE SUBMITTED PLANS, THE A PROJECT INCLUDES: REPLACEME PROJECT INVOLVES A CONTRIBUTION	THE CITY. THE APPLICANT FURTHER STIPULATES THAT SHOULD TION OF WORK, AS DESCRIBED HEREIN, AND IF THERE IS CONFAFOREMENTIONED DESCRIPTION OF WORK SHALL BE CONTROL OF WINDOWS RELOCATION OF A STRUCTURE OF STRUCTURE: YES NO INVOLVES OF THAT IS INDIVIDUALLY LISTED ON THE NATIONAL RECORDS.	LICTING INFORMATION BETWEEN THE DESCRIPTION OF LLING. JRE ELEVATION OF A STRUCTURE A HISTORIC STRUCTURE: YES NO
GENERAL:	CRIPTION INCLUDING MATERIALS, HEIGHT, DIMENSION	NS, SQUARE FOOTAGE, LOCATION, ETC.
GAZEBO. CON		
	CRIPTION INCLUDING MATERIALS, HEIGHT, DIMENSION STRUCT 10'x 12 STRUCTURE W/A EMO EMSTING SHED ROOF REPLA	TTOCHMENT TO BLOC, A
BUILDING A ; D	STRUCT 10'x 12 STRUCTURE W/A	TTOCHMENT TO ISLOC. A OE. RIENDVATE (ST / 2 THE FLOOR)
BUILDING A : D BUILDING B : A BUILDING C : A	end emsting shed roof repla	TTOCHMENT TO 13LDG, A OE, RIENDVATE (ST & 2 nd FLOOR) RIOR
BUILDING A : D BUILDING B : N MAIN BUILDING:	STRUCT 10'x 12 STRUCTURE W/A: EMO EMSTING SHED ROOF REPLA NEW DOORS - RENOVATE INTE	TTOCHMENT TO 13LDG, A OE, RIENDVATE (ST & 2 nd FLOOR) RIOR
BUILDING A ; D	STRUCT 10'x 12 STRUCTURE W/A: EMO EMSTING SHED ROOF REPLA NEW DOORS - RENOVATE INTE	TTOCHMENT TO 13LDG, A OE, RIENDVATE (ST & 2 nd FLOOR) RIOR
BUILDING A : D BUILDING B : N MAIN BUILDING:	STRUCT 10'x 12 STRUCTURE W/A: EMO EMSTING SHED ROOF REPLA NEW DOORS - RENOVATE INTE	TTOCHMENT TO 13LDG, A OE, RIENDVATE (ST & 2 nd FLOOR) RIOR

APPLICATIONS MUST BE SUBMITTED IN PERSON WITH HARD COPIES BY 3PM ON THE SCHEDULED DEADLINE PLEASE SEND AN ELECTRONIC COPY OF ALL DOCUMENTS TO HARC@CITYOFKEYWEST-FL.GOV

ACCESSORY STRUCTURE	(S):			
pada. 15	PENNATE			
PAVERS:			FENCES: •	
PAVERS @ E	entry (sik) (3c)	EXISTING NO WORK	
DECKS:			PAINTING:	
EXISTING DE	ces to be	e removed	ALL STRUCTURES WILL R	r repainte
AND NEW RE	TREP			
SITE (INCLUDING GRADING			POOLS (INCLUDING EQUIPMENT):	
LANDSCAPIN	g as ke	a virgo	EXISTING POOL TO BE DEC	DNFIGURELD
ACCESSORY EQUIPMENT	(GAS, A/C, VENTS, E	TC.):	OTHER:	
OFFICIAL USE ONLY:		HARC COM	MISSION REVIEW	EXPIRES ON:
MEETING DATE:	APPROVED	NOT APPROVE	EDDEFERRED FOR FUTURE CONSIDERATION	INITIAL:
MEETING DATE:	APPROVED	NOT APPROVE		INITIAL:
MEETING DATE:	APPROVED	NOT APPROVE	EDDEFERRED FOR FUTURE CONSIDERATION	INITIAL:
REASONS OR CONDITIONS:				
STAFF REVIEW COMMENTS:				
FIRST READING FOR DEMO:			SECOND READING FOR DEMO:	

THIS APPLICATION MAY BE REVIEWED BY PLANNING DEPARTMENT STAFF.

HARC CHAIRPERSON SIGNATURE AND DATE:

HARC STAFF SIGNATURE AND DATE:

HARC Certificate of Appropriateness: Demolition Appendix



INITIAL & DATE		
BLDG PERMIT #		

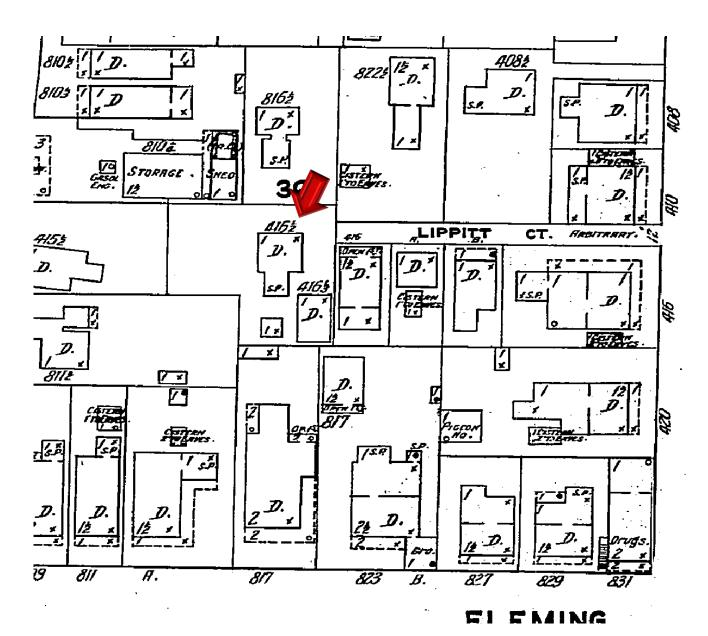
VEST EL ST	
ADDRESS OF PROPOSED PROJECT:	3 LOPEZ LANE
PROPERTY OWNER'S NAME:	MARK F BROOKS PHILLES
APPLICANT NAME:	WILLIAM ROWAN
Appropriateness, I realize that this project	and that the work shall conform to all applicable laws of this jurisdiction. By receiving a Certificate of it will require a Building Permit approval PRIOR to proceeding with the work outlined above and that a blication. I also understand that any changes to an approved Certificate of Appropriateness must be
	DETAILED PROJECT DESCRIPTION OF DEMOLITION
REMOVAL OF SH	ED DORMER ON MAIN STRUCTURE (BUILDING A)
CRITERIA	FOR DEMOLITION OF CONTRIBUTING OR HISTORIC STRUCTURES:
Before any Certificate of Appropriate must find that the following requirem	eness may be issued for a demolition request, the Historic Architectural Review Commission tents are met (please review and comment on each criterion that applies);
(1) If the subject of the application is a cirrevocably compromised by extreme de	contributing or historic building or structure, then it should not be demolished unless its condition is eterioration or it does not meet any of the following criteria:
(a) The existing condition of	of the building or structure is irrevocably compromised by extreme deterioration.
NOT APPLICA	DIE.
(2) Or explain how the building or struct	ure meets the criteria below:
(a) Embodies no distinctive city and is not a significant	e characteristics of a type, period, or method of construction of aesthetic or historic significance in the and distinguishable building entity whose components may lack individual distinction.

(b) Is not specif	ically associated with events that have made a significant contribution to local, state, or national histor
NOT	APPLICABLE
(c) Has no signi state or nation,	ficant character, interest, or value as part fo the development, heritage, or cultural characteristics of th and is not associated with the life of a person significant in the past.
	PPRICAPLE
(d) Is not the site	e of a historic event with significant effect upon society.
NOT	PPPULICHBUE
(e) Does not exe	emplify the cultural, political, economic, social, or historic heritage of the city.
N.	<u>~</u> ,
(f) Does not portr	ray the environment in an era of history characterized by a distinctive architectural style.
н.	A.
(g) If a part of or	related to a square, park, or other distinctive area, nevertheless should not be developed or preserved an based on the area's historic, cultural, natural, or architectural motif.
N . ,	

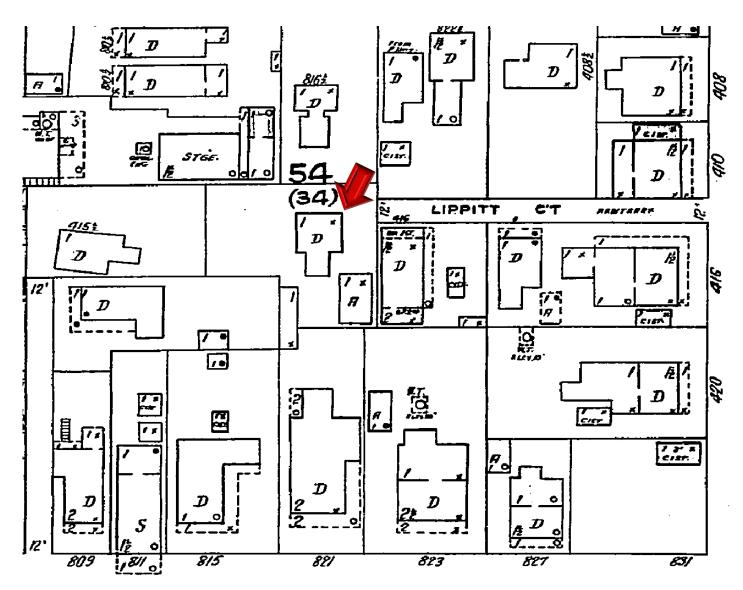
Nothing in this application is intended to alter the authority of the Building Official to condemn for demolition dangerous buildings,

	, <u>A</u> ,
(i) Has n	not yielded, and is not likely to yield, information important in history.
7	(. A.
	CRITERIA FOR REMOUTION OF NON CONTRIBUTION OF
commission shall n	CRITERIA FOR DEMOLITION OF NON-CONTRIBUTING OR NON-HISTORIC STRUCTURES: ia will also be reviewed by the Historic Architectural Review Commission for proposed demolitions. The lot issue a Certificate of Appropriateness that would result in the following conditions (please review and iterion that applies);
1) Removing buildings haracter is diminished	s or structures that are important in defining the overall historic character of a district or neighborhood so that the d.
	REPROPOSING TO RECONFIGURE THE EXISTING OPIC SHED ROOF.
2) Removing historic t	buildings or structures and thus destroying the historic relationship between buildings or structures and open space.
	ECONFIGURING THE DORNER WE HOPE TO PRING
BY RE	
TOY RELATED AND A STORE OF THE	ECONFIGURING THE DORNIER WE HOPE TO PARING EK AS A BRITTER BRUATION SHIP WITH THE REASTING C STRUCTURE. ic building or structure in a complex; or removing a building facade; or removing a significant later addition that is
HISTORY Removing an history portant in defining the	ECONFICURING THE DORNIER WE HOPE TO PICING EX AS A BRITISHE BRUATIONSHIP WITH THE EXISTING IC STRUCTURE.
HISTORY Removing an history portant in defining the	ECONFIGURING THE DORNING WE HOPE TO PRING EK AS A BRITTER BRUDTION SHIP WITH THE REASTING IC STRUCTURE. It building or structure in a complex; or removing a building facade; or removing a significant later addition that is e historic character of a site or the surrounding district or neighborhood. TORNER 18 NOT A SIGNIFICANT ADDITION THAT
Removing an historic portant in defining the SHED	ECONFIGURING THE DORNING WE HOPE TO PRING EK AS A BRITTER BRUDTION SHIP WITH THE REASTING IC STRUCTURE. It building or structure in a complex; or removing a building facade; or removing a significant later addition that is e historic character of a site or the surrounding district or neighborhood. TORNER 18 NOT A SIGNIFICANT ADDITION THAT

MARGARET STREET 50' R/W RIW LINES 8.67 ELEVATIONS ARE SHOWN IN PARENTHESES AND REFER TO MEAN SEA LEVEL NGVD (1929) 月0 FOUND TRON PIPE ? LOCATION 1986 94.68 (PEES) MER 50.0 1.50 TRACT 75.7 220 60'± 20.5 87' IRF 58.67 ONE STORY 88.00 (8.7) Wood Ferkes SPORCH OPEN 7.2 9.8 20.3 PORCH Wood 49 9.3 ONE STORY STORY FRAME (81) 4 10 FRAME Poo TRACTIV 33.25 Wood Deck FOUND IRON PIPE ? ONE STORY TRACT

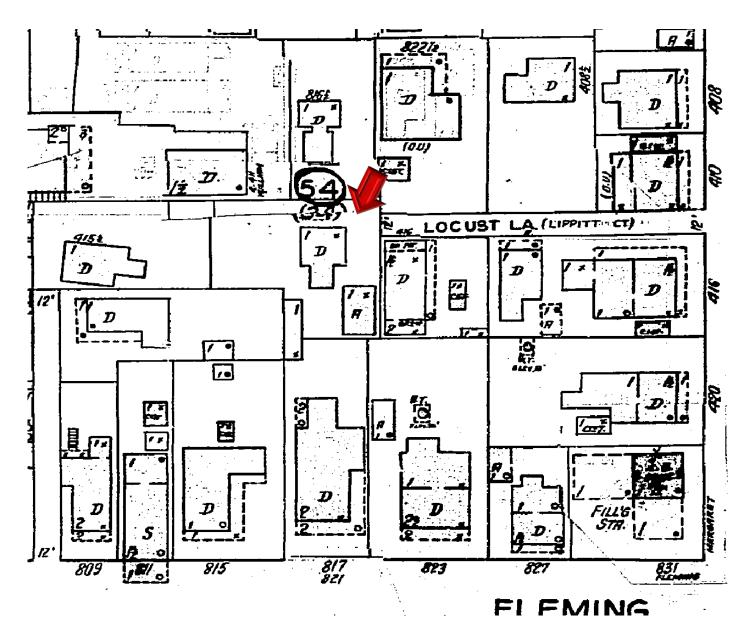


1912 Sanborn map

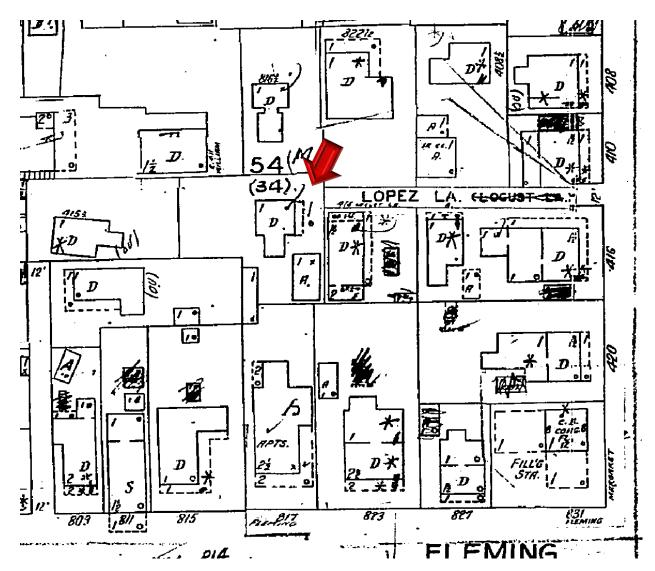


FLEMING

1926 Sanborn map



1948 Sanborn map





1962 Sanborn map

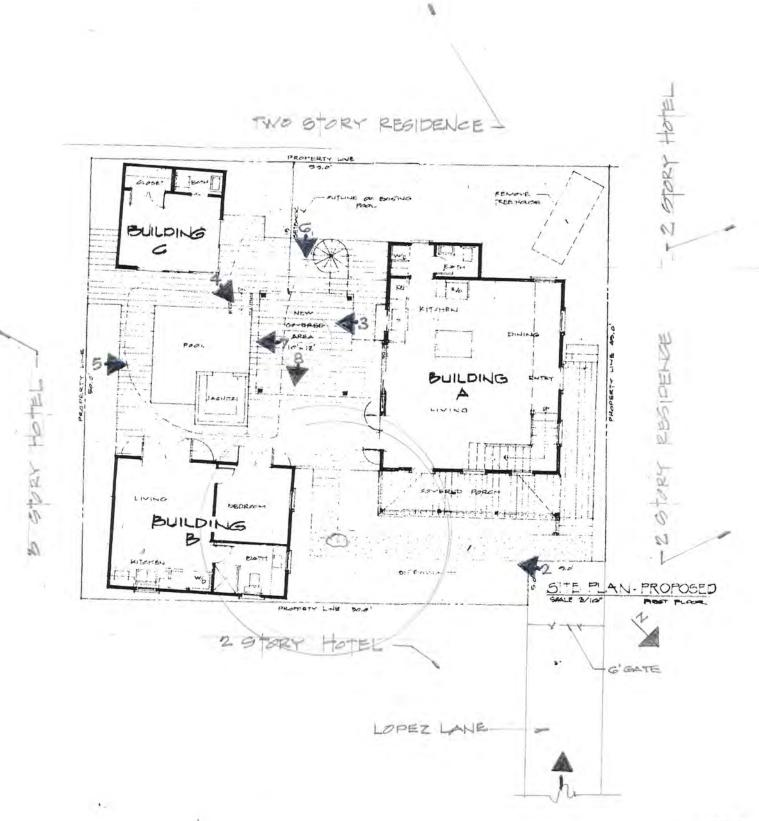
PROJECT PHOTOS



Main house at 3 Lopez Lane circa 1965. Monroe County Library.









ENTRY AT END OF



BLDG. B

BLDG. C -

BLDG. A -



4) YIEW LOOKING NORTH

3 VIEW LOOKING EAST

POOL HOUSE

blog c



- APPROX. LOCATION

OF PROPOSED STRUCTURE

-BLAG, A

4055

- PLOG B



VIEW &
15'ABOVE DECK
LOOKING SE.
APPROX, HT.
OF GOMEONE
STANDING ON
PROPOSED
STRUCTURE

3 STORY HOTEL

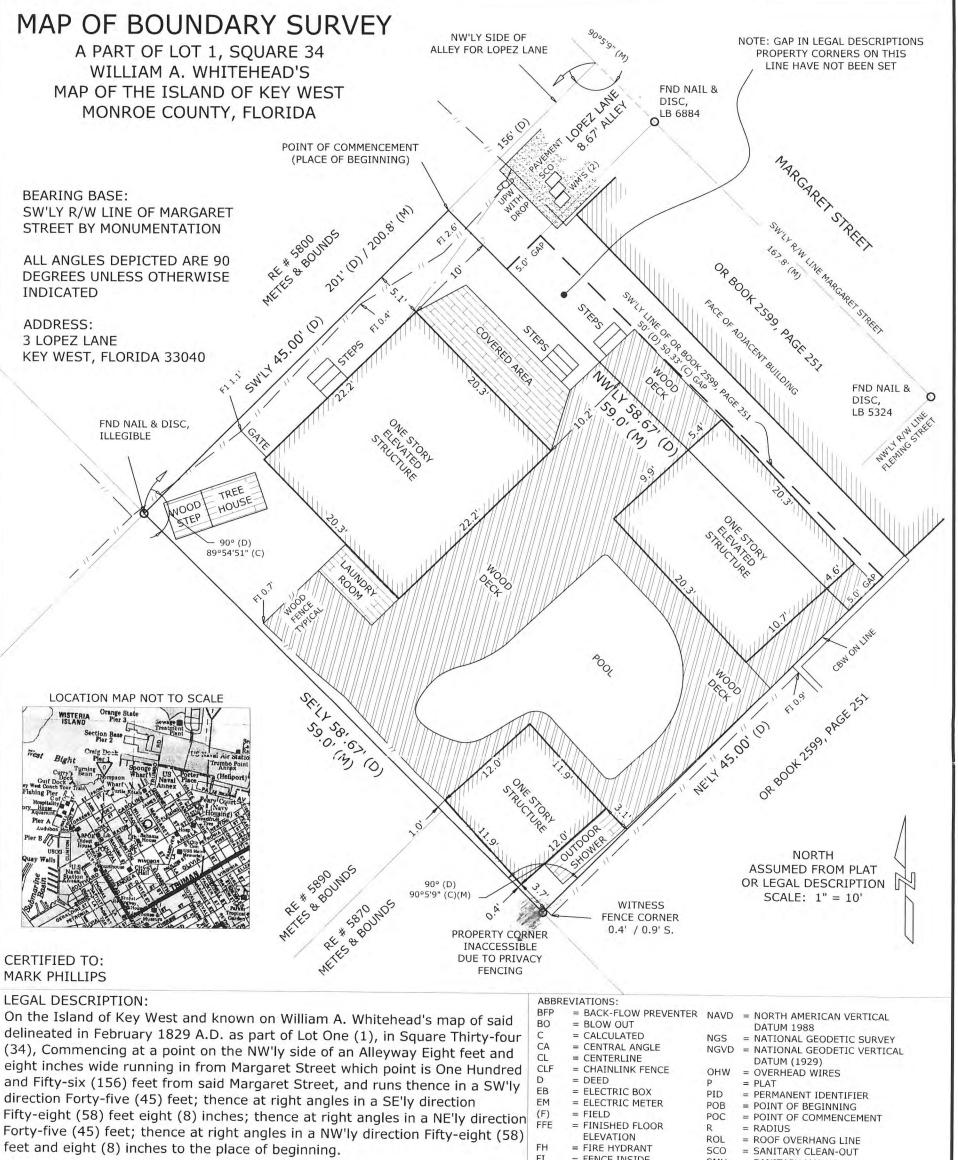
LELDG B



(8) VIEW @ 15' ABOVE POOL DECK LOOKING N.E. GAME AS PHOTO ABOVE

2 STORY ADJACENT IDEL

- ROOF OF BLAG. B



1.) THIS SURVEY WAS PERFORMED FOR THE SOLE AND EXCLUSIVE BENEFIT OF THE PARTIES LISTED HEREIN AND SHALL NOT BE RELIED UPON BY ANY OTHER ENTITY OR INDIVIDUAL WHOMSOEVER. LIKEWISE, ANY REUSE OF THIS SURVEY FOR ANY PURPOSE OTHER THAN WHICH WAS ORIGINALLY INTENDED, WITHOUT THE WRITTEN PERMISSION OF THE UNDERSIGNED SURVEYOR & MAPPER, WILL BE DONE SO AT THE RISK OF THE REUSING PARTY AND WITHOUT ANY LIABILITY TO THE UNDERSIGNED SURVEYOR & MAPPER. 2.) LEGAL DESCRIPTIONS HAVE BEEN FURNISHED BY THE CLIENT OR HIS/HER REPRESENTATIVE. PUBLIC RECORDS HAVE NOT BEEN RESEARCHED BY THE SURVEYOR TO DETERMINE THE ACCURACY OF THESE DESCRIPTIONS NOR HAVE ADJOINING PROPERTIES BEEN RESEARCHED TO DETERMINE OVERLAPS OR HIATUS. 3.) THIS SURVEY DOES NOT PURPORT TO SHOW OWNERSHIP OF WALLS OR FENCES ALONG PROPERTY LINES.

4.) ADDITIONS OR DELETIONS TO THIS SURVEY MAP BY OTHER THAN THE SIGNING PARTY OR PARTIES IS PROHIBITED WITHOUT WRITTEN CONSENT OF THE SIGNING PARTY OR PARTIES. 5.) FOUNDATIONS BENEATH THE SURFACE ARE NOT SHOWN. 6.) MEASURED DIMENSIONS EQUAL PLATTED OR DESCRIBED DIMENSIONS UNLESS INDICATED OTHERWISE.

1"=10" FIELD WORK 10/19/18 REVISION -/-/-SHEETS: 1 OF 1

DRAWN BY: GF SIGNED CHECKED BY: RER INVOICE NO.: 18101507

I HEREBY CERTIFY THAT THIS SURVEY WAS MADE UNDER MY RESPONSIBLE CHARGE AND MESTS THE STANDARDS OF PRACTICE AS SET FORTH BY THE FLORIDA BOARD OF PROFESSIONAL SURVEYORS AND MAPPERS IN CHAPTER 5J-17, FLORIDA ADMINISTRATIVE CODE, PURSUANT TO SECTION 472.027, FLORIDA STATUTES. THIS SURVEY, WHEN SCHEDULE B HAS BEEN PROVIDED MEETS THE PROVISIONS OF FLORIDA ENDORSEMENT FORM 9, SUBPARAGRAPH 1(B) 1(SETBACKS), 1(B)3(ENCROACHMENTS), & 1(B)4(EASEMENTS), SCHEDULE "B" HAS NOT BEEN PROVIDED. Phelier

ROBERT E. REECE PROFESSIONAL SURVEYOR AND MAPPER FLORIDA LICENSE NO. LS 5632

NOT VALID WITHOUT THE SIGNATURE AND THE ORIGINAL RAISED SEAL OF A FLORIDA SURVEYOR AND MAPPER

ВО	= BLOW OUT		DATUM 1988
C	= CALCULATED	NGS	= NATIONAL GEODETIC SURVEY
CA	= CENTRAL ANGLE	NGVD	
CL	= CENTERLINE	NOVD	THE GEODETIC VENTIONE
CLF	= CHAINLINK FENCE	OHW	DATUM (1929) = OVERHEAD WIRES
D	= DEED	P	= PLAT
EB	= ELECTRIC BOX	PID	= PERMANENT IDENTIFIER
EM	= ELECTRIC METER	POB	
(F)	= FIELD	POC	= POINT OF BEGINNING
FFE	= FINISHED FLOOR	R	= POINT OF COMMENCEMENT
	ELEVATION	ROL	= RADIUS
FH	= FIRE HYDRANT		= ROOF OVERHANG LINE
FI	= FENCE INSIDE	SCO	= SANITARY CLEAN-OUT
FO	= FENCE OUTSIDE	SMH	= SANITARY MANHOLE
FOL	= FENCE ON LINE	SV	= SEWER VALVE
GI	= GRATE INLET	TOB	= TOP OF BANK
555	= GROUND LEVEL	TOS	= TOE OF SLOPE
GW	= GUY WIRE	UPC	= UTILITY POLE CONCRETE
L	= ARC LENGTH	UPM	= UTILITY POLE METAL
LE		UPW	= UTILITY POLE WOOD
LP	= LOWER ENCLOSURE	WDF	= WOOD FENCE
LS	= LIGHT POLE	WM	= WATER METER
	= LANDSCAPING	WV	= WATER VALVE
M	= MEASURED		
MHWL	= MEAN HIGH WATER LINE		
TNIEC N	IOT TO SCALE	^	
	IOT TO SCALE	V _	
	ED LOT LINES — —		10
	LASTIC FENCE -		-0
	WOOD FENCE — // — // –	- 11:	UTILITY POLE WOOD
CHAIL	N LINK FENCE -	1	O LITH ITY DOLE COME OF



OVERHEAD WIRES

CHAIN LINK FENCE -O-

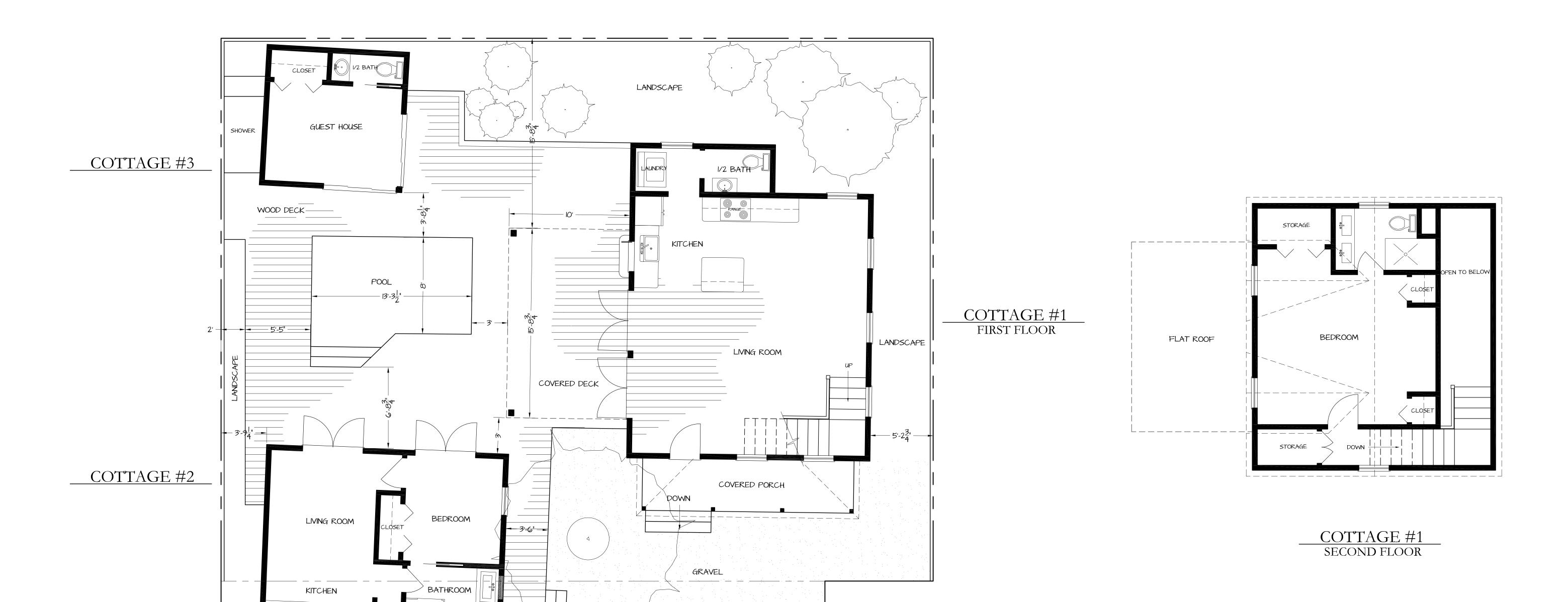
REECE & ASSOCIATES

UTILITY POLE CONC.

PROFESSIONAL SURVEYOR AND MAPPER, LB 7846

127 INDUSTRIAL ROAD, BIG PINE KEY, FL 33043 OFFICE (305) 872 - 1348 FAX (305) 872 - 5622

REVISED DESIGN

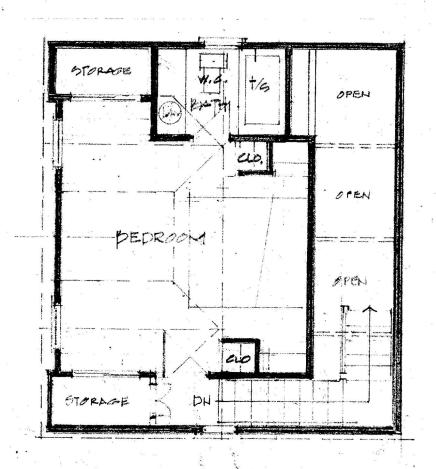


PROPOSED SITE / FLOOR PLAN
1/4" = 1'-0"

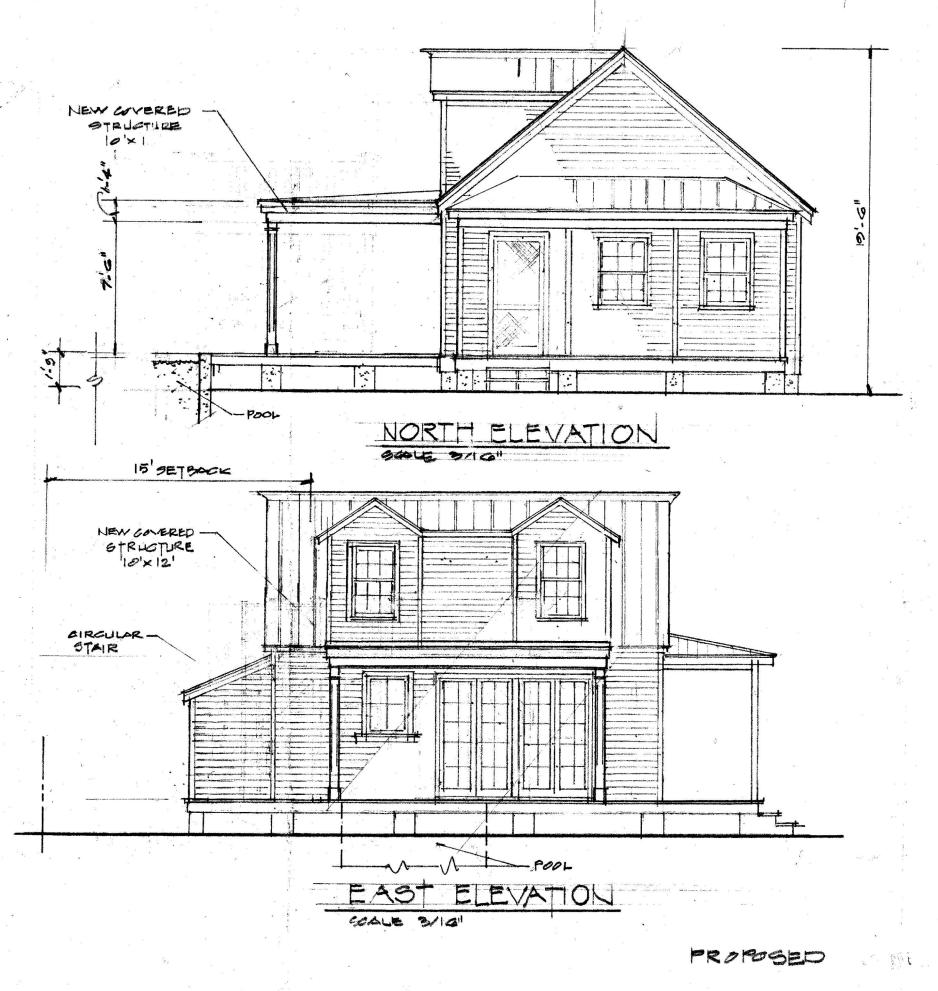
DOWN

A-3 4 OF 10





SOLE 3/10" SECOND FLE.



KENDYATON'N

WILLIAM ROWAN ARCHITECTURE MEMCONIAME NOTWEST, PROPERTY MEMCONIAME FROMEN APPROPER

Project Nº:


Date: 10-1-18

ox

PREVIOUSLY SUBMITTED DESIGN

RESIDENTIAL UPGRADES PHILLIPS RESIDENCE

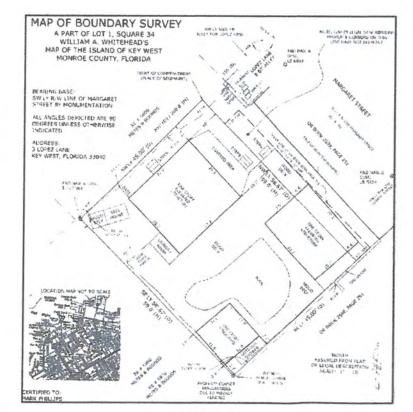
#3 LOPEZ LN. KEY WEST, FLORIDA 33040



VIEW OF COTTAGE #1



FRONT VIEW OF COTTAGE #1



SURVEY



PROPOSED AREA OF CONSTRUCTION

SITE LOCATION

	SHEET INDEX	
NO.	DESCRIPTION	
1	SITE PLAN, SURVEY, SITE DATA, NOTES	
2	PROPOSED FLOOR PLAN	
3	EXISTING ELEVATIONS	
4	EXISTING ELEVATIONS	

GENERAL NOTES

All work shall comply with the 2017 6th edition Florida Building Code, latest edition, and all applicable laws, codes and ordinances of the city, county, and the state of Florida. In the city of Key West, applicable Codes forming the

basis of this design and compliance requirements for the contractor include:

BUILDING: Florida Building Code, 2017

ELECTRICAL: National Electrical Code, 2017 PLUMBING: Florida Building Code (Plumbing), 2017 MECHANICAL: Florida Building Code (Mech.), 2017 LP Gas Code, 2017 edition (NFPA 58)

This project is designed in accordance with A.S.C.E. 7-16 to resist wind loads of 180 mph (gusts) (Exposure C.)

PROJECT DATA	#4 LOPEZ L	ANE	FLOOD: A	E-6	ZONE: H	MDR	
	PROPOSE	D	EXISTING		ALLOWED		VARIANCE
RE NO	00005690-000100						
SETBACKS:							1
FRONT	35		35'		10.		NO
SIDE	2.75'		2.75		5'		NO
SIDE	358		358		5'		NO
REAR	35		35		15'		NO
LOT SIZE	2,655 S.F.		2,655 S.F.		6,000 S.F. MIN.		NO
BUILDING COVERAGE	1,113 S.F.	42%	988 S.F.	37%	1062 S.F.	40%	YES
BUILDING HEIGHT	18.5		18.5		30'		NO
IMPERVIOUS AREA	1,361 S.F.	51%	1,326 S.F.	50%	1,593 S.F.	60%	NO
OPEN SPACE	735 S.F.	27%	500 S.F.	19%	929 S.F. MIN.	35%	NO

RESIDENTIAL UPGRADES
PHILLIPS RESIDENCE
#3 LOPEZ LN. KEY WEST, PLORIDA 3304

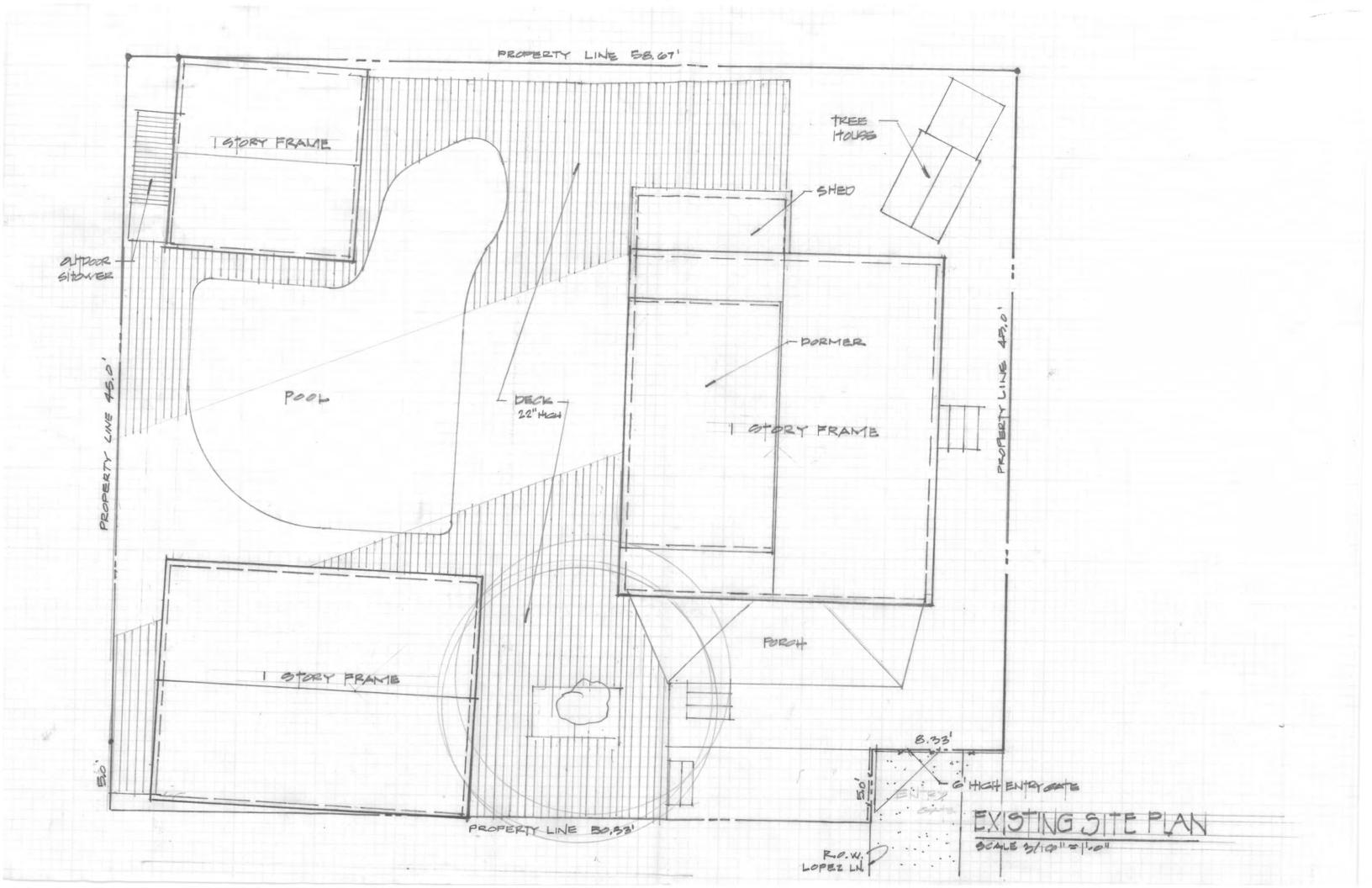
LLIAM ROWA ARCHITECTURE

>

PROJECT NO

PATE . 11-30-2018

OF 4









EAST ELEVATION

EXISTING

RESIDENTIAL UPGRADES
PHILLIPS RESIDENCE
#3 LOPEZ LN. KEY WEST, FLORIDA 33040

W I L L I A M ROWA N

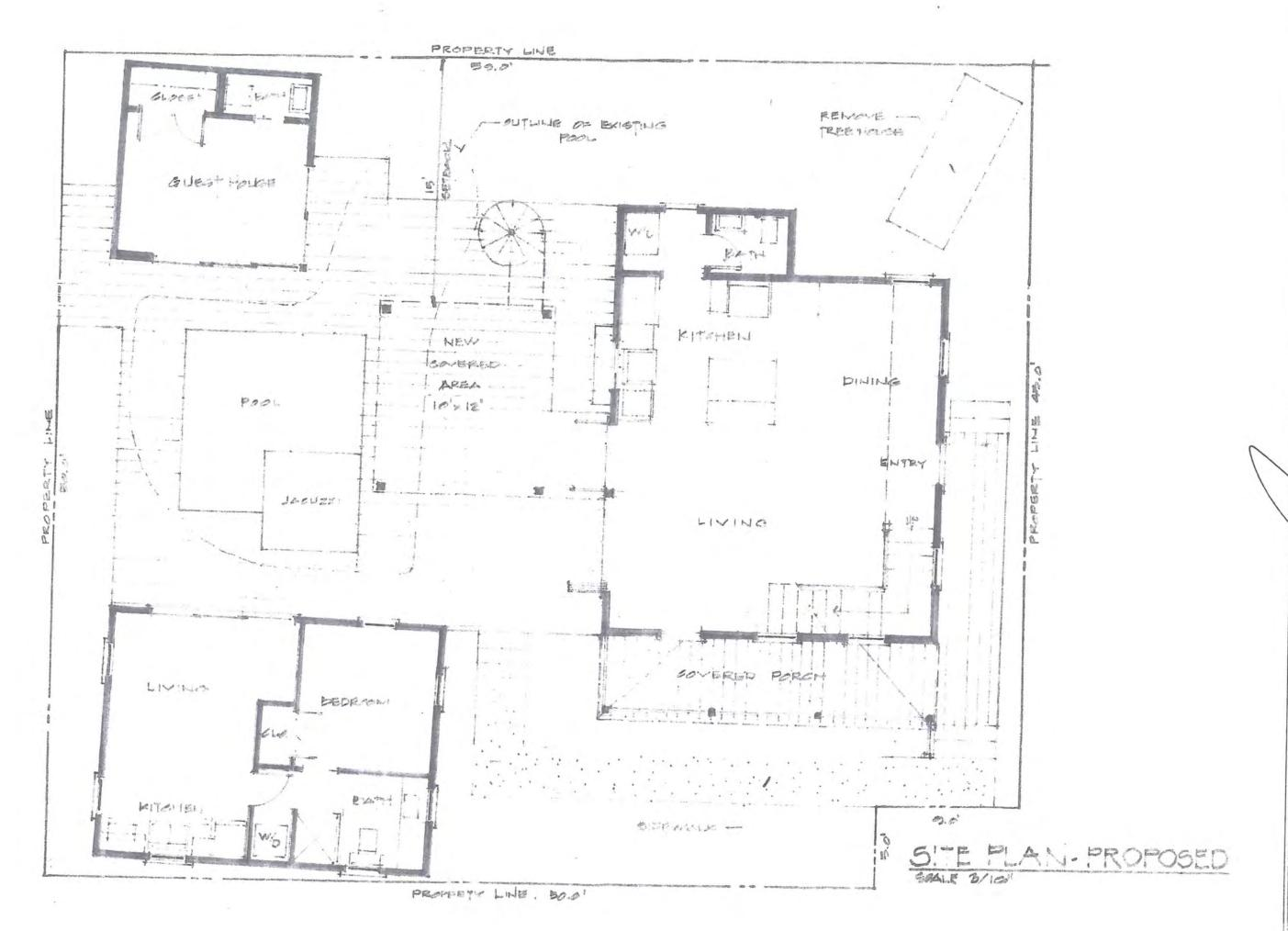
SIN PRACONLANE
RECONSTANTS
SES 2750-1770
FLORIDA LICHISER ANADITS
SES 2750-1770
SES 2750-1770
FLORIDA LICHISER ANADITS
FLORIDA LICHIST
FLORIDA LICHIST
FLORIDA LICHIST
FLORIDA LICHIST
FLORIDA LICHIST
FLORIDA LICHIST
FLORIDA

PROJECT NO:

DATE : 1-15-2019

3

3 OF 4



33040 RESIDENTIAL UPGRADES
PHILLIPS RESIDENCE
#3 LOPEZ LN. KEY WEST, FLORIDA 3304

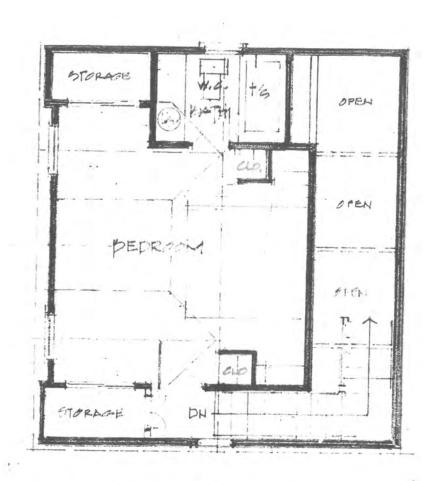
I L L I A M ROWA MACHITECTURE
FLOREDA LICENSE ARBEITA

321 PEACON L 305 296 3784 M

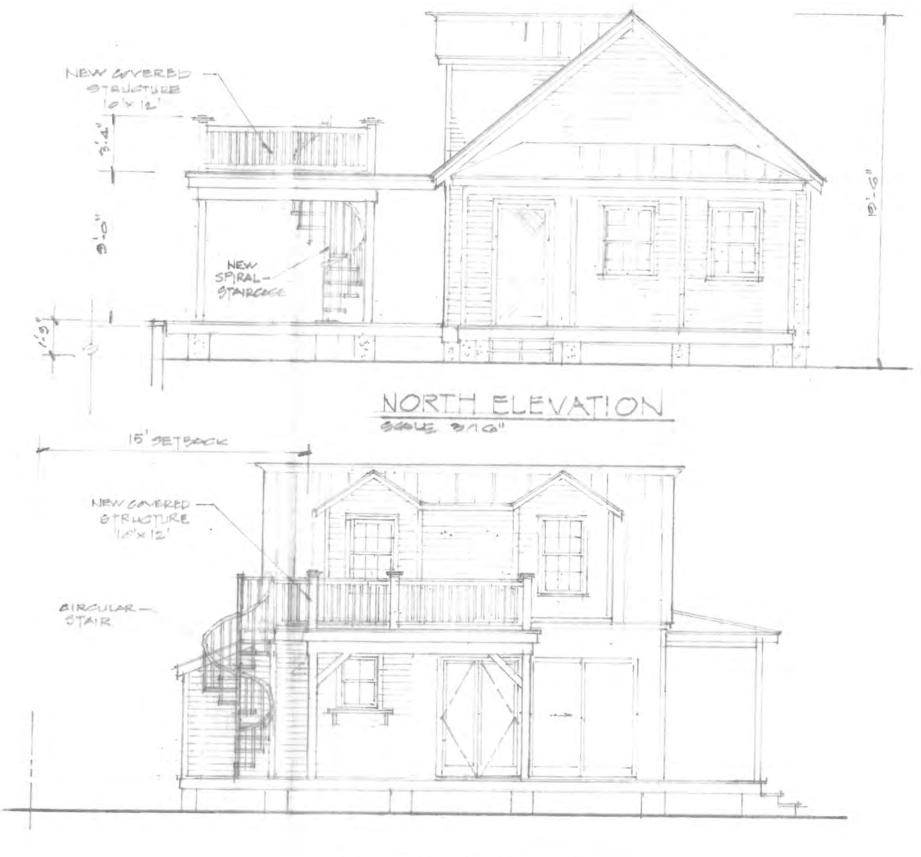
PROJECT NO :

DATE 11-30-2018

2 20=4



COTTAGE #!



EAST ELEVATION

PROPOSED

RENDVATION - REMODEL

2 LOFFIZ H. KEY WEST F.

WILLIAM ROWA AND WANT PROPERTY PROPERTY

Project NP:

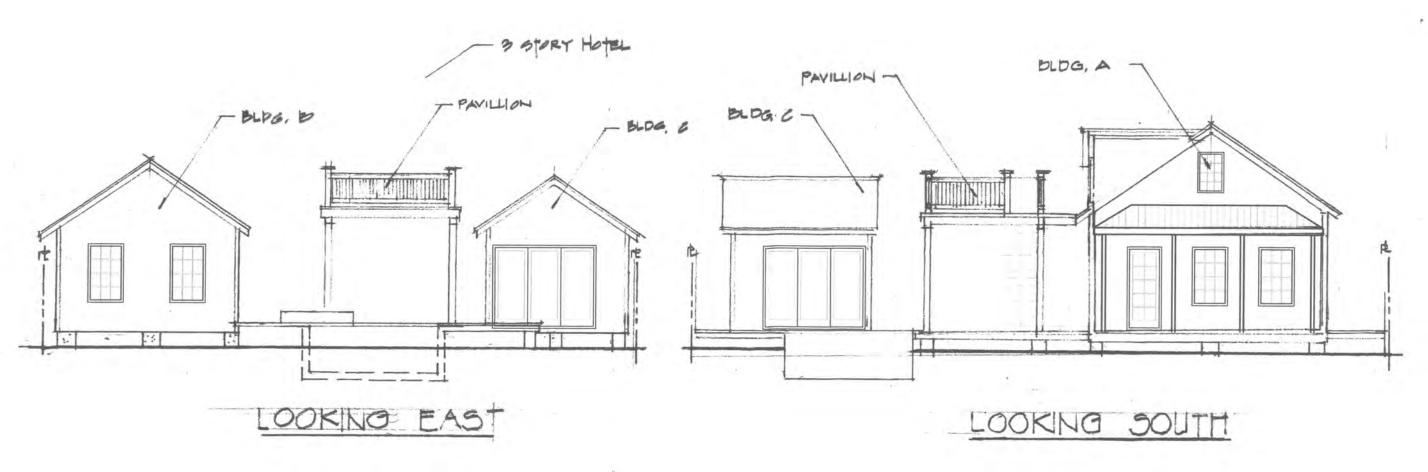
Date: 10-1-18

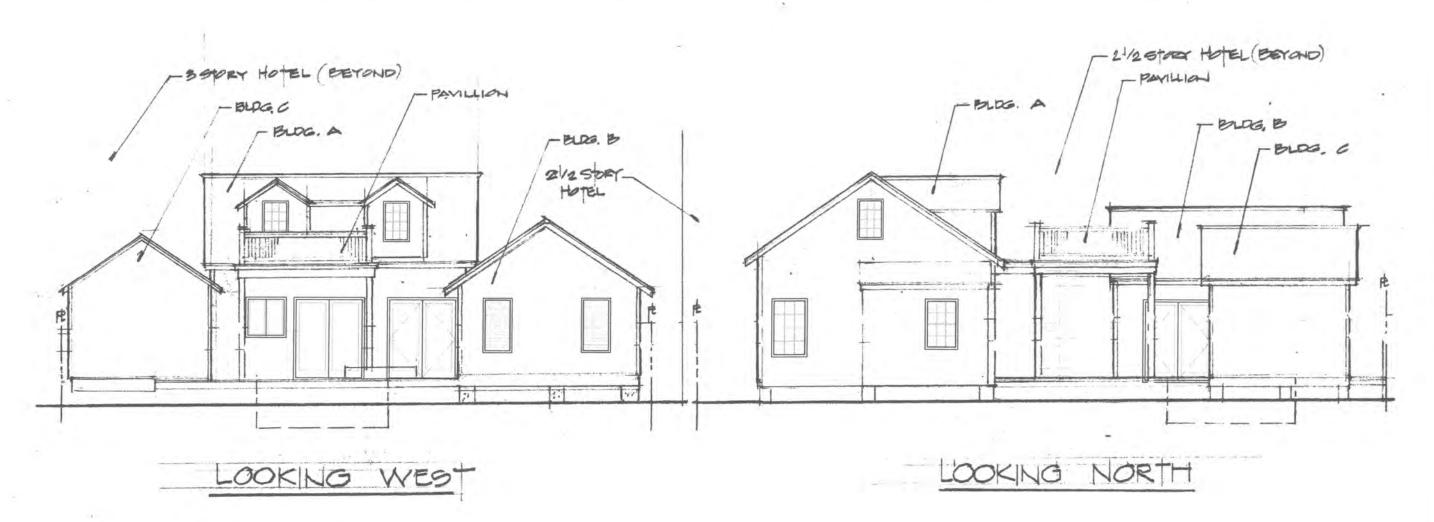
OK

PROJECT NO

DATE 4-1 1-2019

1 0 = 1





The Historic Architectural Review Commission will hold a public meeting at <u>5:30 p.m., May 28, 2019 at City</u> <u>Hall, 1300 White Street</u>, Key West, Florida. The purpose of the hearing will be to consider a request for:

RENOVATIONS TO MAIN BUILDING AND NEW DORMER REPLACEMENT. NEW GAZEBO WITH ROOF DECK ATTACHED TO SIDE OF MAIN BUILDING WITH SPIRAL STAIRCASE, NEW DOORS AND RENOVATIONS TO ACCESSORY STRUCTURES. POOL AND DECK RECONFIGURATION. DEMOLITION OF SHED DORMER.

#3 LOPEZ LANE

Applicant – William Rowan, Architect Application #H2019-0004

If you wish to see the application or have any questions, you may visit the Planning Department during regular office hours at 1300 White Street, call 305-809-3973 or visit our website at www.citvofkeywest-fl.gov.

THIS NOTICE CAN NOT BE REMOVED FROM THE SITE UNTIL HARC FINAL DETERMINATION

ADA ASSISTANCE: It is the policy of the City of Key West to comply with all requirements of the Americans with Disabilities Act (ADA). Please call the TTY number at 800-955-8771 or 800-955-8770 (Voice) or the ADA Coordinator at 305-809-3811 at least five business days in advance for sign language interpreters, assistive listening devices, or materials in accessible format.

PROPERTY APPRAISER INFORMATION



Disclaimer

The Monroe County Property Appraiser's office maintains data on property within the County solely for the purpose of fulfilling its responsibility to secure a just valuation for ad valorem tax purposes of all property within the County. The Monroe County Property Appraiser's office cannot guarantee its accuracy for any other purpose. Likewise, data provided regarding one tax year may not be applicable in prior or subsequent years. By requesting such data, you hereby understand and agree that the data is intended for ad valorem tax purposes only and should not be relied on for any other purpose.

By continuing into this site you assert that you have read and agree to the above statement.

Summary

Parcel ID 00005690-000100
Account# 1005894
Property ID 1005894
Millage Group 10KW

Location 3 LOPEZ Ln, KEY WEST

Address

 Legal
 KW PT LOT 1 SQR 34 OR609-133 OR617-259 OR650-142 OR650- 147/48 OR991-833/34

 Description
 OR991-835/36Q/C OR1373-1067/1068 OR1373-1069/70Q/C OR1396-915/917Q/C OR1911

17/18Q/C OR1969-2374(LG)

(Note: Not to be used on legal documents.)

Neighborhood 6108

Property Class SINGLE FAMILY RESID (0100) Subdivision

Sec/Twp/Rng 06/68/25 Affordable No

Housing



Owner

 PHILLIPS MARK
 PHILLIPS BROOKS

 809 Fleming St
 809 Fleming St

 Key West FL 33040
 Key West FL 33040

Valuation

	2018	2017	2016	2015
+ Market Improvement Value	\$152,896	\$152,896	\$126,148	\$123,090
+ Market Misc Value	\$15,118	\$15,118	\$15,117	\$12,664
+ Market Land Value	\$402,289	\$402,289	\$485,844	\$435,897
= Just Market Value	\$570,303	\$570,303	\$627,109	\$571,651
= Total Assessed Value	\$570,303	\$570,303	\$599,447	\$544,952
- School Exempt Value	\$0	\$0	\$0	\$0
= School Taxable Value	\$570.303	\$570,303	\$627.109	\$571.651

Land

Land Use	Number of Units	Unit Type	Frontage	Depth	
SFR LANE (01LN)	2,639.00	Square Foot	45	58	

Buildings

Building ID 358

Depreciation %

Style
Building Type S.F.R. - R1 / R1
Gross Sq Ft 1879
Finished Sq Ft 994
Stories 3 Floor
Condition AVERAGE
Perimeter 222
Functional Obs
Economic Obs 0

Interior Walls WALL BD/WD WAL

Exterior Walls ABOVE AVERAGE WOOD with 33% WD FRAME

Year Built 1933 EffectiveYearBuilt 1989 Foundation WD CONC PADS

Roof Type GABLE/HIP
Roof Coverage MIN/PAINT CONC
Flooring Type CONC S/B GRND
Heating Type NONE with 0% NONE

Bedrooms 1 Full Bathrooms 2 Half Bathrooms 0 Grade 550 Number of Fire PI 0

				Humber
Code	Description	Sketch Area	Finished Area	Perimeter
FHS	FINISH HALF ST	460	0	86
FLA	FLOOR LIV AREA	994	994	222
OPU	OP PR UNFIN LL	291	0	112
OPF	OP PRCH FIN LL	102	0	46
SBF	UTIL FIN BLK	32	0	24
TOTAL	·	1.879	994	490

Yard Items

Description	Year Built	Roll Year	Quantity	Units	Grade
UTILITY BLDG	1942	1943	1	96 SF	1
RES POOL	1975	1976	1	287 SF	4
WOOD DECK	1975	1976	1	325 SF	1
WALL AIR COND	1983	1984	1	1 UT	1
FENCES	1996	1997	1	80 SF	2

Sales

Sale Date	Sale Price	Instrument	Instrument Number	Deed Book	Deed Page	Sale Qualification	Vacant or Improved
1/21/2004	\$620,000	Warranty Deed		1969	2374	Q - Qualified	Improved
9/1/1995	\$1	Warranty Deed		1373	1067	M - Unqualified	Improved
10/1/1986	\$1	Warranty Deed		991	833	M - Unqualified	Improved
2/1/1969	\$4,800	Conversion Code		650	147	Q - Qualified	Improved

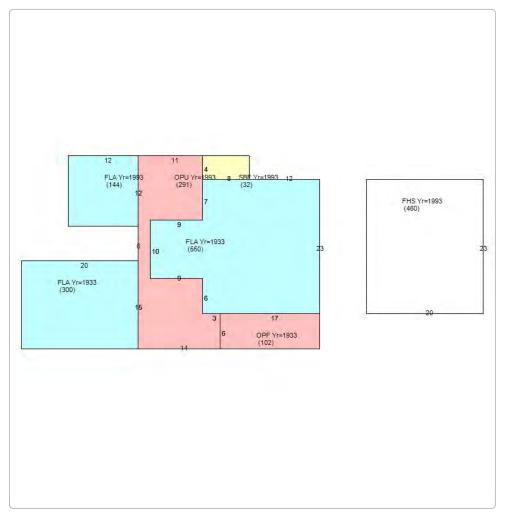
Permits

Notes ♦	Permit Type ◆	Amount ♦	Date Completed 🗢	Date Issued 🕏	Number ♦
REPLACE DAMAGED 200 AMP SERVICE	Commercial	\$1,500	6/17/2008	6/17/2008	0800002187
FENCE	Commercial	\$225	12/1/1997	5/1/1996	9601925

View Tax Info

View Taxes for this Parcel

Sketches (click to enlarge)



Photos





Мар



TRIM Notice

Trim Notice

2018 Notices Only

 $\textbf{No data available for the following modules:} \ Commercial \ Buildings, \ Mobile \ Home \ Buildings, \ Exemptions.$

The Monroe County Property Appraiser's office maintains data on property within the County solely for the purpose of fulfilling its responsibility to secure a just valuation for ad valorem tax purposes of all property within the County. The Monroe County Property Appraiser's office cannot guarantee its accuracy for any other purpose. Likewise, data provided regarding one tax year may not be applicable in prior or subsequent years. By requesting such data, you hereby understand and agree that the



Last Data Upload: 5/6/2019 5:27:32 AM

Version 2.2.16