

Historic Architectural Review Commission Staff Report for Item 5

To: Chairman Bryan Green and Historic Architectural Review

Commission Members

From: Enid Torregrosa, MSHP

Historic Preservation Planner

Meeting Date: July 24, 2019

Applicant: Matthew Stratton, Architect

Application Number: H2019-0025

Address: #533 Petronia Street

Description of Work

Revisions to previously approved plans. Relocation of house 11"-6" forward on site. Add three feet to back side rear addition. Reconstruction of front porch including wood frame floor, wood posts, and beam. Relocate pool cabana to rear and enlarge.

Site Facts

The house under review is a contributing resource to the historic district. Build circa 1920, the house exhibits many alterations, particularly on its rear and side elevations. The frame vernacular house sits on the north side in the middle of the 500 block. No original windows or doors had survived. On May 28, 2019, the Commission approved submitted plans for renovations, a new cabana, pool, and site improvements

Guidelines and Ordinance Cited on Review

- Guidelines for Entrances, porches and doors (pages 32-33), specifically guidelines 3, 4 and 7.
- Foundations (page 34), specifically guideline 4.
- Guidelines for Additions (pages 37a-37k), specifically guidelines 1, 6, 11, 12, 13, 14, 19, and 22.
- New construction (pages 38a-38q), specifically guidelines 1, 2, 14, 17, 18, 22, and 23.
- Guidelines for outbuildings (pages 40-41), specifically guidelines 1, 3, 9, 10 and 11.

• Chapter 102- Section 252- Requirements precedent to relocation.

Staff Analysis

A Certificate of Appropriateness is under review for revisions to a previously approved COA. The revised plan includes the reconstruction of the front porch with traditional materials, which is an appropriate design solution. The plan also includes the relocation of the house approximately 11'-6" towards the front yard and new concrete piers.

The plan also proposes the enlargement of an approved rear addition and relocation of a new cabana- storage to the rear of the house.

Consistency with Cited Guidelines

It is staff's opinion that the proposed design conforms the stated guidelines and ordinance. The house will be relocated behind the existing front setback of both surrounding historic houses. The proposed renovations to the front porch will bring this character defining space to traditional materials and design.

The proposed relocation of the ancillary structure to the rear portion of the lot creates a more appropriate scheme, as it will not be visible from the street. Staff finds the proposed footprint enlargement of the rear addition to be harmonious with the existing historic house and surrounding buildings; the structure will be lower in height and will not detract from the historic urban fabric. In conclusion, staff finds the proposed revisions to be consistent with HARC regulations.

APPLICATION

HARC MAJOR PROJECTS CERTIFICATE OF APPROPRIATENESS

\$400 NON-REFUNDABLE BASE APPLICATION FEE - OTHER FEES MAY BE APPLICABLE



City of Key West

1300 WHITE STREET KEY WEST, FLORIDA 33040

HARC COA #	REVISION #	INITIAL & DATE	
H2019-0028	5		
FLOOD ZONE	ZONING DISTRICT	BLDG PERMIT #	

A PRE-APPLICATION MEETING WITH HARC STAFF IS REQUIRED PRIOR TO SUBMITTAL

ADDRESS OF PROPOSED PROJECT:	533 PETROPIA ST.	
NAME ON DEED:	ETGIC TEVES & SCOTT BURAU	PHONE NUMBER
OWNER'S MAILING ADDRESS:	533 PETRONIA ST.	EMAIL
	KEY WEST, PL 33040	
APPLICANT NAME:	MATTHEW STRATTON	PHONE NUMBER 305) 923-9670
APPLICANT'S ADDRESS:	3801 FLAGLETE AVE.	MSTRATTOMARCHITECT & GMAIL
	KEY WEST, FL 33040	
APPLICANT'S SIGNATURE:	Matthew South	DATE /24/19
ANY PERSON THAT MAKES CHANG	GES TO AN APPROVED CERTIFICATE OF APPROPRIA	TENESS MUST SUBMIT A NEW APPLICATION
	IGLY MAKES A FALSE STATEMENT IN WRITING AND WITH THE	
	TY SHALL BE GUILTY OF A MISDEMEANOR OF THE SECOND D	
	EDGES THAT THE SCOPE OF WORK AS DESCRIBED IN THE A	
	CITY. THE APPLICANT FURTHER STIPULATES THAT SHOULD	
	N OF WORK, AS DESCRIBED HEREIN, AND IF THERE IS CONFL	
	REMENTIONED DESCRIPTION OF WORK SHALL BE CONTROLI	
PROJECT INCLUDES: REPLACEMENT	OF WINDOWS KELOCATION OF A STRUCTU	RE LEVATION OF A STRUCTURE
PROJECT INVOLVES A CONTRIBUTING	STRUCTURE: YES VO NO INVOLVES A	HISTORIC STRUCTURE: YES V NO
PROJECT INVOLVES A STRUCTURE THA	AT IS INDIVIDUALLY LISTED ON THE NATIONAL REG	ISTER: YES NO
DETAILED PROJECT DESCRI	PTION INCLUDING MATERIALS, HEIGHT, DIMENSION	S, SQUARE FOOTAGE, LOCATION, ETC.
GENERAL: REVISION TO	MAY 28, 2019 HARC APPLE	WAL
MAIN BUILDING: MOUT FAR	WARD ON SITE 11-6" ADD	n 2'th park ciar at
PERE ADDITION.	RECONSTRUCT FRONT POPC	W W WARD FROME FINE
		THOUSE FLOOR,
WOOD POSTS AND BE	- part	
DEMOLITION (PLEASE FILL OUT AND AT	TACH DEMOLITION APPENDIX):	
REMOVE MASON	BY PORCH FLOOR & COLUMN	NBASES

APPLICATIONS MUST BE SUBMITTED IN PERSON WITH HARD COPIES BY 3PM ON THE SCHEDULED DEADLINE PLEASE SEND AN ELECTRONIC COPY OF ALL DOCUMENTS TO HARC@CITYOFKEYWEST-FL.GOV

ACCESSORY STRUCTUR	RE(S): PETACATE	Demanuciv Approved care	low name
TO PEAK	2 AND EMAPO	PREVIOUSLY APPROVED CABAMA EF FROM 99 SF TO 145 SF	POOL BATH
PAVERS:		FENCES:	
DECKS: REDUCE POOL FROM	REAR DECK A.	POUMD PAINTING:	
SITE (INCLUDING GRADIN		POOLS (INCLUDING EQUIPMENT): ENLAR	GE PREVIOUSLY
		APPROVED POOL FROM 6	'X14' TO
ACCESSORY EQUIPMENT	(GAS, A/C, VENTS, ETC.):	OTHER:	
OFFICIAL USE ONLY:	HA	ARC COMMISSION REVIEW	EXPIRES ON:
MEETING DATE: MEETING DATE:	APPROVEDNOT	APPROVEDDEFERRED FOR FUTURE CONSIDERATION	
MEETING DATE:	110000000000000000000000000000000000000	APPROVEDDEFERRED FOR FUTURE CONSIDERATION	INITIAL:
REASONS OR CONDITIONS:	APPROVEDNOT	APPROVEDDEFERRED FOR FUTURE CONSIDERATION	N
STAFF REVIEW COMMENTS:	House is 1	listed an contributing.	

THIS APPLICATION MAY BE REVIEWED BY PLANNING DEPARTMENT STAFF.

HARC Certificate of Appropriateness: Demolition Appendix



HARC COA #	INITIAL & DATE			
ZONING DISTRICT	BLDG PERMIT #			

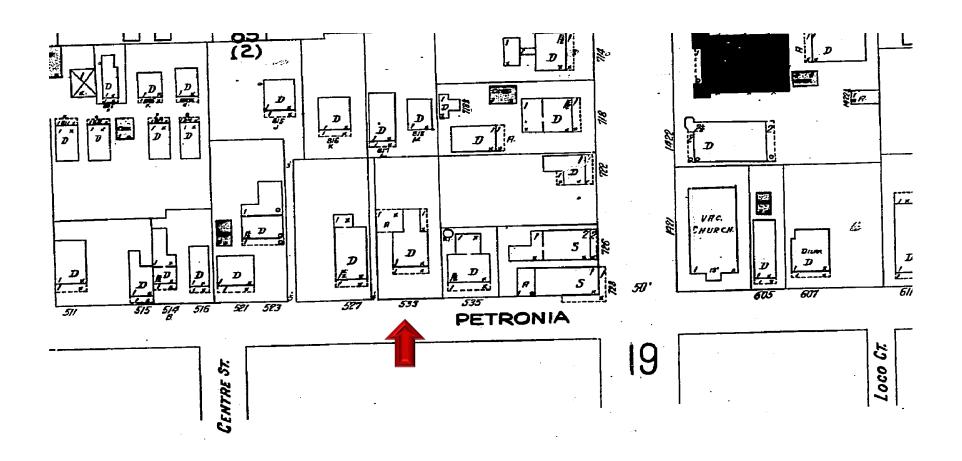
PESLICATION					
ADDRESS OF PROPOSED PROJECT:	533 PETRON	lia st.			
PROPERTY OWNER'S NAME:	FRIC TEVES	AMD SCOTT BURAU			
PPLICANT NAME: MATTHEW STEATTON.					
			0 ""		
Appropriateness, I realize that this project	t will require a Building Permit app	all applicable laws of this jurisdiction. By rec roval PRIOR to proceeding with the work y changes to an approved Certificate of A	coutlined above and that a		
Cric Teves My PROPERTY OWNER'S SIGNATURE	21-46	Eric Teves Michael Scott Burau	July 17, 2019 DATE AND PRINT NAME		
	DETAILED PROJECT DESC	RIPTION OF DEMOLITION			
REMOVE NON-1415	DRIC RETAR ADI	DITION, DETACHED S	CHEDS		
AND CARPORT.					
REMOVE MASONA	EX FRONT POPC	H FLOOR AND POST	BASES.		
BEMOVE FRONT	POPCH ROOF EX	HENSION AND WOOD	posts.		
CRITERIA	FOR DEMOLITION OF CONTR	IBUTING OR HISTORIC STRUCTURES:			
		molition request, the Historic Architec nd comment on each criterion that appl			
(1) If the subject of the application is a contract irrevocably compromised by extreme de		r structure, then it should not be demolishen ny of the following criteria:	ed unless its condition is		
(a) The existing condition	of the building or structure is irre	vocably compromised by extreme deterior	ration.		
N/A					
(2) Or explain how the building or struct	ure meets the criteria below:				
		d, or method of construction of aesthetic o tity whose components may lack individua			
THE FRONT POR	CH HAS BEEN	ALTERED, RESULT	NG IN		
AWKWARD PRO	PORTIONS AM	ALTERED, RESULT	MATERIALS		

(b) Is not specifically associate	d with events that have made a significant contribution to local, state, or national history.
N/A	
	r, interest, or value as part fo the development, heritage, or cultural characteristics of the ciated with the life of a person significant in the past.
N/A	
(d) Is not the site of a historic e	event with significant effect upon society.
N/A	
(e) Does not exemplify the cult	ural, political, economic, social, or historic heritage of the city.
N/A	
(f) Does not portray the enviror	nment in an era of history characterized by a distinctive architectural style.
N/A	
	quare, park, or other distinctive area, nevertheless should not be developed or preserved
according to a plan based on the	he area's historic, cultural, natural, or architectural motif.

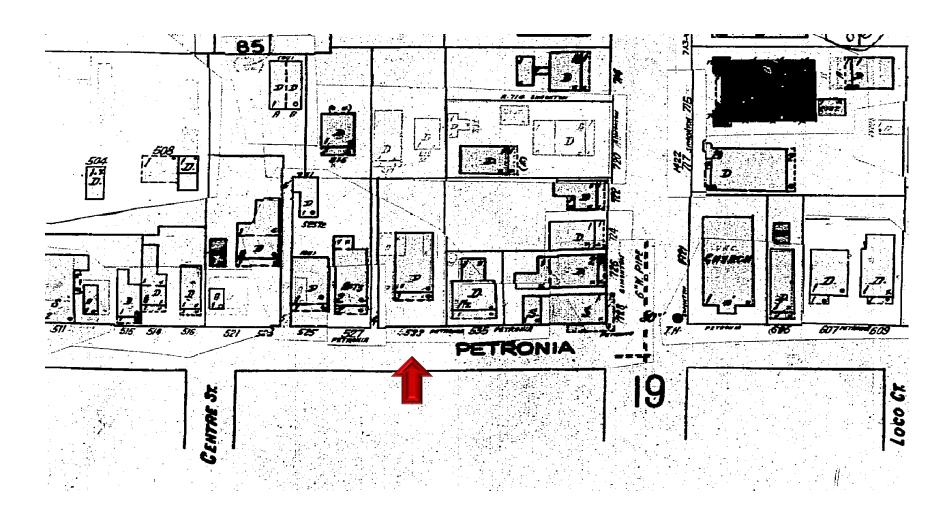
Nothing in this application is intended to alter the authority of the Building Official to condemn for demolition dangerous buildings,

N/A
(i) Has not yielded, and is not likely to yield, information important in history.
CRITERIA FOR DEMOLITION OF NON-CONTRIBUTING OR NON-HISTORIC STRUCTURES:
The following criteria will also be reviewed by the Historic Architectural Review Commission for proposed demolitions. The Commission shall not issue a Certificate of Appropriateness that would result in the following conditions (please review as comment on each criterion that applies);
(1) Removing buildings or structures that are important in defining the overall historic character of a district or neighborhood so that the character is diminished.
CONSTRUCTED AND DETTRACT FROM ORIGINAL
HISTORIC BUILDING AND SAWTOOTHS.
(2) Removing historic buildings or structures and thus destroying the historic relationship between buildings or structures and open space.
REMOVING ADDITION AND ACCESSORY STRUCTURES WILL ALLOW
POP BETTETE PECATIONSHIP BETWEEN BUILDINGS AND OPEN SPACE WITH NEW IMPROVEMENTS
(3) Removing an historic building or structure in a complex; or removing a building facade; or removing a significant later addition that is important in defining the historic character of a site or the surrounding district or neighborhood.
[N/14
(4) Removing buildings or structures that would otherwise qualify as contributing.
N/A

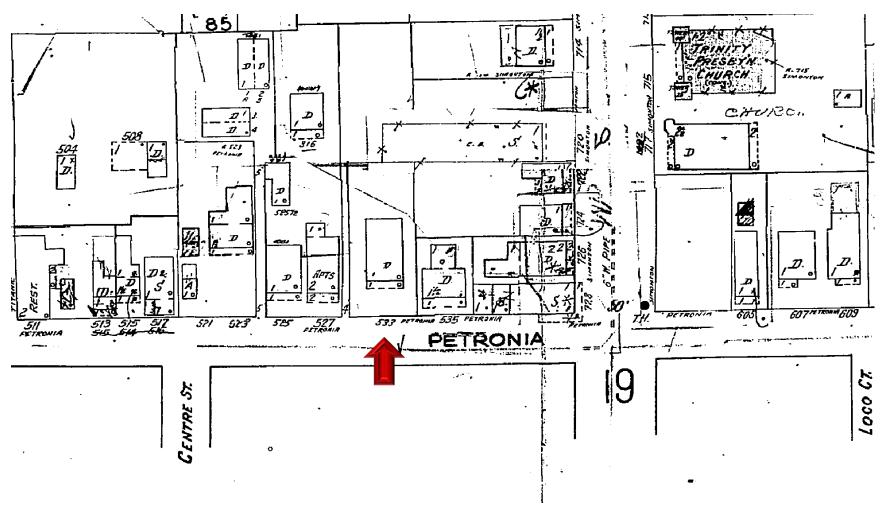
Nothing in this application is intended to alter the authority of the Building Official to condemn for demolition dangerous buildings,



1926 Sanborn map



1948 Sanborn map

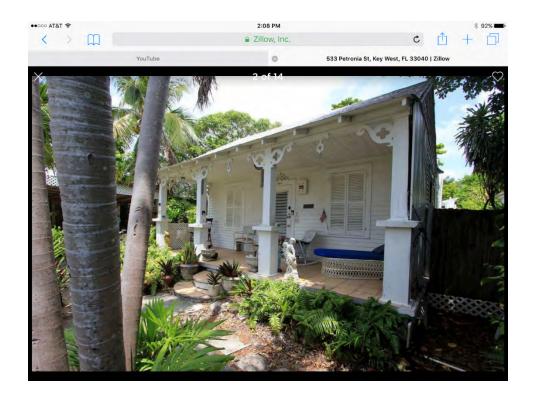


1962 Sanborn map

PROJECT PHOTOS



533 Petronia Street circa 1965. Monroe County Library.



533 PETRONIA – FRONT



CARPORT



EAST SIDE



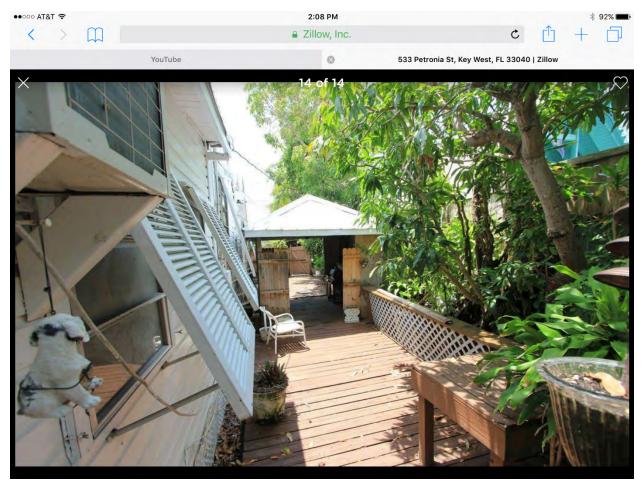
EAST SIDE - REAR



WEST SIDE - 2 SAWTOOTH ADDITIONS TO REMAIN

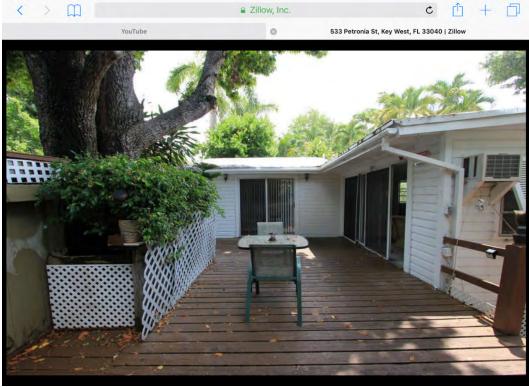


MAIN ROOF (RIGHT) AND 2 SAWTOOTH ADDITIONS (LEFT) TO REMAIN




WEST SIDE LOOKING TOWARD PETRONIA STREET WOOD DECK, GAZEBO AND CARPORT TO BE REMOVED





REAR NON-HISTORIC ADDITIONS AND DECK STRUCTURE TO BE REMOVED





REAR OF PROPERTY LOOKIING TOWARD FRONT



REAR NEIGHBOR'S ACCESSORY STRUCTURE (LEFT) AND SIMONTON ALLEY

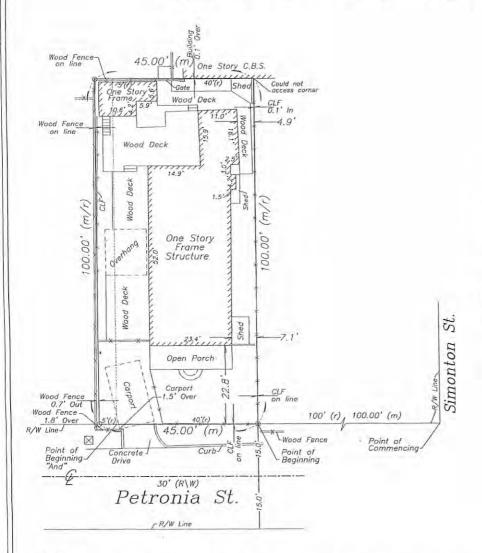


NEIGHBOR TO EAST



NEIGHBOR TO WEST

Boundary Survey Map of part of Lot 3, Square 2, Tract 4, Island of Key West, FL





LEGEND

- Found 2" Iron Pipe (Fence Post) Set 3/4" Iron Pipe w/cap (6298) Found 1/2" Iron Rod (No ID) Found Nail & Disc (5234)

- Set Nail & Disc (6298)
- (M) Measured
- (R) Record
- (M/R) Measured & Record
- C.B.S. Concrete Block Structure
- Right of Way
- Chain Link Fence CLF
- Centerline
- Wood Utility Pole Concrete Utility Pole
- Overhead Utility Lines

- NOTES:

 1. The legal description shown hereon was furnished by the client or their agent.
 This survey does not determine or imply ownership.

 2. Underground foundations and utilities were not located.

 3. All angles are 90° (Measured & Record) unless otherwise noted.

 4. Street address: 533 Petronia Street, Key West, FL.

 5. This survey is not valid without the signature and the original raised seal of a Florida licensed surveyor and mapper.

 6. Lands shown hereon were not abstracted for rights—of—way, easements, ownership, or other instruments of record.

 7. North Arrow is assumed and based on the legal description.

 8. Date of field work: August 7, 2018

 9. Ownership of fences is undeterminable, unless otherwise noted.

 10. Adjoiners are not furnished.

 11. All brick, decking & concrete is not shown.

BOUNDARY SURVEY OF: In the City of Key West. Florida, and is Part of Lot Number Three (3) of Square Two (2) in Tract Four (4) of Simonton and Wall's Addition to the City of Key West; but being more particularly described as follows: Commencing at a point on Petronia Street, distant One Hundred (100) feet from the comer of Petronia Street and Simonton Street, and running thence along said Petronia Street in a Southwesterly direction Forty (40) feet; thence at right angles in a Northwesterly direction One Hundred (100) feet; thence at right angles in a Northeasterly direction Forty (40) feet; thence at right angles in a Southeasterly direction One Hundred (100) feet back to the Point of Beginning on Petronia Street.

AND TOGETHER WITH

Commencing at a point on Petronia Street distant 140 feet from the server of Petronia Street of Street distant 140 feet from the server of Petronia Street of Street distant 140 feet from the server of Petronia Street of Street distant 140 feet from the server of Petronia Street of Street distant 140 feet from the server of Petronia Street of Street distant 140 feet from the server of Petronia Street of Street distant 140 feet from the server of Petronia Street of Stre

AND TOGETHER WITH
Commencing at a point on Petronia Street, distant 140 feet from the corner of Petronia and Simonton Streets, and
running thence along Petronia Street in a Southwesterly direction Five (5) feet; thence at right angles in a Northwesterly
direction One Hundred (100) feet; thence at right angles in a Northeasterly direction Five (5) feet; thence at right angles
in Southeasterly direction One Hundred (100) feet back to the Point of Beginning on Petronia Street.

BOUNDARY SURVEY FOR: John L. Lally and Kiera Lally;
Branch Banking & Trust Company;
Spottswood, Spottswood, Spottswood & Sterling, PLLC;
Chicago Title Insurance Company;

I HEREBY CERTIFY that this survey was made under my responsible charge and meets the Standard of Practice as set forth by the Florida Board of Professional Surveyors & Mappers in Chapter 5J-17, Florida Administrative Code, pursuant to Section 472.027, Florida Statutes.

J. LYNN Q'FLYNN, INC.

THIS SURVEY IS NOT ASSIGNABLE

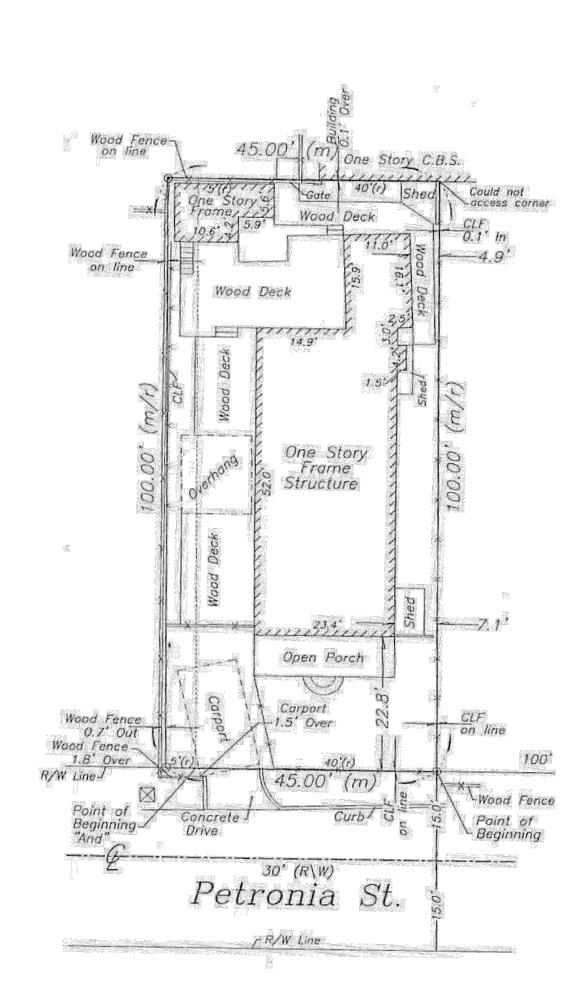
J. LYNN O'FLYNN, Inc.

Professional Surveyor & Mapper

3430 Duck Ave., Key West, FL 33040 (305) 296-7422 FAX (305) 296-2244

August 8, 2018

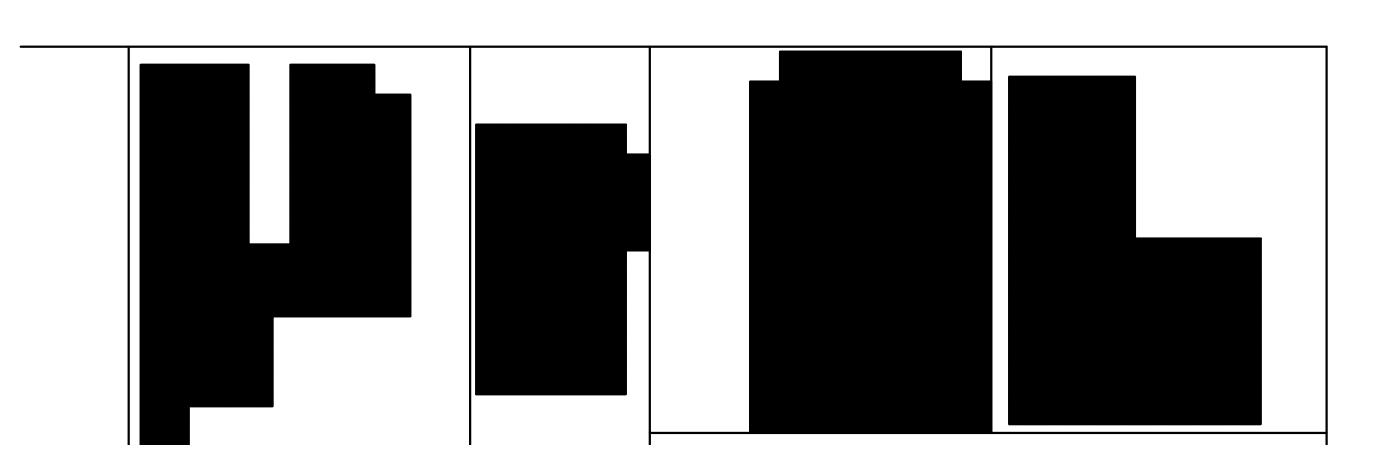
PROPOSED DESIGN



SURVEY 1/16"=1'-0"



PETRONIA STREET



STREETSCAPE PLAN
1/16"=1'-0"



 \bigcirc

Z

0

Z

 \circ

∑ -S S33 Petronia Street Key West, Florida 33040

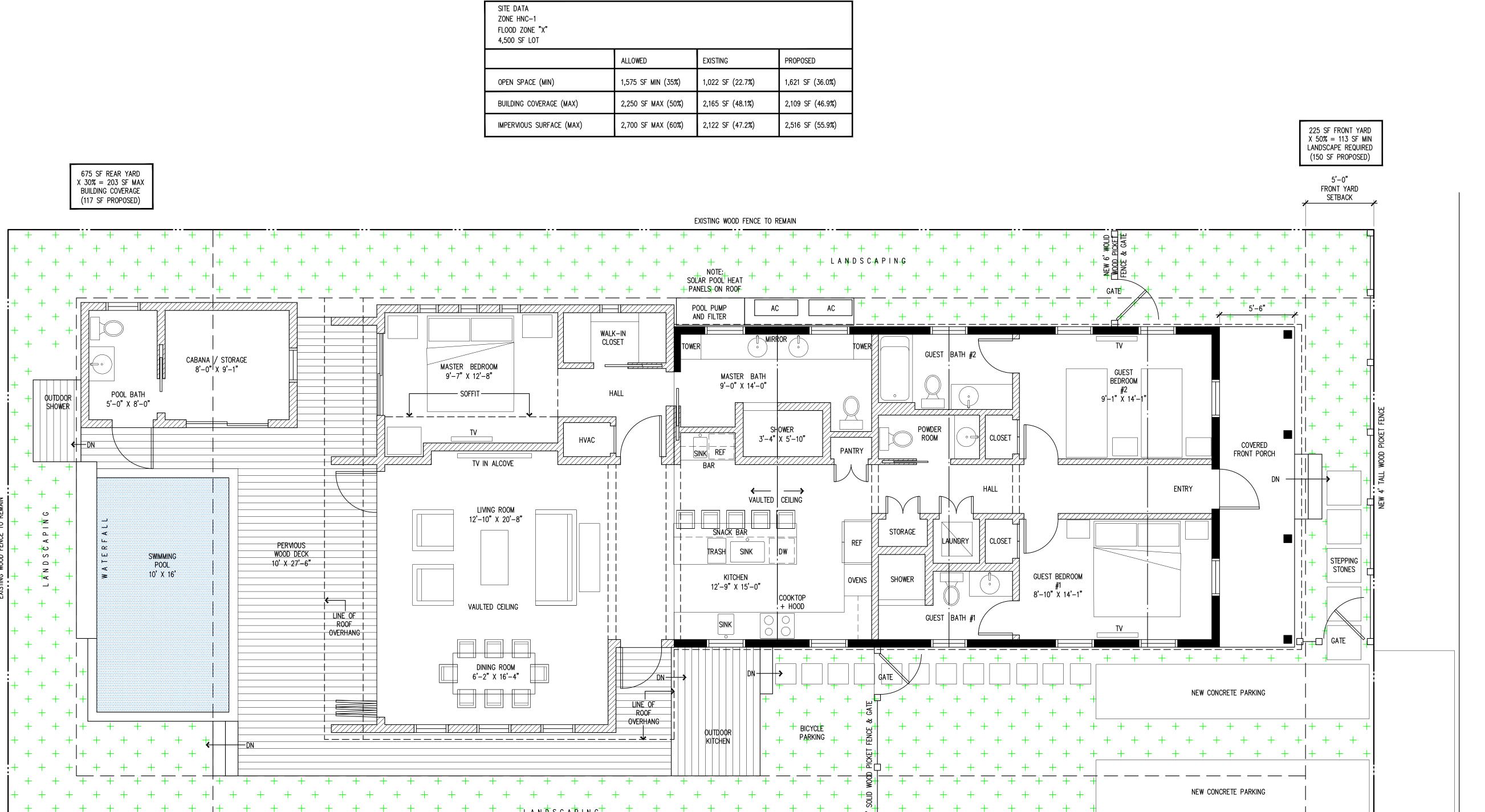
M. Stratton Architecture1801 Flagler Ave.(ey West, Florida 33040)105.923.9670Matthew@MStrattonArchitecture.com

M. Stratton
ARCHITECTURE

Date 6.24.19

Project #

COVER



EXISTING WOOD FENCE TO REMAIN

 \bigcirc \triangleleft ____ \geq

6'-3"±

ROJECT (ORTH

RENOVATIONS

Petronia

53

33040

Florida

West,

Key

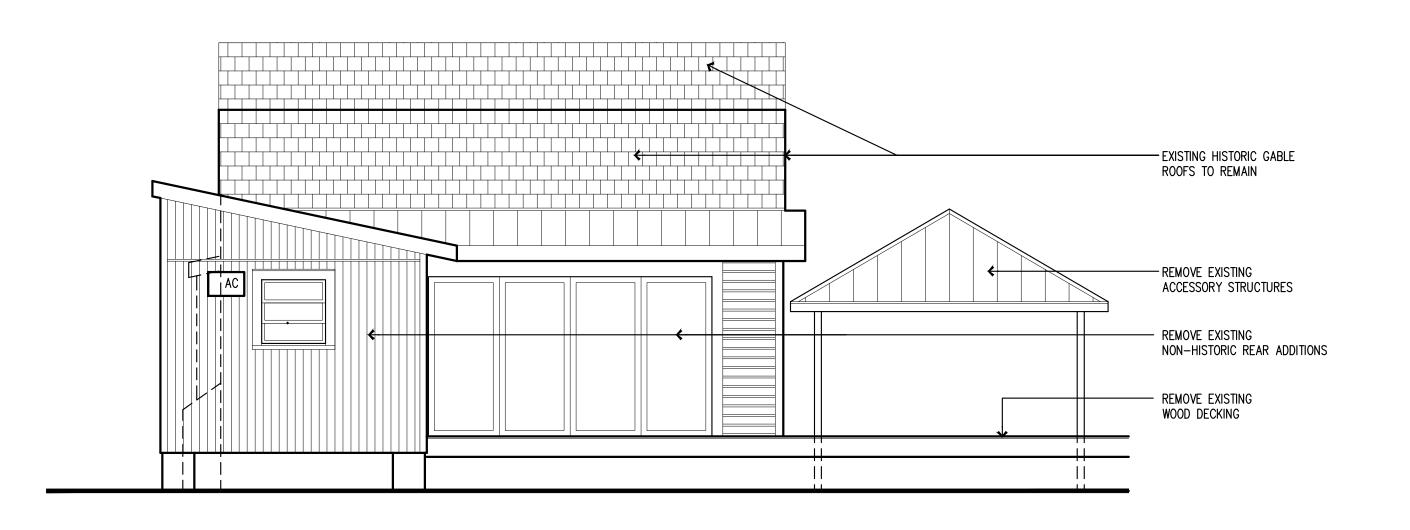
M. Stratton Architecture 3801 Flagler Ave. Key West, Florida 33040 305.923.9670 Matthew@MStrattonArchitectu

6.24.19

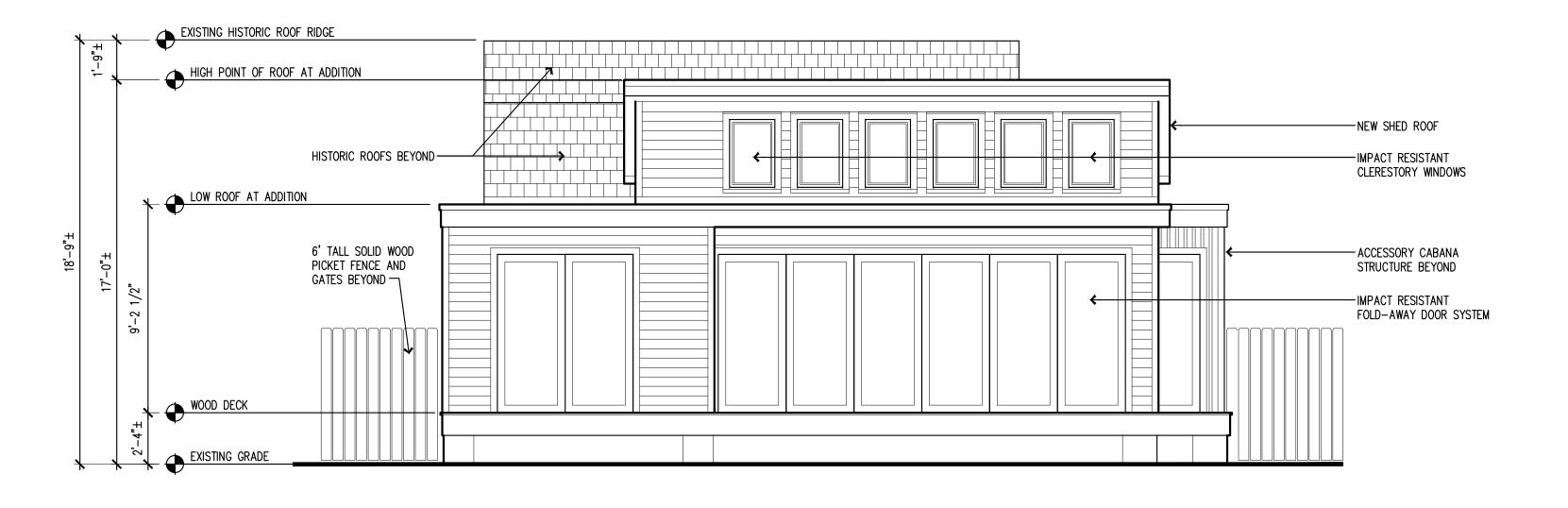
Project #

939 SF HISTORIC BUILDING 663 SF ADDITION 147 SF ACCESSORY STRUCTURE

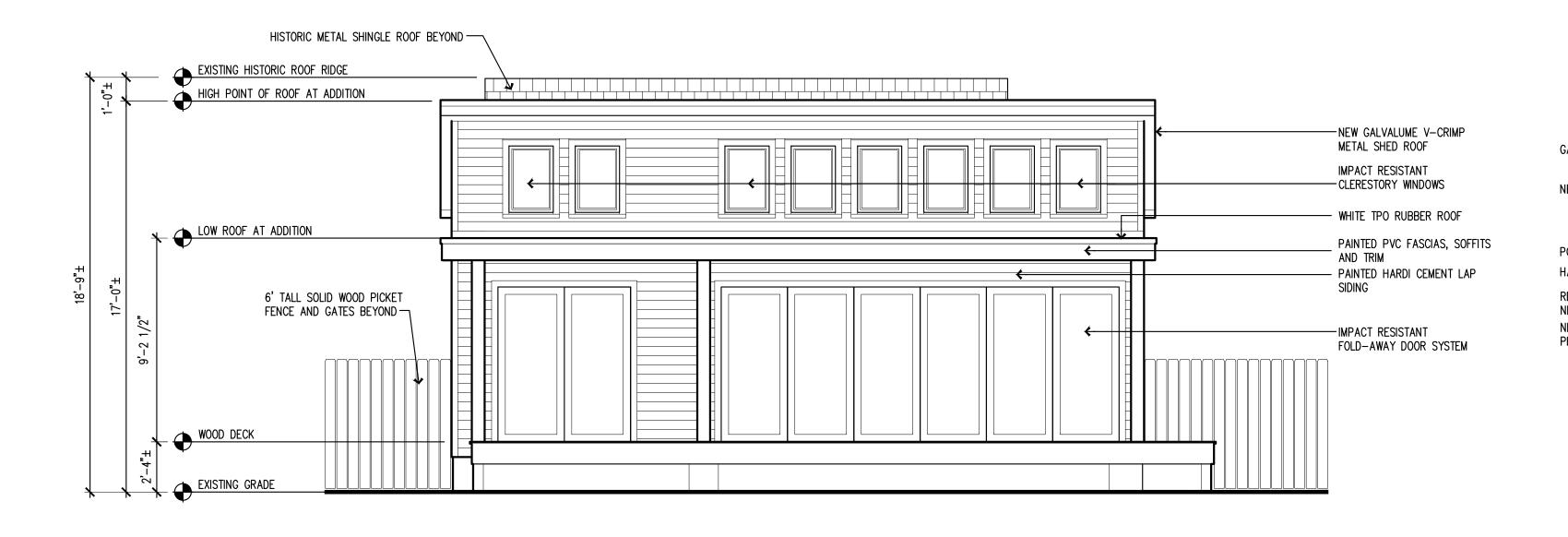
1,749 SF TOTAL



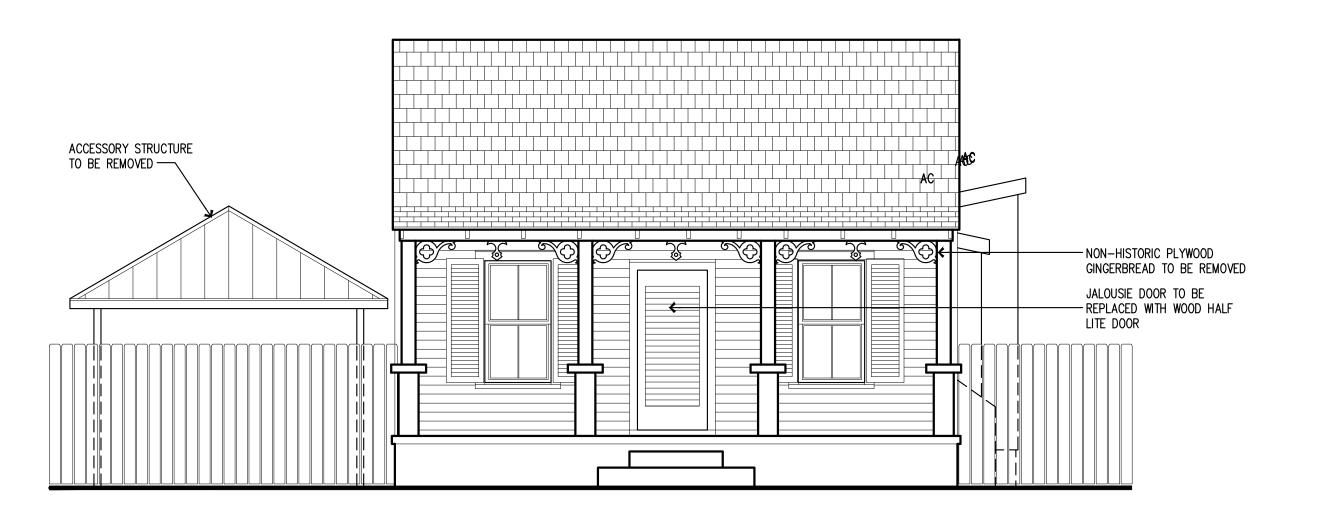




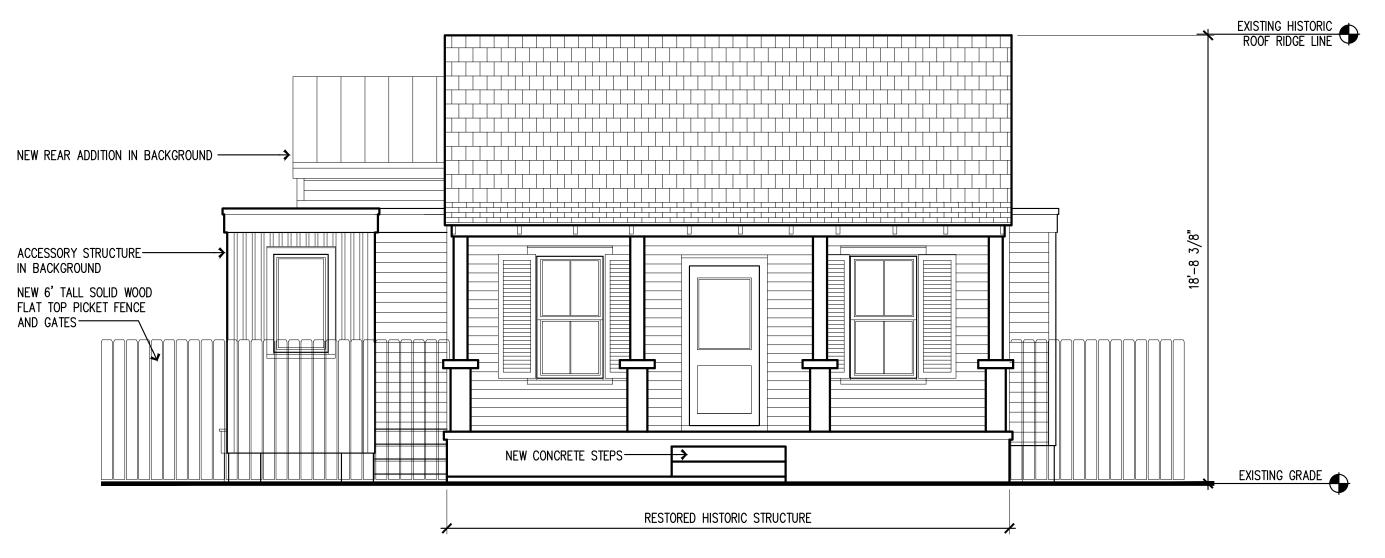
PREVIOUSLY APPROVED REAR ELEVATION 1/4"=1'-0"



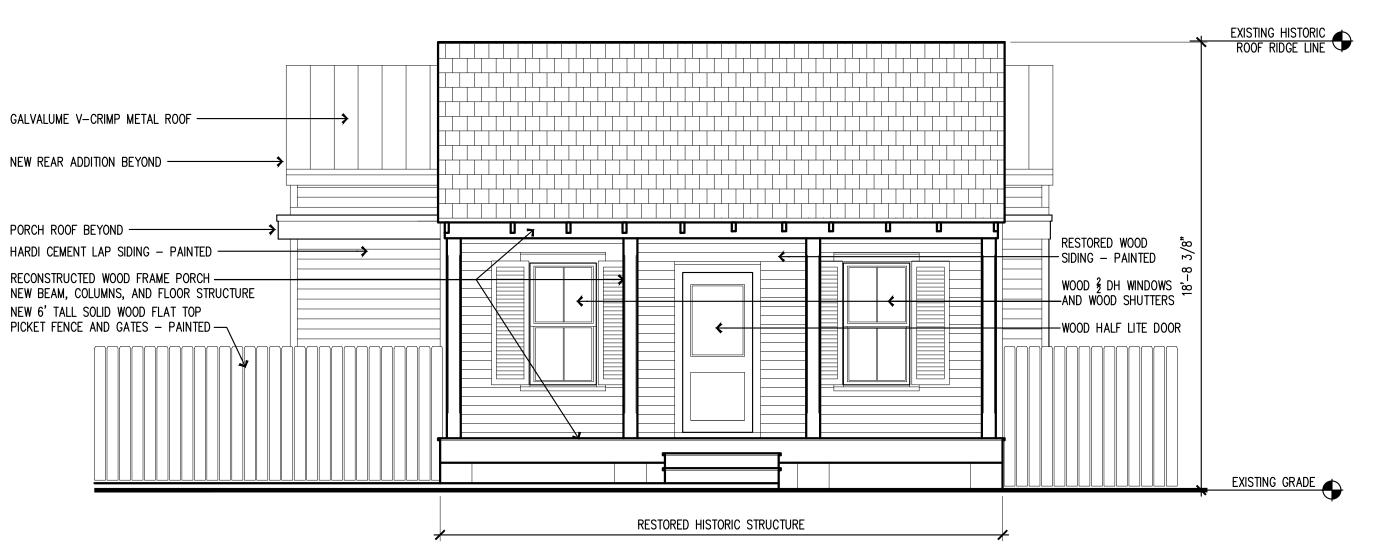
PROPOSED REAR ELEVATION 1/4"=1'-0"



EXISTING FRONT ELEVATION
1/4"=1'-0"



PREVIOUSLY APPROVED FRONT ELEVATION 1/4"=1'-0"



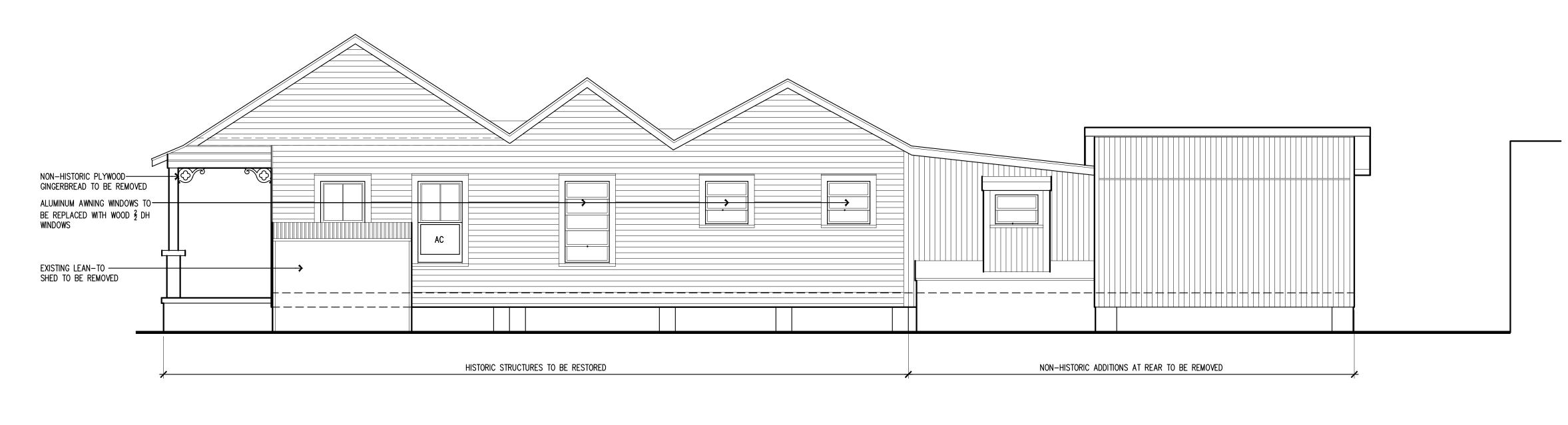
PROPOSED FRONT ELEVATION 1/4"=1'-0"

RENOVATIONS 33 Petronia St Florida Key

M. Stratton Architecture 3801 Flagler Ave. Key West, Florida 33040 305.923.9670 Matthew@MStrattonArchitect

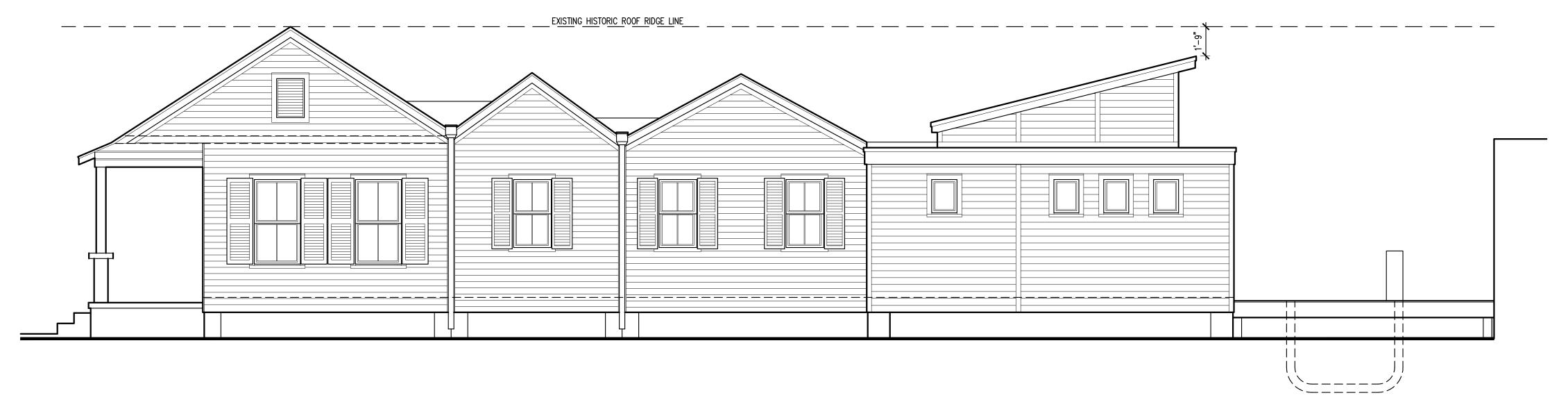
6.24.19

Project #



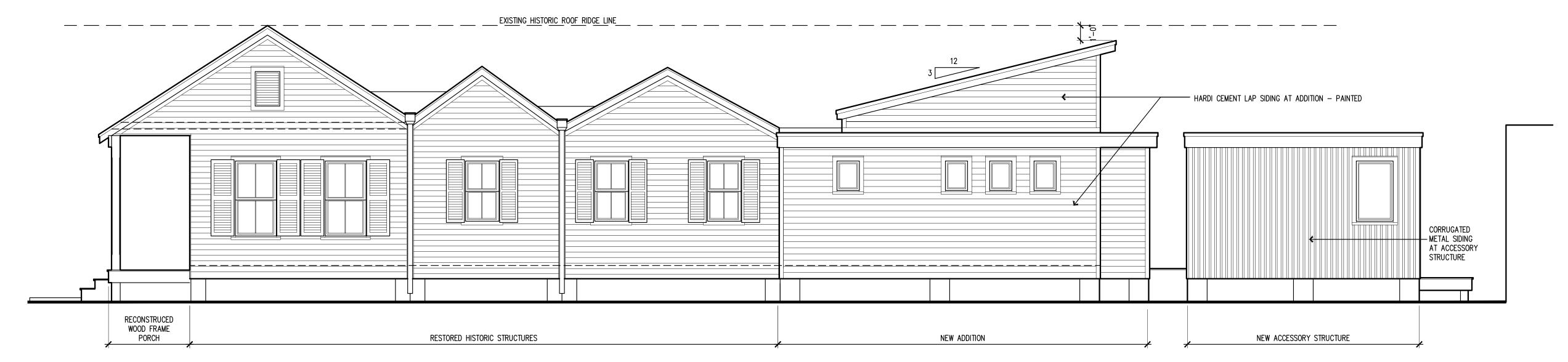
EXISTING SIDE ELEVATION

1/4"=1'-0"



PREVIOUSLY APPROVED SIDE ELEVATION

1/4"=1'-0"



PROPOSED SIDE ELEVATION
1/4"=1'-0"

S33 Petronia Street Key West, Florida 33040

M. Stratton Architecture 3801 Flagler Ave. Key West, Florida 33040 305.923.9670 Matthew@MStrattonArchitecture.com

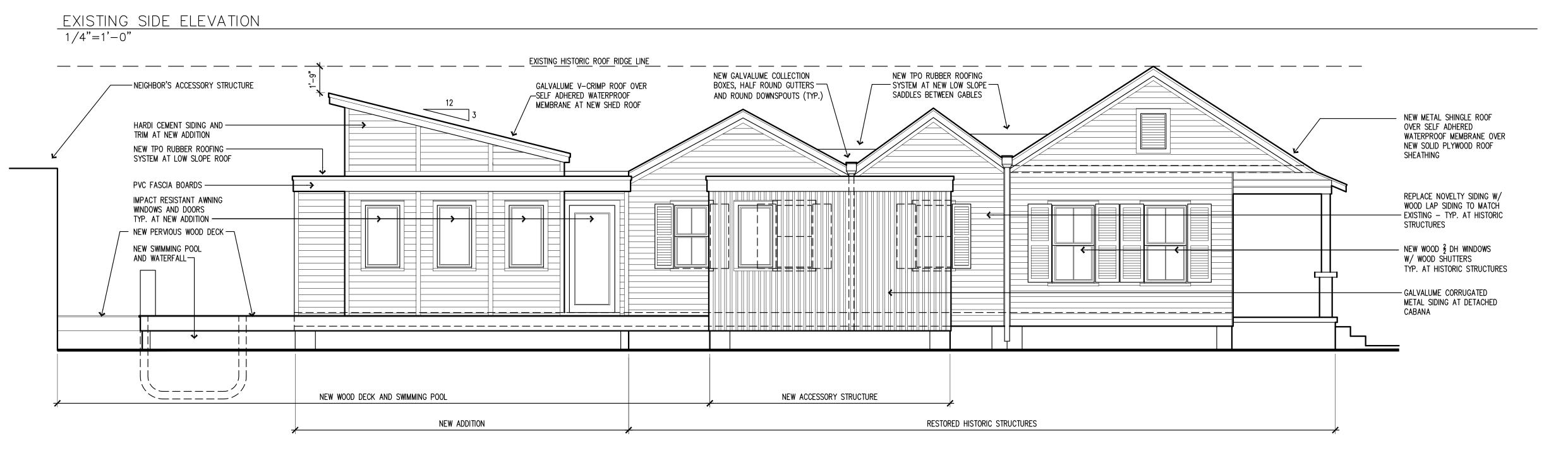


Oate 6.24.19

Project #

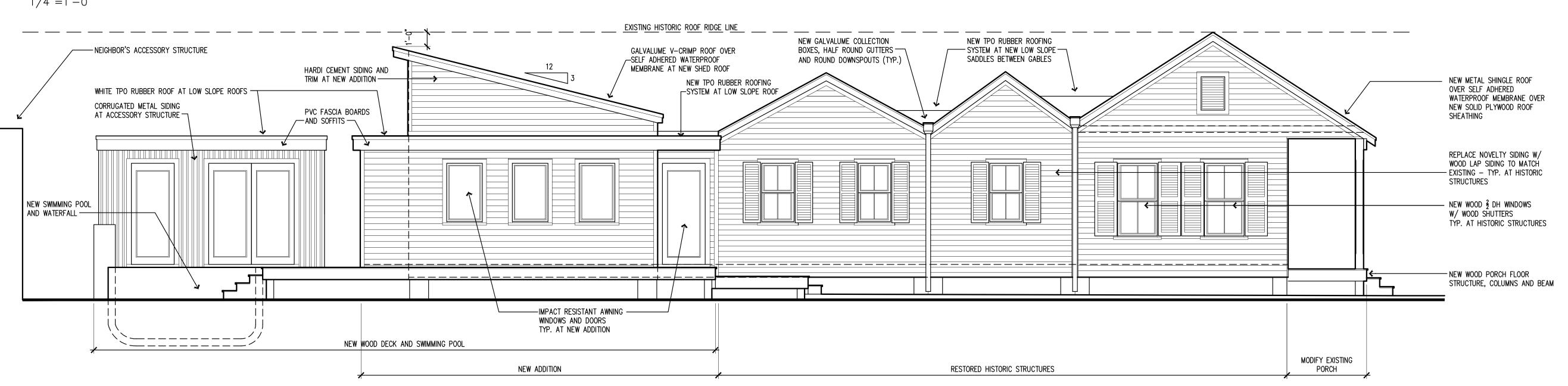
A-3





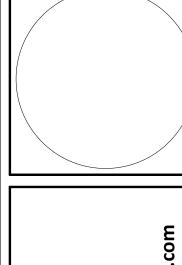
PREVIOUSLY APPROVED SIDE ELEVATION

1/4"=1'-0"



PROPOSED SIDE ELEVATION
1/4"=1'-0"

S33 Petronia Street
Key West, Florida 33040



M. Stratton Architecture
3801 Flagler Ave.
Key West, Florida 33040
305.923.9670
Matthew@MStrattonArchitecture.



oate 6.24.19

Project #

A-4

The Historic Architectural Review Commission will hold a public meeting at <u>5:30 p.m., July 24, 2019 at City Hall,</u> <u>1300 White Street</u>, Key West, Florida. The purpose of the hearing will be to consider a request for:

REVISIONS TO PREVIOUSLY APPROVED PLANS. RELOCATION OF HOUSE 11"-6" **REAR FORWARD** SIDE RECONSTRUCTION OF FRONT PORCH INCLUDING WOOD FRAME FLOOR, WOOD POSTS. BEAM. RELOCATE **POOL** TO REAR AND **CABANA** AND ENLARGE. DEMOLITION OF FRONT PORCH CONCRETE FLOOR AND COLUMN BASES. **#533 PETRONIA STREET**

Applicant – Matthew Stratton, Architect

Application #H2019-0025

If you wish to see the application or have any questions, you may visit the Planning Department during regular office hours at 1300 White Street, call 305-809-3973 or visit our website at www.citvofkevwest-fl.gov.

THIS NOTICE CAN NOT BE REMOVED FROM THE SITE UNTIL HARC FINAL DETERMINATION

ADA ASSISTANCE: It is the policy of the City of Key West to comply with all requirements of the Americans with Disabilities Act (ADA). Please call the TTY number at 800-955-8771 or 800-955-8770 (Voice) or the ADA Coordinator at 305-809-3811 at least five business days in advance for sign language interpreters, assistive listening devices, or materials in accessible format.


HARC POSTING AFFIDAVIT

STATE OF FLORIDA: COUNTY OF MONROE:
BEFORE ME, the undersigned authority, personally appeared
depose and says that the following statements are true and correct to the best o his/her knowledge and belief:
1. That a legal notice for Public Notice of Hearing of the Historic Architectura Review Commission (HARC) was placed on the following address:
This legal notice(s) contained an area of at least 8.5"x11".
The property was posted to notice a public hearing before the Key West Historic Architectural Review Commission to be held on
The legal notice(s) is/are clearly visible from the public street adjacent to the property.
The Certificate of Appropriateness number for this legal potice is <u>H20/9-0025</u>
2. A photograph of that legal notice posted in the property is attached hereto.
Signed Name of Affiant:
Dáte: 7//8//9 Address: 380 FLAGLETE AVE. City: EEY WEST FL 33040 State, Zip:
The forgoing instrument was acknowledged before me on this 18^{+5} day of, 2017 .
By (Print name of Affiant) $S+r+++++++++++++++++++++++++++++++++++$
NOTARY PUBLIC Sign Name: Print Name: Verenica Cleare

Notary Public - State of Florida (seal)

My Commission Expires: 1/25/2/

VERONICA CLEARE Commission # GG 066380 Expires January 25, 2021 Bonded Thru Trov Enin





PROPERTY APPRAISER INFORMATION



Disclaimer

The Monroe County Property Appraiser's office maintains data on property within the County solely for the purpose of fulfilling its responsibility to secure a just valuation for ad valorem tax purposes of all property within the County. The Monroe County Property Appraiser's office cannot guarantee its accuracy for any other purpose. Likewise, data provided regarding one tax year may not be applicable in prior or subsequent years. By requesting such data, you hereby understand and agree that the data is intended for ad valorem tax purposes only and should not be relied on for any other purpose.

By continuing into this site you assert that you have read and agree to the above statement.

Summary

 Parcel ID
 00015890-000000

 Account#
 1016276

 Property ID
 1016276

 Millage Group
 10KW

Location 533 PETRONIA St, KEY WEST

Address

 Legal
 KW PT LOT 3 SQR 2 TR 4 OR323-314/15 OR756-51 OR756-52 OR1054-362/63TR

 Description
 OR1054-365 OR2562-1219/21 OR2571-1931/33C OR2929-973ORD OR2951-0875

(Note: Not to be used on legal documents.)

Neighborhood 6108

Property Class SINGLE FAMILY RESID (0100)

Subdivision Sec/Twp/Rng 06/68/25 Affordable No

Housing



Owner

TEVES ERIC CHRISTIAN 533 Petronia St Key West FL 33040 BURAU MICHAEL SCOTT 533 Petronia St Key West FL 33040

Valuation

	2018	2017	2016	2015
+ Market Improvement Value	\$109,489	\$111,200	\$96,955	\$100,483
+ Market Misc Value	\$2,911	\$2,992	\$3,154	\$2,813
+ Market Land Value	\$665,453	\$665,453	\$589,210	\$474,096
= Just Market Value	\$777,853	\$779,645	\$689,319	\$577,392
= Total Assessed Value	\$430,669	\$421,811	\$413,136	\$410,264
- School Exempt Value	(\$25,000)	(\$25,000)	(\$25,000)	(\$25,000)
= School Taxable Value	\$405,669	\$396.811	\$388.136	\$385,264

Land

Land Use	Number of Units	Unit Type	Frontage	Depth
PESIDENTIAL DRY (010D)	4.496.00	Square Foot	0	0

Buildings

Building ID 1169

Style 1 STORY ELEV FOUNDATION

Building Type S.F.R. - R1/R1
Gross Sq Ft 1736
Finished Sq Ft 1424
Stories 1Floor
Condition AVERAGE
Perimeter 148
Functional Obs 0
Depreciation % 39

Interior Walls WALL BD/WD WAL

Exterior Walls WD FRAME Year Built 1923 **EffectiveYearBuilt** 1979 Foundation WD CONC PADS Roof Type GABLE/HIP METAL Roof Coverage SFT/HD WD Flooring Type Heating Type NONE with 0% NONE

 Bedrooms
 3

 Full Bathrooms
 1

 Half Bathrooms
 0

 Grade
 400

 Number of Fire PI
 0

Description Sketch Area Finished Area Perimeter FLA FLOOR LIV AREA 1,424 1,424 208 OPF OP PRCH FIN LL 312 110 TOTAL 1,736 1,424 318

Yard Items

Description	Year Built	Roll Year	Quantity	Units	Grade
CH LINK FENCE	1964	1965	1	492 SF	1
CONC PATIO	1969	1970	1	50 SF	2
FENCES	1992	1993	1	186 SF	2
CARPORT	1992	1993	1	200 SF	4
WOOD DECK	1998	1999	1	489 SF	2

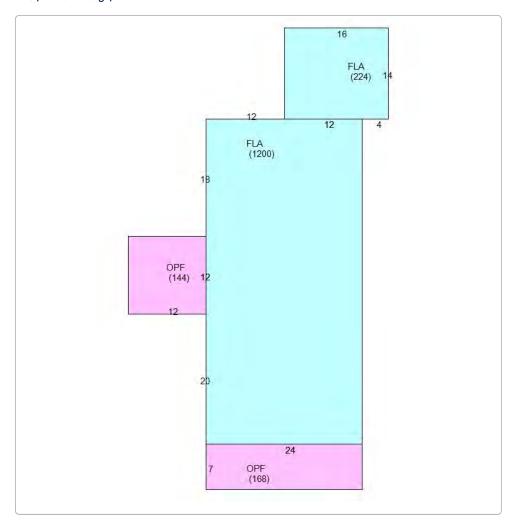
Sales

Sale Date	Sale Price	Instrument	Instrument Number	Deed Book	Deed Page	Sale Qualification	Vacant or Improved
2/27/2019	\$700,000	Warranty Deed	2208944	2951	0875	01 - Qualified	Improved
4/8/2018	\$0	Order (to be used for Order Det. Heirs, Probate in	2188645	2929	973	88 - Unqualified	Improved
5/21/2012	\$0	Quit Claim Deed		2571	1931	11 - Unqualified	Improved
3/29/2012	\$100	Warranty Deed		2562	1219	11 - Unqualified	Improved
3/1/1978	\$43,000	Conversion Code		756	52	Q - Qualified	Improved

View Tax Info

View Taxes for this Parcel

Sketches (click to enlarge)



Photos



Мар



TRIM Notice

Trim Notice

2018 Notices Only

 $\textbf{No data available for the following modules:} \ Commercial \ Buildings, \ Mobile \ Home \ Buildings, \ Exemptions, \ Permits.$

The Monroe County Property Appraiser's office maintains data on property within the County solely for the purpose of fulfilling its responsibility to secure a just valuation for ad valorem tax purposes of all property within the County. The Monroe County Property Appraiser's office cannot guarantee its accuracy for any other purpose. Likewise, data provided regarding one tax year may not be applicable in prior or subsequent years. By requesting such data, you hereby understand and agree that the



Last Data Upload: 5/15/2019 5:29:38 AM

Version 2.2.18