

Historic Architectural Review Commission Staff Report for Item 3

To: Chairman Bryan Green and Historic Architectural Review

Commission Members

From: Enid Torregrosa- Silva, MSHP

Historic Preservation Planner

Meeting Date: December 17, 2019

Applicant: Robert Delaune, Architect

Application Number: H2019-0028

Address: #1400 Grinnell Street

Description of Work

Demolition of existing non-historic attached carport and portions of main building at its northwest corner.

Site Facts

The house under review is a non-contributing resource to the historic district. The two-story house, build in 1979, is located on the southwest corner of Grinnell and South Streets. The current carport, facing Grinnell Street, with the roof deck are part of the original design. The building is the only two-story structure out of the four corner lots and immediately adjacent structures are one-story in height. The scale and mass of the house dominates all three-corner lots and the surrounding historic buildings. Moreover, the carport and its roof deck are elements that look out of context with the rest of the urban fabric, as there is no other structure like this in the surrounding lots.

Ordinances Cited on Review

• Section 102-217 (2), demolition for non-contributing or non-historic structures of the Land Development Regulations.

Staff Analysis

A Certificate of Appropriateness is under review for the demolition of portions of the house at its northwestern elevation. In addition, the plan includes the demolition of the existing

carport. All structures to be demolished are non-historic. The historic architectural review commission shall not issue a certificate of appropriateness that would result in:

(1) Removing buildings or structures that are important in defining the overall historic character of a district or neighborhood so that the character is diminished:

It is staff's opinion that the removal of the non- historic portions of the house will not jeopardize the character of the neighborhood. The side addition and the carport are not character-defining features in the site. Nevertheless, the proposed design will add a two-story garage, and a two-story side addition, that will augment the house's current out of mass and scale condition with surrounding houses.

(2) Removing historic buildings or structures and thus destroying the historic relationship between buildings or structures and open space;

The structures under review are not historic.

(3) Removing an historic building or structure in a complex; or removing a building facade; or removing a significant later addition that is important in defining the historic character of a site or the surrounding district or neighborhood.

The structures under review are not significant or important in defining the historic character of the site or surrounding context.

(4) Removing buildings or structures that would otherwise qualify as contributing, as set forth in <u>section 102-62(3)</u>.

It is staff's opinion that the non-historic structures in question will not qualify as contributing elements to the house, the site or its urban context in a near future.

It is staff's opinion that the demolition request meets the cited criteria. However, staff finds that the proposed replacement for the carport does not meet certain guidelines.

If by the contrary, the Commission finds that the design meets current regulations, and approves the proposed plans, this will be the only required reading for demolition.

APPLICATION

HARC MAJOR PROJECTS CERTIFICATE OF APPROPRIATENESS

\$400 NON-REFUNDABLE BASE APPLICATION FEE - OTHER FEES MAY BE APPLICABLE



City of Key West 1300 WHITE STREET KEY WEST, FLORIDA 33040

HARC COA # 19 - 028	REVISION #	INITIAL & DATE		
FLOOD ZONE AE-6 & 'X'	ZONING DISTRICT HMDR	BLDG PERMIT #		

A PRE-APPLICATION MEETING WITH HARC STAFF IS REQUIRED PRIOR TO SUBMITTAL

ADDRESS OF PROPOSED PROJECT:	T: 1400 GRINNELL STREET					
NAME ON DEED:	ALLEN DENNIS	PHONE NUMBER (865) 214-9937				
OWNER'S MAILING ADDRESS:	PO BOX 112, KEY WEST, FL 33041	EMAIL ALLEN.DNNS@GMAIL.COM				
APPLICANT NAME:	ROBERT L DELAUNE ARCHITECT PA	PHONE NUMBER (305) 293-0364, (305) 304-4842				
APPLICANT'S ADDRESS:	319 EATON STREET, SUITE 1, KEY WEST, FL 3	FL 33040 ROBDELAUNE@BELLSOUTH.NET				
APPLICANT'S SIGNATURE:		DATE				
ANY PERSON THAT MAKES CHANG	ES TO AN APPROVED CERTIFICATE OF APPROPR	RIATENESS MUST SUBMIT A NEW APPLICATION				
PROJECT INVOLVES A STRUCTURE THA	EMENTIONED DESCRIPTION OF WORK SHALL BE CONTRIBUTED FOR WINDOWS RELOCATION OF A STRUCTURE: YES NO _X INVOLVES T IS INDIVIDUALLY LISTED ON THE NATIONAL RESTRUCTURE MATERIALS, HEIGHT, DIMENSICAL PROPERTY OF THE NATIONAL RESTRUCTURE.	TURE ELEVATION OF A STRUCTURE S A HISTORIC STRUCTURE: YES NO _X EGISTER: YES NO _X				
MAIN BUILDING:						
	O-STORY WOOD-FRAME DWELLING, INCLU	DING EXPANSION OF INTERIOR				
	H AREA, CONSTRUCTION OF NEW BACK POR	A SECURITY OF THE PROPERTY OF				
		FNEW TWO-STORY ADDITION @ SOUTH SIDE.				
DEMOLITION (PLEASE FILL OUT AND ATT						
DEMOLISH EXISTING ATTACHE	CARPORT AND PORTIONS OF MAIN BUILDI	ING AT ITS NORTHWEST CORNER				

APPLICATIONS MUST BE SUBMITTED IN PERSON WITH HARD COPIES BY 3PM ON THE SCHEDULED DEADLINE PLEASE SEND AN ELECTRONIC COPY OF ALL DOCUMENTS TO HARC@CITYOFKEYWEST-FL.GOV

ACCESSORY STRUCTURE(S	5):						
CONSTRUCT NEW AC	CESSORY STRUCTUR	E @ NORTHW	VEST CORNER OF SITE, WEST OF MAIN BUILDIN	NG			
PAVERS:			FENCES:				
DECKS:			PAINTING:				
SITE (INCLUDING GRADING,		DV.	POOLS (INCLUDING EQUIPMENT):				
STRUCTURE	AT & NEW ACCESSO	,KT					
ACCESSORY EQUIPMENT (G	SAS, A/C, VENTS, ETC.):		OTHER:				
OFFICIAL USE ONLY:		HARC COM	MISSION REVIEW	EXPIRES ON:			
8 27/2019	APPROVED	NOT APPROVE	DEFERRED FOR FUTURE CONSIDERATION	INITIAL:			
MEETING DATÉ:	APPROVED	NOT APPROVE	DDEFERRED FOR FUTURE CONSIDERATION	INITIAL:			
MEETING DATE: REASONS OR CONDITIONS:	APPROVED	NOT APPROVE	DDEFERRED FOR FUTURE CONSIDERATION	INITIAL;			
STAFF REVIEW COMMENTS:	buse is not	t hist	oric.				
FIRST READING FOR DEMO:			SECOND READING FOR DEMO:				
HARC STAFF SIGNATURE AND DATE:							

THIS APPLICATION MAY BE REVIEWED BY PLANNING DEPARTMENT STAFF.

HARC Certificate of Appropriatness: Demolition Appendix



HARC COA #	INITIAL & DATE
ZONING DISTRICT HMDR	BLDG PERMIT #

WEST FLOOR					
ADDRESS OF PROPOSED PROJECT: 1400 GRINNELL STREET PROPERTY OWNER'S NAME: ALLEN DENNIS					
Appropriateness, I realize that this project	ind that the work shall conform to all applicable laws of this jurisdiction. By receiving a Certificate of will require a Building Permit approval PRIOR to proceeding with the work outlined above and that a lication. I also understand that any changes to an approved Certificate of Appropriateness must be 1/23/19 Allen Dennis Date and Print Name				
	DETAILED PROJECT DESCRIPTION OF DEMOLITION				
DEMOLISH NON-HISTORIC, NON-O	CONTRIBUTING CAPORT AND NON-HISTORIC, NON-CONTRIBUTING PORTIONS				
OF NORTHWEST CORNER OF MAI	N BUILDING.				
CRITERIA F	FOR DEMOLITION OF CONTRIBUTING OR HISTORIC STRUCTURES:				
	ness may be issued for a demolition request, the Historic Architectural Review Commission ents are met (please review and comment on each criterion that applies);				
	ontributing or historic building or structure, then it should not be demolished unless its condition is terioration or it does not meet any of the following criteria:				
(a) The existing condition o	f the building or structure is irrevocably compromised by extreme deterioration.				
THE SUBJECT STRUCTUR	RE IS NOT A CONTRIBUTING OR HISTORIC STRUCTURE.				
(2) Or explain how the building or structu	ire meets the criteria below:				
	characteristics of a type, period, or method of construction of aesthetic or historic significance in the and distinguishable building entity whose components may lack individual distinction.				
THE STRUCTURE WAS BUILT AROU	UND 1980. THE PORTIONS SLATED FOR DEMOLITION INCLUDE SUCH FEATURES				

AS ALUMINUM WINDOWS, FLAT ROOFS, ROOFTOP DECKS, ETC,

	IT DOES NOT.
	(i) Has not yielded, and is not likely to yield, information important in history.
	IT HAS NOT AND IS NOT LIKELY TO.
A	CRITERIA FOR DEMOLITION OF NON-CONTRIBUTING OR NON-HISTORIC STRUCTURES:
Commissi	ving criteria will also be reviewed by the Historic Architectural Review Commission for proposed demolitions. The on shall not issue a Certificate of Appropriateness that would result in the following conditions (please review and on each criterion that applies);
(1) Removi character is	ng buildings or structures that are important in defining the overall historic character of a district or neighborhood so that the sidminished.
THE PO	RTIONS OF THE BUILDING SLATED FOR DEMOLITION ARE NOT IMPORTANT TO THE OVERALL HISTORIC
CHARA	CTER OF THE DISTRICT OR NEIGHBORHOOD.
2) Removi	ng historic buildings or structures and thus destroying the historic relationship between buildings or structures and open space.
NO	HISTORIC STRUCTURES ARE SLATED FOR DEMOLITION.
3) Removir	ng an historic building or structure in a complex; or removing a building facade; or removing a significant later addition that is
	defining the historic character of a site or the surrounding district or neighborhood. UCH REMOVAL IS PROPOSED.
1) Removir	g buildings or structures that would otherwise qualify as contributing.
NO SI	UCH REMOVAL IS PROPOSED.

O.M.B. NO. 3067-0077 Expires May 31, 1996

ELEVATION CERTIFICATE

FEDERAL EMERGENCY MANAGEMENT AGENCY NATIONAL FLOOD INSURANCE PROGRAM

ATTENTION: Use of this certificate does not provide a waiver of the flood insurance purchase requirement. This form is used only to provide elevation information necessary to ensure compliance with applicable community floodplain management ordinances, to determine the proper insurance premium rate, and/or to support a request for a Letter of Map Amendment or Revision (LOMA or LOMR). Instructions for completing this form can be found on the following pages.

	SECTION A PROPERTY INFORMATION				FOR INSURANCE COMPANY USE	
Vincent & Karen Taporowski					POLICY NUMBER	
STREET ADDRESS (Including Apt., Unit. Suite and/or Bidg. Number) OR P.O. ROUTE AND BOX NUMBER. 1400 Grinnell Street OTHER DESCRIPTION (Lot and Block Numbers, etc.)					COMPANY NAIC NUMBER	
Lots 1 & 2, Square	Block Numbers, etc.)	VERR REAL	TY COMPANY	DIACBAR	4 DD 4 40	
CITY Key W			LI CONFAINT	STATE	ZIP CODE	
					Florida 330	
	SECTION B FL	OOD INSURAN	CE RATE MAP (FIRM)	INFORMATION	4	
Provide the following from the	ne proper FIRM (See	Instructions):				
1. COMMUNITY NUMBER	2. PANEL NUMBER	3. SUFFIX	4. DATE OF FIRM INDEX	5. FIRM ZONE	6. BASE FLOOD ELEVATION	
120168	17.16.	н	3/3/97	AE	(in AO Zones, use depth)	
7. Indicate the elevation date 3. For Zones A of V, where	um system used on the	e FIRM for Base the FIRM, and	e Flood Elevations (BFE the community has esta): X NGVD '29 blished a BFE	Other (describe on back) for this building site, indicate	
the community's BFE:	feet No	GVD (or other F	IRM datum-see Section	B, Item 7)	and a sure of the	
			G ELEVATION INFORM			
(b). FIRM Zones V1-V30, \ the selected diagram, is (c). FIRM Zone A (without below (check one)) (d). FIRM Zone AO. The fit one) the highest grade level) elevated in according to the comments on Page	t NGVD (or other FIRI /E, and V (with BFE) s at an elevation of	A datum—see Son The bottom of as the reference acent to the build ence level from the first floodplain termining the ablevation datum of the elevations	ection B, Item 7). the lowest horizontal stri- eet NGVD (or other FIR! e level from the selected iding. the selected diagram is epth number is available in management ordinance over reference level elev- used in measuring the ei- to the datum system us	datum—see S diagram is feet a b, is the building e? Yes rations: K NG evations is diffeed on the FIRM	above or below (check g's lowest floor (reference) No Unknown	
. The reference level elevat	tion is based as: V	ivi res : 1	(See Instructions on	Page 4)		
(NOTE: Use of constructic case this certificate will only will be required once const	on drawings is only very ly be valid for the build	alid if the building	n does not yet have the	rafaranca lavai	floor in place, in which tion Elevation Certificate	
The elevation of the lowes Section B, Item 7)	st grade immediately a	adjacent to the b	ouilding is:65	7 feet NGVD	(or other FIRM datum-see	
	SE	CTION D COM	MUNITY INFORMATIO	N		
וש וושני ווש וטיישון וושטו מש	delitied in the commit	UTITY'S TIOOODIAIT	management ordinance	the elevation	ndicated in Section C, Item 1 of the building's "lowest	
floor" as defined by the ord Date of the start of constru	dinance is:	teet NG	VD (or other FIRM datur	n-see Section	B, Item 7).	
FEMA Form 81-31, MAY 93	REPLACES AL	L PREVIOUS EDITIO	ONS	SEE DE	VERSE SIDE FOR CONTINUATION	

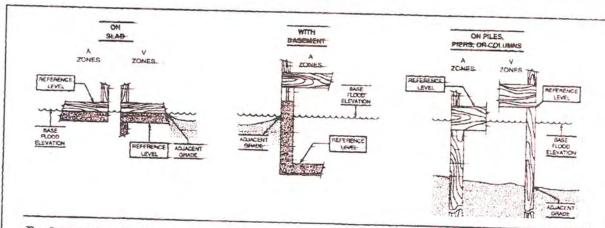
SECTION E CERTIFICATION

This certification is to be signed by a land surveyor, engineer, or architect who is authorized by state or local law to certify elevation information when the elevation information for Zones A1–A30, AE, AH, A (with BFE).V1–V30, VE, and V (with BFE) is required. Community officials who are authorized by local law or ordinance to provide floodplain management information, may also sign the certification. In the case of Zones AO and A (without a FEMA or community issued BFE), a building official, a property owner, or an owner's representative may also sign the certification.

Reference level diagrams 6, 7 and 8 - Distinguishing Features-If the certifier is unable to certify to breakaway/non-breakaway wall, enclosure size, location of servicing equipment, area use; wall-openings, or unfinished area Feature(s), then list the Feature(s) not included in the certification under Comments below. The diagram number, Section C, Item 1, must still be entered.

I certify that the information in Sections B and C on this certificate represents my best efforts to interpret the data available. I understand that any false statement may be punishable by fine or imprisonment under 18 U.S. Code, Section 1001.

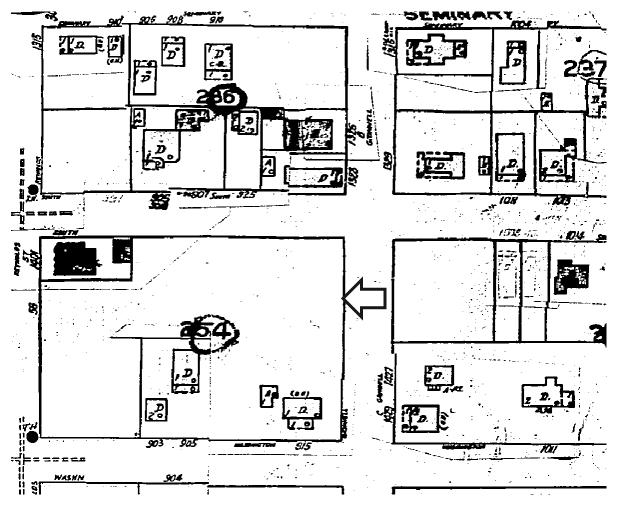
CERTIFIE	ROBERT Reece		LICENSE NUMBI	R (or Affix Seal)		#5636	
TITLE	Professional Surveyor & Mapper	COMPANY	NAME	R. E. Reece, P.A.		#3030	
ADDRESS	3688 Treasure Island St.	CITY	Big Pine K	еу	STATE Florida	33043	
SIGNATUR	1 / GRUCE		DATE	3/22/99	PHONE (305) 87	72-1348	
COMME	N/5:	-					
COMME	NTS:						



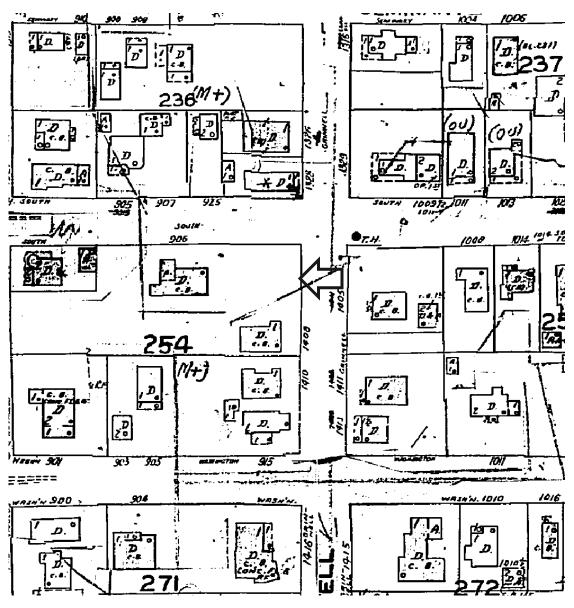
The diagrams above illustrate the points at which the elevations should be measured in A Zones and V Zones.

Elevations for all A Zones should be measured at the top of the reference level floor.

Elevations for all V Zones should be measured at the bottom of the lowest horizontal structural member.



1948 Sanborn Map




1962 Sanborn Map


PROJECT PHOTOS




1400 Grinnell Street in 1979. From the Property Appraiser's records, Monroe County Library.














































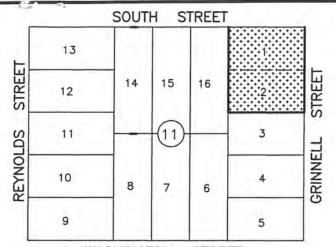
906 SOUTH STREET (ADJACENT TO SUBJECT PROPERTY)











WASHINGTON STREET

LOCATION

Lots 1 & 2, Square 11, Tract 18 "WEBB REALTY COMPANY"

(P.B. 1, pg. 42) City of Key West

SURVEYOR'S NOTES:

North arrow based on Plat Reference Bearing: R/W South Street 3.4 denotes existing elevation Elevations based on N.G.V.D. 1929 Datum Bench Mark No.: V-276 Elevation: 7.215' Title search has not been performed on said or surrounding properties. No Title Opinion or Abstract to the subject property has been provided. It is possible that there are Deeds, Easements, or other instruments (recorded or unrecorded) which may affect the subject property. No search of the Public Records has been made by the Surveyor.

MONUMENTATION:

A = FPK

 Δ = SPK, P.L.S. No. 2749

• = FIB/FIP

@ = SIB, 1/2'

Field Work performed on: 7/6/17

LEGAL DESCRIPTION:

On the Island of Key west and known on William A. Whitehead's Map of said Island, delineated in A.D. 1829 as Tract 18, but now better known and described as Lots 1 and 2, in Square 11, Tract 18, according to the Webb Reality Company's Diagram recorded in Plat Book Number 1, Page 42, Monroe County, Florida records:

COMMENCING at the corner of South and Grinnell Streets and runs Southwest on South Street 80 feet; thence at right angles Southeasterly 89 feet, 4 inches (89.33'); thence at right angles Northeasterly 80 feet to Grinnell Street; thence along Grinnell Street Northwesterly 89 feet, 4 inches (89.33') to the Place of Beginning.

LEGEND				
A/C BAL	Air Conditioner Balcony	LB	Licensed Business Number	
BM	Bench Mark	M	Measured	
CB	Catch Basin	N.T.S.	Not To Scale	
Ç	Center Line	O.R.	Official Records	
CO	Clean Out	OH	Over Head	
CONC	Concrete	P	Plat	
C.B.S.	Concrete Block Stucco	PB	Plat Book	
CUP	Concrete Utility Pole	P.O.B.	Point Of Beginning	
COV'D	Covered	P.O.C.	Point Of Commence	
D	Deed	R/W	Right Of Way	
ELEV	Elevation	SIB	Set Iron Bar	
F.FL.	Finished Floor Elevation	SPK	Set Iron Pipe Set Nail And Disc	
FD	Found	STY	Story	
FIB FPK	Found Iron Bar Found Nail & Disc	UP	Utility Pole	
INV	Invert	WM	Water Meter	
IRR	Irregular	WV	Water Valve	
	SYMBO	LS		
M	Concrete Utility Pole	\$ Ø	Street Light	
•	Fire Hydrant	Ø	Wood Utility Pole	
@	Sanitary Sewer Clean Out		Metal Utility Pole	

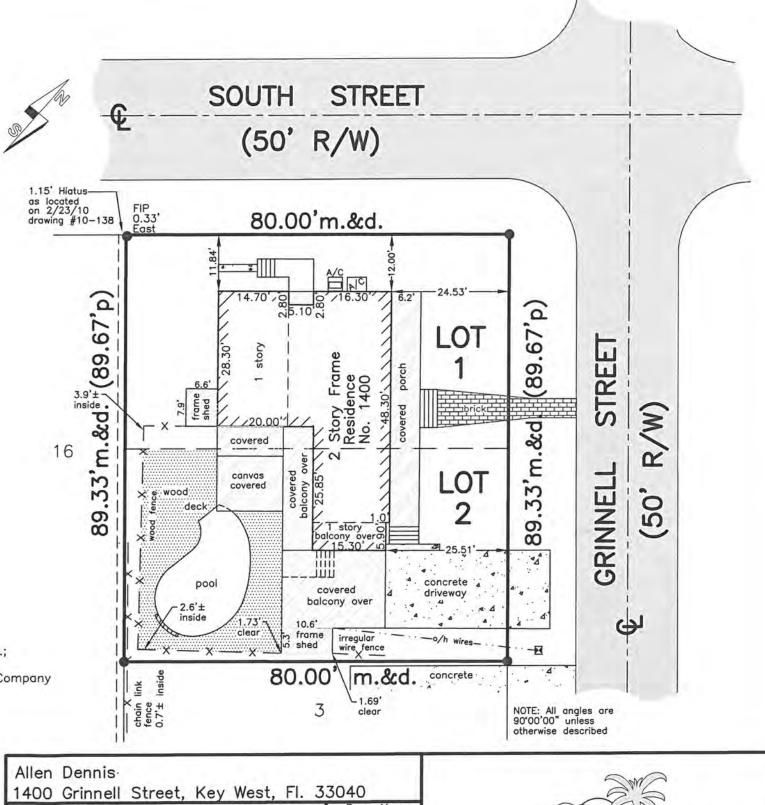
CERTIFICATION MADE TO: Allen Dennis; Cardinal Financial Company, LP.; First International Title, Inc.; First American Title Insurance Company

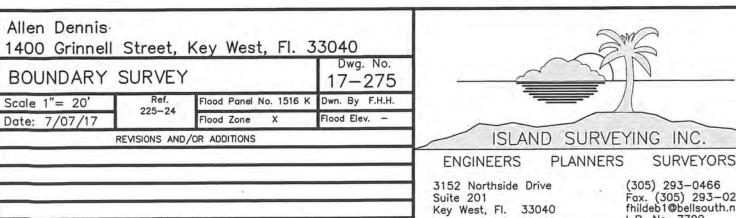
CERTIFICATION:

I HEREBY CERTIFY that the attached Boundary Survey is true and correct to the best of my knowledge and belief; that it meets the minimum technical standards adopted by the Florida Board of Land Surveyors, Chapter 5J-17 Florida Statute Section 472.027, and the American Land Title Association, and that there are no visible encroachments unless shown hereon.

FREDERICK H. HILDEBRANDT Professional Land Surveyor & Mapper No. 2749 Professional Engineer No. 36810 State of Florida

NOT VALID UNLESS EMBOSSED WITH RAISED SEAL & SIGNATURE





fred\drawnings\keywest\block171\1400arinnell

(305) 293-0466 Fax. (305) 293-0237 fhildeb1@bellsouth.net L.B. No. 7700

REVISED DESIGN

1400 Grinnell Street, Key West, Florida Application for Certificate of Appropriateness HARC Agenda of 27 August 2019

Architect's Response to Preservation Planner's Staff Report

Prepared by Robert L Delaune, Architect

NOTE: the discussion below was presented in person at the first hearing of this application at the August 27 HARC meeting. I am submitting it in writing as a supplement to the application since not all HARC members were present at that meeting, and in the interest of saving time at the December 17 meeting by allowing all members to review it ahead of time.

General: Of the 67 guidelines (33 for additions, 25 for new construction, and 9 for outbuildings), the staff report finds the application to be not in compliance with 14 of them. Seven of these fourteen deal with the same issues - - the scale and massing of the proposed construction relative to the surrounding structures - - so I will address these a group at the end of this discussion. These are as follows.

Additions #12 and #13 New Construction #1, 8, 11, and 14 Outbuildings #4

Guidelines requiring individual comment:

Additions #6: "An additional shall be attached to a less public elevation".

Response: Surely this Guideline is not intended to apply to non-historic, non-contributing structures. This would not make any sense..

New Construction #20: Roof decks and widow's walks are not allowed on new residential construction...The use of roof decks... that clearly jeopardize the privacy of immediately adjacent properties is prohibited".

Response: The structure already includes a large roof deck area located very close to the side property line, thus potentially violating the privacy of the neighboring property. The proposed new roof deck is smaller than the existing and it is located further from the property lines. In addition, the only adjacent property that even remotely have its privacy jeopardized by the proposed new roof deck has its mostly blank, service side facing toward the roof deck, and it's primary openings and outdoor living area on the opposite side of the lot with its roofs intervening to block any potential view.

New Construction #25: "Solid to void ratios of walling to doors and windows shall be similar to the typology in the area".

Response: The proposed addition and outbuilding comply with this criteria.

Outbuildings #1: "Accessory structures shall be compatible with the principal structure on the lot in terms of materials, detailing, color, style, design, height, scale, and massing".

Response: It is.

Outbuildings #3: "The accessory structure should not exceed the height of the primary structure on the site:

Response: It doesn't.

Outbuildings #9: "Construction of new outbuildings must comply with all other criteria for new construction in the historic district".

Response: I've addressed compliance with those guidelines elsewhere.

Guidelines to be addressed as group due the similarities in their subject matter relative to this application:

Additions #12 and #13

New Construction #1, 8, 11, and 14

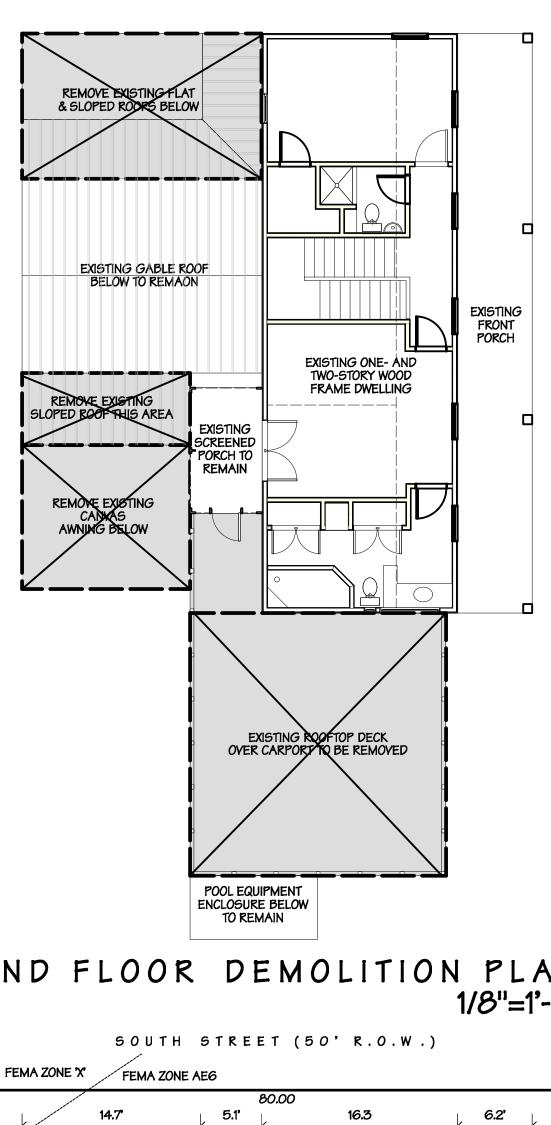
Outbuildings #4

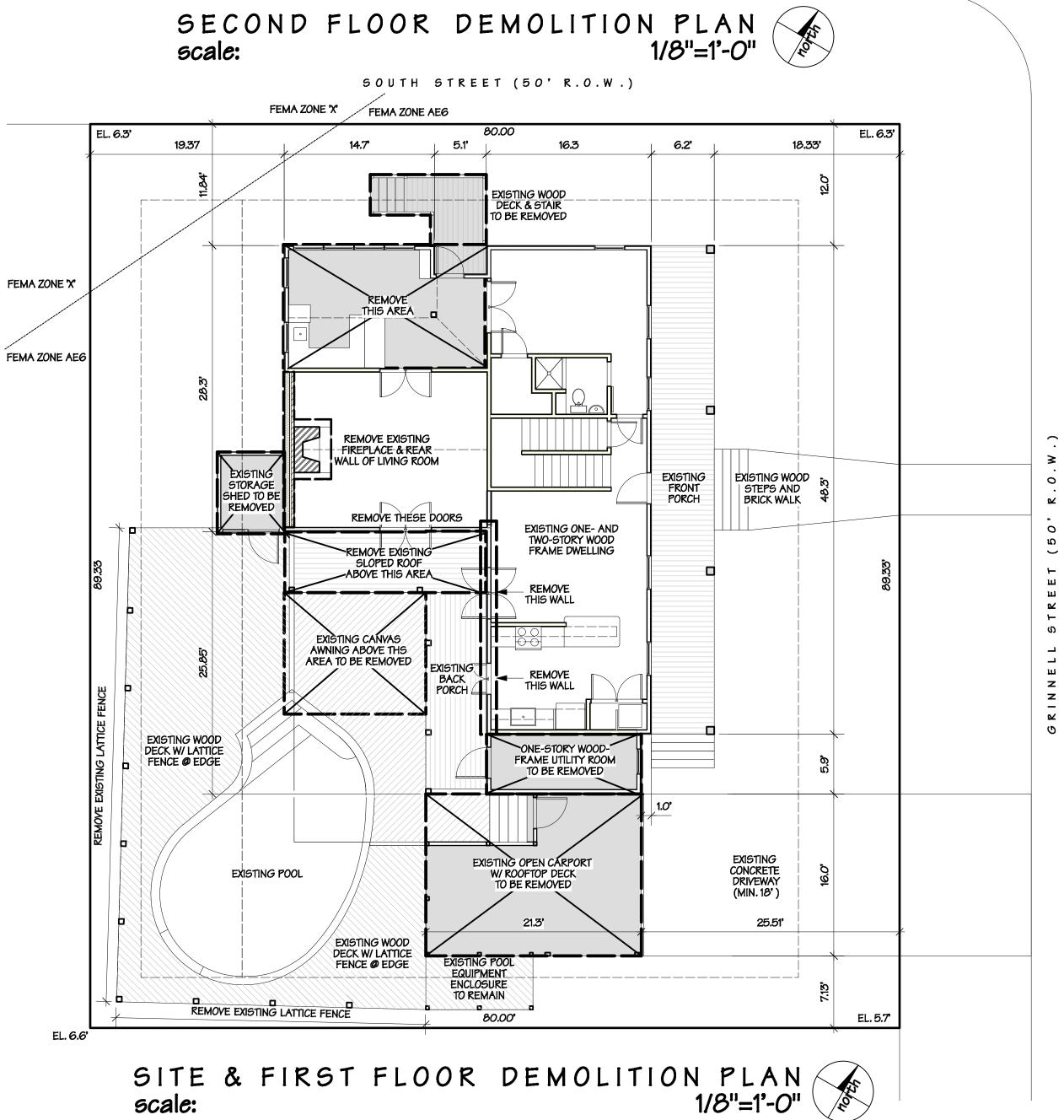
Response: All of these guidelines deal with the massing and scale of the proposed structures relative to the surrounding structures. It is my position the surrounding structures on the 1400 block of Grinnell, which are not contributing structures and which are almost all small. low-slung, one-story CBS dwellings (with the exception of the one-story, pre-fabricated, wood frame house located directly across Grinnell Street from the subject parcel) are not the kinds of structures and do not create the kind of streetscape that the guidelines are intended to defer to or for new design work to take their clues from.

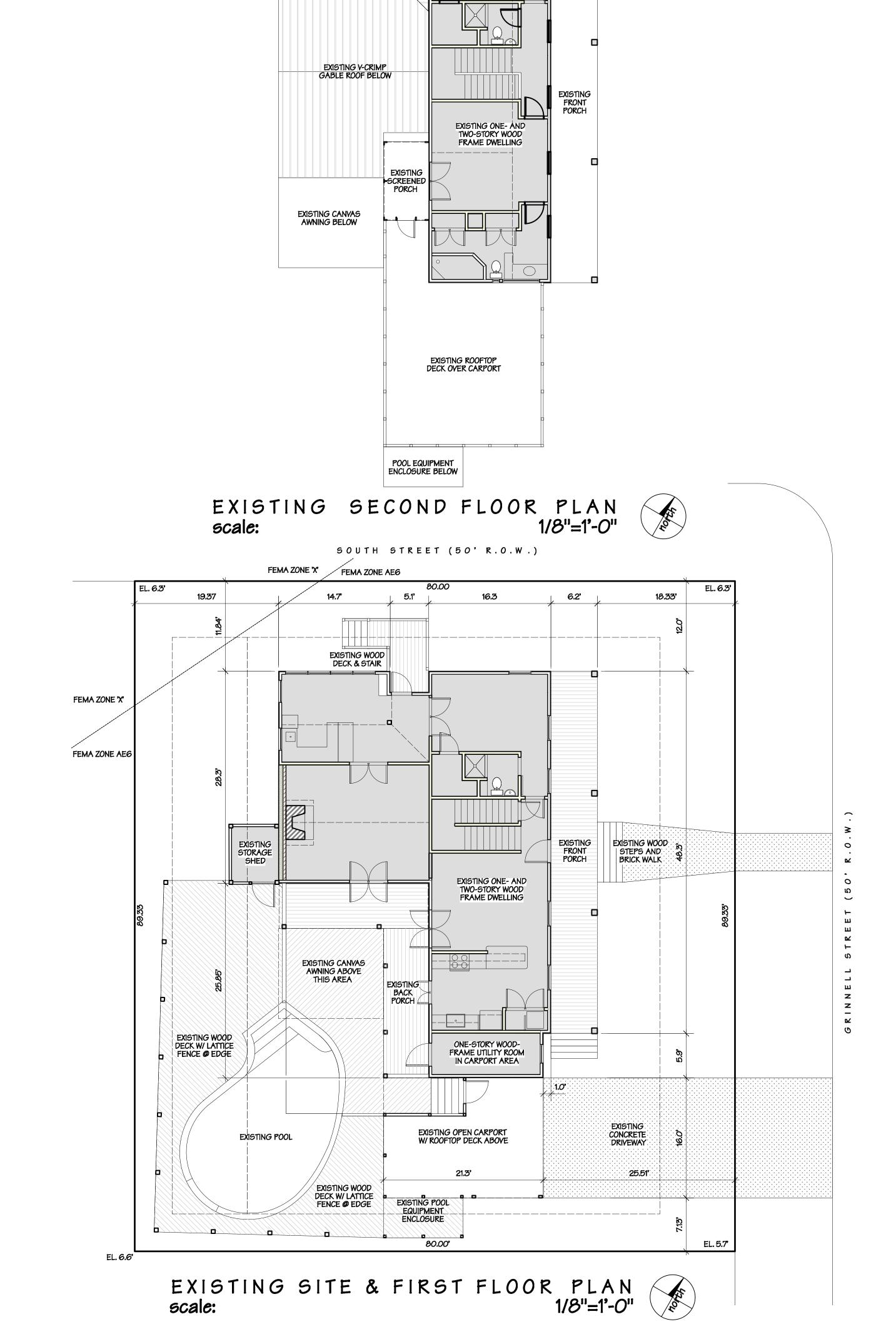
It is my opinion that an application to demolish any of these structures would be approved, and that any application to construct one of these structures today would be denied.

It is my further opinion that the proposed design is compatible with the scale, massing, streetscape, etc. of the rest of the surrounding neighborhood (other than the 1400 block of Grinnell Street), which consists almost entirely of contributing structures and compatible newer construction.

The HARC members at the August meeting seemed to indicate that they were in general agreement with these positions, but some commissioners did think that the design proposal address as well as it might the issue of the scale of the existing (non-historic, non-contributing) 'eyebrow' house. In response to these comments, the design proposal has been revised to reduce the width of the proposed two-story addition on the Grinnell Street side of the property, and to change the roof form of the linking element (or 'hyphen' between the existing house and The proposed addition from a gable roof to a flat roof. This roof from change, together with the fact that the linking element is set back from the facade of both the existing house and the proposed addition, successfully addresses the previously massing concerns in the design.







EXISTING FLAT ROOF BELOW

SHED ROOF

Robert 619 Eator ph/fax: (3 25 JULY 2019 REVISED 8/19/19 REVISED 11/20/19 LOT AREA: 7146 S.F.

LAND USE DISTRICT: HISTORIC MEDIUM DENSITY RESIDENTIAL (HMDR)

FEMA FLOOD ZONE: AE6 (+ SMALL AREA OF ZONE X @ N.W. CORNER OF SITE) ALLOWED/ PROPOSED REQUIRED

BUILDING COVERAGE: 2858 S.F. (40%) 2362 S.F. (33.1%) 2773 S.F. (39.4%) IMPERVIOUS SURFACE RATIO:

2773 S.F. POOL: DRIVEWAYS:

ENTRY WALK: TOTAL IMPERVIOUS: 4288 S.F. (50%) 3308 S.F. (46.3%) 3679 S.F. (51.5%) OPEN SPACE RATIO: IMPERVIOUS: 3308 S.F. 3679 S.F.

OPEN WOOD DECK: TOTAL NON-OPEN SPACE: 4118 S.F. (57.6%) 4273 S.F. (59.8%) 2501 S.F. (35%) 3028 S.F. (42.4%) 2828 S.F. (40.2%) REQ'D OPEN SPACE: SETBACKS (PRIMARY STRUCTURE) FRONT R. SIDE (STREET SIDE) NO CHANGE 7.5' NO CHANGE L. SIDE REAR NO CHANGE

SETBACKS (ACCESSORY STRUCTURE):
FRONT N/A
R. SIDE 7.5'
L. SIDE 5' 7.5° N/A 5.0°

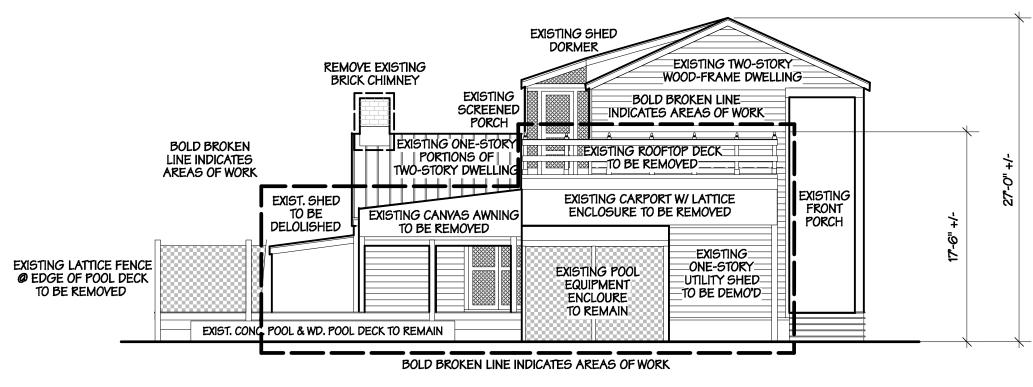
ACCESSORY STRUCTURE REAR YARD COVERAGE:

132 S.F. 132 S.F. GARAGE/WORKSHED: TOTAL YARD COVERAGE: 402 S.F. (30%) 292 S.F. (21.8%) 132 S.F. (9.8%)

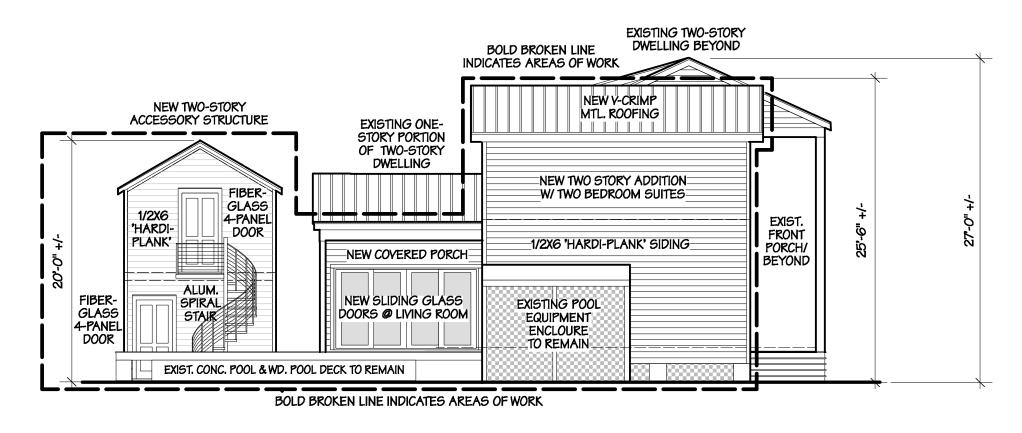
PRIMARY STRUCTURE: NO CHANGE ACCESSORY STRUCTURE: N/A 20° +/-

SITE DRAINAGE CALCULATIONS

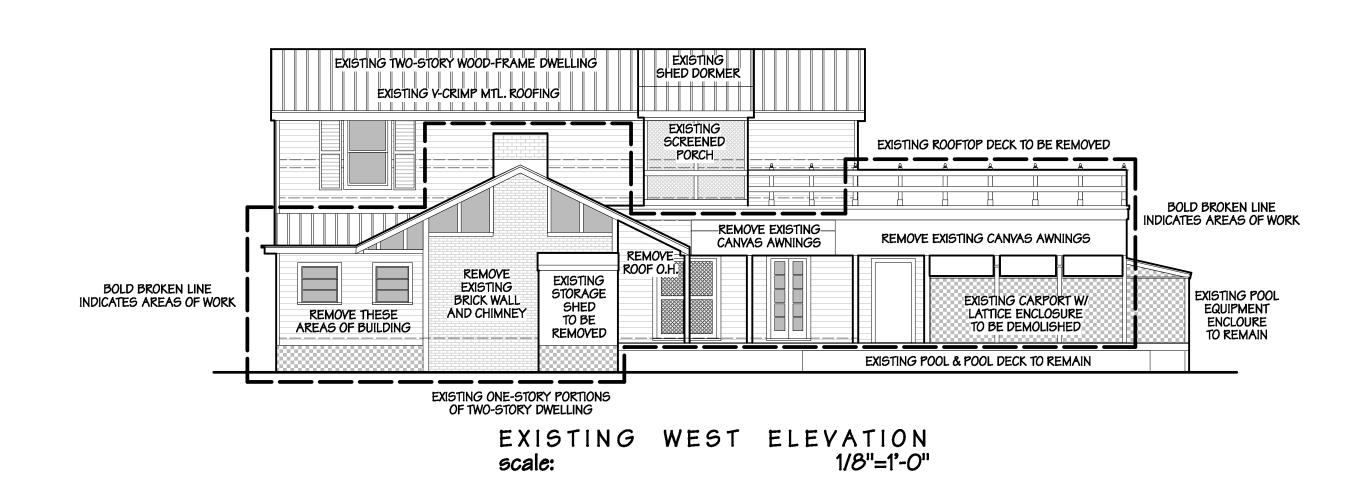
382 S.F. INCREASE IN IMPERVIOUS AREA X 1" RAINFALL = 32 C.F. REQ'D NEW STORMWATER RENTENTION VOLUME

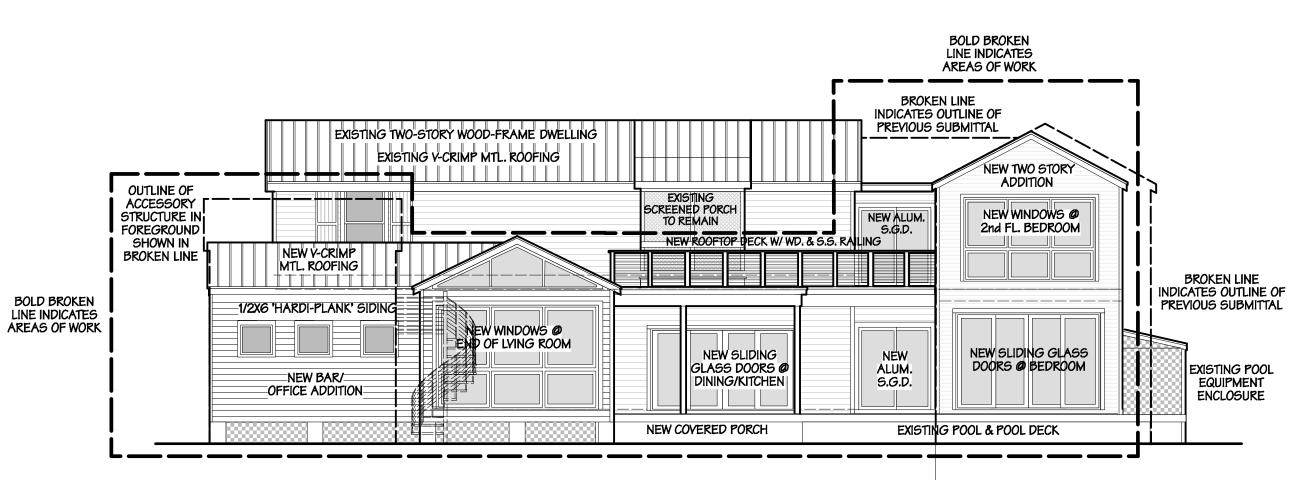


EXISTING SOUTH ELEVATION 1/8"=1'-0" scale:

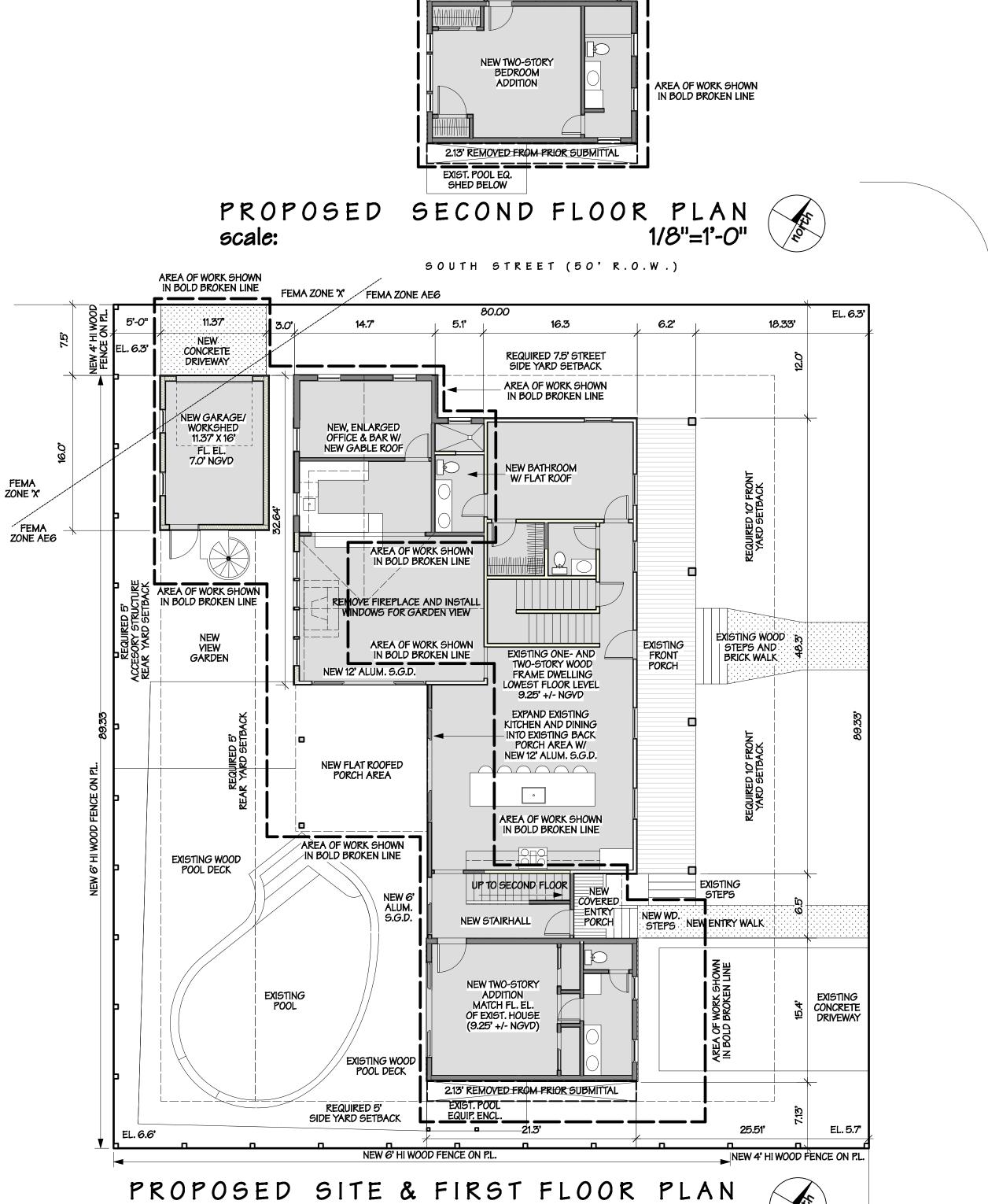


PROPOSED SOUTH ELEVATION 1/8"=1'-0"





PROPOSED WEST ELEVATION 1/8"=1'-0"



AREA OF WORK SHOWN IN BOLD BROKEN LINE

EXISTING

FRONT

EXISTING & NEW

WD. STEPS BELOW

EXISTING ONE- AND

TWO-STORY WOOD

FRAME DWELLING

TO 1st FL.

NEW STAIRWELL

ROOF

@ NEW

BATH

SCREENED

PORCH |

EXISTING

ROOFTOP

DECK

STUDIO

AREA OF WORK SHOWN

IN BOLD BROKEN LINE

scale:

AREA OF WORK SHOWN

IN BOLD BROKEN LINE

ROOF.

EXISTING GABLE ROOF BELOW

NEW WD. DECK

Ø NEW FLAT

PORCH ROOF

ACCESSORY STRUCTURE WEST ELEVATION scale: 1/8"=1'-0"

NOTE: EAST SIDE SIM.

EXCEPT NO WINDOWS

NEW V-CRIMP

MTL. ROOFING

ALUMINUM WINDOWS

SPIRAL STAIR

00 同

25 JULY 2019

REVISED 8/19/19

REVISED 11/20/19

1328 GRINNELL STREET (REAR)

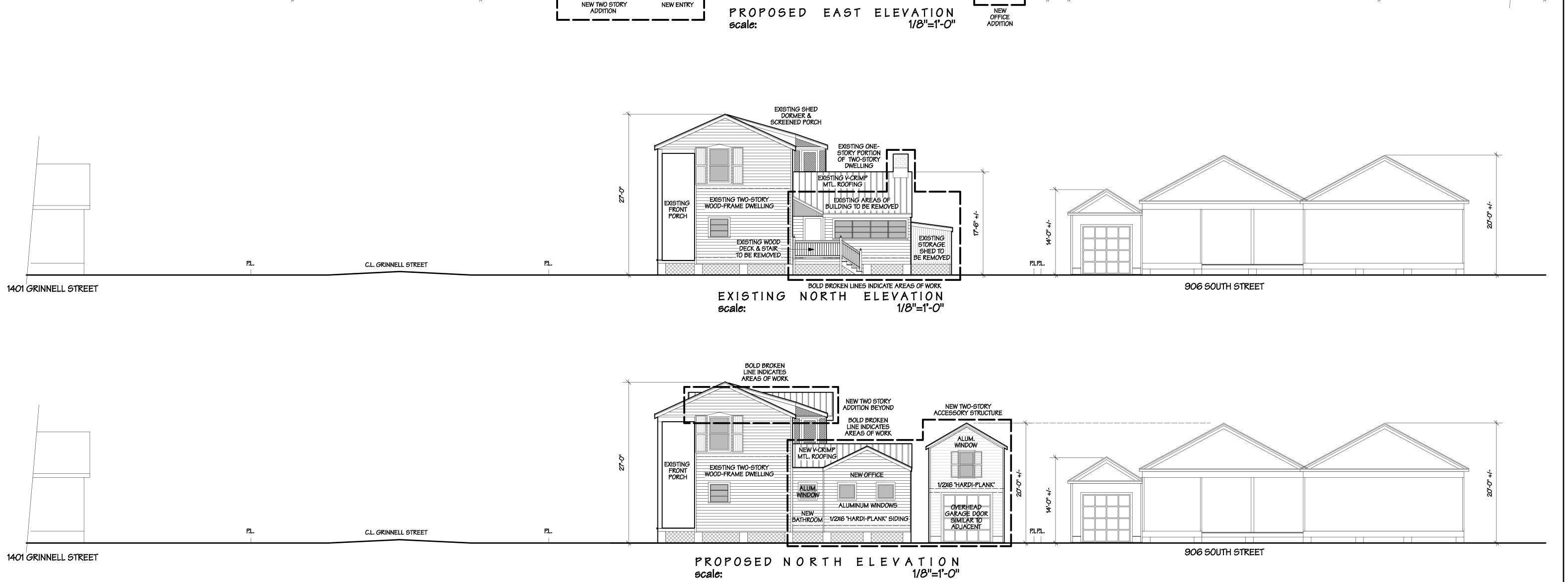
1328 GRINNELL STREET (REAR)

1328 GRINNELL STREET

1328 GRINNELL STREET

P.L.

C.L. SOUTH STREET



EXISTING TWO-STORY WOOD-FRAME DWELLING

EXISTING V-CRIMP MTL. ROOFING

EXISTING FRONT PORCH

EXISTING EAST ELEVATION scale: 1/8"=1'-0"

EXISTING TWO-STORY WOOD-FRAME DWELLING

EXISTING V-CRIMP MTL. ROOFING

EXISTING FRONT PORCH

EXISTING DECK & STAIR TO BE REMOVED

BOLD BROKEN LINE INDICATES AREAS OF WORK

V-CRIMP ROOFING

1/2X6 'HARDI-PLANK' SIDING

EXIST. 2nd FL. DATUM EL. 11.0'

EXIST. 1st FL. DATUM EL. O.O' (9.24' NGVD)

EXISTING ROOFTOP DECK TO BE REMOVED

EXISTING CARPORT & UTILITY
ROOM TOBE REMOVED

BOLD BROKEN LINE INDICATES AREAS OF WORK

2nd FL. DATUM EL. 10.0'

1/2X6 'HARDI-PLANK' SIDING

1st FL. DATUM EL. O.O (9.24' NGVD)

NEW TWO STORY ADDITION

BROKEN LINE INDICATES OUTLINE OF PREVIOUS SUBMITTAL

EXISTING POOL EQUIPMENT ENCLOURE TO REMAIN

BROKEN LINE INDICATES OUTLINE OF PREVIOUS SUBMITTAL

EXISTING POOL EQUIPMENT ENCLOSURE

1410 GRINNELL STREET

1410 GRINNELL STREET

1408 GRINNELL STREET

1408 GRINNELL STREET

The Historic Architectural Review Commission will hold a public meeting at <u>5:30 p.m.</u>, <u>December 17, 2019 at City Hall</u>, 1300 White Street, Key West, Florida. The purpose of the hearing will be to consider a request for:

RENOVATIONS TO EXISTING HOUSE. ALTERATIONS TO REAR AND NORTHWEST SIDE ELEVATIONS, INCLUDING A TWO-STORY ADDITION AT SOUTH SIDE OF THE HOUSE. NEW TWO-STORY ACCESSORY STRUCTURE THAT WILL SERVE AS A GARAGE WITH DRIVEWAY. NEW GARDEN FACING GRINNELL STREET WITH 6' HIGH WOOD PRIVATE FENCE. DEMOLITION OF EXISTING NON-HISTORIC ATTACHED CARPORT AND PORTIONS OF MAIN BUILDING AT ITS NORTHWEST CORNER.

#1400 GRINNELL STREET Applicant – Robert Delaune, Architect Application #H2019-0028

If you wish to see the application or have any questions, you may visit the Planning Department during regular office hours at 1300 White Street, call 305-809-3973 or visit our website at www.citvofkevwest-fl.gov.

ADA ASSISTANCE: It is the policy of the City of Key West to comply with all requirements of the Americans with Disabilities Act (ADA). Please call the TTY number at 800-955-8771 or 800-955-8770 (Voice) or the ADA Coordinator at 305-809-3811 at least five business days in advance for sign language interpreters, assistive listening devices, or materials in accessible format.

THIS NOTICE CAN NOT BE REMOVED FROM THE SITE UNTIL HARC FINAL DETERMINATION

HARC POSTING AFFIDAVIT

STATE OF FLORIDA:

COUNTY OF MONROE:
BEFORE ME, the undersigned authority, personally appeared ROBERT
depose and says that the following statements are true and correct to the best of his/her knowledge and belief:
1. That a legal notice for Public Notice of Hearing of the Historic Architectural Review Commission (HARC) was placed on the following address:
GTH day of DECEMBER, 2019.
This legal notice(s) contained an area of at least 8.5"x11".
The property was posted to notice a public hearing before the Key West Historic Architectural Review Commission to be held on
The legal notice(s) is/are clearly visible from the public street adjacent to the property.
The Certificate of Appropriateness number for this legal notice is #2019-0028
2. A photograph of that legal notice posted in the property is attached hereto.
Signed Name of Affiant:
Date: 12 6 19
Address: (019 EATEN ST #1
City: KET WEST
State, Zip: FL 33040
The forgoing instrument was acknowledged before me on this
December, 2019.
By (Print name of Affiant) Robert Leonce Delaune who is personally known to me or has produced D1 as identification and who did take an oath.
NOTARY PUBLIC Sign Name: Margarita PedroZa Print Name: Margarita PedroZa Notary Public - State of Florida (seal) MARGARITA PEDROZA Commission # GG 367847 Expires August 20, 2023 Bonded Thru Troy Fall Insurance 800-385-7019
My Commission Expires:





The Historic Architectural Review Commission will hold a public meeting at 5:30 n.m. December 17, 2019 at City Hall, 1300 White Street, Key West, Florida. The purpose of the hearing will be to consider a request fice:

RENOVATIONS TO EXISTING HOUSE, ALTERATIONS TO REAR AND NORTHWEST SIDE ELEVATIONS, INCLUDING A TWO-STORY ADDITION AT SOUTH SIDE OF THE BOUSE, NEW TWO-STORY ACCESSORY STRUCTURE THAT WILL SERVE AS A GARAGE WITH DRIVEWAY, NEW GARDEN FACING GRINNELL STREET WITH 6" HIGH WOOD PRIVATE FENCE DEMOLITION OF EXISTING NON-HISTORIC ATTACHED CARPORT AND PORTIONS OF MAIN BUILDING AT ITS NORTHWEST CORNER.

F1499 GRINNELL STREET Applicant - Robert Delaune, Architect Application #H2019-0028

a wish to see the application or have any questions, you may visit the Planning Department during regular a bours at 1300 or bins Survey, call 305-309, 3973 or visit our website at a more city decreased for the city of survey.

All the companies of the companies of the city of survey with a companies of the city of survey of survey of the city of survey of sur

THE MOTION CANNOT BE RESIDEND FROM THE MIT AND STARK STRAIL SETTEMBER THAN

PROPERTY APPRAISER INFORMATION



Disclaimer

The Monroe County Property Appraiser's office maintains data on property within the County solely for the purpose of fulfilling its responsibility to secure a just valuation for ad valorem tax purposes of all property within the County. The Monroe County Property Appraiser's office cannot guarantee its accuracy for any other purpose. Likewise, data provided regarding one tax year may not be applicable in prior or subsequent years. By requesting such data, you hereby understand and agree that the data is intended for ad valorem tax purposes only and should not be relied on for any other purpose.

By continuing into this site you assert that you have read and agree to the above statement.

Summary

 Parcel ID
 00039730-000000

 Account#
 1040461

 Property ID
 1040461

 Millage Group
 10KW

Location 1400 GRINNELL St, KEY WEST

Address

 Legal
 KW WEBB REALTY CO SUB PB1-42 LOTS 1 & 2 SQR 11 TR 18 OR217-277/78 OR379-1052/53

 Description
 OR751-1901 OR769-1707 OR780-862 OR791-1849 OR796-673M/L OR899-2021 OR989-142

 OR1264-152AFF OR1494-2358/59PET OR1495-1303/05ORD OR1568-2428P/R OR2027

2014/15 OR2864-2109/11

(Note: Not to be used on legal documents.)

Neighborhood 6131

Property Class SINGLE FAMILY RESID (0100)

Subdivision The Webb Realty Co Sec/Twp/Rng 05/68/25

Affordable No

Housing



Owner

DENNIS ALLEN 1400 GRINNELL ST Key West FL 33040

Valuation

	2019	2018	2017	2016
+ Market Improvement Value	\$537,194	\$542,790	\$329,468	\$289,476
+ Market Misc Value	\$39,415	\$39,623	\$40,371	\$41,869
+ Market Land Value	\$705,810	\$679,120	\$607,946	\$686,785
= Just Market Value	\$1,282,419	\$1,261,533	\$977,785	\$1,018,130
= Total Assessed Value	\$1,282,419	\$1,261,533	\$675,943	\$662,757
- School Exempt Value	(\$25,000)	(\$25,000)	(\$25,000)	(\$25,000)
= School Taxable Value	\$1,257,419	\$1,236,533	\$650.943	\$637.757

Land

Land Use	Number of Units	Unit Type	Frontage	Depth
RESIDENTIAL DRY (010D)	7,146.00	Square Foot	0	0

Buildings

Building ID 3115

Style 2 STORY ELEV FOUNDATION

Building Type S.F.R. - R1/R1 Gross Sq Ft 3610 Finished Sq Ft 2171 Stories 2 Floor Condition GOOD

Perimeter 314 Functional Obs 0 Economic Obs 0 Depreciation % 4

Interior Walls WALL BD/WD WAL

 Exterior Walls
 CUSTOM

 Year Built
 1979

 Effective YearBuilt
 2013

 Foundation
 WD CONC PADS

 Roof Type
 GABLE/HIP

 Roof Coverage
 METAL

 Flooring Type
 CONC S/B GRND

Heating Type FCD/AIR DUCTED with 0% NONE

Bedrooms 3 Full Bathrooms 3 Half Bathrooms 0 Grade 650 Number of Fire PI 1

Code	Description	Sketch Area	Finished Area	Perimeter
CPF	CARPORT FIN	336	0	0
FLA	FLOOR LIV AREA	2,171	2,171	0
OUU	OP PR UNFIN UL	484	0	0
OPF	OP PRCH FIN LL	553	0	0
PUF	SC PRCH FIN UL	66	0	0
ΤΟΤΔΙ	·	3,610	2 171	0

Yard Items

Description	Year Built	Roll Year	Quantity	Units	Grade
CUSTOM PATIO	1978	1979	1	450 SF	3
CONC PATIO	1978	1979	1	512 SF	2
WOOD DECK	1978	1979	1	750 SF	3
BRICK PATIO	1984	1985	1	105 SF	4
FENCES	1984	1985	1	60 SF	5
WALL AIR COND	1994	1995	1	1 UT	1
RES POOL	2006	2007	1	375 SF	3

Sales

Sale Date	Sale Price	Instrument	Instrument Number	Deed Book	Deed Page	
7/12/2017	\$1,475,000	Warranty Deed	2131547	2864	2109	
4/5/1999	\$555,000	Warranty Deed		1568	2428	
9/1/1986	\$210,000	Warranty Deed		989	142	

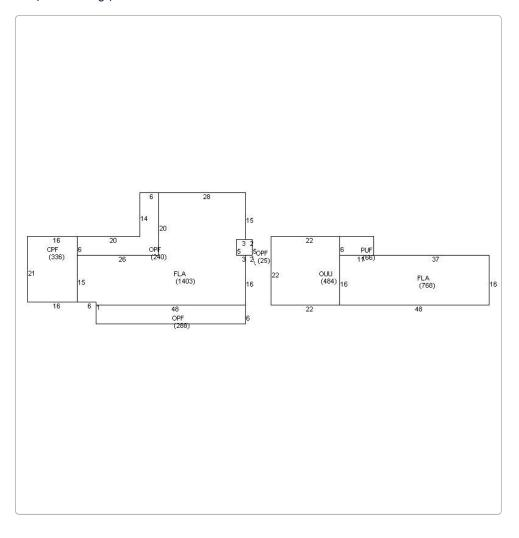
Permits

Number ♦	Date Issued ♦	Date Completed ♦	Amount ≑	Permit Type ◆	
13-0214	1/23/2013	1/23/2013	\$4,000	Residential	
06-3116	5/22/2006	8/11/2006	\$4,500	Residential	
02-1296	5/22/2002	9/5/2002	\$3,000	Residential	
99-1388	4/26/1999	11/5/1999	\$2,000	Residential	
98-2944	10/22/1998	11/5/1999	\$2,390	Residential	
98-1130	4/8/1998	10/22/1998	\$2,800	Residential	
B941723	5/1/1994	12/1/1994	\$895	Residential	

View Tax Info

View Taxes for this Parcel

Sketches (click to enlarge)



Photos



Мар



TRIM Notice

Trim Notice

2019 Notices Only

 $\textbf{No data available for the following modules:} \ Commercial \ Buildings, \ Mobile \ Home \ Buildings, \ Exemptions.$

The Monroe County Property Appraiser's office maintains data on property within the County solely for the purpose of fulfilling its responsibility to secure a just valuation for ad valorem tax purposes of all property within the County. The Monroe County Property Appraiser's office cannot guarantee its accuracy for any other purpose. Likewise, data provided regarding one tax year may not be applicable in prior or subsequent years. By requesting such data, you hereby understand and agree that the User Privacy Policy

GDPR Privacy Notice

Last Data Upload: 8/19/2019 11:04:33 AM

Version 2.3.0