

Historic Architectural Review Commission Staff Report for Item 6

To: Chairman Bryan Green and Historic Architectural Review Commission

Members

From: Kathleen McDonald, MHP

Historic Preservation Planner II

Meeting Date: August 25, 2020

Applicant: Artibus Design

Application Number: H2020-0022

Address: #1007 Thomas Street

Description of Work:

Demolition of enclosed front porch. Demolition of dormer roof, roof overhang and roof top terrace.

Site Facts:

The structure under review is a historic residence located at 1007 Thomas Street. According to the Monroe County Public Library record, the structure was built ca. 1918, and it appears on the 1926 Sanborn map. The structure was listed on the HARC survey as non-contributing, likely due to insufficient information, but the structure is very historic. The original front porch was enclosed sometime after 1965.

Ordinances Cited on Review:

- Section 102-217 (3), demolition for non-historic or non-contributing structures of the Land Development Regulations.
- Section 102-218 (b), Criteria for demolitions.

Staff Analysis:

A Certificate of Appropriateness is under review for renovations and a rear addition to a historic, non-contributing structure at 1007 Thomas Street. The proposal requires demolition of an enclosed front porch, front steps, a rear dormer roof, a rear roof

overhang, and a roof top terrace at the rear of the structure. All elements proposed for demolition are non-historic.

The historic architectural review commission shall not issue a certificate of appropriateness that would result in:

(1) Removing buildings or structures that are important in defining the overall historic character of a district or neighborhood so that the character is diminished;

It is staff's opinion that the removal of the non-historic elements will have no negative effect on the historic character of the neighborhood, and the removal of the front porch infill will enhance the streetscape.

(2) Removing historic buildings or structures and thus destroying the historic relationship between buildings or structures and open space;

The structures under review for demolition are not historic.

(3) Removing an historic building or structure in a complex; or removing a building facade; or removing a significant later addition that is important in defining the historic character of a site or the surrounding district or neighborhood.

The elements under review for demolition have not acquired historic significance that is important in defining the historic character of the site or its surroundings. The front porch infill to be removed is not appropriate to the historic house or streetscape.

(4) Removing buildings or structures that would otherwise qualify as contributing, as set forth in section 102-62(3).

It is staff's opinion that the non-historic structures in question will not qualify as contributing elements to the site or to the historic district in the near future.

It is staff's opinion that the Commission can review the request for demolition. If approved, this will be the only required reading for demolition.

APPLICATION

HARC MAJOR PROJECTS CERTIFICATE OF APPROPRIATENESS

\$400 NON-REFUNDABLE BASE APPLICATION FEE - OTHER FEES MAY BE APPLICABLE



City of Key West 1300 WHITE STREET KEY WEST, FLORIDA 33040

HARC COA # REVISION # INITIAL & DATE

FLOOD ZONE ZONING DISTRICT BLDG PERMIT #

A PRE-APPLICATION MEETING WITH HARC STAFF IS REQUIRED PRIOR TO SUBMITTAL

ADDRESS OF PROPOSED PROJECT:	1007 Thomas St								
NAME ON DEED:	Stephanie L. Nadeau	PHONE NUMBER (207) 332-634	1 7						
OWNER'S MAILING ADDRESS:	PO Box 584, Kennebunkport ME 04046	EMAIL lobco@roadrunner.com							
		PHONE NUMBER (305) 304-351:							
APPLICANT NAME:	Serge Mashtakov, PE	2							
APPLICANT'S ADDRESS:	3710 N Roosevelt Blvd, Key West, FL 33040	EMAIL serge@artibusdesign.com	m						
APPLICANT'S SIGNATURE:	Serge Mashtakov		DATE 07/17/2020						
ANY PERSON THAT MAKES CHANG	GES TO AN APPROVED CERTIFICATE OFAPPROPRIA	TENESS MUST SUBMIT A N	EW APPLICATION.						
LORIDA STATUTE 837.06: WHOEVER KNOWINGLY MAKES A FALSE STATEMENT IN WRITING AND WITH THE INTENT TO MISLEAD A PUBLIC SERVANT IN THE ERFORMANCE OF HIS OR HER OFFICIAL DUTY SHALL BE GUILTY OF A MISDEMEANOR OF THE SECOND DEGREE PUNISHABLE PER SECTION 775.082 OR 775.083. HE APPLICANT FURTHER HEREBY ACKNOWLEDGES THAT THE SCOPE OF WORK AS DESCRIBED IN THE APPLICATION SHALL BE THE SCOPE OF WORK THAT IS ONTEMPLATED BY THE APPLICANT AND THE CITY. THE APPLICANT FURTHER STIPULATES THAT SHOULD FURTHER ACTION BE TAKEN BY THE CITY FOR XCEEDING THE SCOPE OF THE DESCRIPTION OF WORK, AS DESCRIBED HEREIN, AND IF THERE IS CONFLICTING INFORMATION BETWEEN THE DESCRIPTION OF YORK AND THE SUBMITTED PLANS, THE AFOREMENTIONED DESCRIPTION OF WORK SHALL BE CONTROLLING. PROJECT INCLUDES: REPLACEMENT OF WINDOWS RELOCATION OF A STRUCTURE ELEVATION OF A STRUCTURE PROJECT INVOLVES A CONTRIBUTING STRUCTURE: YES NO INVOLVES A HISTORIC STRUCTURE: YES NO PROJECT INVOLVES A STRUCTURE THAT IS INDIVIDUALLY LISTED ON THE NATIONAL REGISTER: YES NO									
GENERAL:	PTION INCLUDING MATERIALS, HEIGHT, DIMENSION	o, oqoane i ooraoe, eoo	ATION, ETG.						
MAIN BUILDING: Open front and	restore front porch. Rear addition, inte	rior remodeling, repa	irs to all exterior						
walls, new 5v metal roofing, re	epairs to exterior wall siding on all walls	, replacement of all v	vindows and door						
New parking, a/c and pool equipment over concrete pad in rear.									
DEMOLITION (PLEASE FILL OUT AND A	TTACH DEMOLITION APPENDIX):								

APPLICATIONS MUST BE SUBMITTED IN PERSON WITH HARD COPIES BY 3PM ON THE SCHEDULED DEADLINE PLEASE SEND AN ELECTRONIC COPY OF ALL DOCUMENTS TO HARC@CITYOFKEYWEST-FL.GOV

ACCESSORY STRUCTURE(S): Pool and pool deck.	
PAVERS: Pervious pavers, old town herritage color	FENCES: 4ft and 6ft white wood picket fences
4x8 paver bricks	
DECKS: Coral stone tiled pool deck in rear	PAINTING: White paint color
SITE (INCLUDING GRADING, FILL, TREES, ETC):	POOLS (INCLUDING EQUIPMENT):
	12'x8' pool
ACCESSORY EQUIPMENT (GAS, A/C, VENTS, ETC.):	OTHER:

OFFICIAL USE ONLY:		HARC COMMISS	SION REVIEW	EXPIRES ON:
MEETING DATE:	A DDDOV/CD	NOT ADDDOVED	DEFENDED FOR FUTURE COM	INITIAL:
MEETING DATE:	APPROVED _	NOT APPROVED _	DEFERRED FOR FUTURE CONS	INITIAL:
MEETING BATTE.	APPROVED _	NOT APPROVED	DEFERRED FOR FUTURE CONS	SCHEASECHAR
MEETING DATE:	APPROVED _	NOT APPROVED	DEFERRED FOR FUTURE CONS	INITIAL:
REASONS OR CONDITIONS:				
STAFF REVIEW COMMENTS:				
FIRST READING FOR DEMO:		SECC	ND READING FOR DEMO:	
HARC STAFF SIGNATURE AND D	ATE:	HARC	CHAIRPERSON SIGNATURE AND DATE:	

THIS APPLICATION MAY BE REVIEWED BY PLANNING DEPARTMENT STAFF.

HARC Certificate of Appropriateness: Demolition Appendix

OF THE CITY	0'1 - (1/1/11
	City of Key West
	1300 WHITE STREET
	KEY WEST, FLORIDA 33040
WEET EL OF	

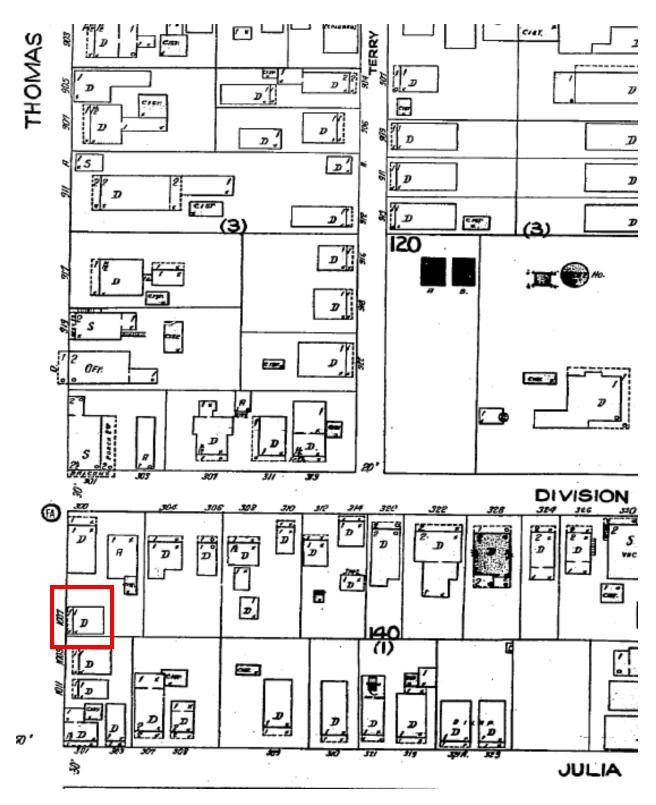
HARC COA #	INITIAL & DATE					
ZONING DISTRICT	BLDG PERMIT #					

FST, FLOR	
ADDRESS OF PROPOSED PROJECT:	1007 Thomas St. Kex West, FL 33040
PROPERTY OWNER'S NAME:	Stephanic Nadeau
APPLICANT NAME:	1007 Thomas St. Kex West, FL 33040 Stephanic Nagleau Stephanie Nagleau
Appropriateness, I realize that this project	and that the work shall conform to all applicable laws of this jurisdiction. By receiving a Certificate of will require a Building Permit approval PRIOR to proceeding with the work outlined above and that a cation. I also understand that any changes to an approved Certificate of Appropriateness must be
	DETAILED PROJECT DESCRIPTION OF DEMOLITION
Demolish wood stairs on	left side, Demolish Non historic dormer roof in rear. Demolish front
	emolish roof overhang and roof top terrace
CRITERIA F	OR DEMOLITION OF CONTRIBUTING OR HISTORIC STRUCTURES:
	ness may be issued for a demolition request, the Historic Architectural Review Commission ents are met (please review and comment on each criterion that applies);
	ontributing or historic building or structure, then it should not be demolished unless its condition is terioration or it does not meet any of the following criteria:
(a) The existing condition o	f the building or structure is irrevocably compromised by extreme deterioration.
(2) Or explain how the building or structu	ure meets the criteria below:
	characteristics of a type, period, or method of construction of aesthetic or historic significance in the
	and distinguishable building entity whose components may lack individual distinction.

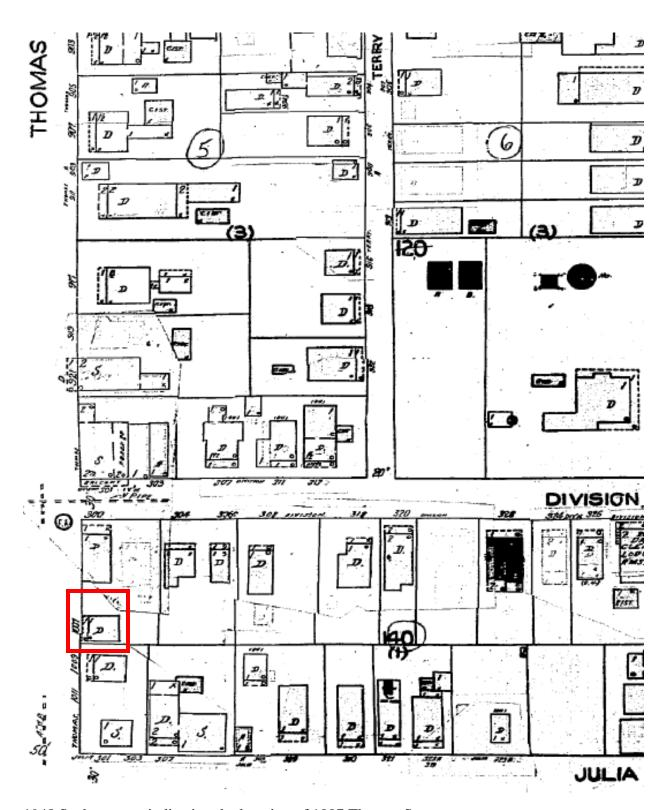
Nothing in this application is intended to alter the authority of the Building Official to condemn for demolition dangerous building as provided in Section 102-218 of the Land Development Regulations and Chapter 14 of the Code of Ordinances.
(b) Is not specifically associated with events that have made a significant contribution to local, state, or national history.
Not associated with events of local, state nor national history.
(c) Has no significant character, interest, or value as part fo the development, heritage, or cultural characteristics of the city, state or nation, and is not associated with the life of a person significant in the past.
No significatn character, interest, or value is affected by the proposed demolition.
(d) Is not the site of a historic event with significant effect upon society.
Property is not the site of a historic event.
(e) Does not exemplify the cultural, political, economic, social, or historic heritage of the city.
No cultural, political, economic, social, or historic heritage of the city is affected by the demolition.
(f) Does not portray the environment in an era of history characterized by a distinctive architectural style.
No distinctive architectural style is represented in rear roof overhangs nor in front porch.
(a) If a part of ar related to a course mark, or other distinctive area, nevertheless should not be developed or preserved.
(g) If a part of or related to a square, park, or other distinctive area, nevertheless should not be developed or preserved according to a plan based on the area's historic, cultural, natural, or architectural motif.
Not part of the above.
(h) Does not have a unique location or singular physical characteristic which represents an established and familiar visual feature of its neighborhood or of the city, and does not exemplify the best remaining architectural type in a neighborhood.

as provided in Section 102-218 of the Land Development Regulations and Chapter 14 of the Code of Ordinances.
Not a unique location.
(i) Has not yielded, and is not likely to yield, information important in history.
No historic information is yielded.
·
CRITERIA FOR DEMOLITION OF NON-CONTRIBUTING OR NON-HISTORIC STRUCTURES:
The following criteria will also be reviewed by the Historic Architectural Review Commission for proposed demolitions. The Commission shall not issue a Certificate of Appropriateness that would result in the following conditions (please review and comment on each criterion that applies);
(1) Removing buildings or structures that are important in defining the overall historic character of a district or neighborhood so that the character is diminished.
Historic character of the district and neighborhood will not be affected by the proposed demolition.
(2) Removing historic buildings or structures and thus destroying the historic relationship between buildings or structures and open space.
The application does not request the demolition of the historic building - only non historic elements and are proposed
to be demolished. Historic landscape will not be affected by the proposed demolition activities
(3) Removing an historic building or structure in a complex; or removing a building facade; or removing a significant later addition that is important in defining the historic character of a site or the surrounding district or neighborhood.
Not applicable
(4) Removing buildings or structures that would otherwise qualify as contributing.
Not applicable

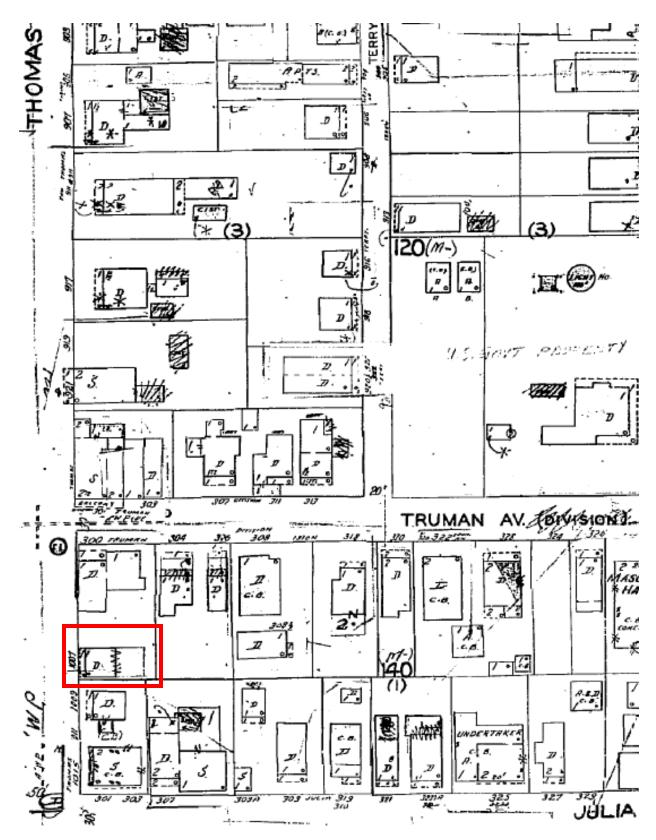
Nothing in this application is intended to alter the authority of the Building Official to condemn for demolition dangerous buildings,



1926 Sanborn map indicating the location of 1007 Thomas Street.



1948 Sanborn map indicating the location of 1007 Thomas Street.



1962 Sanborn map indicating the location of 1007 Thomas Street.

PROJECT PHOTOS



1965 photo of the structure at 1007 Thomas Street. Monroe County Public Library's record provides a year built ca. 1918.



2019 photo of the front elevation of the structure at 1007 Thomas Street from the Monroe County Property Appraiser.



photo of the left elevation of the structure at 1007 Thomas Street from the Monroe County Property Appraiser.



Left elevation of the structure at 1007 Thomas Street (1 of 2).



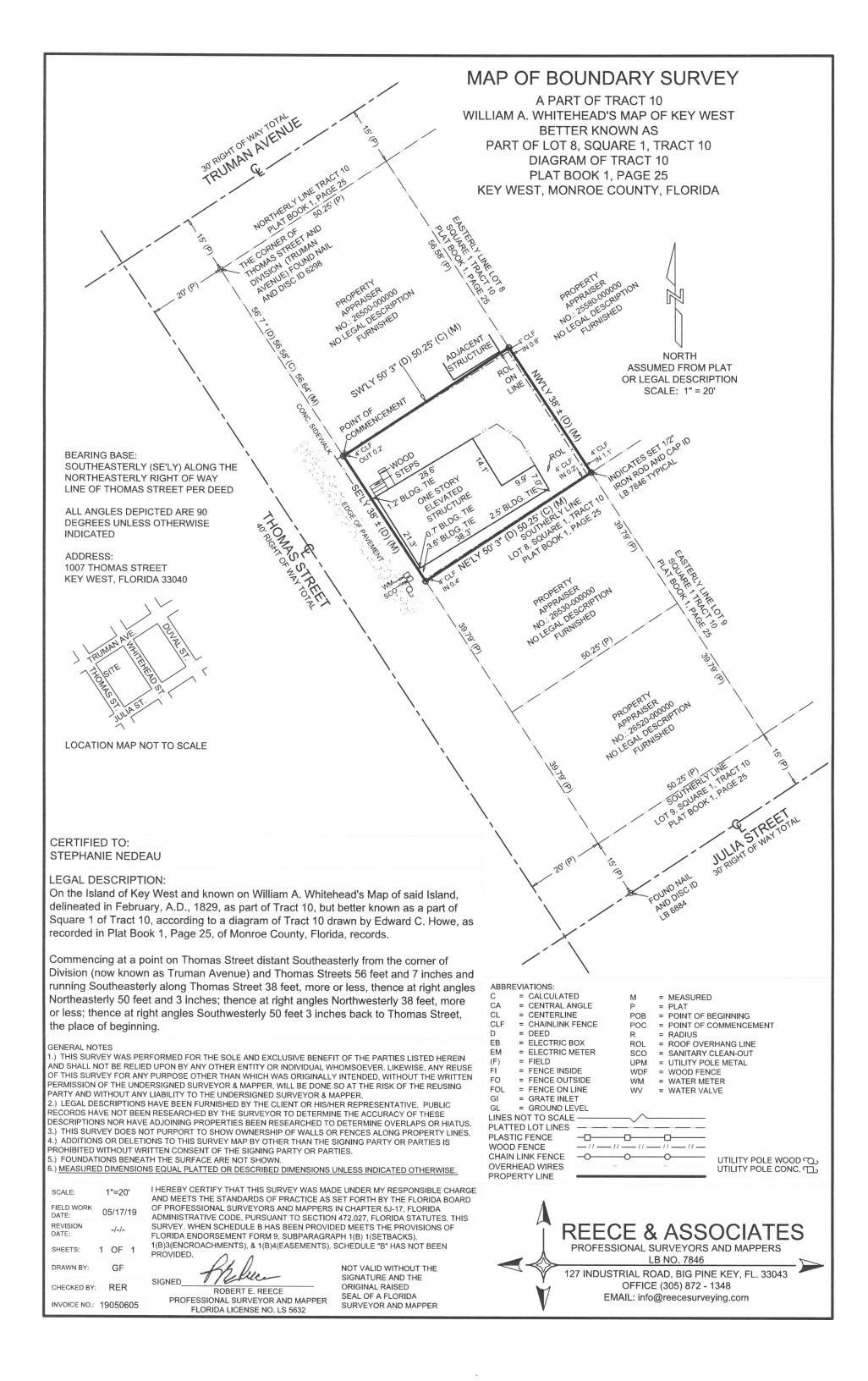
Left elevation of the structure at 1007 Thomas Street (2 of 2).



Front elevation of the structure at 1007 Thomas Street



Rear elevation of the structure at 1007 Thomas Street.



PROPOSED DESIGN

FOR 1007 THOMAS ST VARIANCE APPLICATION




SITE LOCATION

LOCATION MAP:

PROJECT LOCATION: 1007 THOMAS ST, KEY WEST, FL 33040

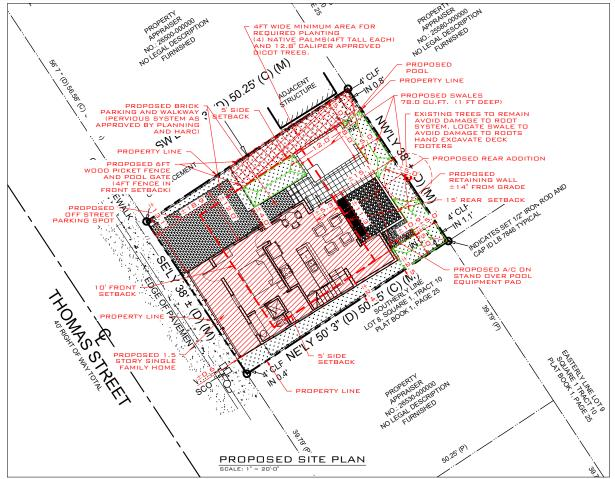
CLIENT: STEPHANIE L NADEAU

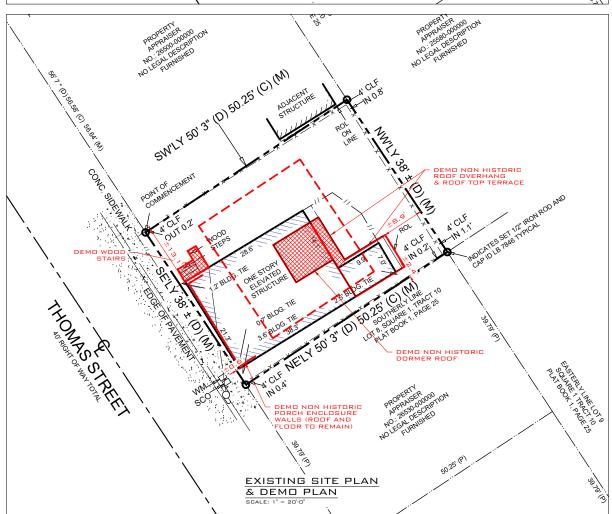


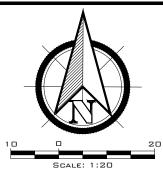
REV: DESCRIPTION:
STATUS: FINAL

ARTIBUS DESIGN

ENGINEERING AND PLANNING







SITE DATA:

TOTAL SITE AREA: ±1,909.2 SQ.FT

LAND USE: HMDR FLOOD ZONE: AE6

SETBACKS

FRONT: REQUIRED

10 FT ±0.6 FT NO CHANGE EXISTING PROPOSED

SIDE:

REQUIRED EXISTING 5 FT ±2.4 FT PROPOSED NO CHANGE

SIDE: REQUIRED

5 FT ±13.1 FT PROPOSED NO CHANGE

REAR:

REQUIRED 15 FT ±8.9 FT NO CHANGE EXISTING PROPOSED

MAXIMUM IMPERVIOUS SURFACE RATIO:

REQUIRED: (1,145.5 SQ.FT.) 38.05% (±726.6 SQ.FT.) 57.67% (±1,101.0 SQ.FT.) EXISTING PROPOSED

BUILDING: ±734 SQ.FT. POOL&DECK: ±188.5 SQ.FT. POOL EQUIPMENT: STEPPING STONES: ±23 SQ.FT. ±16 SQ.F.T. RETAINING WALL: ±8 SQ.FT.

PERVIOUS BRICK PAVERS: ±263 SQ.FT.*50%=±131.5 SQ.FT.

TOTAL: ±1,101.0 SQ.FT.

MAXIMUM BUILDING COVERAGE:

REQUIRED EXISTING 40% (763.68 SQ.FT) 38.05% (±726.6 SQ.FT.)

PROPOSED 38.71% (\pm 734+5(A/C)=739.0 SQ.FT.)

OPEN SPACE MINIMUM:

35% (668.22 SQ.FT) 60.80% (±1,160.9 SQ.FT.) 35.14% (±671.0 SQ.FT.) REQUIRED EXISTING PROPOSED

MAXIMUM HEIGHT: 30 FT PROPOSED ±22.1 FT

REAR SETBACK COVERAGE TOTAL REAR SETBACK 3BFT*15FT=570 SQ.FT. PROPOSED COVERAGE BY EXISTING BUILDING AND A/C CONDENSER: 35 SQ.FT. 6.14 % < 60%

> REV: DESCRIPTION: BY: DATE: FINAL



ARTIBUS DESIGN

3710 N. ROOSEVELT BLVD Key West, FL 33040 (305) 304-3512 www.ArtibusDesign.com CA # 30835

STEPHANIE L NADEAU

1007 THOMAS ST

1007 THOMAS ST KEY WEST, FL 33040

PROPOSED SITE PLAN

CALE AT 11x17: DATE: AS SHOWN 08/07/20 MNS SAM 1907-02 C-101 1

SIGNATURE

SERGE MASHTAKOV PROFESSIONAL ENGINEER STATE OF FLORIDA LICENSE NO 71480

THIS DRAWING IS NOT VALID WITHOUT THE

SIGNATURE AND ORIGINAL SEAL



MONROE COUNTY

RESIDENTIAL STORMWATER RETENTION CALCULATION SHEET

1a

374.40

1. Determine Total Impervious Coverage on site:

Driveways	С		ft	Other	F		ft
Decks / Patios	В	0.00	ft ²	Pool/Deck	E		ft
Roof/slabs	Α	726.60	ft	Sidewalks	D		ft

Impervious Coverage EXISTING prior to improvement(A + B + C + D + E + F) h Determine NEW Impervious Coverage PROPOSED with improvement

b. Determine NEW impervious Coverage PROPOSED with improvement:								
Roof/slabs	Α	7.40	ft	Sidewalks	D	0.00	ft	
Decks / Patios	В	0.00	ft	Pool/Deck	E	188.50	ft	
Driveways	С	131.50	ft	Other	F	47.00	ft	
Impervious Coverage PROPOSED with improvement (A + B + C + D + E + F)								

Total Impervious Coverage: EXISTING + PROPOSED (1a+1b) 1,101.00

2. Determine Percentage of Impervious Coverage on site:

	1,101.00	1	ft ²	1	1,909.20	ft ²	=	57.6	7% 2	% of Impervious Coverage
-	Total Impervious Co	overag	e		Total Lot Area	_				_

3. Determine "Disturbed Area" [(114-3(f)(2) 4]

	1,909.20	ft² -	0.00	ft ² =	1,909.20 3	Disturbed Area
--	----------	-------	------	-------------------	-------------------	----------------

Total Lot Area Native Vegetation - If no BMP enter "0"

For the purposes of this section, the term "disturbed area" includes the entire lot except that the areas covered by the following best management practices (BMP) shall be subtracted from the calculation of disturbed area: (i) Forested upland areas/vegetative buffer strips (both natural and manmade) which will be retained intact and over or through which vehicular access or travel is not possible and will not occur; and (ii) Open water surfaces and wetlands (salt marsh, buttonwood, mangroves, or freshwater marsh habitat types). It will be the responsibility of the applicant to affirmatively demonstrate that the best management practices used for the project are designed, constructed, and maintained properly.

4. Determine Required Swale Volume – Complete a, b, or c:

a. For a NEW home with less than 40% Impervious Coverage, use:

1,909.20 3	X	0.083	=		48	ft	Swale Volume
Disturbed Area							
	 		_	_	_		

For a NEW home with 40% or greater Impervious Coverage, use:

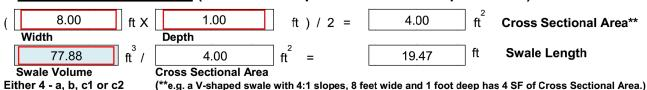
I OI G IVEVV HOTHC	With to to or grea	ttor iniporvious s	OVCIUS	0, 400.			
1,909.20 3	ft ² X 0.208 X	57.67% 2	% =	0.00	4b	ft ³	Swale Volume
Disturbed Area	% c	of Impervious Cove	erage				

c. When only new impervious area requires storm water retention (Existing Single Family & Duplexes Only):

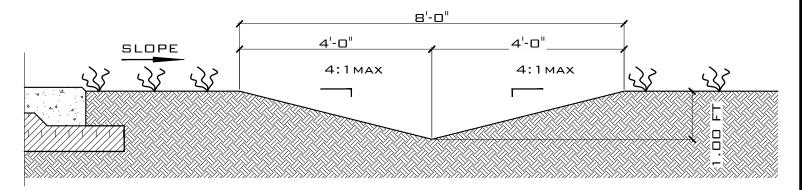
1. When the total lot impervious coverage remains below 40% after the additional development

i. Willow the total	i lot imporvious soveruge	TOTTIGITIO DOIOW TO A	o aito	i tilo dadi	donar acvolopinont.
374.40 1b	ft ² X 0.083 =	4	1c1	ft ³	Added Swale Volume
Impervious Covera	ge PROPOSED	Swale Volume			
2. When the new	development increases	the total lot impervio	ous a	rea to 40%	% or above:
374.40 1b	ft ² X 0.208 =	77.88 4	4c2	ft ³	Added Swale Volume
Impervious Covera	ige PROPOSED	Swale Volume			


5. Determine Swale Length (Swale side slopes must be no steepr than 4:1)

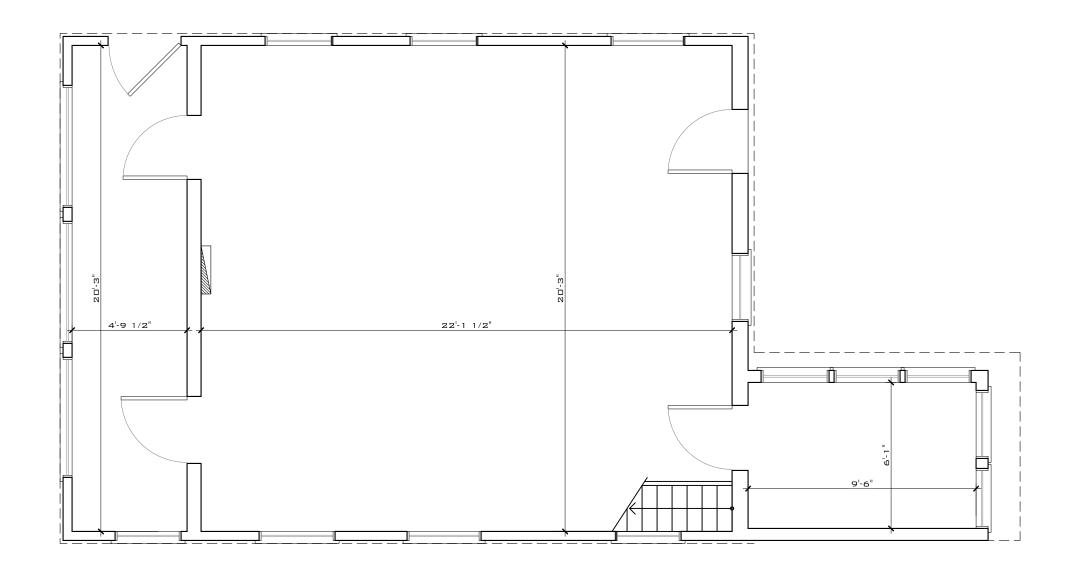


Source: These Formulas are derived from the criteria for Water Quality treatment in paragraphs (f)(2)b. & a. of Monroe County Code 114-3. Updated 9/5/2012



TYPICAL 8'-0" FT SWALE DETAIL (WIDTH VARIES) SCALE: NTS





EXISTING FIRST FLOOR PLAN

SCALE: 1/4" = 1'-0"



BY: DATE:

ARTIBUS DESIGN

REV: DESCRIPTION:

3710 N. RODSEVELT BLVD KEY WEST, FL 33040 (305) 304-3512 www.ARTIBUSDESIGN.COM CA # 30835

STEPHANIE L NADEAU

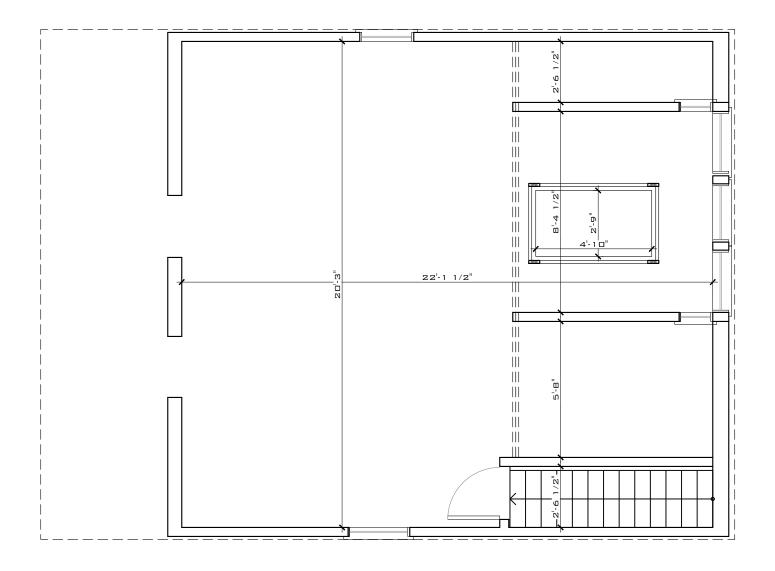
1007 THOMAS ST

		7 THOMA WEST, F		10
		TING 15		
	SCALE AT 11x17:	DATE:	DRAWN:	CHECKED:
	AS SHOWN	08/07/20	MNS	SAM
+	PROJECT NO:	DRAWING NO	:	REVISION:
	1907-02	A-1	1	1

SIGNATURE: DATE:

THIS DRAWING IS NOT VALID WITHOUT THE SIGNATURE AND ORIGINAL SEAL

SERGE MASHTAKOV PROFESSIONAL ENGINEER STATE OF FLORIDA LICENSE NO 71480



EXISTING SECOND FLOOR PLAN

SCALE: 1/4" = 1'-0"





ARTIBUS DESIGN

3710 N. ROOSEVELT BLVD KEY WEST, FL 33040 (305) 304-3512 www.ARTIBUSDESIGN.COM CA # 30835

STEPHANIE L NADEAU

PROJECT:

1907-02

1007 THOMAS ST

I DO 7 THOMAS ST
KEY WEST, FL 33040

TITLE: EXISTING 2ND
FLOOR PLAN

SCALE AT 11X17: DATE: DRAWN: CHECKED:
AS SHOWN 0B/07/20 MNS SAM

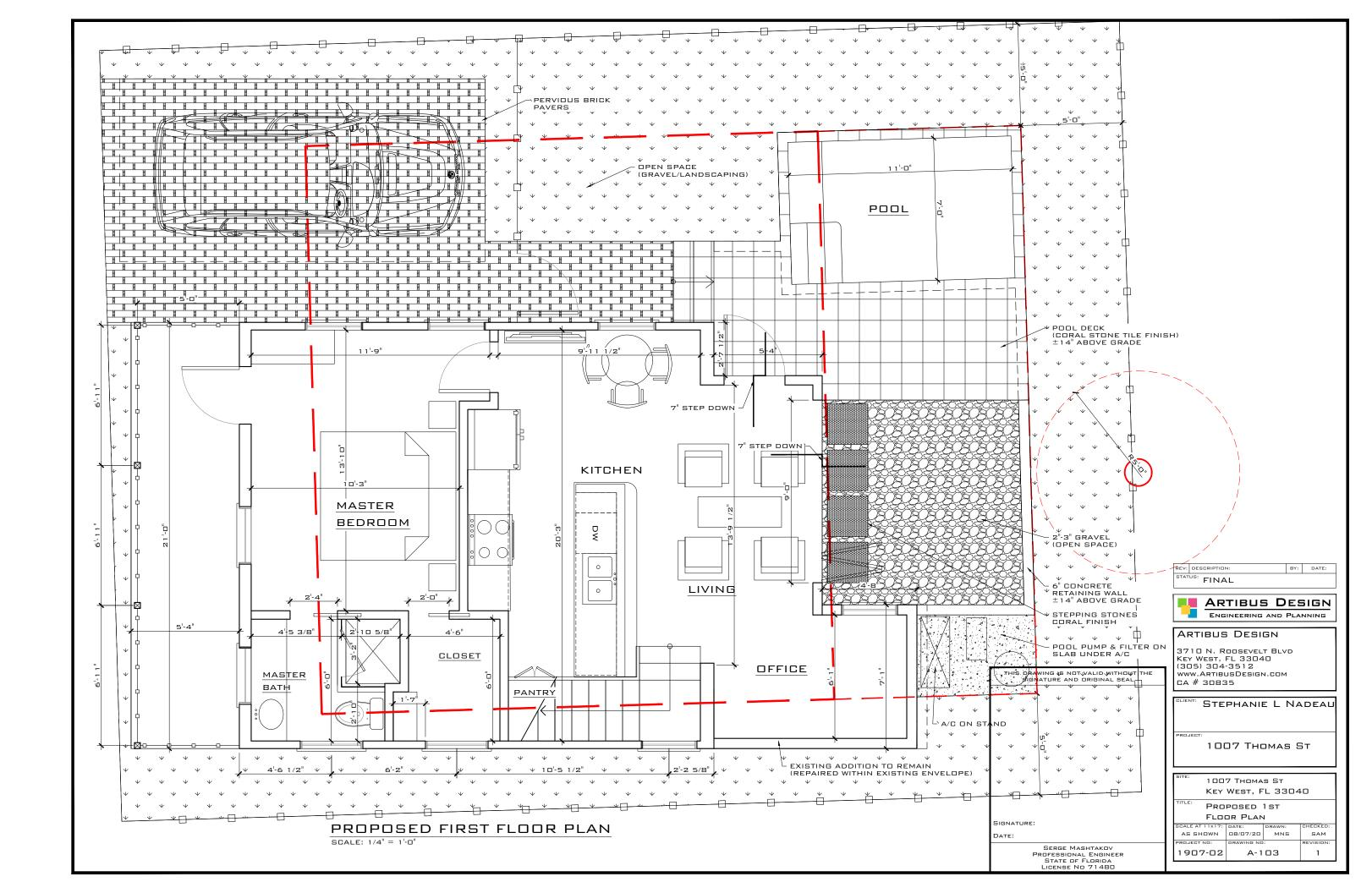
A-102

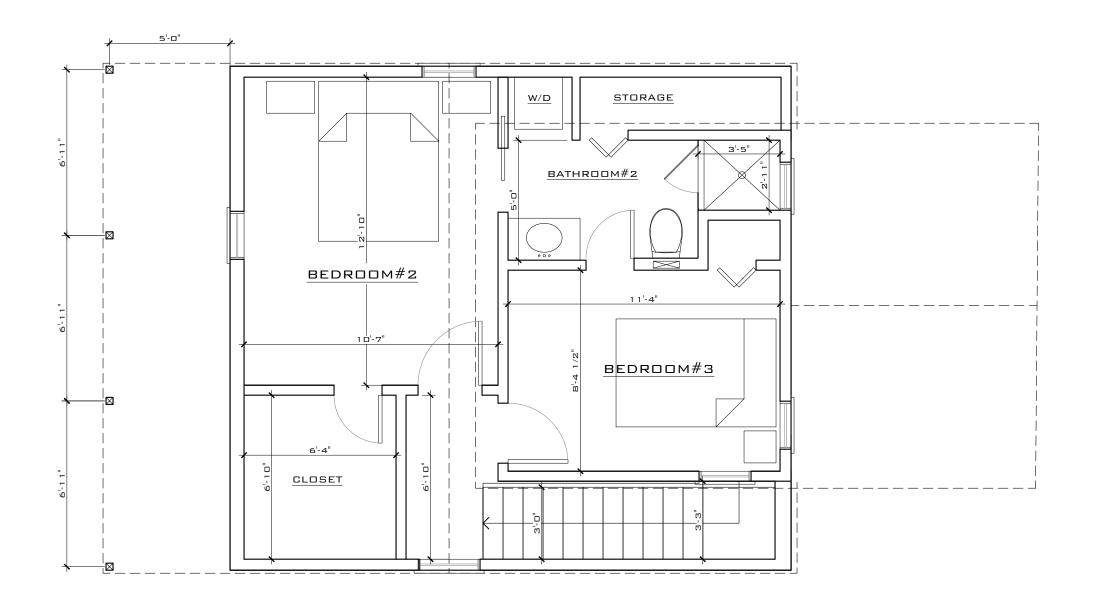
1

SIGNATURE:

DATE:

SERGE MASHTAKOV PROFESSIONAL ENGINEER STATE OF FLORIDA LICENSE NO 71480





REV: DESCRIPTION: BY: DATE:
STATUS: FINAL



ARTIBUS DESIGN

3710 N. ROOSEVELT BLVD KEY WEST, FL 33040 (305) 304-3512 WWW.ARTIBUSDESIGN.COM CA # 30835

PROJECT:

1007 THOMAS ST

PROPOSED SECOND FLOOR PLAN

SCALE: 1/4" = 1'-0"

SIGNATURE:

DATE:

SERGE MASHTAKOV
PROFESSIONAL ENGINEER
STATE OF FLORIDA
LICENSE NO. 71 480





REV: DESCRIPTION: BY: DATE:
STATUS: FINAL



ARTIBUS DESIGN

3710 N. ROOSEVELT BLVD KEY WEST, FL 33040 (305) 304-3512 www.ARTIBUSDESIGN.COM CA # 30835

STEPHANIE L NADEAU

PROJECT

1907-02

1007 THOMAS ST

TITLE: EXISTING LEFT

ELEVATION

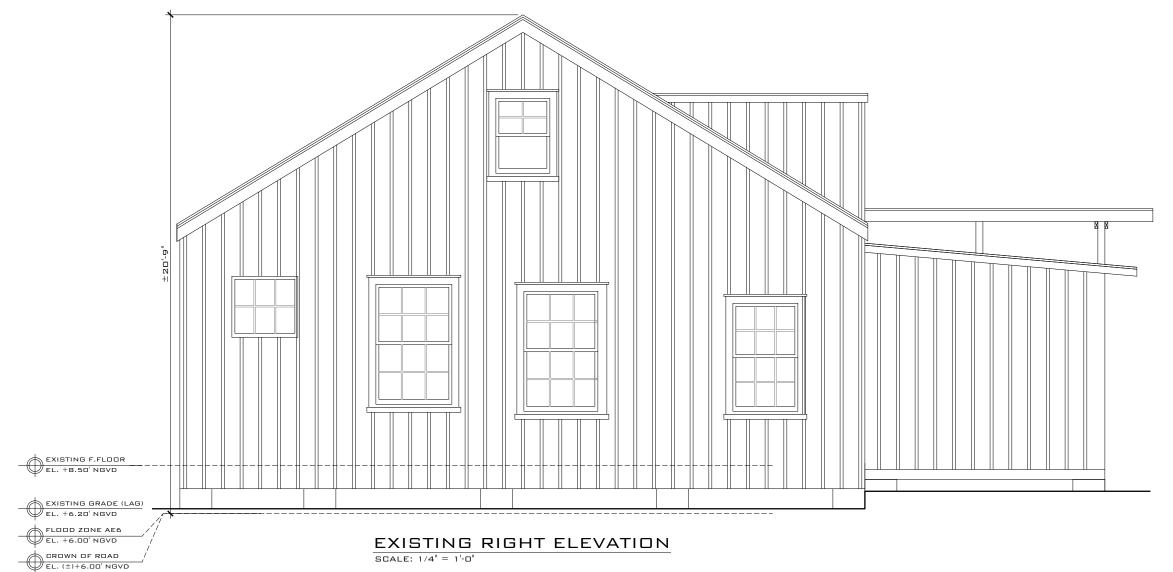
SCALE AT 11x17: DATE: DRAWN: CHECKED:
AS SHOWN DB/07/20 MNS SAM

A-106

1

SIGNATURE: DATE:

SERGE MASHTAKOV PROFESSIONAL ENGINEER STATE OF FLORIDA LICENSE NO 71480



REV: DESCRIPTION: BY: DATE: FINAL



ARTIBUS DESIGN

3710 N. RODSEVELT BLVD KEY WEST, FL 33040 (305) 304-3512 www.ARTIBUSDESIGN.COM CA # 30835

STEPHANIE L NADEAU

1007 THOMAS ST

1007 THOMAS ST KEY WEST, FL 33040 EXISTING RIGHT ELEVATION SCALE AT 11x17: DATE: AS SHOWN 08/07/20 MNS SAM 1907-02 A-107

1

SCALE: 1/4" = 1'-0"

SIGNATURE:

DATE:

SERGE MASHTAKOV PROFESSIONAL ENGINEER STATE OF FLORIDA LICENSE NO 71480



PROPOSED FRONT ELEVATION (FROM THOMAS ST)

SCALE: 1/4" = 1'-0"

REV: DESCRIPTION: BY: DATE:
STATUS: FINAL



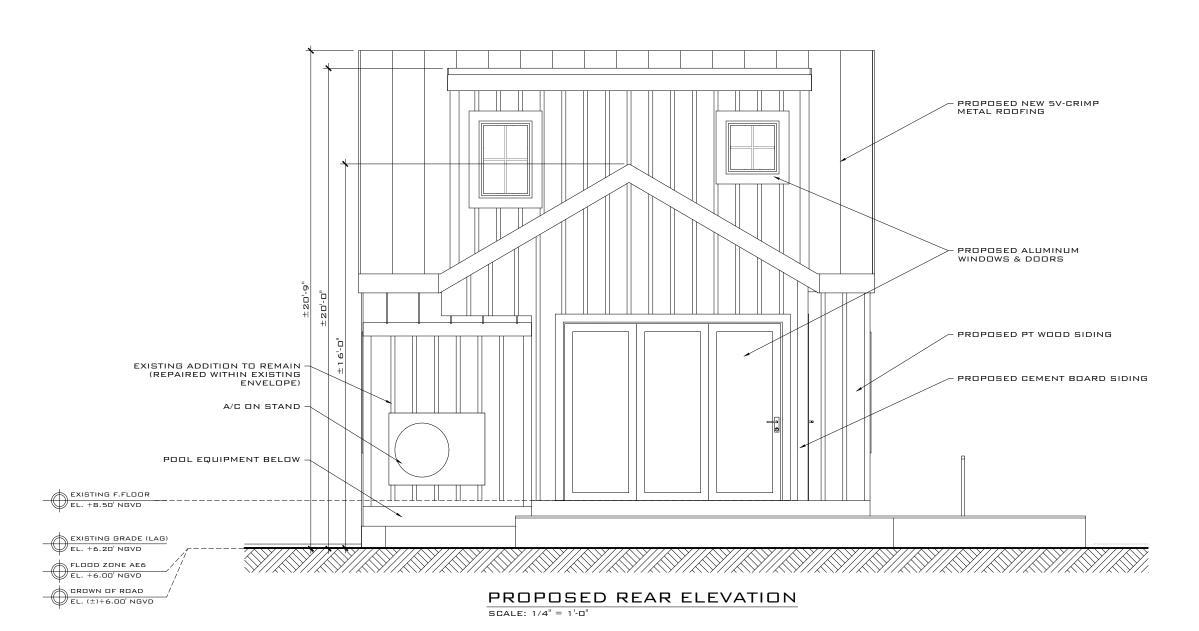
ARTIBUS DESIGN

3710 N. ROOSEVELT BLVD KEY WEST, FL 33040 (305) 304-3512 www.ARTIBUSDESIGN.COM CA # 30835

PROJECT:
1007 THOMAS ST

SIGNATURE:

Serge Mashtakov Professional Engineer State of Florida License No 71480



REV: DESCRIPTION: BY: DATE:
STATUS: FINAL



ARTIBUS DESIGN

3710 N. ROOSEVELT BLVD KEY WEST, FL 33040 (305) 304-3512 www.ARTIBUSDESIGN.COM CA # 30835

PROJECT: STEPHANIE L NADEAU
PROJECT: 1007 THOMAS ST

SITE: 1007 THOMAS ST

KEY WEST, FL 33040

TITLE: PROPSED REAR

ELEVATION

SCALE AT 11317: DATE: DRAWN: CHECKED:
AS SHOWN 08/07/20 MNS SAM

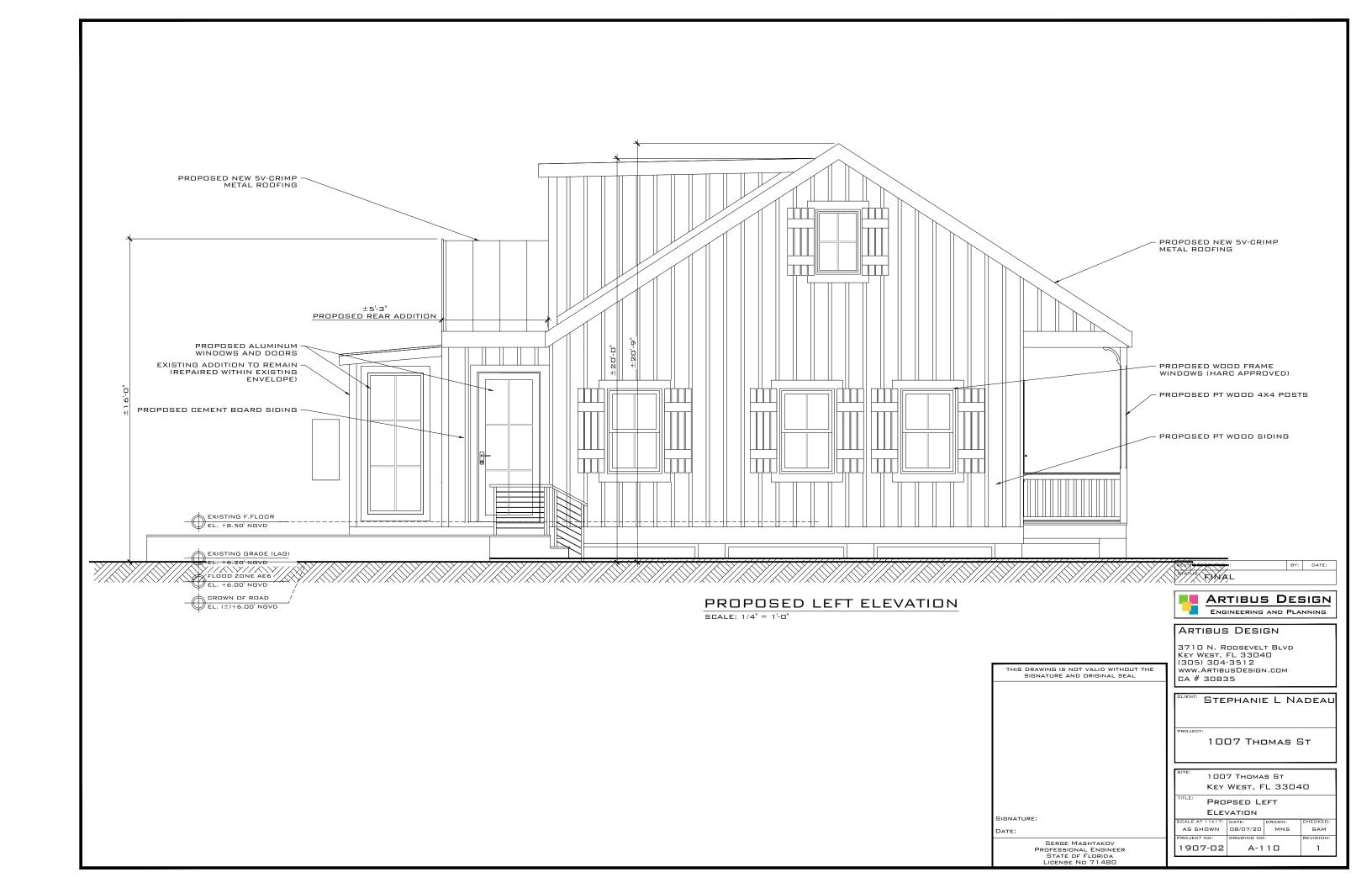
PROJECT NO: DRAWING NO: REVISION:
1907-02 A-109 1

THIS DRAWING IS NOT VALID WITHOUT THE SIGNATURE AND ORIGINAL SEAL

SIGNATURE:

DATE:

SERGE MASHTAKOV PROFESSIONAL ENGINEER STATE OF FLORIDA LICENSE NO 71480





The Historic Architectural Review Commission will hold a virtual meeting at <u>5:00 p.m.</u>, <u>August 25, 2020</u>. In order to view the live feed of the meeting, you can tune in to Comcast channel 77, AT&T Uverse channel 99, or type this link into your browser: http://keywestcity.granicus.com/MediaPlayer.php?publish_id=1&embed=1
The purpose of the hearing will be to consider a request for:

RENOVATIONS AND REAR ADDITION TO A HISTORIC STRUCTURE.

DEMOLITION OF ENCLOSED FRONT PORCH. DEMOLITION OF DORMER

ROOF, ROOF OVERHANG AND ROOF TOP TERRACE.

#1007 THOMAS STREET

Applicant – Artibus Design Application #H2020-0022

If you wish to see the application or have any questions, you may contact the Planning Department during regular office hours at 305-809-3973 or visit our website at www.citvofkeywest-fl.gov.

THIS NOTICE CAN NOT BE REMOVED FROM THE SITE UNTIL HARC FINAL DETERMINATION

ADA ASSISTANCE: It is the policy of the City of Key West to comply with all requirements of the Americans with Disabilities Act (ADA). Please call the TTY number at 800-955-8771 or 800-955-8770 (Voice) or the ADA Coordinator at 305-809-3811 at least five business days in advance for sign language interpreters, assistive listening devices, or materials in accessible format.

HARC POSTING AFFIDAVIT

STATE OF FLORIDA: COUNTY OF MONROE:

BEFORE ME , the undersigned authority, personally appeared, who, first being duly sworn, on oath,
depose and says that the following statements are true and correct to the best of his/her knowledge and belief:
1. That a legal notice for Public Notice of Hearing of the Historic Architectural Review Commission (HARC) was placed on the following address:
This legal notice(s) contained an area of at least 8.5"x11".
The property was posted to notice a public hearing before the Key West Historic Architectural Review Commission to be held on
The legal notice(s) is/are clearly visible from the public street adjacent to the property.
The Certificate of Appropriateness number for this legal notice is $\underline{H2020-0022}$
2. A photograph of that legal notice posted in the property is attached hereto.
Signed Name of Affiant: SERGE MASHITA MUN Date: \$1/2/2020 Address: \$710 N. BOSEVECT BUD City: Key West, FL 33040 State, Zip:
The forgoing instrument was acknowledged before me on this 12 day of 20 .
By (Print name of Affiant) Serge Mashtakov who is personally known to me or has produced as identification and who did take an oath.
NOTARY PUBLIC Sign Name Print Name Notary Public - State of Florida (seal)





Photos of notice posted at 1007 Thomas Street.

PROPERTY APPRAISER INFORMATION

Disclaimer

The Monroe County Property Appraiser's office maintains data on property within the County solely for the purpose of fulfilling its responsibility to secure a just valuation for ad valorem tax purposes of all property within the County. The Monroe County Property Appraiser's office cannot guarantee its accuracy for any other purpose. Likewise, data provided regarding one tax year may not be applicable in prior or subsequent years. By requesting such data, you hereby understand and agree that the data is intended for ad valorem tax purposes only and should not be relied on for any other purpose.

By continuing into this site you assert that you have read and agree to the above statement.

Summary

Parcel ID 00025610-000000 Account# Property ID 1026387 1026387 Millage Group 11KW

Location 1007 THOMAS St, KEY WEST

Address

Legal KW PB1-25-40 PT LOT 8 SQR 1 TR 10 E2-291 OR27-245/45 OR590-427 OR27-245/46 OR692-853/55 OR709-734 OR739-Description

245 OR740-130 OR753-1457 OR2916-773D/C OR2947-721LET OR2948-0828 OR2967-1319

(Note: Not to be used on legal documents.) 6021

Neighborhood

SINGLE FAMILY RESID (0100) Property Class Subdivision

Tracts 10 and 15 06/68/25 Sec/Twp/Rng Affordable

Housing



Owner

NADEAU STEPHANIE STEPHANIE

PO Box 584 Kennebunkport ME 04046

Valuation

	2019	2018	2017	2016
+ Market Improvement Value	\$63,299	\$67,664	\$68,756	\$63,688
+ Market Misc Value	\$0	\$0	\$0	\$0
+ Market Land Value	\$312,801	\$312,801	\$312,801	\$245,942
Just Market Value	\$376,100	\$380,465	\$381,557	\$309,630
= Total Assessed Value	\$376,100	\$380,465	\$381,557	\$83,843
- School Exempt Value	\$0	\$0	\$0	(\$25,000)
= School Taxable Value	\$376,100	\$380,465	\$381,557	\$58,843

Land

Land Use	Number of Units	Unit Type	Frontage	Depth	
DECIDENTIAL DRY (010D)	1 910 00	Square Feet	0	0	

Buildings

Code	Description	Sketch Area	Finished Area	Perimeter
FHS	FINISH HALF ST	483	0	0
FLA	FLOOR LIV AREA	884	884	0
OUU	OP PR UNFIN UL	144	0	0
TOTAL	•	1,511	884	0

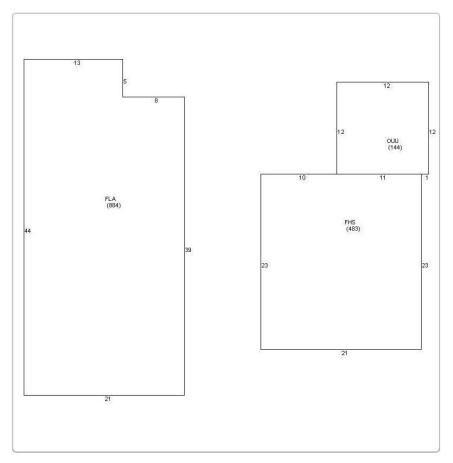
Sales

Sale Date	Sale Price	Instrument	Instrument Number	Deed Book	Deed Page	Sale Qualification	Vacant or Improved
5/20/2019	\$350,000	Warranty Deed	2222725	2967	1319	01 - Qualified	Improved
2/4/2019	\$100	Warranty Deed	2205672	2948	0828	30 - Unqualified	Improved
10/1/1977	\$15,000	Conversion Code		753	1457	Q - Qualified	Improved

View Tax Info

View Taxes for this Parcel

Sketches (click to enlarge)




Photos





Мар



TRIM Notice

Trim Notice(PDF)

2019 Notices Only

 $No \ data \ available \ for the following \ modules: Commercial Buildings. \ Mobile \ Home Buildings. \ Yard I tems. \ Exemptions. \ Permits.$

The Monroe County Property Appraiser's office maintains data on property within the County solely for the purpose of fulfilling its responsibility to secure a just valuation for ad valorem tax purposes of all property within the County. The Monroe County Property Appraiser's office cannot guarantee its accuracy for any other purpose. Likewise, data provided regarding one tax year may not be applicable in prior or subsequent years. By requesting such data, you hereby understand and agree that the User Privacy Policy GDPR Privacy Notice



Last Data Upload: 8/12/2020 2:51:14 AM

<u>Version 2.3.75</u>