



## **Application for Easement**



City of Key West, Florida • Planning Department

## Application Fee: \$2,400.00

(includes \$200.00 advertising/noticing fee and \$100.00 fire review fee) (\$500.00 for each additional easement for same parcel)

Please complete this application and attach all required documents. This will help staff process your request quickly and obtain necessary information without delay. If you have any questions, please call 305-809-3764.

PROPERTY DESCRIPTION: Site Address: <u>427 Catherine</u> S	trat kan lavas	+CL3	3040
Zoning District: $HRCC - 3$	Real Estate (RE) #: (OO)	017960 -	600000
Property located within the Historic District?			000000
Property located within the Historic District?			
APPLICANT: ØOwner DAu Name: Lewis + Susan Hast	thorized Representative	-	
Mailing 324 Julia Street			Address:
		State: []	
City: <u>Key West</u> , FL Home/Mobile Phone: (858) 353-3949	000	_ State. <u>FL</u>	<u></u>
Home/Mobile Phone: $(858)353-3977$	_ Office:	Fax:	
Email: a Keywestvacationegw	nail.com		
<b>PROPERTY OWNER:</b> (if different than above)			
Name:			
Mailing			Address:
City:		State:	Zip:
Home/Mobile Phone:	Office:	Fax:	
Email:			
Description of requested easement and use:	ee typed de	scriptic	on please
		-	

**Easement Application** 

Rev. 11-2019 by Ang Budde

Are there any easements, deed restrictions or other encumbrances attached to the property? A Yes D No If yes, please describe and attach relevant documents: <u>See typed description please</u> <u>+ Boundry Agreement + Berpetval Easement</u>

REQUIRED SUBMITTALS: *All* of the materials listed below must be submitted in order to have a complete application. Applications will not be processed until all materials are provided. Please submit one (1) paper copy of the materials to the Planning Department along with one (1) electronic copy of materials on a flash drive.

Correct application fee. Check may be payable to "City of Key West."

Notarized verification form signed by property owner or the authorized representative.

□ Notarized authorization form signed by property owner, if applicant is not the owner.

X Certificate of Liability Insurance with the City of Key West listed as additional Certificate Holder.

Copy of recorded warranty deed

Monroe County Property record card

Signed and sealed Specific Purpose Survey with the legal description of the easement area requested and naming the property owner and/or entity and the City of Key West on the document.

Photographs showing the proposed area

**Easement Application** 

Rev. 11-2019 by Ang Budde



Provision of affidavits to support the existence of a unit is allowed, but cannot be the sole record upon which a decision is based. Provision of documents is the responsibility of the applicant. The city planner's decision shall be rendered to the department of economic opportunity for a determination of consistency with the principals for guiding development.

After review of your application considering these criteria, coupled with a site visit on June 21, 2019, it is my determination that you have established that two units exist on the property. Rental records included with the LUD application show the previously unrecognized unit was rented transiently on or about April 1, 2010, therefore, the unit will be licensed by the city. This is a net change to one transient unit plus one non-transient unit where just one non-transient unit was previously recognized.

In order for your unit to be legally recognized, the Key West Code of Ordinances requires the following additional criteria be met:

- ✓ a. The applicant satisfies the building department that the unit meets the Florida Building Code, through as-built certifications or other means acceptable to the building official; and
- ✓ b. Fees: All back-fee payments shall be paid current and in full, from the date determined to be the established date of the unit. All impact fees shall be paid in full for units determined to have been established after the implementation of the Impact Fee Ordinance (January 1, 1985).
- C. Occupational license with the city is updated, and street addresses are assigned commensurate with the updated unit count.
- Applications received after May 2, 2017, must demonstrate that the unit sought to be established hereunder is or has been legally permissible under the current or any former zoning requirements of the applicable district in which the unit is located.

In addition, an easement agreement is required to address the encroachment of an exisiting open porch and a planter on the front of the principle structure and a wood fence with gate running parallel to Catherine Street as shown on the boundary survey report.

Under separate letter, you will receive a calculation of the back-fee payments due. This letter should be sent to you within a maximum of 60 days of the receipt of this correspondence.

While the City of Key West recognizes the unit contingent upon fulfillment of the five additional requirements above, the City Code also mandates that we render our decision to the Department of Economic Opportunity in Tallahassee for a determination of consistency with the Principals for Guiding Development. If the Department makes a finding that this determination is consistent with the Principals, you will have 180 days from the Department's finding to meet the criteria described in a., b., c., and d. above.

Sincerely.

25

Roy Bishop Planning Director

11

Dated:

Key to the Caribbean - average yearly temperature 77 ° Fahrenheit.

## **Application of Easement**

## Page 1

## Description of requested easement and use

The easement requested is for 66 square feet across the front of the house. This area is part of the original structure as it was built in 1923 and per the 1956 photo showing the open porch. The easement request also includes the existing concrete and brick planter which is tied in to the concrete support of the original porch columns and covers the original 1923 concrete steps up to the porch and protects the front wall of the house. We bought the home in 2002 with the porch already enclosed and the planter in place so we are not sure when the porch was enclosed and the concrete planter added.

## Page 2

## **Existing easements**

There are 2 boundry agreements and perpetual easements that were part of the buying agreement. The "Parcel A" easement was for the spa already in place and the surrounding decking and back gate to the property from the alley behind the commercial 1128/1130 Duval Street. "Parcel B" is allowing us access to the alley to our shed, airconditioners and water heater as necessary.

#### BOUNDARY AGREEMENT AND PERPETUAL EASEMENT

THIS BOUNDARY AGREEMENT AND PERPETUAL EASEMENT made on this 13<sup>th</sup> day of September, 2002, by JOAN ROBYN BROWN, a married woman, also known as **JOAN ROBYN SPINA**, also known as **JOAN SPINA**, also known as **JOAN BROWN-CESSNA**, also known as **JOAN CESSNA**, whose address is: 7832 Sonoma Springs Circle, Apt. 204, Lake Worth, Florida 33463, hereinafter referred "GRANTOR", and

LEWIS C. HASKELL and SUSAN M. HASKELL, a married couple, whose address is 5859 Lake Kessler court, Indianapolis, Indiana 46226, hereinafter referred to as "GRANTEE".

#### RECITALS

1. GRANTOR is the owner of two parcels of real property located in Key West, Monroe County, Florida; to wit, single family residence located at 427 Catherine Street, Key West, Florida and mixed use/commercial property located at 1128/1130 Duval Street, Key West, Florida. The legal descriptions for each parcel are as follows:

Street Address: 427 Catherine Street, Key West, Florida

Legal Description: A parcel of land on the Island of Key West, Monroe County, Florida, being a part of Lot 1 in Square 6 of Tract 11 according to Charles W. Tift's Map as recorded in Deed Book "L" at page 433 of the Public Records of Monroe County, said parcel being described as follows: Commence at the intersection of the Northwesterly right of way line of Catherine Street with the Southwesterly right of way line of Duval Street and run thence Southwesterly along the right of way line of the said Catherine Street for a distance of 81.50 feet to the POINT OF BEGINNING of the parcel of land being described herein; thence continue Southwesterly along the right of way line of the said Catherine Street for a distance of 23.50 feet; thence Northwesterly and at right angles for a distance of 63.59 feet; thence Northeasterly and at right angles for a distance of 23.50 feet; thence Southeasterly for a distance of 63.59 feet back to the Point of Beginning.

Street Address: 1128/1130 Duval Street, Key West, Florida

Legal Description: Part of Lot One (1) in Square Six (6) of Tract Eleven (11) according to Charles W. Tift's map or plan of the city and Island of Key West and being more particularly described as follows: COMMENCING at the corner of Duval and Catherine Streets and running thence in a N.W.'ly direction along the S.W.'ly side of Duval Street Sixty-four (64) feet and Two (2) inches;

Page 1

thence at right angles in a S.W.'ly direction Eighty-one (81) feet, Six (6) inches; thence at right angles in a S.E.'ly direction Sixty-four (64) fee and Two (2) inches to the N.W.'ly side of Catherine Street; thence at right angles in a N.E.'ly direction along Catherine Street Eighty-one (81) feet, Six (6) inches to the Point of Beginning.

2. Said parcels share a common boundary on the northeast boundary line of 427 Catherine Street and the southwest boundary line of 1128/1130 Duval Street.

3. Grantor has agreed to sell and Grantee has agreed to purchase property located at 427 Catherine Street, Key West, Florida.

4. According to the survey dated September 9, 2002, performed by Thomas A. Norby, Professional Land Surveyors, Norby and Associates, Inc., Florida Registration #5234, there are certain encroachments impeding the marketability of title to the respective parcels. A copy of the survey is attached hereto and incorporated by reference.

## BOUNDARY AGREEMENT AND GRANT OF EASEMENT

5. Grantor hereby grants and conveys to Grantee, his/her heirs, successors-in-interest and assigns, a perpetual easement for the use of the existing improvements (fence, deck and hot tub) on the following real property described as "PARCEL A". Grantor reserves to Grantor, his/her heirs, successors-in-interest and assigns, the right to enter upon "PARCEL A" at times reasonable and upon prior notice, for the purpose of repairs and maintenance to the southwesterly exterior of the two-story CBS and frame building located at 1128/1130 Duval Street, Key West. The legal description for "PARCEL A" is attached hereto and incorporated by reference.

6. Grantee hereby grants and conveys to Grantor, his/her heirs, successors-in-interest and assigns, a perpetual easement for ingress and egress purposes the existing paved walkway located on the real property described as "PARCEL B" having as its southwesterly border the northeasterly face of the one-story frame residence located at 427 Catherine Street, Key West, Florida and having as its northwesterly border the northwesterly boundary line. Grantee reserves to Grantee, his/her heirs, successors-in-interest and assigns, the right to enter upon "PARCEL B" at all times reasonable for the purpose of repairs and maintenance to the northeasterly exterior of the one-story frame residence located at 427 Catherine Street, and for the purpose of repairs or replacement of the existing hot water heater and two air conditioning units located in an existing shed at the northwest end of said "PARCEL B". Further, Grantor grants to Grantee the right to utilize without notice for emergency purposes the existing front gate and the existing paved walkway located between the one-story frame residence at 427 Catherine Street and the two-story CBS structure located at 1128/1130 Duval Street and to utilize same upon reasonable prior notice to Grantor for the purpose of repairs and maintenance of the facade and for service or replacement of existing utility services and equipment at 427 Catherine Street.

7. Grantor hereby agrees to remove within 90 days of closing, those certain wood-frame storage sheds (excluding the northwesterly shed housing Grantee's existing hot water heater and two air conditioning units) used by Grantor and Grantor's third-party tenants and located upon the real property described in "PARCEL B". Said sheds abut the northeasterly face of the one-story frame residence located at 427 Catherine Street, Key West, Florida. The costs for demolition and removal of the sheds shall be shared equally by the Grantor and Grantee. The parties hereby agree that at closing, the closing agent shall escrow \$2,500 from each party (\$5,000 total escrow funds) for the purpose of securing demolition and removal of the sheds. The closing agent

is hereby instructed without further consent to pay those fees and costs charged by the Grantor's contractor/agent for removal of the sheds and disposal of the shed materials. Further, the closing agent is hereby instructed without further consent to refund equally to the parties (50%/50%) any escrow balance remaining after payment for completion of the demolition and removal of the sheds. In the event additional funds are required to complete this work, each party agrees to contribute equally to said reasonable additional costs or fees.

"PARCEL "A": A parcel of land on the Island of Key West, Monroe County, Florida, being a part of Lot 1 in Square 6 of Tract 11 according to Charles W. Tift's Map as recording in Deed Book "L" at Page 433 of the Public Records of Monroe County, said parcel being more particularly described by metes and founds as follows: COMMENCE at the intersection of the NW'ly right of way line of Catherine Street with the SW'ly right of way line of Duval Street and run thence SW'ly along the NW'ly right of way line of the said Catherine Street for a distance of 81.50 feet to the SW'ly boundary line of the lands described in Official Record Book 1569 at Page 12; thence NW'ly and at right angles along the SW'ly boundary line of the said lands for a distance of 47.09 feet to the SE'ly face of an existing wooden deck, said point being the Point of Beginning of the parcel of land being described herein: thence continue NW'ly along the previously mentioned course for a distance of 17.08 feet to the NW'ly boundary line of the lands described in said O.R. Book 1569 at Page 12; thence NE'ly and at right angles along the NW'ly boundary line of the said lands for a distance of 5.50 feet; thence SE'ly and at right angles along the SW'ly face of an existing two story structure and NW'ly extension thereof for a distance of 17.08 feet; thence SW'ly and at right angles along the SE'ly face of said wooden deck for a distance of 5.50 feet back to the Point of Beginning.

PARCEL "B": A parcel of land on the Island of Key West, Monroe County, Florida, being a part of Lot 1 in Square 6 of Tract 11 according to Charles W. Tift's Map as recording in Deed Book "L" at Page 433 of the Public Records of Monroe County, said parcel being more particularly described by metes and founds as follows: COMMENCE at the intersection of the NW'ly right of way line of Catherine Street with the SW'ly right of way line of Duval Street and run thence SW'ly along the NW'ly right of way line of the said Catherine Street for a distance of 81.50 feet to the SW'ly boundary line of the lands described in Official Record Book 1569 at Page 12; thence NW'ly and at right angles along the SW'ly boundary line of the said lands for a distance 3.83 FEET TO THE Pont of Beginning of the parcel of land being describe herein: thence continue NW'ly along the previously mentioned course for a distance of 31.51 feet; thence SW'ly with a deflection angle of 90° 41'00" to the left and along the SE'ly face of an existing one story structure and NE'ly extension thereof for a distance of 4.68 feet; thence SE'ly and at right angles along the NE'l face of said structure for a distance of 31.50 feet; thence NE'ly and at right angles for a distance of 4.30 feet back to the Point of Beginning.

#### CONSIDERATION

Grantee and Grantor hereby agree and acknowledge the sum of \$10.00 and other good and valuable consideration paid by each to the other, the receipt of which is hereby acknowledged.

#### COVENANT RUNS WITH THE LAND

The parties hereto acknowledge and agree that this boundary agreement and perpetual easement constitutes a covenant that runs with the land and shall be binding on and inure to the benefit of the parties hereto, their successors or assigns.

#### MAINTENANCE

Parties agree to maintain their respective easement properties.

#### INDEMNIFICATION

The parties expressly waive and release the other from all claims against the other relating to the easement properties and further, to indemnify and hold the other harmless for any loss resulting from and against any and all loss, liability, damage or expense arising out or in connection with each party's use of the easement property.

IN WITNESS WHEREOF THE PARTIES SET HER/HIS HAD AND SEAL THE DAY AND YEAR FIRST WRITTEN ABOVE.

gnature of Witness #1 OAN JOhn

Print Name of Witness #1 These #2 GRAN Witness #2 Print Name of STATE OF nester

Grantor: JOAN ROBYN BROWN ΒY VIRGINIA MARIE BRÓWN

POWER OF ATTORNEY FOR JOAN **ROBYN BROWN** 7832 Sonoma Springs Circle, Apt. 204 Lake Worth, Florida 33463

)

)

I HEREBY CERTIFY that on this day personally appeared before me, an officer duly authorized to administer oaths and take acknowledgments, VIRGINIA MARIE BROWN, POWER OF ATTORNEY FOR JOAN ROBYN BROWN, also known as JOAN ROBYN SPINA, also known as JOAN SPINA, also known as JOAN BROWN-CESSNA, also known as JOAN CESSNA, to me well known or who provided URIVELS Lic AS IDENTIFICATION, and known to me to be the person described in and who executed the foregoing and she acknowledged before me that she executed the same freely and voluntarily for the purposes therein expressed. aforesaid County and IN WITNESS WHEREOF, I hereunto set my and and offici State, this 16 day of SEPTEMBER 200

My Commission Expires: 4-27-2005

COUNTY OF

(SEAL)

Notarial Seal Kyle A. Smith, Notary Public East Goshen Twp., Chester County My Commission Expires Apr. 27, 2004

Member Pennsylvania Association of Notaries

inf Name of Notary Public

Page 4

Signature of Witness #1 Print Name of Witness #1 Magaut Palland Signature of Witness #2 NARGARET POLLARD

Print Name of Witness #2

Grantee: LEWIS C. HASKELL

LEWIS C. HASKELL 5859 Lake Kessler Court Indianapolis, IN 46226

)

)

STATE OF INDIANA COUNTY OF MARION

I HEREBY CERTIFY that on this day personally appeared before me, an officer duly authorized to administer oaths and take acknowledgments, LEWIS C. HASKELL, to me well known or who provided *MOR LIC # 1930 04 0960* AS IDENTIFICATION, and known to me to be the person described in and who executed the foregoing and he acknowledged before me that he executed the same freely and voluntarily for the purposes therein expressed.

IN WITNESS, WHEREOF, I hereunto set my hand and official seal at the aforesaid County and State, this \_\_\_\_\_ day of SEPTEMBER 2002, \_\_\_\_\_ L. II l.

SCOTT - H.

Print Name of Notary Public

(SEAL)

My Commission Expires:

ANET H. SCOTT, Notary Public My Commission Expires November 13, 2008 County of Residence: Marion

#### SUSAN M. HASKELL

Signature of Wit Print Name of W Stenature of Wit Print Name of W	NDA Mailen itness #1 Mataucotto ness #2 Empsonaster	SUSAN M. HASKEIL 5859 Lake Kessler Court Indianapolis, IN 46226
STATE OF	FLORION	)
COUNTY OF	MOARDE	)

IN WITNESS WHEREOF, I hereunto set my hand and official seal at the aforesaid County and State, this \_\_\_\_\_ day of SEPTEMBER 2002.

LINDA Wheler Print Name of Notary Public

(SEAL)

ashell




My Commission Expires:

4/30/2004

executed the same freely and voluntarily for the purposes therein expressed.

Page 6



## **City of Key West Planning Department**



## Verification Form

(Where Owner is the applicant)

I, SUsah Haskell, being duly sworn, depose and say that I am the Owner (as appears on the deed), for the following property identified as the subject matter of this application:

3427 Catherine St. Key West Street address of subject property

All of the answers to the above questions, drawings, plans and any other attached data which make up the application, are true and correct to the best of my knowledge and belief. In the event the City or the Planning Department relies on any representation herein which proves to be untrue or incorrect, any action or approval based on said representation shall be subject to revocation.

Instill Signature of Owner

Subscribed and sworn to (or affirmed) before me on this \_\_\_\_\_\_\_

Name of Owner

by

He/She is personally known to me or has presented \_\_\_\_\_\_as identification.

Notary's Signature and Seal

Name of Acknowledger typed, printed or stamped

Commission Number, if any



## **City of Key West Planning Department**



## Verification Form

(Where Owner is the applicant)

, being duly sworn, depose and say that I am the Owner (as appears on I. WEWIS the decd), for the following property identified as the subject matter of this application:

CATHERINE ST Street address of subject property

All of the answers to the above questions, drawings, plans and any other attached data which make up the application, are true and correct to the best of my knowledge and belief. In the event the City or the Planning Department relies on any representation herein which proves to be untrue or incorrect, any action or approval based on said representation shall be subject to revocation.

Signature of Owner

Subscribed and sworn to (or affirmed) before me on this

Name of Owner

3161 2020 - The date

He/She is personally known to me or has presented \_\_\_\_\_ as identification.

Notary's Signature and Seal

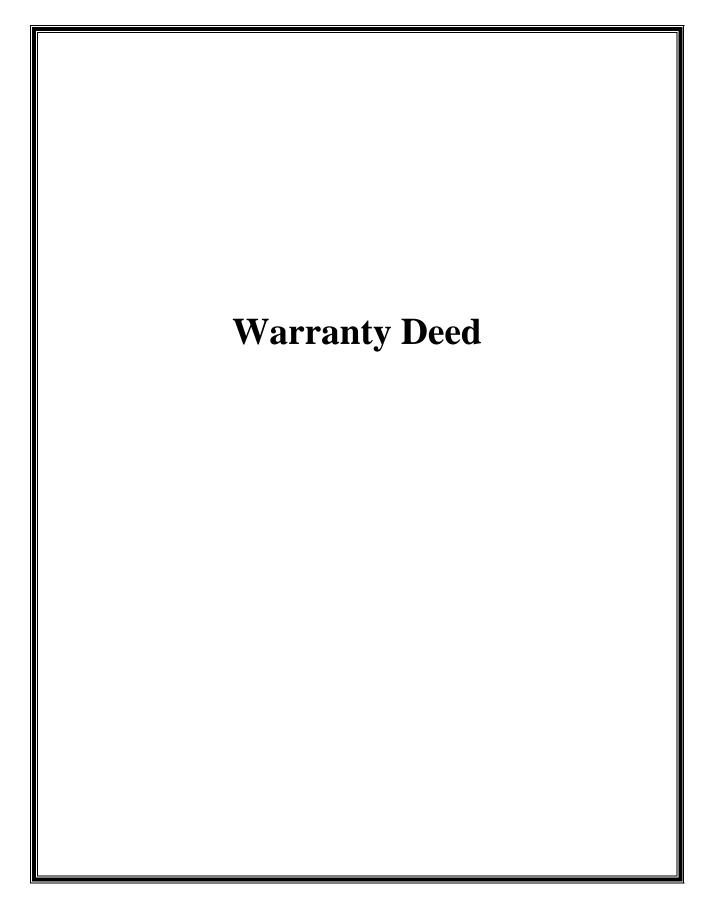
Name of Acknowledger typed, printed or stamped

Notary Public State of Florida Lauren Christine Mongelli ly Commission GG 909917 xpires 07/11/2023

Commission Number, if any

K:\FORMS\Applications\Verification and Authorization\Verification Form - Owner.doc 1

Page 1 of



MONROE COUNTY OFFICIAL RECORDS

r. 1 2 -

A

FILE #1381769 BK#1906 PG#1841

RCD Jul 09 2003 11:06AM DANNY L KOLHAGE, CLERK

This instrument prepared by:

LEWIS C. HASKELL and SUSAN M. HASKELL 5859 Lake Kessler Court Indianapolis, Indiana 46226 DEED DOC STAMPS 0.70 07/09/2003 DEP CLK

Send Tax Bills to: Owner

Name and Address of New Owner:

LEWIS C. HASKELL and SUSAN M. HASKELL, Trustees 5859 Lake Kessler Court Indianapolis, Indiana 46226

WARRANTY DEED, made on June 23, 2003, Between LEWIS C. HASKELL and SUSAN M. HASKELL, having an address of 5859 Lake Kessler Court, Indianapolis, Indiana 46226, Grantors, and LEWIS C. HASKELL AND SUSAN M. HASKELL, TRUSTEES, OR THEIR SUCCESSORS IN TRUST, UNDER THE LEWIS C. AND SUSAN M. HASKELL LIVING TRUST, DATED JUNE 23, 2003, AND ANY AMENDMENTS THERETO, Grantee, whose post office address is 5859 Lake Kessler Court, Indianapolis, Indiana 46226.

WITNESSETH: That the Grantors, as a gift and without consideration, receipt whereof by Grantors is hereby acknowledged, has granted, bargained and sold to Grantee, and Grantee's heirs, legal representatives, successors and assigns forever, the following described land, situate, lying and being in the County of Monroe, State of Florida, to-wit:

SEE ATTACHED EXHIBIT A

Property Appraiser's Parcel Identification Number: 00027960-000000

Subject to mortgages, liens, encumbrances, easements, other matters of record, and taxes assessed and unpaid.

TOGETHER with all tenements, hereditaments and appurtenances thereto belonging or in anywise appertaining.

TO HAVE AND TO HOLD, the same in fee simple forever.

AND the Grantor hereby covenants with said Grantee that Grantor is lawfully seized of said land in fee simple; that Grantor has good right and lawful authority to sell and convey said land; that Grantor hereby fully warrants the title to said land and will defend the same against the lawful claims of all persons whomsoever; and that, except as above noted, said land is free from all encumbrances.

"Grantor" and "Grantee" are used for singular or plural, as context requires.

Grantor, pursuant to the provisions of Section 689.071 Florida Statutes, confers on the

FILE #1381769 BK#1906 PG#1842

Grantee as Trustee the power and authority to protect, conserve and to sell or to lease, or to encumber, or otherwise to manage and dispose of the real property described herein.

And Grantor further warrants that Grantor is a permanent resident of the State of Indiana and that the parcel hereby conveyed is not and never has been his permanent residence so as to become Homestead under the Florida Constitution.

IN WITNESS WHEREOF, Grantors have hereunto set Grantors' hand and seal the day and

year first above written.

SUSAN M. HASKELL (

STATE OF INDIANA ) )SS: COUNTY OF MARION )

Subscribed and sworn to on June 23, 2003, before me, a Notary in and for said County and State.

Witness my hand and official seal.

Printed, Notary Public

My commission expires:\_\_\_\_\_



JERUSHA GAUTHIER, Notary Public Hendricks County Resident My Commission Expires: May 13, 2008

My county of residence:\_\_\_\_

MONROE COUNTY OFFICIAL RECORDS

10808-01\507

MONROE COUNTY OFFICIAL RECORDS

1. 16 A. 18 A. 18

THIS INSTRUMENT PREPARED BY; Record and Return to: LINDA B. WHEELER, ESQ. ATTORNEY AT LAW 1213 WHITE STREET KEY WEST, FLORIDA 33040

#### FILE #1323135 BK#1815 PG#2405

RCD Sep 17 2002 05:16PM DANNY L KOLHAGE, CLERK

DEED DOC STAMPS 2555.00 09/17/2002 DEP CLK

Parcel Account No. RE# 00027960-000000 Alternate Key No. 1028738

[Space Above This Line For Recording Data]

# Warranty Deed (STATUTORY FORM - SECTION 689.02, F.S.)

Wherever used herein the term "Grantee" shall include the heirs, personal representatives, successors and/or assigns of the Grantee hereto; the term "Grantor" shall include the heirs, personal representatives, successors and/or assigns of the Grantor hereto; the use of the singular number shall include the plural and the plural the singular; the use of any gender shall include all genders; and if used, the term "note" shall include all the notes herein described if more than one.

THIS INDENTURE, made this <u>lot</u> day of SEPTEMBER 2002, between JOAN ROBYN BROWN, a married woman, also known as JOAN ROBYN SPINA, also known as JOAN SPINA, also known as JOAN BROWN-CESSNA, also known as JOAN CESSNA, whose address is: 7832 Sonoma Springs Circle, Apt. 204, Lake Worth, Florida 33463, hereinafter referred "GRANTOR",

and

LEWIS C. HASKELL and SUSAN M. HASKELL, a married couple, whose address is 5859 Lake Kessler court, Indianapolis, Indiana 46226, hereinafter referred to as"GRANTEE"

WITNESSETH that said grantor, for and in consideration of the sum of TEN AND NO/100 DOLLARS (\$10.00) and other good and valuable considerations to said grantor in hand paid by said grantee, the receipt whereof is hereby acknowledged, has granted, bargained, and sold to the said grantee, and grantee's heirs and assigns forever, the following described land, situate, lying and being in Monroe County, Florida, towit:

LEGAL DESCRIPTION ATTACHED HERETO AS EXHIBIT "A" AND INCORPORATED BY REFERENCE.

Street Address: 427 Catherine Street, Key West, Florida 33040 Parcel Account No. RE# 00027960-000000 Alternate Key No. 1028738

SUBJECT TO taxes for 2002 and subsequent years; covenants, conditions, restrictions, easements, reservations and limitations of record, if any.

Warranty Deed(non-homestead)

Page 1

and said grantor does hereby fully warrant the title to said land, and will defend the same against lawful claims of all persons whomsoever.

GRANTOR WARRANTS THAT AT THE TIME OF THIS CONVEYANCE, THE SUBJECT PROPERTY IS NOT THE HOMESTEAD OF THE GRANTOR WITHIN THE MEANING SET FORTH IN THE CONSTITUTION OF THE STATE OF FLORIDA, NOR IS IT CONTIGUOUS TO OR A PART OF HOMESTEAD PROPERTY. GRANTOR'S RESIDENCE AND HOMESTEAD ADDRESS IS: 7832 Sonoma Springs Circle, Apt. 204, Lake Worth, Florida 33463.

\* "Grantor" and "Grantee" are used for singular or plural, as context requires.

In Witness Whereof, grantor has hereunto set grantor's hand and seal the day and year first above written. Signed, sealed and delivered in our presence:

gnature of Witness #1 SIDAN John

Print Name of Witness #1

GRAD An

Print Name of Witness #2

Grantor: JOAN ROBYN BROWN

**RIE BROWN** VIRGINIA MA POWER OF ATTORNEY FOR JOAN ROBYN BROWN 7832 Sonoma Springs Circle, Apt. 204 Lake Worth, Florida 33463

COUNTY OF

I HEREBY CERTIFY that on this day personally appeared before me, an officer duly authorized to administer oaths and take acknowledgments, VIRGINIA MARIE BROWN, POWER OF ATTORNEY FOR JOAN ROBYN BROWN, also known as JOAN ROBYN SPINA, also known as JOAN SPINA, also known as JOAN BROWN-CESSNA, also DRIVERS Lic known as JOAN CESSNA, to me well known or who provided\_\_\_\_ IDENTIFICATION, and known to me to be the person described in and who executed the foregoing and she acknowledged before me that she executed the same freely and voluntarily for the purposes therein expressed.

)

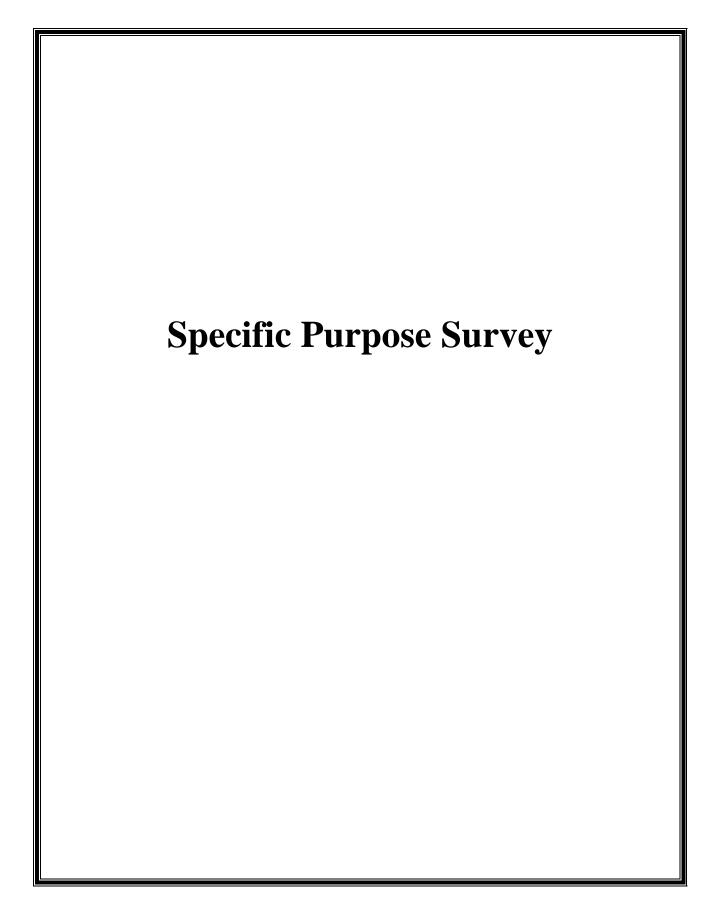
le aforesaid County and State, this IN WITNESS WHEREOF, I hereunto set my be and offici day of SEPTEMBER 2002. nt Name of Notary My Commission Expires Notarial Seal Kyle A. Smith, Notary Public East Goshen Twp., Chester County My Commission Expires Apr. 27, 2004 Page 2 Warranty Deed(non-homestead) Member, Pennsylvania Association of Notaries

#### EXHIBIT A LEGAL DESCRIPTION BROWN TO HASKELL/427 Catherine Street, Key West, Florida

1. I. I.

A parcel of land on the Island of Key West, Monroe County, Florida, being a part of Lot 1 in Square 6 of Tract 11 according to Charles W. Tift's Map as recorded in Deed Book "L" at page 433 of the Public Records of Monroe County, said parcel being described as follows: Commence at the intersection of the Northwesterly right of way line of Catherine Street with the Southwesterly right of way line of Duval Street and run thence Southwesterly along the right of way line of the said Catherine Street for a distance of 81.50 feet to the POINT OF BEGINNING of the parcel of land being described herein; thence continue Southwesterly along the right of way line of the said Catherine Street for a distance of 23.50 feet; thence Northwesterly and at right angles for a distance of 63.59 feet; thence Northeasterly and at right angles for a distance of 23.50 feet; thence Southeasterly for a distance of 63.59 feet back to the Point of Beginning.

MONROE COUNTY OFFICIAL RECORDS



BEARING BASE: ALL BEARINGS ARE BASED ON N90°00'00"W ASSUMED ALONG THE CENTERLINE OF CATHERINE STREET.

ALL ANGLES DEPICTED ARE 90 DEGREES UNLESS OTHERWISE INDICATED

ALL UNITS ARE SHOWN IN U.S. SURVEY FEET

ADDRESS: 427 CATHERINE STREET KEY WEST, FL 33040

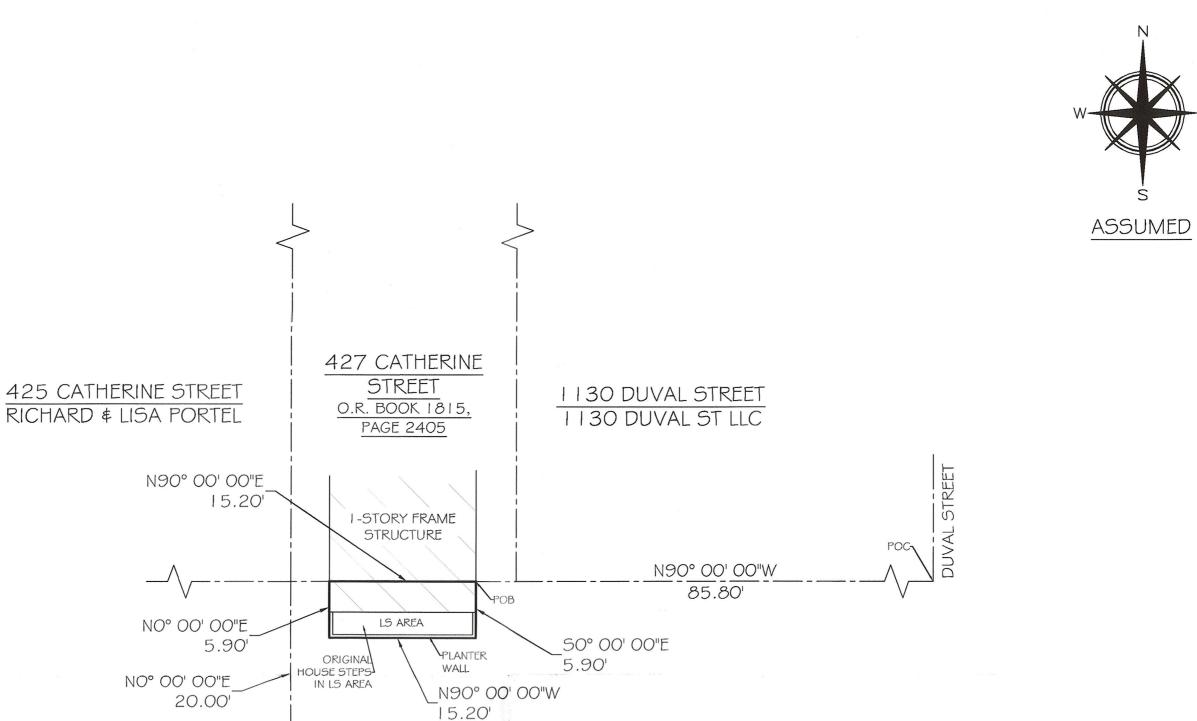
# LEGAL DESCRIPTION SKETCH

PROJECT SITE


Whitehead Spit


21


LOCATION MAP - NTS SEC. 06-T685-R25E

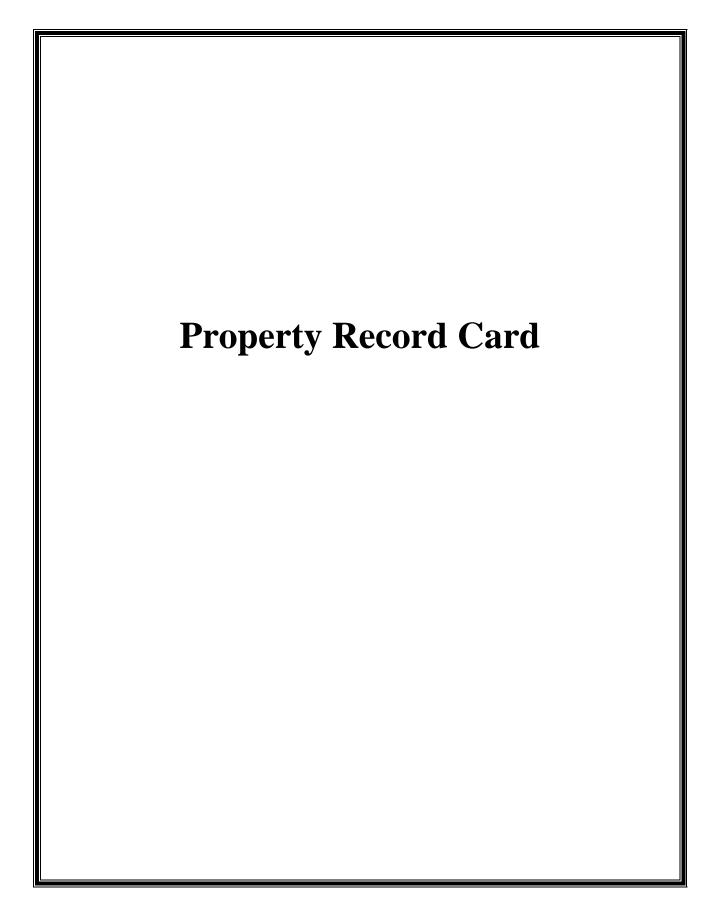


	40' R/W N90° 00' 00'W	
<ul> <li>THIS IS NOT A BOUNDARY SURVEY, ANY BOUNDARY OR RIGH ONLY, AND ARE A GRAPHICAL REPRESENTATION OF THE BOUN COMPLETED BY NORBY ¢ O'FLYNN, SURVEYING INC., WITH A S 33040", CERTIFIED TO "LEWIS C. HASKELL ¢ SUSAN M. HASK</li> <li>THE SAID SURVEY BY NORBY ¢ O'FLYNN, SURVEYING INC., WA AND/OR THEIR AGENT.</li> <li>ALL BOUNDARY DIMENSIONS AND IMPROVEMENT(S) LOCATIO</li> </ul>	ELL", WITH A DATE OF "09/09/2002". AS SUPPLIED TO FLORIDA KEYS LAND SURVEYING BY THE CLIENT INS SHOWN HERON ARE SOLELY BASED ON THE SAID SURVEY BY AVEYING HAS NOT COMPLETED ANY FIELD WORK IN CONJUNCTION AND A KEYS LAND SURVEYING HAS NOT FIELD VERIFIED ANY C., SURVEY.	$1"=10'$ $0  5  10  20$ *VERIFY ORIGINAL SCALE OF 2" $TOTAL AREA = \underline{89.68 \text{ SQFT} \pm}$
CERTIFIED TO - Lewis C. Haskell & Susan M. Haskell;	NOTE:       FOUNDATIONS BENEATH THE SURFACE ARE NOT SHOWN. MEASURED DIMENSIONS EQUAL         PLATTED OR DESCRIBED DIMENSIONS UNLESS INDICATED OTHERWISE.         THE FOLLOWING IS A LIST OF ABBREVIATIONS THAT MAY BE FOUND ON THIS SHEET.         BFP = BACK-FLOW PREVENTER       GUY = GUY WIRE         BO = BLOW OUT       HD = HOSE BIB         C # G = 2' CONCRETE CURB & GUTER       HP = IRON PIPE         C # G = 2' CONCRETE BLOCK       IR = IRON ROD         C = CONCRETE BLOCK       IR = IRON ROD         C = CONCRETE BLOCK WALL       L = ARC LENGTH         C = CONCRETE BLOCK WALL       L = ARC LENGTH         C = CONCRETE MONUMENT       MEAS = MEASURED         C = CONCRETE MORE POLE       MHW = MEAN HIGH WATER UNE         C = CONCRETE MORE POLE       MHW = MEAN HIGH WATER UNE         C = CONCRETE MORE POLE       MF = METAL FENCE         D = TOP OF DANK       TOB = TOP OF DANK         C = CONCRE	-LEGAL DESCRIPTION(S) - **AUTHORED BY THE UNDERSIGNED** A portion of the public Right of Way of Catherine Street, on the Island of Key West, according to Charles W. Tift's Map as recorded in Deed Book "L" at page 433 of the Public Records of Monroe County, Florida, and being more particularly described as follows: Commencing at the intersection of the Westerly Right of Way line of Duval Street and the Northerly Right of Way line of Catherine Street, thence N90°00'00'W along the Northerly Right of Way line of Catherine Street a distance of 85.80 feet to the Easterly face of an existing one story frame house, said point being the Point of Beginning of the parcel of land hereinafter described; thence S00°00'00"E along the said Easterly face
NOTE: LEGAL DESCRIPTIONS HAVE BEEN FURNISHED BY THE CLIENT OR HIS/HER REPRESENTATIVE. ADDITION:         WRITTEN CONSENT OF THE SIGNING PARTY. THE BOLD LINE SHOWN HEREON REPRESENTS THE SURVEYORS         APPARENT MEAN HIGH WATER LINE IS SHOWN FOR REFERENCE ONLY.         SCALE:       I = 10'         I HEREBY CERTIFY THAT THIS SURVEY WAS MADE UNDER MY RESPONSIBLE CH         STANDARDS OF PRACTICE AS SET, FORTH BY THE FLORIDA BOARD OF PROFES         MAP DATE       OG/22/2020         REVISION       XXXXXXXXX         DATE       I OF I         DRAWN BY:       MPB         CHECKED BY:       EAI         JOB NO.:       20-290	OPINION OF THE DEED LINES. THE MEAN HIGH WATER LINE WAS NOT DETERMINED FOR THIS SURVEY, THE ARGE AND MEETS THE SIONAL SURVEYORS AND SECTION 472.027, NOT VALID WITHOUT THE SIGNATURE AND THE RAISED SEAL OF A FLORIDA SURVEYOR AND MAPPER WITHOUT THE SIGNATURE AND THE RAISED SURVEYOR AND MAPPER WITHOUT THE SIGNATURE (305) 394-3690 FAX: (305) 509-7373	an existing one story frame house and the Easterly face of an existing planter wall, for a distance of 5.90 feet to the Southeasterly corner of the said existing planter wall; thence N90°00'00"W along the Southerly face of the said existing planter wall, for a distance of 15.20 feet to the Southwesterly corner of the said existing planter wall; thence N00°00'00"E along the Westerly face of the said existing planter wall and the Westerly face of the said existing planter wall and the Westerly face of the said existing one story frame house for a distance of 5.90 feet to a point on the Northerly Right of Way line of Catherine Street; thence N90°00'00"E along the said of Way line of Catherine Street for a distance of 15.20 feet to the Southway line of Catherine Street for a distance of 15.20 feet back to the Point of Beginning. Containing 89.68 square feet more or less.











#### Disclaimer

The Monroe County Property Appraiser's office maintains data on property within the County solely for the purpose of fulfilling its responsibility to secure a just valuation for ad valorem tax purposes of all property within the County. The Monroe County Property Appraiser's office cannot guarantee its accuracy for any other purpose. Likewise, data provided regarding one tax year may not be applicable in prior or subsequent years. By requesting such data, you hereby understand and agree that the data is intended for ad valorem tax purposes.

By continuing into this site you assert that you have read and agree to the above statement.

#### Summary

Parcel ID	00027960-000000
Account#	1028738
Property ID	1028738
Millage Group	10KW
Location	427 CATHERINE St, KEY WEST
Address	
Legal	KW PT SUBS 3-4 PT LOT 1 SQR 6 TR 11 G11-444 OR416-103/104 OR804-2119 OR880-1687
Description	OR881-19/22(WILL) PROBATE #82-365-CP-12 OR990-1712/1713Q/C OR1103-1693/94 OR1205-686/688 OR1304-1068/69 OR1569-13/14 OR1815-2405/07(LG) OR1906-1841/42(CMS) (Note: Not to be used on legal documents.)
Neighborhood	6021
Property Class	MULTI FAMILY LESS THAN 10 UNITS (0800)
Subdivision	
Sec/Twp/Rng	06/68/25
Affordable	No
Housing	



1028738 427 CATHERINE ST 05/29/15

#### Owner

HASKELL LEWIS C     HASKELL SUSANM       324 Julia St     324 Julia St       Key West FL 33040     Key West FL 33040
----------------------------------------------------------------------------------------------------------------------

#### Valuation

	2019	2018	2017	2016
<ul> <li>Market Improvement Value</li> </ul>	\$97.941	\$99,360	\$99,360	\$90,589
+ Market Misc Value	\$260	\$260	\$260	\$259
+ Market Land Value	\$258,584	\$258,584	\$258,584	\$203,008
= Just Market Value	\$356,785	\$358,204	\$358,204	\$293,856
= Total Assessed Value	\$316,146	\$287,405	\$261,278	\$237,525
- School Exempt Value	\$0	\$0	\$0	\$0
<ul> <li>School Taxable Value</li> </ul>	\$356,785	\$358,204	\$358,204	\$293,856

#### Land

Land Use	Number of Units	Unit Type	Frontage	Depth
MULTI RES DRY (080D)	1.494.36	Square Foot	25	64

#### Buildings

	Buildings								
	Building ID Style Building Typ Gross Sq Ft Finished Sq I Stories Condition Perimeter Functional C Economic O Depreciation Interior Wal	1312 Ft 813 1 Floor AVERAGE 138 Obs 0 bs 0 n % 16	ATION			Exterior Walls Year Built EffectiveYearBuilt Foundation Roof Type Roof Coverage Flooring Type Heating Type Bedrooms Full Bathrooms Half Bathrooms Grade Number of Fire Pl	ABOVE AVERAGE WOOD 1923 2005 CONC BLOCK GABLE/HIP METAL CONC S/B GRND NONE with 0% NONE 2 1 1 500 0		
	Code	Description	Sketch Area	Finished Area	Perimeter				
	EPB	ENCL PORCH BLK	105	0	0				
	FLA	FLOOR LIV AREA	813	813	0				
	OPU	OP PR UNFIN LL	376	0	0				
	SBF	UTIL FIN BLK	18	0	0				
	TOTAL		1,312	813	0				
3	Yard Items								
	Description	I	Year Built		Roll Year	Quar	ntity	Units	Grade
	FENCES		1989		1990	1		54 SF	4

Sales							
Sale Date	Sale Price	Instrument	Instrument Number	Deed Book	Deed Page	Sale Qualification	Vacant or Improved
9/16/2002	\$365,000	Warranty Deed		1815	2405	Q - Qualified	Improved
3/26/1999	\$200,000	Warranty Deed		1569	0013	Q - Qualified	Improved
4/1/1994	\$20,000	Warranty Deed		1304	1068	H - Unqualified	Improved
3/1/1992	\$96,000	Warranty Deed		1205	686	Q - Qualified	Improved
8/1/1989	\$139,000	Warranty Deed		1103	1693	M - Unqualified	Improved

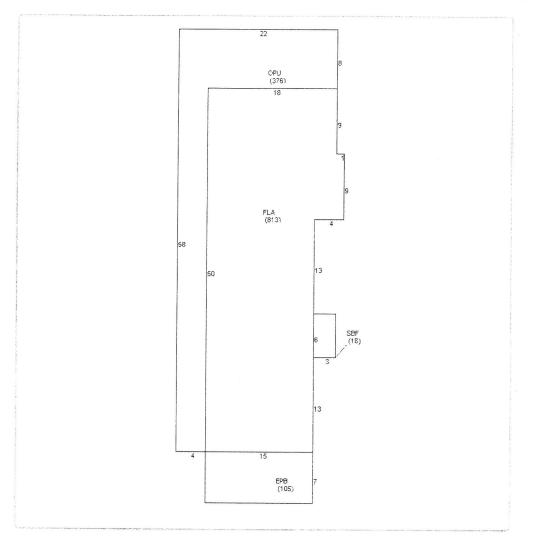
#### Permits

Number ≑	Date Issued €	Date Completed	Amount \$	Permit Type \$	Notes 🗢
09-2460	8/19/2009	2/10/2010	\$480		INSTALL 20 ALUMINUM HURRICANE PANELS ACROSS WINDOWS AT FRONT OF HOUSE FOR USE IN CASE OF H
06-4810	8/15/2006	11/3/2006	\$380	Residential	REPLACE 60SF OF 116 POINT SIDING
04-1357	4/27/2004	12/31/2006	\$12,000	Residential	NEW ROOF COVER
03-2051	9/26/2003	12/31/2003	\$2,261	Residential	PORCH ROOF

#### View Tax Info

View Taxes for this Parcel

Sketches (click to enlarge)




#### Photos





Map



#### **TRIM Notice**

Trim Notice	


2019 Notices Only

No data available for the following modules: Commercial Buildings, Mobile Home Buildings, Exemptions.

The Monroe County Property Appraiser's office maintains data on property within the County solely for the purpose of fulfilling its responsibility to secure a just valuation for ad valorem tax purposes of all property within the County. The Monroe County Property Appraiser's office cannot guarantee its accuracy for any other purpose. Likewise, data provided regarding one tax year may not be applicable in prior or subsequent years. By requesting such data, you hereby understand and agree that the User Privacy Policy GDPR Privacy Notice Developed by

Last Data Upload: 5/21/2020, 3:30:18 AM

Version 2.3.60



ACORD

## CERTIFICATE OF LIABILITY INSURANCE

DATE (MM/DD/YYYY) 07/07/2020

I

CE BE	THIS CERTIFICATE IS ISSUED AS A MATTER OF INFORMATION ONLY AND CONFERS NO RIGHTS UPON THE CERTIFICATE HOLDER. THIS CERTIFICATE DOES NOT AFFIRMATIVELY OR NEGATIVELY AMEND, EXTEND OR ALTER THE COVERAGE AFFORDED BY THE POLICIES BELOW. THIS CERTIFICATE OF INSURANCE DOES NOT CONSTITUTE A CONTRACT BETWEEN THE ISSUING INSURER(S), AUTHORIZED REPRESENTATIVE OR PRODUCER, AND THE CERTIFICATE HOLDER.									
IMF the	ORTANT: If the certificate holder terms and conditions of the policy	is an cert	ADD ain p	OFFICIENT INSURED, the olicies may require an er	policy( ndorse	(ies) must be ment. A stat	endorsed. ement on th	If SUBROGATION IS WAIVEI is certificate does not confer	D, subject to rights to the	
	tificate holder in lieu of such endor	seme	nt(s)		CONTA	CT Mike Willian	ns			
PROD						o, Ext): 305-294		FAX (A/C, No):		
	West Insurance e Williams				E-MAIL	o, Ext): 000 20	ms@kevwe	stinsurance.com		
	United St,				ADDRE			RDING COVERAGE	NAIC #	
Key	West FI 33040					RA: SEACOAS				
							BROKENS EL			
INSUR					INSURE					
	san Haskell & Lewis Haskell 7 Catherine St				INSURE					
	y West, FL 33040				INSURE					
					INSURE					
					INSURE	ERF:		REVISION NUMBER:		
COV	ERAGES CER S IS TO CERTIFY THAT THE POLICIES	TIFIC	CATE	NUMBER:		N ISSUED TO			LICY PERIOD	
IND	S IS TO CERTIFY THAT THE POLICIES ICATED. NOTWITHSTANDING ANY RE RTIFICATE MAY BE ISSUED OR MAY CLUSIONS AND CONDITIONS OF SUCH	QUIF PERT POLI	AIN, CIES.	NT, TERM OR CONDITION THE INSURANCE AFFORD LIMITS SHOWN MAY HAVE	OF ANY	THE POLICIE	S DESCRIBE	D HEREIN IS SUBJECT TO ALL		
INSR	TYPE OF INSURANCE	ADDL	SUBR WVD	POLICY NUMBER		POLICY EFF (MM/DD/YYYY)	(MM/DD/YYYY)	LIMITS		
	COMMERCIAL GENERAL LIABILITY							EACH OCCURRENCE \$		
	CLAIMS-MADE OCCUR							PREMISES (Ea occurrence)		
								MED EXP (Any one person) \$		
								PERSONAL & ADV INJURY \$		
	GEN'L AGGREGATE LIMIT APPLIES PER:							GENERAL AGGREGATE \$		
	POLICY PRO- JECT LOC							PRODUCTS - COMP/OP AGG \$		
	OTHER:							\$ COMBINED SINGLE LIMIT		
	AUTOMOBILE LIABILITY							(Ea accident)		
	ANY AUTO							BODILY INJURY (Per person) \$		
	ALL OWNED SCHEDULED AUTOS AUTOS							BODILY INJURY (Per accident) \$ PROPERTY DAMAGE \$		
	HIRED AUTOS NON-OWNED							(Per accident)		
								\$		
	UMBRELLA LIAB OCCUR							EACH OCCURRENCE \$		
	EXCESS LIAB CLAIMS-MADE							AGGREGATE \$		
	DED RETENTION \$							PER OTH- STATUTE ER		
	VORKERS COMPENSATION ND EMPLOYERS' LIABILITY V / N									
4	ND EMPLOYERS LIABILITY Y / N NY PROPRIETOR/PARTNER/EXECUTIVE	N/A						E.L. EACH ACCIDENT \$		
1 10	Mandatory in NH)							E.L. DISEASE - EA EMPLOYEE \$		
	yes, describe under ESCRIPTION OF OPERATIONS below							E.L. DISEASE - POLICY LIMIT \$ \$280,000 Coverage A.		
A	Dwelling Fire protection			NF033FL02044138		09/16/2019	09/16/2020	\$28,000 Coverage C \$14,000 Coverage D \$1,000,000 Personal Liability		
DESC	PTION OF OPERATIONS / LOCATIONS / VEHIC	LES (	ACORD	) 101, Additional Remarks Schedu	ile, may b	e attached if mor	e space is requir	red)		
2 Laur	DESCRIPTION OF OPERATIONS / LOCATIONS / VEHICLES (ACORD 101, Additional Remarks Schedule, may be attached if more space is required)									
CER	TIFICATE HOLDER				CANC	CELLATION				
						Construction of the second				
City of Key West 1300 White St Key West FL 33040					THE	EXPIRATION	DATE TH	ESCRIBED POLICIES BE CANCE EREOF, NOTICE WILL BE D CY PROVISIONS.	LLED BEFORE ELIVERED IN	
					AUTHO	RIZED REPRESE	NTATIVE			
				7		$\bigcirc$		·AD·	a.	
			Carlos and Carlos		1	Jam	es Wi	illiams	abte recorded	
ACO	CORD 25 (2014/01) The ACORD name and logo are registered marks of ACORD CORPORATION. All rights reserved.									

ACORD 25 (2014/01)

#### PROGRAM MANAGER

SEACOAST BROKERS LLC PO BOX 7378 HILTON HEAD ISLAND SC 29938

lie.

AGENT DARLENE MAY CULLEN PHONE (305) 294-1096

AGENCY NAME AND ADDRESS:

KEY WEST INSURANCE

2430 W OAKLAND PARK BLVD

FORT LAUDERDALE FL 33311

## **Dwelling Three® X-Wind**

#### CERTIFICATE DECLARATIONS

NATIONAL FIRE & MARINE INS CO 1314 DOUGLAS STREET, STE 1400 OMAHA NE 68102

Policy No NF033FL0204138 Endt No 00 Yr 19 Policy Period 09/16/2019 to 09/16/2020 CONTRACT/UMR (12:01 AM Standard Time) at Residence Premises

NF010119

COMPANY

•

#### NAMED INSURED AND MAILING ADDRESS

fre

SUSAN HASKELL 324 JULIA ST KEY WEST FL 33040

RESIDENCE PREMISES		SECTION I COVERAGES	LIMIT OF LIABILITY
LOCATION OF RISK COMPLEX NAME (if applicable) UNIT CITY/ STATE/ ZIP COUNTY	427 Catherine St Key West FL 33040 Monroe	COVERAGE A - DWELLING COVERAGE C - PERSONAL PROPERTY COVERAGE D - LOSS OF USE / RENTS COVERAGE B - OTHER STRUCTURES	280,000 28,000 14,000 0

MORTGAGEE INFORMATION		SECTION II COVERAGES		
LOAN NO 68218017648299	PAYOR: Insured	COVERAGE L - PERSONAL LIABILITY	1,000,000	
Bank of America NA ISAOA PO Box 961291 Ft Worth TX 76161-0291 2nd MORTGAGEE INFORMATION		COVERAGE M - MEDICAL PAYMENTS	25,000	
		DEDUCTIBLE(S) PER OCCURRENCE		
		ALL OTHER PERILS	\$5,000	
		WATER DAMAGE	\$5,000	

LOAN NO

	PREMIUM		
NAMED INSURED	COVERAGE A - DWEL	LING	935.68
NAMED INSORED	COVERAGE C - PERSONAL PROPERTY		74.85
	OPTIONAL COVERAGES (if any)		292.71
	SUB TOTAL		1,303.24
ADDITIONAL INSURED	POLICY FEE		35.00
	OTHER FEE		0.00
THE PROPERTY MADE DADT OF THIS POLICY AT TIME OF ISSUE	TAXABLE TOTAL		1,338.24
FORMS AND ENDORSEMENTS MADE PART OF THIS POLICY AT TIME OF ISSUE NFPJ0119, SE0119, DP00031202; NFDT0119, WHEXDP0510, LMMLDDPDL0117;	SURPLUS LINES TAX	0.05	66.91
MUPDP1014; AOSDP1017; DL24011202; ALCADP0510 [25Pct]; PPRCDP0509; ALDL0716;	FSLSO TAX	0.001	1.34
DP04631202 [\$0]: DP04111202 [2%]:	EMPA FEE		2.00
UPON POLICY EXPIRATION. A 100% EARNED PREMIUM WILL APPLY. NO FLAT			0.00
CANCELLATIONS. IN THE EVENT OF CANCELLATION THE POLICY FEE WILL BE FULLY EARNED.	TOTAL PREMIUM	\$	1,408.49

This insurance is issued pursuant to the Florida Surplus Lines Law. Persons insured by surplus lines carriers do not have the protection of the Florida Insurance Guaranty Act to the extent of any right of recovery for the obligation of an insolvent unlicensed insurer.

Signed By Correspondent: Brian

/illiam McIver #A173196 26290 Hayman Road Brooksville FL 34602-9172

08/06/2019 Printed On Processing Date 08/05/2019

Service of Suit Nominee: Counsel, Legal Department, National Fire & Marine Insurance Company, 1314 Douglas Street, Ste. 1400, Omaha, NE 6810



File

SB PO CeDe REV05152003

## Development Review Committee Comments from May 28, 2020



UTILITY BOARD OF THE CITY OF KEY WEST

August 12, 2020

Planning Director City of Key West PO Box 1409 Key West, Florida 33040

RE: DEVELOPMENT REVIEW COMMITTEE KEYS ENERGY SERVICES COMMENTS FOR MEETING OF AUGUST 27, 2020

Dear Planning Director:

Keys Energy Services (KEYS) received the Development Review Committee Agenda for August 27, 2020. KEYS reviewed the items that will be discussed at the City's Development Review Committee meeting.

Below are KEYS' comments:

LOCATION: Easement - 427 Catherine Street COMMENT: KEYS has no objection to the Easement request.

Thank you for giving KEYS the opportunity to participate in the City's review process. If you have any questions, please call me at 305.295.1055.

Best regards,

Matthew Alfonso Supervisor of Engineering Matthew.Alfonso@KeysEnergy.com

MA/cdc

Copied via electronic mail: L. Tejeda, General Manager & CEO J. Wetzler, Asst. General Manager & CFO D. Sabino, Director of Engineering & Control Center E. Zarate, Director of Customer Services



## Meeting Agenda Full Detail

## **Development Review Committee**

#### VIRTUAL MEETING

ADA Assistance: It is the policy of the City of Key West to comply with all requirements of the Americans with Disabilities Act (ADA). Please call the TTY number 1-800-955-8771 or for voice 1-800-955-8770 or the ADA Coordinator at 305-809-3811 at least five business days in advance for sign language interpreters, assistive listening devices, or materials in accessible format.

ALL VISUAL PRESENTATIONS (POWER POINT ONLY) FOR AGENDA ITEMS MUST BE RECEIVED IN THE CITY CLERK'S OFFICE (24) TWENTY-FOUR HOURS PRIOR TO THE MEETING.

Virtual Meeting Instructions

Attachments: Virtual Meeting Instructions

Call Meeting To Order

Roll Call

Pledge of Allegiance to the Flag

Approval of Agenda

**Approval of Minutes** 

1

July 23, 2020

Attachments: Meeting Minutes

## **Discussion Items**

2

Easement - 427 Catherine Street (RE# 00027960-000000) - A request for an Easement Agreement for encroachments totaling 89.68 square feet, more or less on property located within the Historic Residential Commercial Core Duval Street Oceanside (HRCC-3) District pursuant to Section 2-938 (b) (2) of the Code of Ordinances of the city of Key West, Florida.

Attachments: \*Large File\* Package

## Reports

## Adjournment

From: Scott Fraser <sfraser@cityofkeywest-fl.gov>
Sent: Thursday, August 13, 2020 11:41 AM
To: Donna Phillips <donna.phillips@cityofkeywest-fl.gov>
Subject: RE: August DRC Agenda

No comments on behalf of the floodplain.

Scott

From: Karen DeMaria <kdemaria@cityofkeywest-fl.gov>
Sent: Monday, August 17, 2020 11:52 AM
To: Donna Phillips <donna.phillips@cityofkeywest-fl.gov>
Subject: RE: August DRC Agenda

Urban Forester: I have no comments regarding the easement.

Sincerely,

Karen

From: Johnnie Yongue <jyongue@cityofkeywest-fl.gov>
Sent: Wednesday, August 19, 2020 4:51 PM
To: Donna Phillips <donna.phillips@cityofkeywest-fl.gov>
Cc: Melissa Paul-Leto <mleto@cityofkeywest-fl.gov>; Kelly M. Crowe <kcrowe@cityofkeywest-fl.gov>
Subject: DRC Meeting 427 Catherine Street

Donna,

Our only concern with the easement is that we want to make sure a 7 foot width is provided outside of the travel lane, which the current set up provides. The planter though it encroaches into the Right of way still provide sufficient width for parking so we are ok with the easement. I will tune into the meeting anyway.

Thanks,

Johnnie W Yongue PE CEM Project Manager City of Key West (305)809-3867 (305)965-3690 jyongue@cityofkeywest-fl.gov



## THE CITY OF KEY WEST Post Office Box 1409 Key West, FL 33041-1409 (305) 809-3700

Development Review Committee August 27, 2020 Utilities Comments

## **427 Catherine Street Easement** No comments.

## 727 Fort Street Major Development Plan

## Solid Waste

Please provide a site plan that shows trash and recycling storage area(s).

In accordance with Sec. 108-279, solid waste storage area(s) are required to be screened from adjacent properties and public view.