

Historic Architectural Review Commission Staff Report for Item 6

To: Chairman Bryan Green and Historic Architectural Review

Commission Members

From: Enid Torregrosa-Silva, MSHP

Historic Preservation Planner

Meeting Date: January 26, 2021

Applicant: Gary the Carpenter

Application Number: H2020-0041

Address: 532-534 Duval Street and 419-415 Southard Street

Description of Work:

Stabilization of structures, restoration of facades (419 Southard and 532-534 Duval Streets). Raise front porch to 8 inches above sidewalk, enlarge side door for ADA access (419 Southard).

Site Facts:

The site under review is located on the northwest corner lot of Duval and Southard Streets. The lot comprises of three buildings, two of them facing Southard Street and one at the corner of Duval and Southard Streets. All three buildings are listed as contributing resources to the historic district. 532-534 Duval Street is a multi-use building with residential units on the second floor and access through Duval Street. The two-story building was built circa 1899 and its front and street side elevations have been altered. Before the demolition of the façade the corner was chamfered, and a non-ADA compliant ramp was built on the corner. The building at 419 Southard Street was build circa 1889 as a two-story residence but at some point, the first floor was changed for commercial purposes. In the last decades the building's façade was leaning towards the back.

Last summer staff worked with the engineer of the project as he submitted several sketches for the front façade of 532-534 Duval Street. The contractor submitted building permits applications for interior partial demolition and new footings and concrete slab for both 532-534 Duval Street and 419 Southard Street. HARC staff requested the Building Department to assess the conditions of the construction site as we have not approved any construction plans for the exteriors and

concluded that the contractor exceeded their permitted scope of work, which ended in a red tag. Subsequentially HARC staff approved the installation of siding on the corner building and requested the contractor to properly secured the entry to the interior of the buildings and to submit a Certificate of Appropriateness application for the rest of the exterior work.

<u>Secretary of the Interior's Standards for Rehabilitating Historic Buildings</u> and Guidelines Cited on Review:

- SOIS (pages 16-23), specifically Standards 1, 2 and 6.
- Windows (pages 29-30), specifically guidelines 1, 2, and 3.
- Entrances and porches (pages 32-33), specifically guidelines 3, 4, 5, and 11.
- Commercial Storefronts and Signage (page 46), specifically preamble and guidelines 1, 2 5 and 6.

Staff Analysis:

The Certificate of Appropriateness under review is for the reconstruction of the first-floor commercial front façade and renovations to the first-floor elevations of a building originally used as residence and converted into commercial. For the corner building ques from historic photographs were taking into consideration for rhythm and size of openings; the non-historic chamfer corner and corner ramp have been removed and a complete 90-degree corner façade will be rebuilt, with storefronts and base panels. New storefronts supported with wood fames over wood panels. New wood doors with transoms and half glass panel are proposed at entryways facing Duval Street. Structural wood columns supporting the front elevation have been kept and doors will be installed flush with the storefronts.

For 419 Southard Street the contractor has demolished the entire first floor front façade, cut existing wood porch columns and removed the concrete slab that once used to be the front porch floor. The design proposes restituting the façade with same fenestrations and type of doors and window. The plans also include restoration of all historic windows and a new wood windows at the rear, as it will be relocated to the front east side to replace a broken unit. Plans also include the removal of a non-historic door on the east elevation and replacement with a wider door for ADA access. A ramp is also proposed for this fenestration. A new concrete slab, eight inches above the sidewalk is proposed for the front porch.

Consistency with Cited Guidelines:

Staff finds the changes to be consistent with the cited guidelines. Staff recommends to the Commission that the new proposed doors at the front on 419 Southard Street be treated with a similar design, most likely a half-glazed wood door. A Code Case is still open for exceeding building permits.

APPLICATION

HARC MAJOR PROJECTS CERTIFICATE OF APPROPRIATENESS

\$420 NON-REFUNDABLE BASE APPLICATION FEE - OTHER FEES MAY BE APPLICABLE Rev. 12/14/2020 by E.T.



City of Key West

1300 WHITE STREET KEY WEST, FLORIDA 33040

HARC COA #	REVISION #	INITIAL & DATE
2020-004	41	
FLOOD ZONE	ZONING DISTRICT	BLDG PERMIT #

A PRE-APPLICATION MEETING WITH HARC STAFF IS REQUIRED PRIOR TO SUBMITTAL

ADDRESS OF PROPOSED PROJECT:	419 Southarn
NAME ON DEED:	PHONE NUMBER
OWNER'S MAILING ADDRESS:	534 DWAL 6T LLC 305 923 -3222 45 NW 21 55 Joseph 6153 @ Aol.con
APPLICANT NAME:	Sary Burchfield, PHONE NUMBER 305 797 7778
APPLICANT'S ADDRESS:	800 Simon of Gary the carpenter alter
APPLICANT'S SIGNATURE:	DATE 12/18/20
ANY PERSON THAT MAKES	CHANGES TO AN APPROVED CERTIFICATE OF APPROPRIATENESS MUST SUBMIT A NEW APPLICATION.
PERFORMANCE OF HIS OR HER OFFICIAL DUT THE APPLICANT FURTHER HEREBY ACKNOWL CONTEMPLATED BY THE APPLICANT AND THE EXCEEDING THE SCOPE OF THE DESCRIPTION WORK AND THE SUBMITTED PLANS, THE AFOR PROJECT INCLUDES: REPLACEMENT	IGLY MAKES A FALSE STATEMENT IN WRITING AND WITH THE INTENT TO MISLEAD A PUBLIC SERVANT IN THE TY SHALL BE GUILTY OF A MISDEMEANOR OF THE SECOND DEGREE PUNISHABLE PER SECTION 775.082 OR 775.083. EDGES THAT THE SCOPE OF WORK AS DESCRIBED IN THE APPLICATION SHALL BE THE SCOPE OF WORK THAT IS CITY. THE APPLICANT FURTHER STIPULATES THAT SHOULD FURTHER ACTION BE TAKEN BY THE CITY FOR N OF WORK, AS DESCRIBED HEREIN, AND IF THERE IS CONFLICTING INFORMATION BETWEEN THE DESCRIPTION OF REMENTIONED DESCRIPTION OF WORK SHALL BE CONTROLLING. OF WINDOWS RELOCATION OF A STRUCTURE ELEVATION OF A STRUCTURE STRUCTURE: YES NO INVOLVES A HISTORIC STRUCTURE: YES NO
PROJECT INVOLVES A STRUCTURE THA	AT IS INDIVIDUALLY LISTED ON THE NATIONAL REGISTER: YES NO 🔀
ATF renovation/restorati replace floor system, pro	on - Stabilize structural intengrity, restore front facade, beect window and door frames, enlarge right side rear door not porch to 8" above sidewalk.

DEMOLITION (PLEASE FILL OUT AND ATTACH DEMOLITION APPENDIX):



to Accoma	ue & Repl	ace burn's cap	FENCES:	
ACCES		F	AINTING:	
TITE (INCLUDING GRADING	G, FILL, TREES, ETC): P	OOLS (INCLUDING EQUIPMENT):	
CCESSORY EQUIPMENT	GAS, A/C, VENTS, E	10.,j: 0	THER:	
FFICIAL USE ONLY:		HARC COMMI	SSION REVIEW	EXPIRES ON:
EETING DATE:	APPROVED _	NOT APPROVED	DEFERRED FOR FUTURE CONSIDERATION	INITIAL:
ETING DATE:	APPROVED _	NOT APPROVED	DEFERRED FOR FUTURE CONSIDERATIONDEFERRED FOR FUTURE CONSIDERATION	INITIAL:
ASONS OR CONDITIONS:				

HARC Certificate of Appropriateness: Demolition Appendix



HARC COA #	INITIAL & DATE
2020-0041	
ZONING DISTRICT	BLDG PERMIT #

2 1 4 2 2 1 1 1 1 1 1 1 1 1 1 1 1 1 1 1				
ADDRESS OF PROPOSED PROJECT:	419 Southard St, Key West, FL 33040			
PROPERTY OWNER'S NAME:	534 DUVAL STREET LLC			
APPLICANT NAME:	Gary The Carpenter			
i ppropriateress, i realize trial tris projet	and that the work shall conform to all applicable laws of this jurisdiction. By receiving a Certificate of ct will require a Building Permit approval PRIOR to proceeding with the work outlined above and the plication. I also understand that any changes to an approved Certificate of Appropriateness must			
PROPERTY OWNER'S SIGNATURE	12/18/20 Joseph Cohen DATE AND PRINT			
	DETAILED PROJECT DESCRIPTION OF DEMOLITION			
After the fact demolition of botto	m half of front wall. Demolition of the existing concrete porch to be lowered			
Demolition of side door to increa	ise size of the opening.			
Before any Certificate of Appropriate must find that the following requirem	FOR DEMOLITION OF CONTRIBUTING OR HISTORIC STRUCTURES: eness may be issued for a demolition request, the Historic Architectural Review Commiss ents are met (please review and comment on each criterion that applies);			
If the subject of the application is a c irrevocably compromised by extreme de	ontributing or historic building or structure, then it should not be demolished unless its condition is terioration or it does not meet any of the following criteria:			
	of the building or structure is irrevocably compromised by extreme deterioration.			
N/A				
Or explain how the building or structure	re meets the criteria below:			
(a) Embodies no distinctive	characteristics of a type, period, or method of construction of aesthetic or historic significance in the distinguishable building entity whose components may lack individual distinction.			
N/A				

Nothing in this application is intended to alter the authority of the Building Official to condemn for demolition dangerous as provided in Section 102-218 of the Land Development Regulations and Chapter 14 of the Code of Ordinance	es.
(b) Is not specifically associated with events that have made a significant contribution to local, state, or national history.	
Not associated with events of local, state nor national history.	
(c) Has no significant character, interest, or value as part fo the development, heritage, or cultural characteristics of the state or nation, and is not associated with the life of a person significant in the past.	city
No significatn character, interest, or value is affected by the proposed demolition.	
(d) Is not the site of a historic event with significant effect upon society.	
Property is not the site of a historic event.	
(e) Does not exemplify the cultural, political, economic, social, or historic heritage of the city.	
No cultural, political, economic, social, or historic heritage of the city is affected by the demolition.	
(f) Does not portray the environment in an era of history characterized by a distinctive architectural style.	
o distinctive architectural style is represented in front porch or side door.	
ront wall will be rebuilt to match pre-existing condition with lowered concrete porch	
(g) If a part of or related to a square, park, or other distinctive area, nevertheless should not be developed or preserved according to a plan based on the area's historic, cultural, natural, or architectural motif.	
ot part of the above.	
(h) Does not have a unique location or singular physical characteristic which represents an established and familiar visual	
feature of its neighborhood or of the city, and does not exemplify the best remaining architectural type in a neighborhood.	

Not a unique location.	
(i) Has not yielded, and is not likely to yield, information important in	nistory
No historic information is yielded.	illotory).
CRITERIA FOR DEMOLITION OF NON-CONTRIBUTING O	OR NON-HISTORIC STRUCTURES:
The following criteria will also be reviewed by the Historic Architectural Commission shall not issue a Certificate of Appropriateness that would recomment on each criterion that applies);	Review Commission for proposed demolitions. The esult in the following conditions (please review and
 Removing buildings or structures that are important in defining the overall historian character is diminished. 	ric character of a district or neighborhood so that the
Historic character of the district and neighborhood will not be affecte	d by the proposed demolition.
2) Removing historic buildings or structures and thus destroying the historic relatio	nship between buildings or structures and open space.
The application does not requested the demolition of the histor	
on accident and will be restored to match pre-demolition condition	
concrete and lowered.	The second person time as readily in
B) Removing an historic building or structure in a complex; or removing a building in portant in defining the historic character of a site or the surrounding district or nei	acade; or removing a significant later addition that is ghborhood.
Demolished front wall will be restored with pre-existing condition	n.
Removing buildings or structures that would otherwise qualify as contributing.	
lot applicable.	
от аррисаріе.	



Department of State / Division of Corporations / Search Records / Search by Entity Name /

Detail by Entity Name

Florida Limited Liability Company 534 DUVAL STREET, LLC

Filing Information

Document Number

L20000127921

FEI/EIN Number

NONE

Date Filed

05/15/2020

State

FL

Status

ACTIVE

Principal Address

45 NW 21ST STREET MIAMI, FL 33127

Mailing Address

45 NW 21ST STREET MIAMI, FL 33127

Registered Agent Name & Address

COHEN, JOSEPH 45 NW 21ST STREET MIAMI, FL 33127

Authorized Person(s) Detail

Name & Address

Title MGR

COHEN, JOSEPH 45 NW 21ST STREET MIAMI, FL 33127

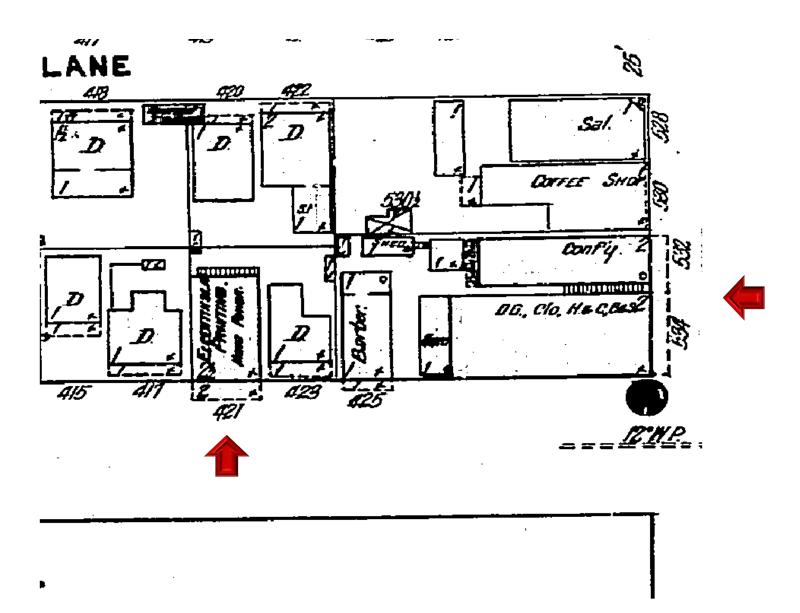
Annual Reports

No Annual Reports Filed

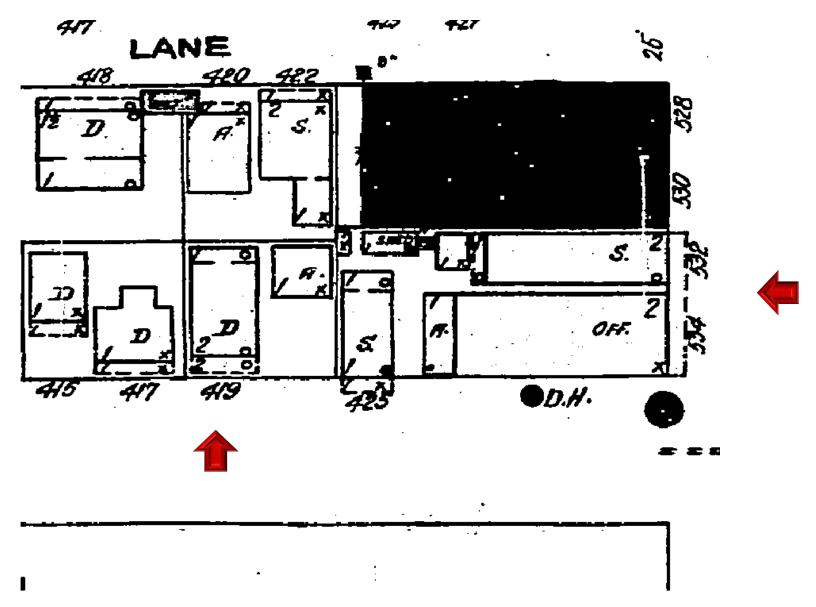
Document Images

05/15/2020 - Florida Limited Liability

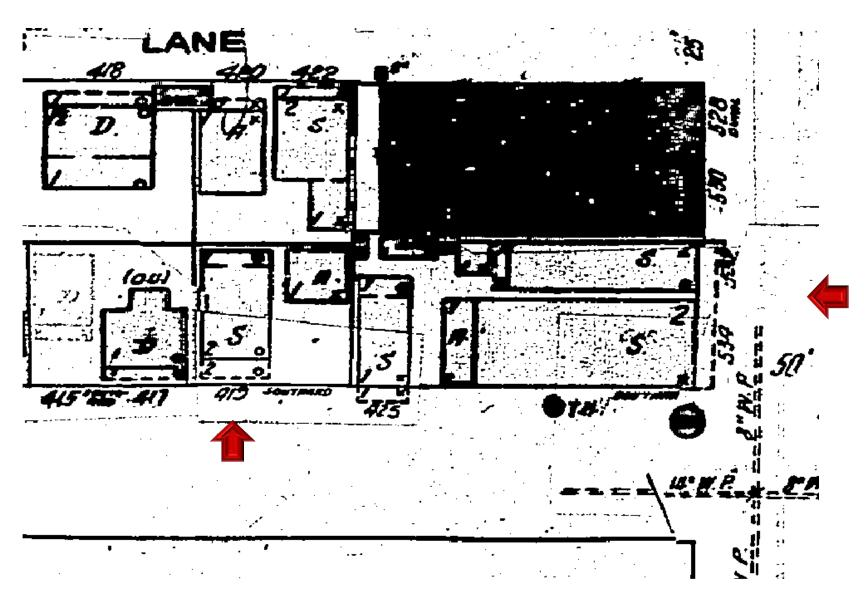
View image in PDF format



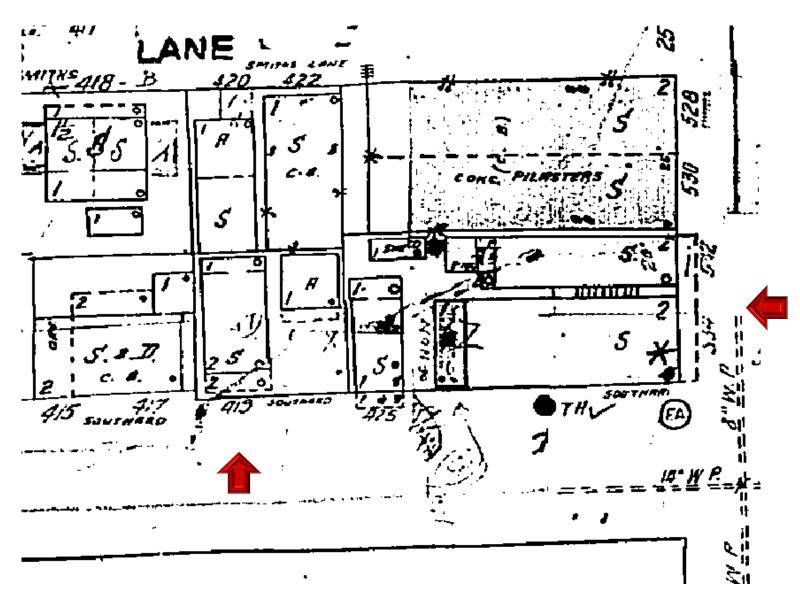
Sanborn Map 1912.



Sanborn Map 1926.



Sanborn Map 1948.



Sanborn Map 1962.

PROJECT PHOTOS



532-534 Duval Street. Monroe County Library.



532-534 Duval Street. Monroe County Library.



532-534 Duval Street. Photo taken circa 1950. Monroe County Library.



532-534 Duval Street. Photo taken circa 1954 by Don Pinder. Monroe County Library.



532-534 Duval Street. Photo taken circa 1965. Monroe County Library.



532-534 Duval Street. Photo taken in 1975 from archives of Edwin O. Swift III. Monroe County Library.



532-534 Duval Street. Photo taken in 2011 from archives of Edwin O. Swift III. Monroe County Library.



532-534 Duval Street. Photo taken in June 2019.



532-534 Duval Street.



532-534 Duval Street.




419 Southard Street. Photo taken 2019.




View from Southard Street 2020.



419 Southard Street current conditions.



419 SOUTHARD ST PRE-EXISTING FRONT ELEVATION PHOTO, LEFT CORNER




419 SOUTHARD ST PRE-EXISTING FRONT ELEVATION PHOTO, RIGHT CORNER



419 SOUTHARD ST PRE-EXISTING FRONT ELEVATION PHOTO OVERALL



419 SOUTHARD ST RIGHT SIDE ELEVATION PHOTO DOOR PROPOSED TO BE MODIFIED



419 SOUTHARD ST CURRENT FRONT ELEVATION PHOTO



425 SOUTHARD ST CURRENT FRONT ELEVATION PHOTO



534 DUVAL ST (SOUTHARD SIDE)
CURRENT SIDE ELEVATION PHOTO



534 DUVAL ST (DUVAL SIDE)
CURRENT FRONT ELEVATION PHOTO



532 DUVAL ST CURRENT FRONT ELEVATION PHOTO

BEARING BASE: ALL BEARINGS ARE BASED ON N77°03'55"E ASSUMED ALONG THE CENTERLINE OF SOUTHARD STREET.

ALL ANGLES DEPICTED ARE 90 DEGREES UNLESS OTHERWISE INDICATED

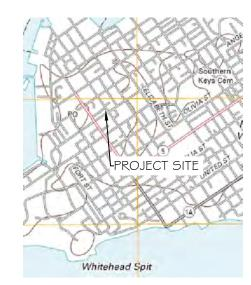
ALL UNITS ARE SHOWN IN U.S. SURVEY FEET

ADDRESS: 534 DUVAL STREET KEY WEST, FL 33040

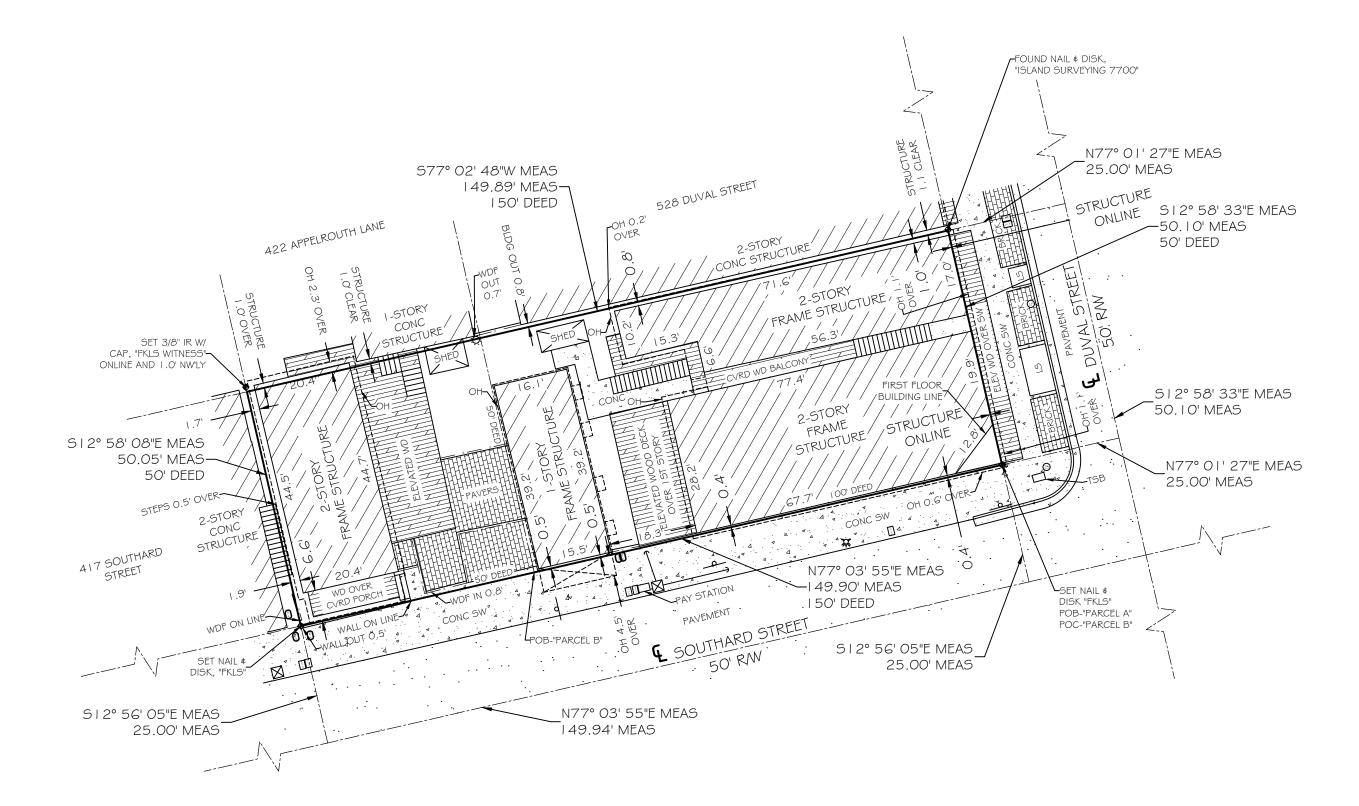
COMMUNITY NO.: 120168 MAP NO.: 12087C-1516K MAP DATE: 02-18-2005 FLOOD ZONE: X BASE ELEVATION: N/A

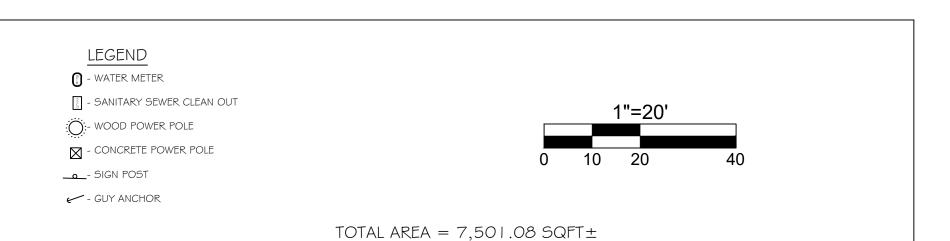
MAP OF BOUNDARY SURVEY





LOCATION MAP - NTS SEC. 06-T685-R25E





CERTIFIED TO -

534 Duval Street, LLC; Richard M. Klitenick, P.A.; Odl Republic National Title Insurance Company; NOTE: FOUNDATIONS BENEATH THE SURFACE ARE NOT SHOWN. MEASURED DIMENSIONS EQUAL PLATTED OR DESCRIBED DIMENSIONS UNLESS INDICATED OTHERWISE.

THE FOLLOWING IS A LIST OF ABBREVIATIONS THAT MAY BE FOUND ON THIS SHEET.

BFP = BACK-FLOW PREVENTER
BO = BLOW OUT

C \$ G = 2' CONCRETE CURB \$ GUTTER
CB = CONCRETE BLOCK
CB = CONCRETE BLOCK
CBW = CONCRETE BLOCK
CBW = CONCRETE BLOCK
CL = CENTERLINE
CL = CENTERLINE
CL = CENTERLINE
CL = CONCRETE MONUMENT
CONC = CONCRETE MONUMENT
CONC = CONCRETE MORUMENT
CONC = CONCRETE MF = METAL FENCE
DELTA = CENTRAL ANGLE
DEASE = DRAINAGE EASEMENT
EL = ELEVATION
ENCL = ENCLOBURE
EP = EDGE OF PAVEMENT
FF = FINISHED FLOOR ELEVATION
FH = FIRE HYDRANT
FN = POINT OF FOMPOUND
FN = FENCE INSIDE
FOL = FENCE ON LINE
FOL = FENCE ON LINE
FOL = FENCE ON LINE

PLANDSCAPING
CRAMBER TO FROM THE PROPORE POLE
MF = METAL FENCE
MF = METAL FENC

NOTE: LEGAL DESCRIPTIONS HAVE BEEN FURNISHED BY THE CLIENT OR HIS/HER REPRESENTATIVE. ADDITIONS OR DELETIONS TO SURVEY MAP OR REPORT BY OTHER THAN THE SIGNING PARTY IS PROHIBITED WITHOUT WRITTEN CONSENT OF THE SIGNING PARTY. THE BOLD LINE SHOWN HEREON REPRESENTS THE SURVEYORS OPINION OF THE DEED LINES. THE MEAN HIGH WATER LINE WAS NOT DETERMINED FOR THIS SURVEY, THE APPARENT MEAN HIGH WATER LINE IS SHOWN FOR REFERENCE ONLY.

SCALE:	I "=20'	
FIELD WORK DATE	07/25/2019	N F
MAP DATE	08/13/2019	Г
REVISION DATE	XX/XX/XXXX	
SHEET	I OF I	:
DRAWN BY:	KMK	
JOB NO.:	19-248	

I HEREBY CERTIFY THAT THIS SURVEY WAS MADE UNDER MY RESPONSIBLE CHARGE AND MEETS THE STANDARDS OF PRACTICE AS SET FORTH BY THE FLORIDA BOARD OF PROFESSIONAL SURVEYORS AND MAPPERS IN CHAPTER 5J-17, FLORIDA ADMINISTRATIVE CODE, PURSUANT TO SECTION 472.027, FLORIDA STATUTES AND COMPLIES WITH CHAPTER 177, FLORIDA STATUTES.





19960 OVERSEAS HIGHWAY SUGARLOAF KEY, FL 33042 PHONE: (305) 394-3690 FAX: (305) 509-7373 EMAIL: FKLSemail@Gmail.com LEGAL DESCRIPTION -

"PARCEL A"

Known as part if Lot 1 in Square 51 of the City of Key West, according to the Map of William A. Whitehead delineated in February, A.D. 1829, commencing at the corner of Southard and Duval Streets running thence in a Northwest direction 50 feet; thence in a Southwest direction 100 feet; thence in a Southeast direction 50 feet to Southard Street; thence in a Northeast direction 100 feet to the place of beginning, together with all improvements thereon.

"PARCEL B" - AND

On the Island of Key West and known on William A. Whitehead's Map and delineated in February, A.D., 1829, Part of Lot 1 in Square 51 of said William A. Whitehead's Map, commencing at a point on Southard Street 100 feet from the corner of Duval and Southard Streets running thence along Southard Street in a Southwest direction 50 feet; thence at right angles in a Northwest direction 50 feet; thence at right angles in a Northeast direction 50 feet; thence at right angles in a Southeast direction 50 feet to place of beginning, being a portion of the same land described in a deed recorded in Deed Book 00, Page 402 of Monroe County Records, together with all improvements thereon.

PROPOSED DESIGN

HARC APPLICATION PLANS FOR

419 SOUTHARD ST 425 SOUTHARD ST 532 DUVAL ST 534 DUVAL ST



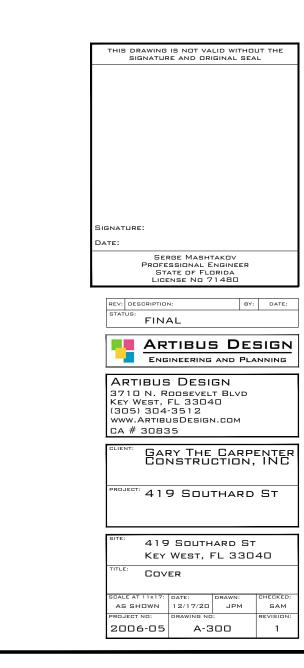


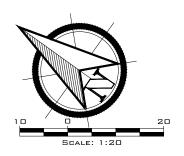
LOCATION MAP:

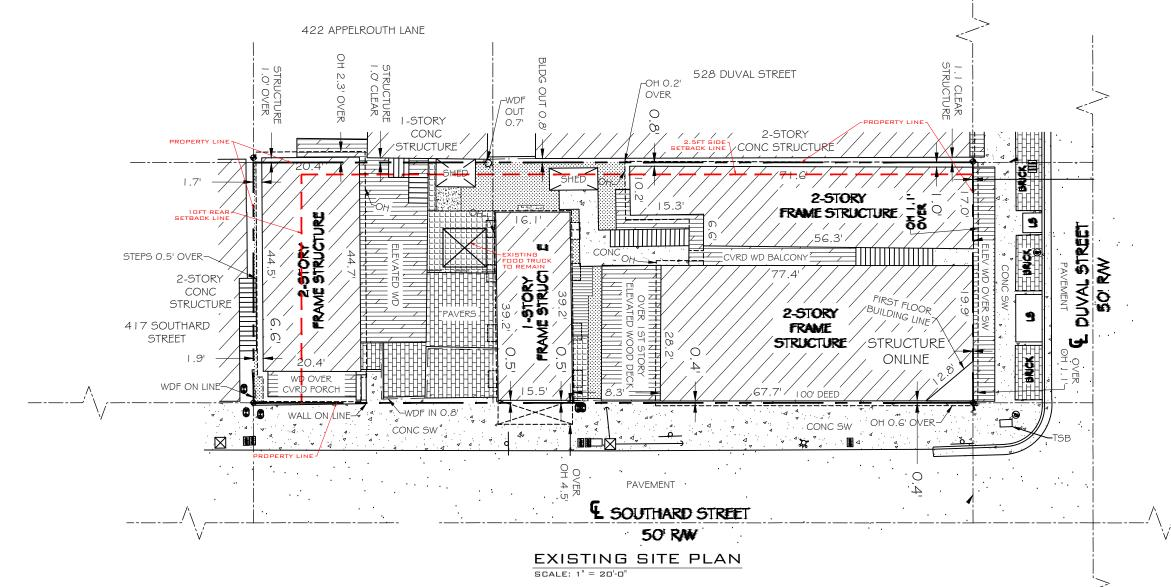
PROJECT LOCATION:

419 SOUTHARD ST 425 SOUTHARD ST 532 DUVAL ST 534 DUVAL ST KEY WEST, FL 33040

CLIENT: GARY THE CARPENTER CONSTRUCTION, INC







SIGNATURE:

DATE:

SERGE MASHTAKOV
PROFESSIONAL ENGINEER
STATE OF FLORIDA
LICENSE NO 71 480

REV: DESCRIPTION: BY: DATE:

STATUS:

FINAL



ARTIBUS DESIGN
3710 N. ROOSEVELT BLVD
KEY WEST, FL 33040
(305) 304-3512
www.ARTIBUSDESIGN.COM
CA # 30835

GARY THE CARPENTER CONSTRUCTION, INC

PROJECT: 534 DUVAL ST

SITE: 534 DUVAL ST

KEY WEST, FL 33040

TITLE: EXISTING

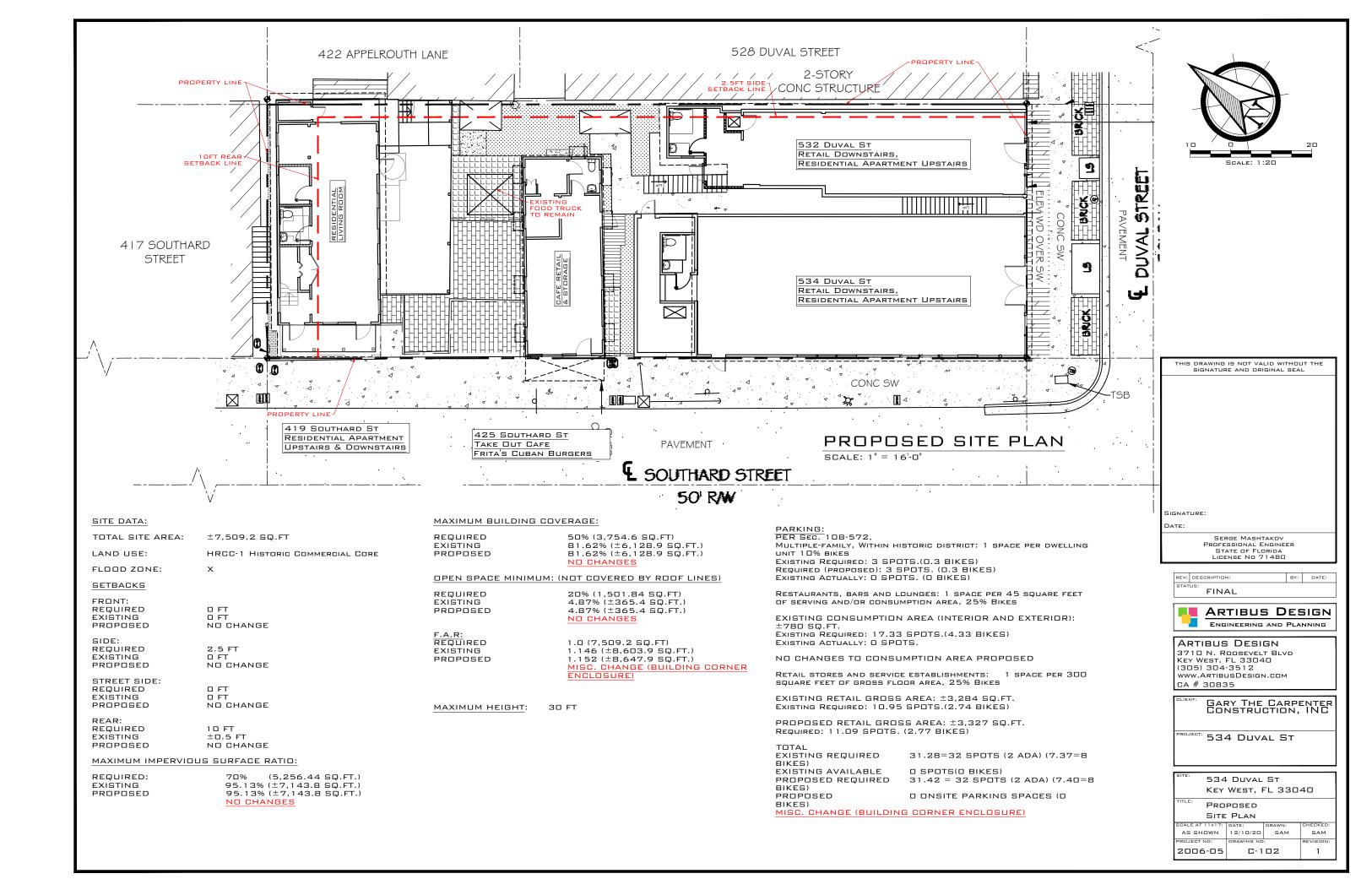
SITE PLAN

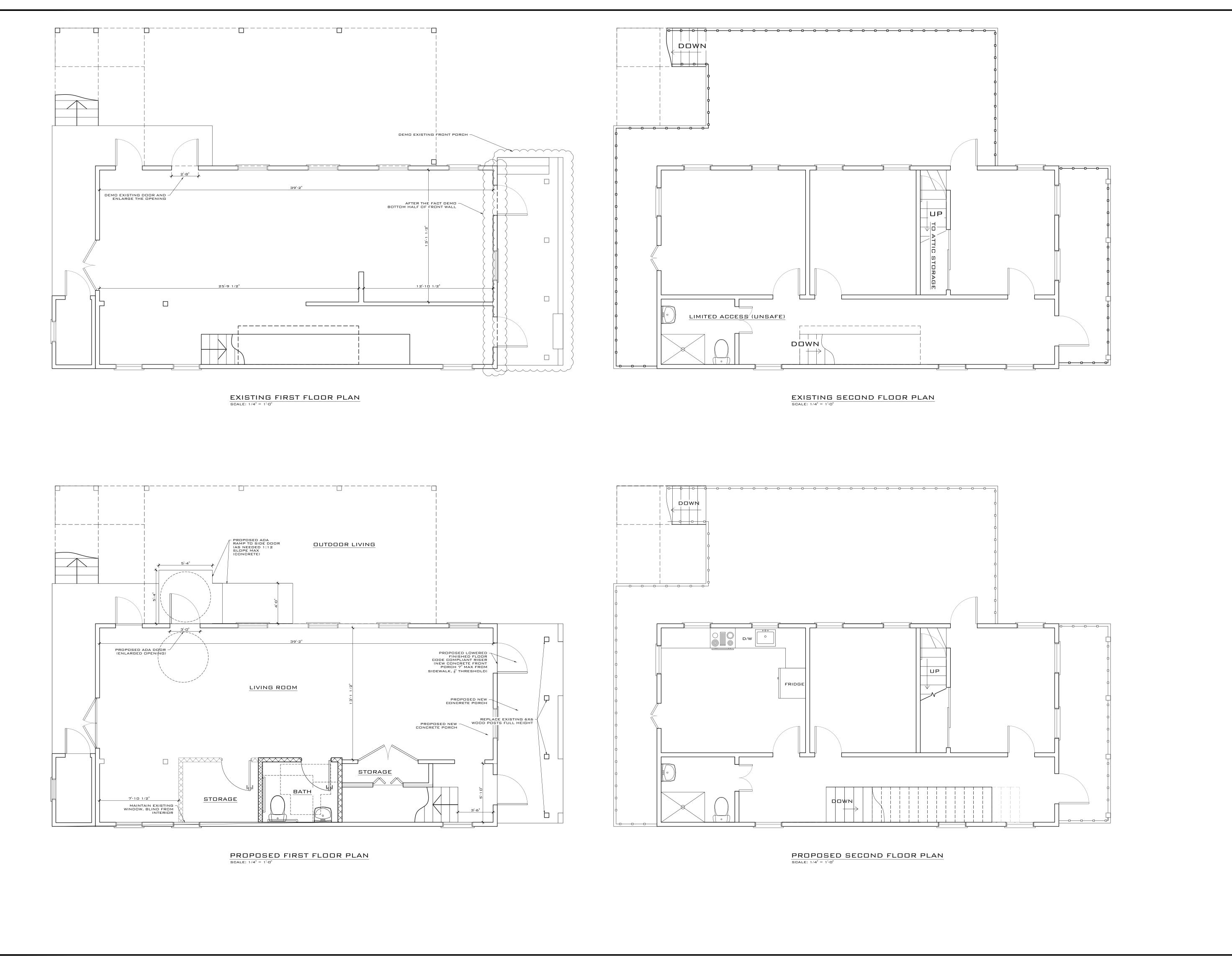
SCALE AT 11x17: DATE: DRAWN: CHECKED

AS SHOWN 11/21/20 SAM SAM

PROJECT NO: DRAWNING NO: REVISION

2006-05 C-101 1





SIGNATURE:

DATE:

SERGE MASHTAKOV
PROFESSIONAL ENGINEER
STATE OF FLORIDA
LICENSE NO 71 480

REV. DESCRIPTION:
STATUS:
FINAL

ARTIBUS DESIGN
STATUS:
FINAL

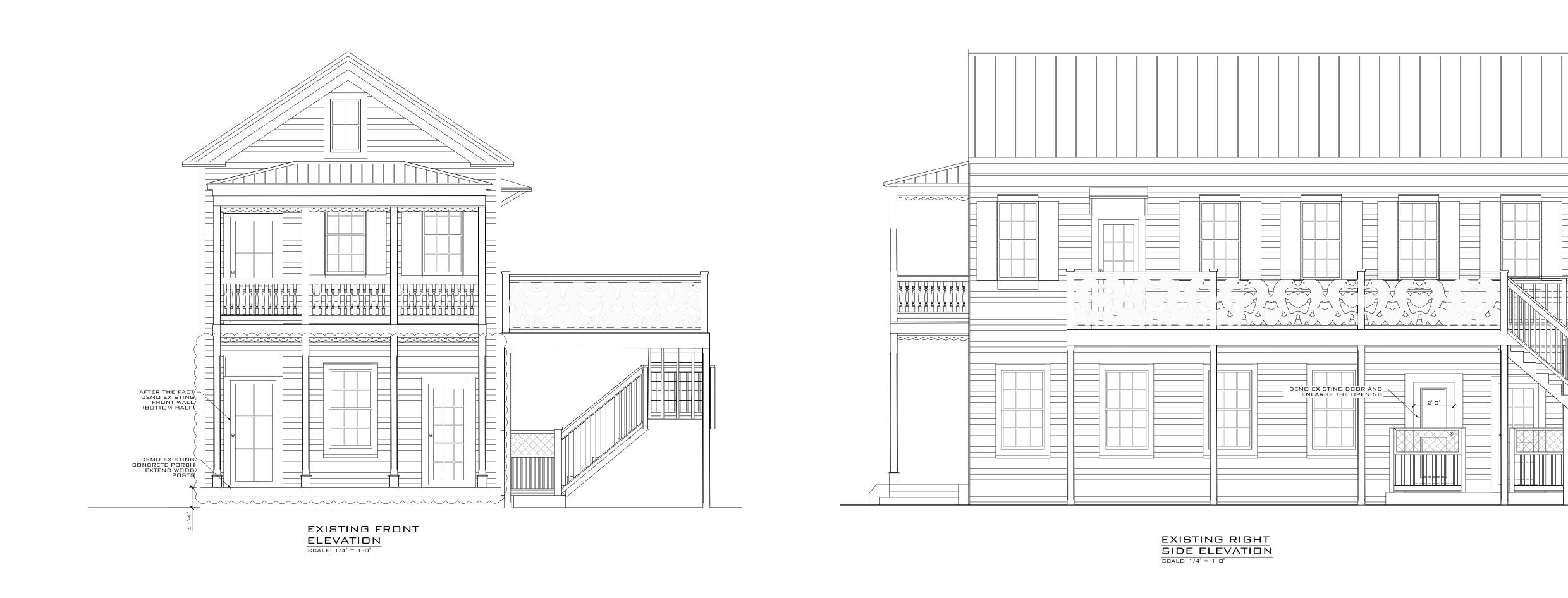
ARTIBUS DESIGN
3710 N. RODSEVELT BLVD
KEY WEST, FL 33040
(305) 304-3512
WWW.ARTIBUSDESIGN.COM
CA # 30835

CLIENT:
GARY THE CARPENTER
CONSTRUCTION, INC

PROJECT: 419 SOUTHARD ST
KEY WEST, FL 33040

TITLE:
EXISTING&PROPOSED
FLORE PLANS

BCALE AT 11x17:
DATE:
DRAWNING NO:
REVISION:
2006-05 A-301 REVISION:
2006-05 A-301 REVISION:





SIGNATURE:

DATE:

SERGE MASHTAKOV
PROFESSIONAL ENGINEER
STATE OF FLORIDA
LICENSE NO 71480

REV: DESCRIPTION:
STATUS:
FINAL

ARTIBUS DESIGN
ENGINEERING AND PLANNING

ARTIBUS DESIGN
(305) 304-3512
WWW.ARTIBUSDESIGN.COM
CA # 30835

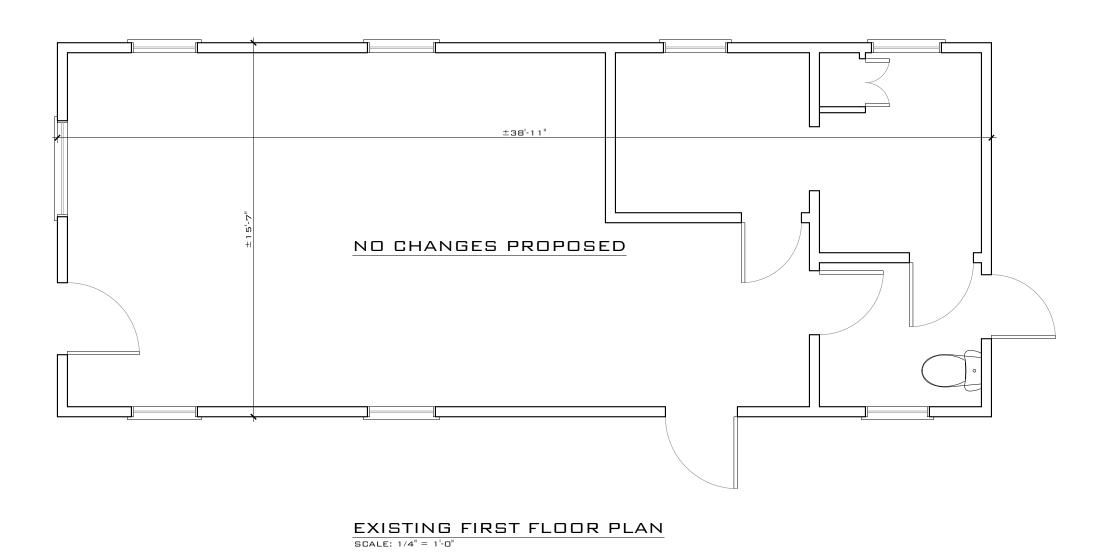
CLIENT: GARY THE CARPENTER
CONSTRUCTION, INC

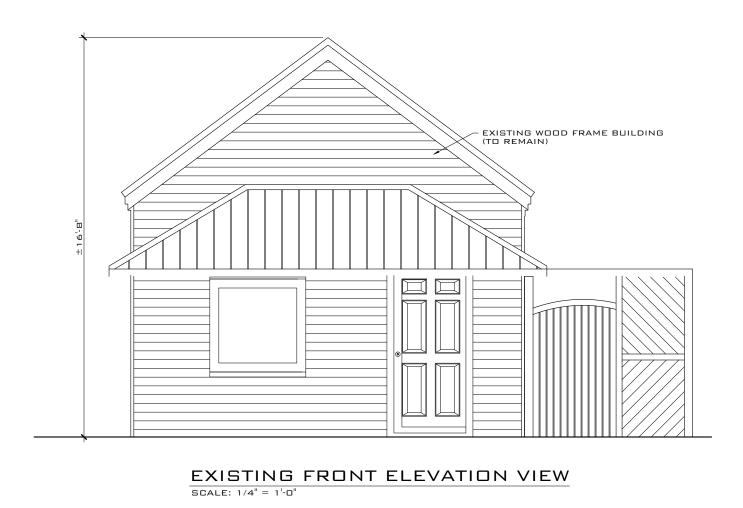
** 419 SOUTHARD ST

419 SOUTHARD ST KEY WEST, FL 33040 EXISTING & PROPOSED

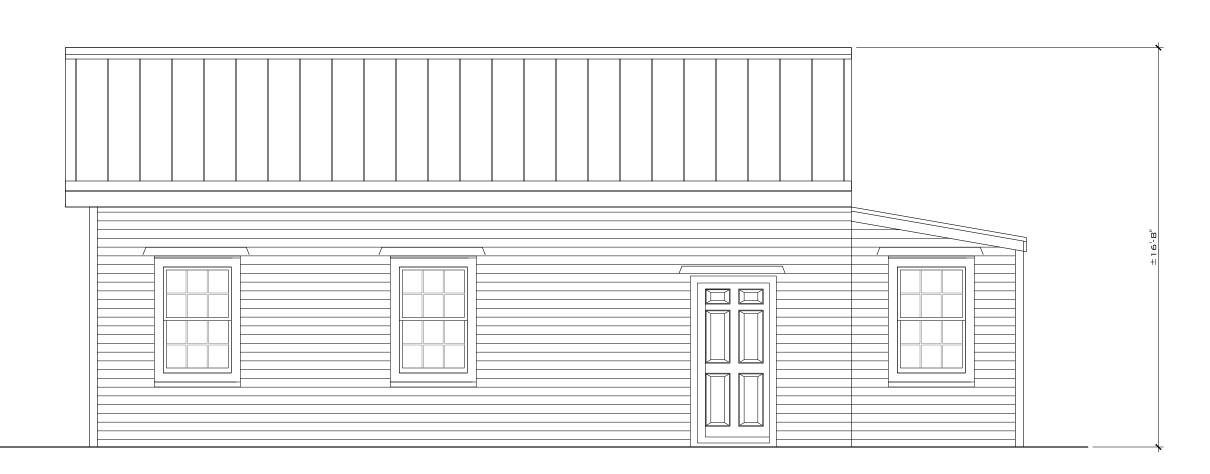
ELEVATIONS

2006-05 A-302






NO CHANGES PROPOSED

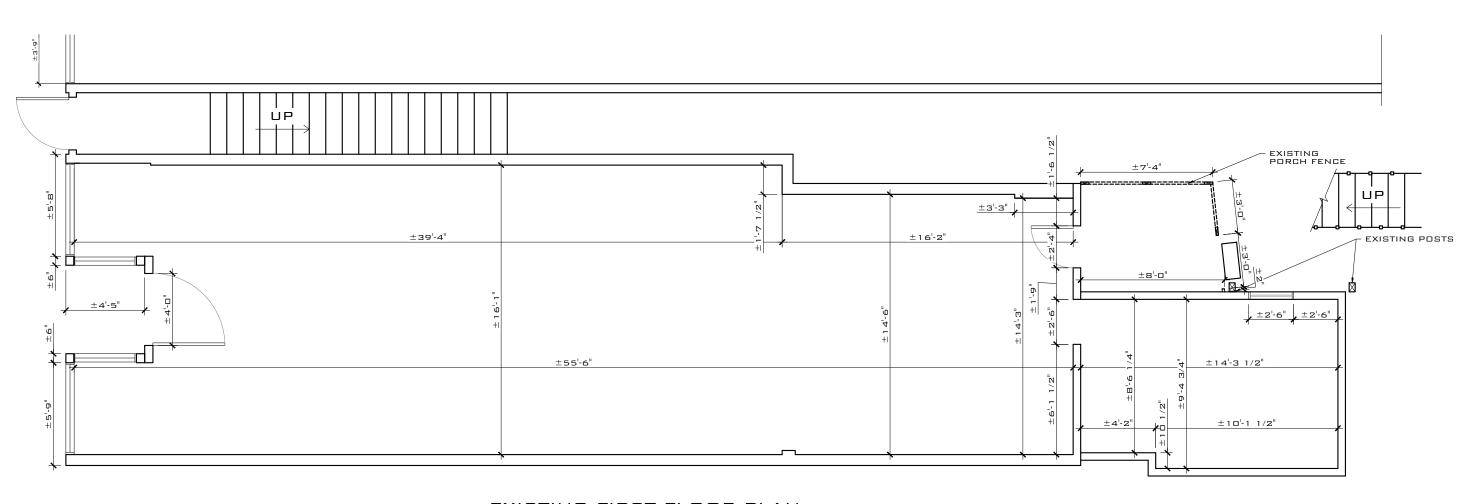


EXISTING RIGHT ELEVATION VIEW

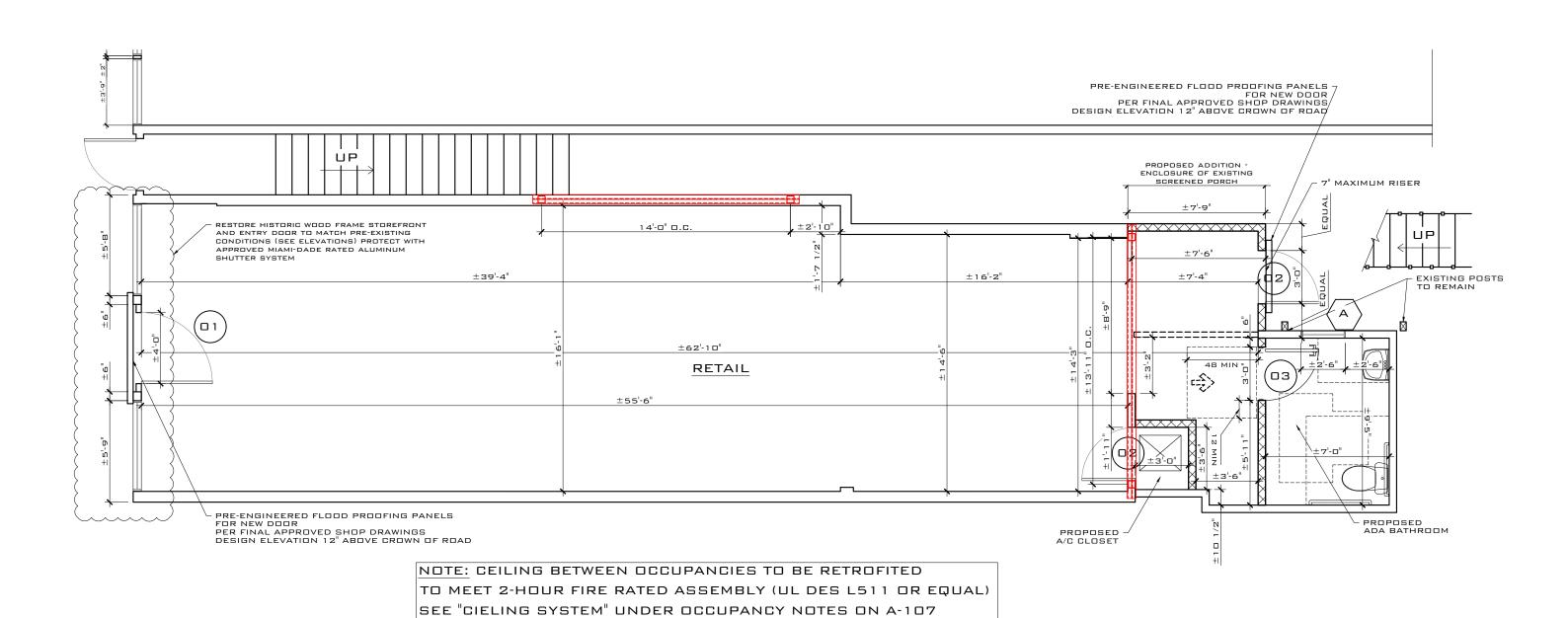
SCALE: 1/4" = 1'-0"

NO CHANGES PROPOSED



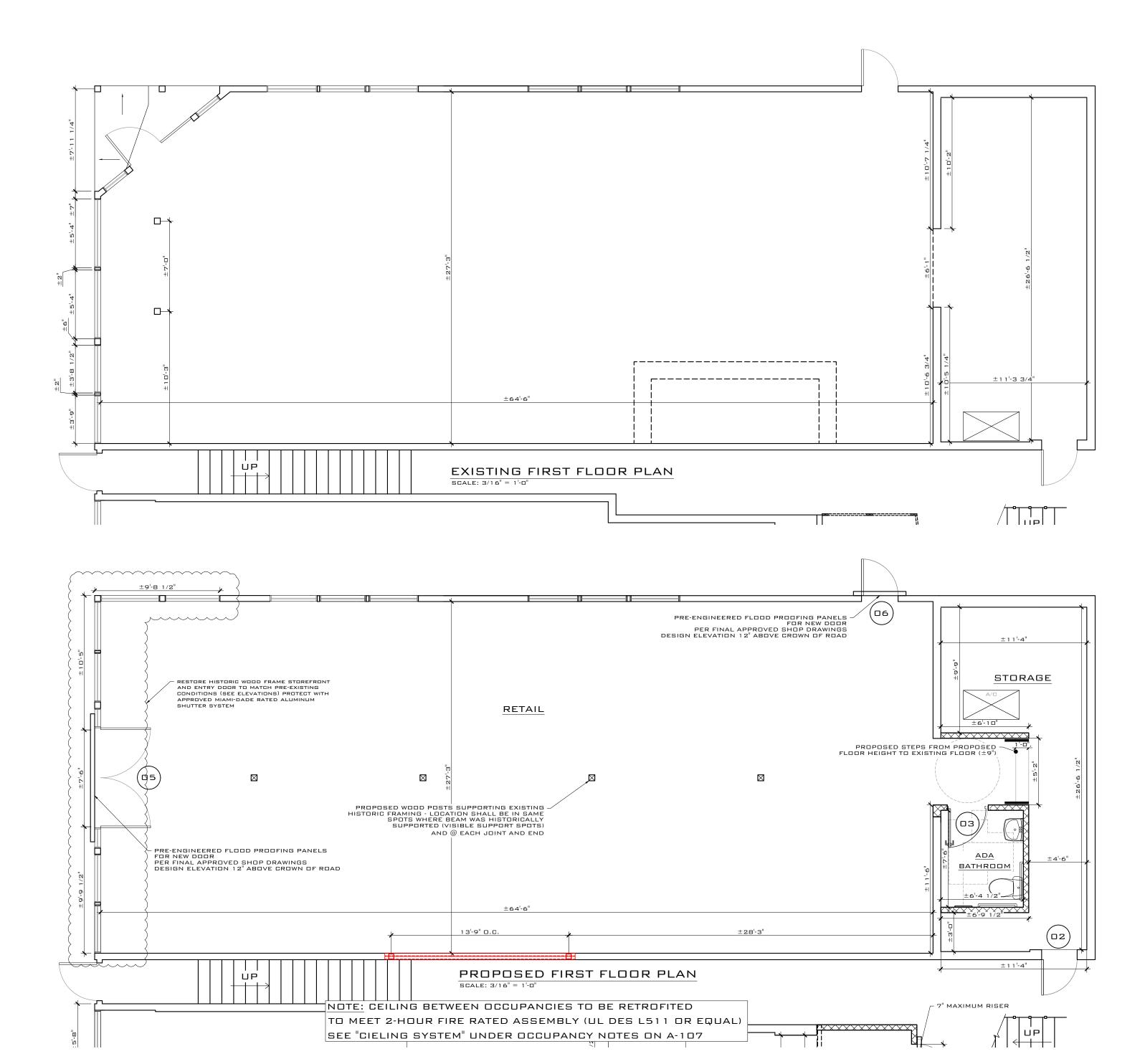


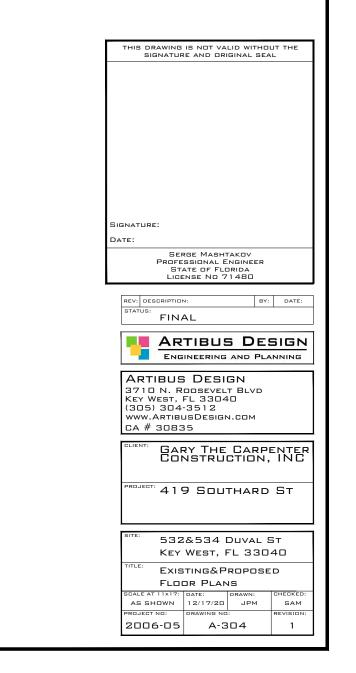
EXISTING FIRST FLOOR PLAN
SCALE: 3/16" = 1'-0"



PROPOSED FIRST FLOOR PLAN

SCALE: 3/16" = 1'-0"









THIS DRAWING IS NOT VALID WITHOUT THE SIGNATURE AND ORIGINAL SEAL

ARTIBUS DESIGN
ENGINEERING AND PLANNING

GARY THE CARPENTER CONSTRUCTION, INC

^{CT:} 419 SOUTHARD ST

532&534 DUVAL ST KEY WEST, FL 33040 EXISTING & PROPOSED


ELEVATIONS


SCALE AT 11x17: DATE: DRAWN: DHECKED:
AS SHOWN 12/17/20 JPM SAM

PROJECT NO: DRAWING NO: REVISION:

2006-05 A-305

ARTIBUS DESIGN
3710 N. RODSEVELT BLVD
KEY WEST, FL 33040
(305) 304-3512
www.ARTIBUSDESIGN.COM
CA # 30835





The Historic Architectural Review Commission will hold a public meeting at 5:00 p.m., January 26, 2021 at City Hall. 1300 White Street, Key West, Florida. In order to view the live feed of the meeting, you can tune in to Comcast channel 77, AT&T Uverse channel 99, or type this link into your browser: http://keywestcity.granicus.com/MediaPlayer.php?publish_id=1&embed=1 If you wish to participate virtually, please contact HARC staff at 305-809-3975. The purpose of the hearing will be to consider a request for:

STABILIZATION OF STRUCTURES, RESTORATION OF FACADES (419 SOUTHARD AND 532-534 DUVAL STREETS). RAISE FRONT PORCH 8 INCHES ABOVE SIDEWALK, ENLARGE SIDE DOOR FOR ADA ACCESS (419 SOUTHARD). AFTER-THE-FACT DEMOLITION OF FIRST FLOOR FACADES. REMOVAL OF CONCRETE FRONT PORCH SLAB OF 419 SOUTHARD STREET.

#419-425 SOUTHARD STREET AND 532-534 DUVAL STREET

Applicant – Gary the Carpenter Application #H2020-0041

If you wish to see the application or have any questions, you may visit the Planning Department during regular office hours at 1300 White Street, call 305-809-3973 or visit our website at www.cityofkeywest-fl.gov.

THIS NOTICE CAN NOT BE REMOVED FROM THE SITE UNTIL HARC FINAL DETERMINATION

ADA ASSISTANCE: It is the policy of the City of Key West to comply with all requirements of the Americans with Disabilities Act (ADA). Please call the TTY number at 800-955-8771 or 800-955-8770 (Voice) or the ADA Coordinator at 305-809-3811 at least five business days in advance for sign language interpreters, assistive listening devices, or materials in accessible format.

HARC POSTING AFFIDAVIT

	RE ME, the undersigned authority, personally appeared, who, first being duly sworn, on oath,, who are true and correct to the best of
depos his/he	se and says that the following statements are true and correct to the best of er knowledge and belief:
1.	That a legal notice for Public Notice of Hearing of the Historic Architectural Review Commission (HARC) was placed on the following address: 532 Dov4 on the
	20 day of
	This legal notice(s) contained an area of at least 8.5"x11".
	The property was posted to notice a public hearing before the Key West Historic Architectural Review Commission to be held on
	The legal notice(s) is/are clearly visible from the public street adjacent to the property.
	The Certificate of Appropriateness number for this legal notice is 42006-6641.
2.	A photograph of that legal notice posted in the property is attached hereto.
	Signed Name of Affiant:
	Address: Sousime ner City: Kaywest State, Zip: FL 33040
The	forgoing instrument was acknowledged before me on this day of, 20
pers	Print name of Affiant) Gary Bure Laced who is onally known to me or has produced as tification and who did take an oath.
Sign	Name: Name: Notary Public - State of Florida (seal) My Commission Expires: RAYMOND L. LOVELL MY COMMISSION # GG 985860 EXPIRES: May 15, 2024 Bonded Thru Notary Public Underwriters


532 Doval



HARC POSTING AFFIDAVIT

STATE OF FLORIDA: COUNTY OF MONROE:
BEFORE ME, the undersigned authority, personally appeared, who, first being duly sworn, on oath, depose and says that the following statements are true and correct to the best of his/her knowledge and belief:
1. That a legal notice for Public Notice of Hearing of the Historic Architectural Review Commission (HARC) was placed on the following address: on the
20 day of, 2021.
This legal notice(s) contained an area of at least 8.5"x11".
The property was posted to notice a public hearing before the Key West Historic Architectural Review Commission to be held on
The legal notice(s) is/are clearly visible from the public street adjacent to the property.
The Certificate of Appropriateness number for this legal notice is $\frac{112620-a041}{112620-a041}$
2. A photograph of that legal notice posted in the property is attached hereto.
Date: 1720121 Address: 4003 montes City: Key West State, Zip: Ft 33040
The forgoing instrument was acknowledged before me on this 20 day of 20 21. By (Print name of Affiant) Burch field who is personally known to me or has produced as identification and who did take an oath.
NOTARY PUBLIC Sign Name: Print Name: Notary Public - State of Florida (seal) My Commission Expires: RAYMOND L. LOVELL MY COMMISSION # GG 985860 EXPIRES: May 15, 2024 Bonded Thru Notary Public Underwriters


534 Deval



HARC POSTING AFFIDAVIT

STATE OF FLORIDA: COUNTY OF MONROE:
BEFORE ME, the undersigned authority, personally appeared, who, first being duly sworn, on oath, depose and says that the following statements are true and correct to the best of
his/her knowledge and belief:
1. That a legal notice for Public Notice of Hearing of the Historic Architectural Review Commission (HARC) was placed on the following address: On the
20day of
This legal notice(s) contained an area of at least 8.5"x11".
The property was posted to notice a public hearing before the Key West Historic Architectural Review Commission to be held on
The legal notice(s) is/are clearly visible from the public street adjacent to the property.
The Certificate of Appropriateness number for this legal notice is 12020-664.
2. A photograph of that legal notice posted in the property is attached hereto.
Date: 120 Al Address: 600 sumanter City: Key West State, Zip: 120 Al
The forgoing instrument was acknowledged before me on this
By (Print name of Affiant) Borchfield who is personally known to me or has produced as identification and who did take an oath.
Sign Name: Print Name: Notary Public - State of Florida (seal) My Commission Expires:
RAYMOND L. LOVELL MY COMMISSION # GG 985860 EXPIRES: May 15, 2024 Bonded Thru Notary Public Underwriters

419 Southard



PROPERTY APPRAISER INFORMATION



Disclaimer

The Monroe County Property Appraiser's office maintains data on property within the County solely for the purpose of fulfilling its responsibility to secure a just valuation for ad valorem tax purposes of all property within the County. The Monroe County Property Appraiser's office cannot guarantee its accuracy for any other purpose. Likewise, data provided regarding one tax year may not be applicable in prior or subsequent years. By requesting such data, you hereby understand and agree that the data is intended for ad valorem tax purposes only and should not be relied on for any other purpose.

By continuing into this site you assert that you have read and agree to the above statement.

Summary

00009760-000000 Parcel ID Account# 1010022 1010022 Property ID Millage Group 10KW

534 DUVAL St, KEY WEST Location

Address

KW PT LOT 1 SQR 51 OR155-435 OR170-103 OR408-110/11 OR2864-896 OR2882-Legal

Description 2079 OR3026-1515 (Note: Not to be used on legal documents.)

Neighborhood 32030

STORE COMBO (1200) **Property Class**

Subdivision

Sec/Twp/Rng 06/68/25 Affordable Nο

Housing



Owner

534 DUVAL STREET LLC 45 NW 21st St Miami FL 33127

Valuation

	2020	2019	2018	2017
+ Market Improvement Value	\$941,981	\$945,085	\$893,463	\$896,487
+ Market Misc Value	\$1,600	\$1,600	\$1,600	\$1,600
+ Market Land Value	\$2,173,500	\$1,725,000	\$1,668,750	\$1,401,750
= Just Market Value	\$3,117,081	\$2,671,685	\$2,563,813	\$2,299,837
= Total Assessed Value	\$2,938,853	\$2,671,685	\$2,529,820	\$2,299,837
- School Exempt Value	\$0	\$0	\$0	\$0
= School Taxable Value	\$3,117,081	\$2,671,685	\$2,563,813	\$2,299,837

Land

Land Use	Number of Units	Unit Type	Frontage	Depth
(1200)	7.500.00	Square Foot	50	150

Commercial Buildings

Style APARTMENTS / 03C

Gross Sq Ft 8,006 Finished Sa Ft 6.850 Perimiter 0 Stories

Interior Walls

Exterior Walls AB AVE WOOD SIDING

Quality 500 ()

Roof Type Roof Material

Exterior Wall1 AB AVE WOOD SIDING

Exterior Wall2 Foundation Interior Finish **Ground Floor Area** Floor Cover **Full Bathrooms Half Bathrooms Heating Type**

Year Built 1913 Year Remodeled Effective Year Built 1992

Condition

Code	Description	Sketch Area	Finished Area	Perimeter
FLA	FLOOR LIV AREA	6,850	6,850	0
OUU	OP PR UNFIN UL	546	0	0
OPF	OP PRCH FIN LL	49	0	0
OUF	OP PRCH FIN UL	225	0	0
SBF	UTIL FIN BLK	336	0	0
TOTAL		8,006	6,850	0

M.F. - R3 / R3 Style Gross Sq Ft 3.623 Finished Sq Ft 1,600 Perimiter 0 Stories 2

Interior Walls WALL BD/WD WAL **Exterior Walls** ABOVE AVERAGE WOOD

Quality 500 () Roof Type Roof Material GABLE/HIP METAL

ABOVE AVERAGE WOOD Exterior Wall1

Exterior Wall2 WD CONC PADS Foundation Interior Finish WALL BD/WD WAL **Ground Floor Area**

Full Bathrooms 3

Floor Cover CONC S/B GRND

Half Bathrooms 0

NONE with 0% NONE **Heating Type**

Year Built 1913 Year Remodeled Effective Year Built 1980 Condition

Code	Description	Sketch Area	Finished Area	Perimeter
FAT	FINISHED ATTIC	800	0	0
FLA	FLOOR LIV AREA	1,600	1,600	0
OPU	OP PR UNFIN LL	480	0	0
OUU	OP PR UNFIN UL	495	0	0
OPF	OP PRCH FIN LL	108	0	0
OUF	OP PRCH FIN UL	108	0	0
SBF	UTIL FIN BLK	32	0	0
TOTAL		3,623	1,600	0

Style 1 STY STORE-D / 11D

Gross Sq Ft 600 Finished Sq Ft 600 Perimiter 0 Stories

Interior Walls AB AVE WOOD SIDING **Exterior Walls**

Quality

Roof Type

Roof Material

Exterior Wall1 AB AVE WOOD SIDING

Exterior Wall2 Foundation Interior Finish **Ground Floor Area** Floor Cover Full Bathrooms 1 Half Bathrooms 0 **Heating Type** Year Built 1941 Year Remodeled

Effective Year Built 1985

Condition

Code	Description	Sketch Area	Finished Area	Perimeter	
FLA	FLOOR LIV AREA	600	600	0	
TOTAL		600	600	0	

Yard Items

Description	Year Built	Roll Year	Quantity	Units	Grade
CH LINK FENCE	1979	1980	1	174 SF	1
FENCES	1993	1994	1	414 SF	2
BRICK PATIO	1980	2007	1	168 SF	2
BRICK PATIO	1980	2007	1	20 SF	2

Sales

Sale Date	Sale Price	Instrument	Instrument Number	Deed Book	Deed Page	Sale Qualification	Vacant or Improved
6/10/2020	\$5,100,000	Warranty Deed	2269155	3026	1515	03 - Qualified	Improved
2/1/1969	\$53,100	Conversion Code		408	110	Q - Qualified	Improved

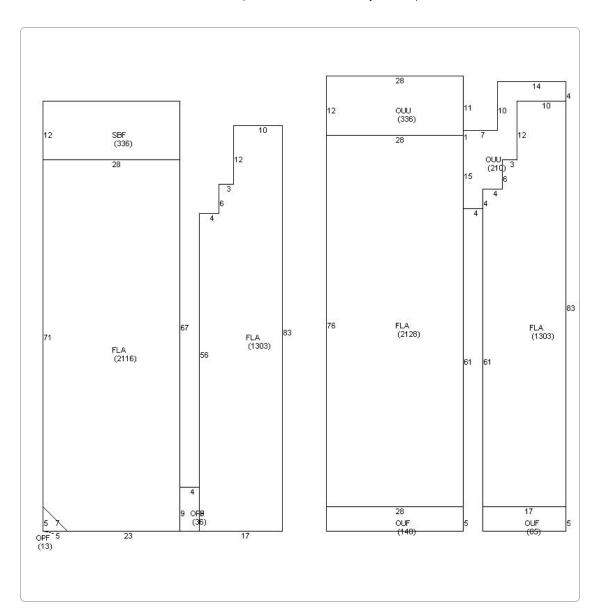
Permits

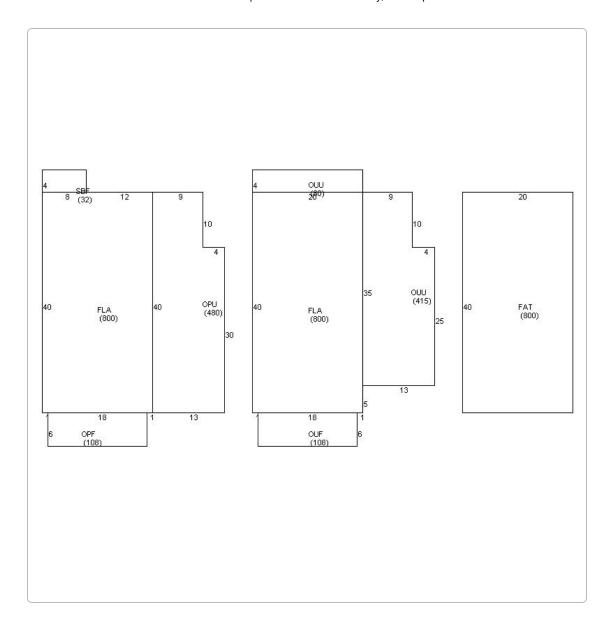
Number ≑	Date Issued	Date Completed	Amount	Permit Type ♦	Notes ≑
	7/10/2020		\$5,000	Commercial	ROUGH IN ONLY OF PLUMBING UNDER NEW FOUNDATION.
BLD2020- 1597	6/25/2020		\$2,000	Commercial	REMOVE INTERIOR ELEVATED FLOORING, WALL FINISHES & FRAMING
BLD2020- 1596	6/3/2020		\$2,100	Commercial	REMOVE INTERIOR ELEVATED WOOD FLOORING, WALL COVERING AND FRAMING.
BLD2020- 1598	6/3/2020		\$2,100	Commercial	REMOVE INTERIOR 1ST FLOOR, WALL FINISHES AND FRAMING.
BLD2018- 1285	1/3/2019	6/17/2019	\$6,000	Commercial	REPLACE ROTTEN DECKING/RAFTERS/POST PER ENGINEERING PLANS. N.O.C REQUIRED. HARD INSPECTION REQUIRED. GH
16- 00000428	4/14/2016	4/15/2017	\$3,000	Commercial	REMOVE EXISTING CHAIN LINK FENCE/GATE (6)' AT PROPERTY LINE. REPLACE WITH SHORT FENCE (42") W/OPENING. INSTALL 6' TALL TRI-FOLD GATE 10" SETBACK. ALL NEW WOOD TO HAVE WOOD PICKETS PAINTED WHITE. H16-01-0151.
14-2598	6/10/2014	5/13/2017	\$7,000	Commercial	REPLACE A TEON TON CIND INSTALL STAND A/H IS ONE YEAR OLD. INSTALL 4 DROP SUPPLY GRILLS W'DUCK WORK TO TWO ROOMS COND HAS EXISTING SLAB POWER.
14-1198	3/31/2014	5/13/2017	\$2,450	Commercial	SET FIXTURES: 1- TRIPLE COMPARTMENT SINK, 1-HAND SINK, 1 MOP SINK, 1 GREASE TRAP, 1 FLOOR SINK DRAIN.
13-1264	4/5/2013		\$11,830	Commercial	MAINTENANCE AND PAINT THE TWO V-CRIMP METAL PANEL ROOFS
13-1300	4/5/2013	6/29/2017	\$1,000	Commercial	REMOVE BROKEN GLASS STOREFRONT AND REPLACE WITH NEW
2012- 00000539	2/16/2012		\$10,000	Commercial	NSTALL NEW FENCES, 14'6" FRONT OF THE PROPERTY, 32 1/2 BACK, 26' BACK IN DRIVEWAY ALL WOOD, SAND SET PAVERS IN DRIVEWAY 280 S.F. NEW DOOR TO REPLACE EXISTING WINDOW, EXTERIOR TOUCH UP PAINT TO MATCH EXISTING
11-3510	9/22/2011		\$4,449	Commercial	REPLACE A 10-TON A/H ONLY INSIDE W/EXT POWER AND STAND. REPLACE A 6 FOOT AIR CURTAIN W/EXT POWER
11-3323	9/15/2011		\$4,750	Commercial	REMOVE EXISTING FRONT DOOR, INSTALL 2-2' X 6'8" FULL LIGHT DOORS. EXTEND SIDE WINDOWS TO LOUVERED KNEE WALL.
08-0157	1/24/2008		\$4,400	Commercial	INSTALL SECURITY ALARM SYSTEM IN 2500 SF BUILDING
08-0012	1/23/2008	2/1/2008	\$900	Commercial	CROW MOLDING, TWO OFFICES
2007- 00004571	10/19/2007		\$5,000	Commercial	REMOVE EXIST'G DROP CEILING * REPLACE WITH 1 X 4 T&G CEILING
2007- 00004714	10/15/2007	5/28/2020	\$3,000	Commercial	150 SF WOOD SIDING AND CASING; LEVEL FIRST FLOOR.
06-2792	5/8/2006	8/15/2006	\$1,600	Commercial	INSTALL OUTLETS, WIRE.
06-2258	4/11/2006	7/26/2006	\$700	Commercial	INSTALL 3 COMPARTMENT SING & GREASE TRAP
06-0025	1/12/2006	7/26/2006	\$6,500	Commercial	REPLACE 10 TON WITH 25 TON
03-0338	2/7/2003	9/1/2004	\$150	Commercial	WALL SIGN
03-0283	2/3/2003	5/26/2020	\$275	Commercial	BUILD INSIDE WALL
03-0281	1/28/2003	3/29/2003	\$1,500	Commercial	PLUMBING
02-3341	12/12/2002	10/3/2003	\$35,000	Commercial	ELECTRIC
02-3265	12/3/2002	10/3/2003	\$5,000	Commercial	DEMO DUE TO FIRE
02/2961	11/5/2002	10/3/2003	\$1,000	Commercial	REPAIR ELECTRICAL
02/2958	10/31/2002	10/3/2003	\$975	Commercial	DEMO PERMIT FIRE
01-1995	5/21/2001	11/16/2001	\$3,359	Commercial	7 SQS V-CRIMP
99-2404	7/9/1999	11/3/1999	\$5,000	Commercial	REPLACE 10 TON AIR HANDLE
A95-0623	2/1/1995	8/1/1995	\$500	Commercial	ATTACHING WOOD SIGN

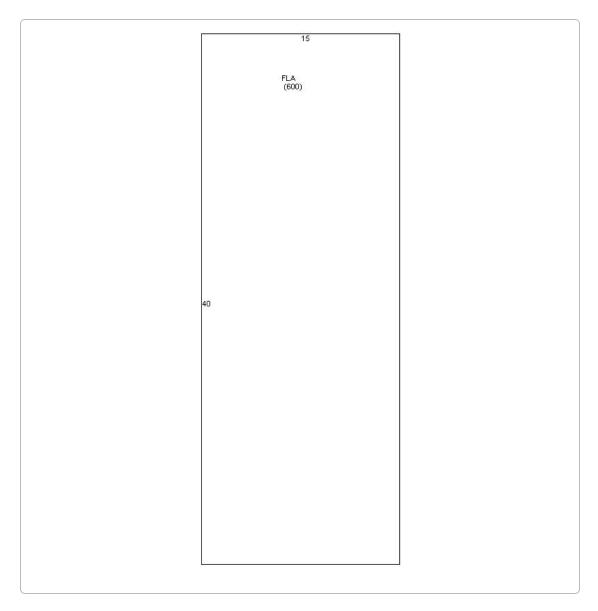
View Tax Info

View Taxes for this Parcel

Sketches (click to enlarge)







Photos



Map



TRIM Notice

2020 TRIM Notice (PDF)

2020 Notices Only

 $\textbf{No data available for the following modules:} \ \textbf{Buildings}, \ \textbf{Mobile Home Buildings}, \ \textbf{Exemptions}.$

The Monroe County Property Appraiser's office maintains data on property within the County solely for the purpose of fulfilling its responsibility to secure a just valuation for ad valorem tax purposes of all property within the County. The Monroe County Property Appraiser's office cannot guarantee its accuracy for any other purpose. Likewise, data provided regarding one tax year may not be applicable in prior or subsequent years. By requesting such data, you hereby understand and agree that the **User Privacy Policy**



GDPR Privacy Notice

Last Data Upload: 1/21/2021, 2:36:54 AM

Version 2.3.103