

Historic Architectural Review Commission Staff Report for Item 17

To: Chairman Bryan Green and Historic Architectural Review

Commission Members

From: Enid Torregrosa-Silva, MSHP

Historic Preservation Planner

Meeting Date: July 28, 2021

Applicant: Tom Gosline

Application Number: H2021-0038

Address: 617 Frances Street

Description of Work:

Separation, renovation, and elevation of two historic structures. Relocation of one historic structure. Replacement of all windows with impact units.

Site Facts:

The building under review is a two-story house listed as a contributing resource to the historic district. The structure in question has a rear one-story addition that is older than the principal house, which is depicted in the 1899 Sanborn Map in the same site but with a different orientation. The two-story frame building was built circa 1920. The front porch of the building was altered by the removal of wood posts and installation of concrete floor. The house still preserves historic windows. At the rear of the two-story house there is a one-story frame structure that shows for the first time in the 1892 Sanborn Map. The structure sits over uncut coral stones and it still have its original peg mortis and tenon. The structure has non-historic siding, non-historic jalousie windows and non-historic doors. The historic one-story structure has an addition that is not original to it nor it is historic. The site also has a rear detached non-historic ancillary building.

The project received variance approval from the Planning Board.

<u>Secretary of the Interior's Standards for Rehabilitation and Guidelines Cited</u> on Review:

- SOIS (pages 16-23), specifically Standards 2, 9 and 10.
- Windows (pages 29-30), specifically first paragraph and guidelines 1, 2, and 3.
- Entrances, Porches, and Doors (pages 32-33), specifically guidelines 5 and 7.
- Additions and Alterations (pages 37a-37k), specifically guidelines 1, 6, 19, 30, 32, and 33.
- Decks, Patios, Hot Tubs, Spas, Pools and Related Equipment (page 39a), specific first paragraph and guideline 3.
- Parking areas (page 43), specifically guidelines 1 and 5.

Staff Analysis:

The Certificate of Appropriateness under review proposes the separation of two historic buildings and the relocation of the oldest structure in the site to its original orientation. By reviewing the Sanborn Maps, and construction craftmanship of the existing buildings, it was discovered that the rear one-story structure indeed is older than the principal front house. For the main house the plans include the relocation of the house by pushing it to the south towards the minimum 5' side yard requirement and elevating it 1'-4" from its current 2' high footers. Front porch will be rehabilitated as a three bay with four wood columns, wood railings and floors. Although staff found the current historic windows in good shape the owners would like to replace all of them with impact wood units. The southwestern first floor window on the south elevation is proposed to be shorter and the first-floor window at the rear façade will be removed.

As the existing rear attached historic building will be removed and relocated the plan proposes the removal of all three windows in the façade, two of them located in their original fenestration, and the installation of double folding doors at the first floor and larger double windows on the second floor. A one-story open porch is proposed in the rear of the main house.

The plans include an elevated deck (3'-4" over grade) that will be located at the rear of the main house and will give access to the oldest building. The old building will be relocated at the back of the site, with the wider side facing the rear of the house. The building will have board and batten siding, wood impact windows and synthetic wood shingles as roofing finish. A small entry roof will be added for protection of the entry door. Wood shutters are proposed.

The plan also includes a pool with a water feature wall. As the deck will be elevated it will have wood railings in both sides. A one car paved driveway is also included in the plans.

Consistency with Cited Guidelines:

It is staff's opinion that the proposed plans conform with some of the cited guidelines. Staff finds the separation of the two buildings, elevation of both structures, rehabilitation of the front porch and oldest building, and pool in keeping with the regulations.

However, staff finds the removal of historic windows at the rear, replacement of all historic windows, and changes in size of historic fenestrations on the south elevation- westernmost first floor window on south elevation, and on the rear elevation to be inconsistent with guidelines for windows. Staff visited the house and did not found major deterioration on any of the historic windows. Historic windows are character defining features to a house and removing them to have new units is contrary to historic preservation principles. Staff also wants to state that there are in the market cedar shingles with fire retardant preservatives that meet current building codes and will be more appropriate than synthetic shingles for the old structure roof.

Staff also recommends the use of tire stripes with green cover instead of bricks to create less paved areas on the front yard.

APPLICATION

HARC MAJOR PROJECTS CERTIFICATE OF APPROPRIATENESS

\$400 NON-REFUNDABLE BASE APPLICATION FEE - OTHER FEES MAY BE APPLICABLE



City of Key West

1300 WHITE STREET KEY WEST, FLORIDA 33040

HARC COA #	REVISION #	INITIAL & DATE
FLOOD ZONE	ZONING DISTRICT	BLDG PERMIT #

A PR	E-APPLICATION MEETING WITH HARC STAF	SIS REQUIRED PRIOR TO SUBMITTAL
ADDRESS OF PROPOSED PROJECT:	617 Frances Street	
NAME ON DEED:	Trusts of Thomas J. Gosline & William F. Fritz	PHONE NUMBER 847-849-0013
OWNER'S MAILING ADDRESS:	595 Lincoln Avenue	EMAIL TJGosline@gmail.com
	Glencoe, IL 60022	
APPLICANT NAME:	Thomas J. Gosline & William F. Fritz	PHONE NUMBER 847-849-0013
APPLICANT'S ADDRESS:	595 Lincoln Avenue	EMAIL TJGosline@gmail.com
	Glencoe, IL 60022	
APPLICANT'S SIGNATURE:	Thomas J. Loslo Wijms Al.	DATE May 25, 2021
ANY PERSON THAT MAKES CHANG	GES TO AN APPROVED CERTIFICATE OFAPPROPRIA	TENESS MUST SUBMIT A NEW APPLICATION.
CONTEMPLATED BY THE APPLICANT AND THE EXCEEDING THE SCOPE OF THE DESCRIPTION WORK AND THE SUBMITTED PLANS, THE AFOR PROJECT INCLUDES: REPLACEMENT PROJECT INVOLVES A CONTRIBUTING	EDGES THAT THE SCOPE OF WORK AS DESCRIBED IN THE ACTIV. THE APPLICANT FURTHER STIPULATES THAT SHOULD NOF WORK, AS DESCRIBED HEREIN, AND IF THERE IS CONFIREMENTIONED DESCRIPTION OF WORK SHALL BE CONTROL OF WINDOWS X RELOCATION OF A STRUCTUSTRUCTURE: YES X NO INVOLVES ACT IS INDIVIDUALLY LISTED ON THE NATIONAL REG	D FURTHER ACTION BE TAKEN BY THE CITY FOR LICTING INFORMATION BETWEEN THE DESCRIPTION OF LING. RE X ELEVATION OF A STRUCTURE X HISTORIC STRUCTURE: YES X NO
DETAILED PROJECT DESCRI	PTION INCLUDING MATERIALS, HEIGHT, DIMENSION	S, SQUARE FOOTAGE, LOCATION, ETC.
separated by nearly 50 years were joined appears to have been owned and built by of their children following a devastating hu Matcovich who moved and reoriented Eliselevation of the 2 Historic Structures, and character, with the Wrecker's Cottage recknote: The required Variances have been MAIN BUILDING: The front 1920's Conch	a number of times already, not the least is that it's acture in an unhappy marriage. The older rear 1880's Wrecker a noted historical figure Nicholas Matcovich for his wife rricane at their farm on No Name Key. The front 1920's a's Cottage, opening the lot to the north at 615 Frances. They will also be separated and moved apart to enable eaiming its original west-facing orientation on the lot. granted by the Key West Planning Department & Board house interior is to be completely renovated, replacing	s Cottage with mortise & tenon construction, Elisa, who relocated to Key West in 1876 with some Conch House appears to have built by his son John This extensive project involves the renovation and each to regain its appropriate and distinct historic d. all systems - plumbing, electric, HVAC, flooring,
including siding, roofing, and porch floorin installation of new foundation piers raised	or will also be restored using existing materials where pg, posts and roofing. Some systems which are dilapidat to BFE +3", and installation of approved wood impact wing will be removed & salvaged for reinstallation following.	ed or unsafe will be replace entirely, including vindows. To maintain the structural integrity of the
DEMOLITION (PLEASE FILL OUT AND A	TTACH DEMOLITION APPENDIX):	
The contemporary replacement cemen	t & steel front porch to be removed and replaced with w	ood, per architectural renderings.

APPLICATIONS MUST BE SUBMITTED IN PERSON WITH HARD COPIES BY 3PM ON THE SCHEDULED DEADLINE PLEASE SEND AN ELECTRONIC COPY OF ALL DOCUMENTS TO HARC@CITYOFKEYWEST-FL.GOV

ACCESSORY STRUCTURE: The rear 1880's Wrecker's Cottage will be raised to BFE +3", returned to its original 25'x13' size, and restored on the lot to its original west-facing orientation per Sanborn Maps. The interior is to be completely renovated, replacing all systems - plumbing, electric, HVAC, flooring, insulation, frame strapping, etc. The exterior will be recreated using photos of a similar home built by the first owner Nicholas Matcovich, AS NO ORIGINAL EXTERIOR ELEMENTS SURVIVE. Proposed exterior is baton & board, roofing is shake shingle, board & baton shutters, and impact rated wood casement windows (see photo of Matcovich Cottage on No Name Key). Some historical frame construction details will be exposed/accessible as fire codes allow. ACCESSORY STRUCTURES - OTHER: A non-contributing shed will be demolished, and a non-contributing addition to the 1880's Cottage will be removed and demolished. PAVERS: **FENCES:** Natural Thermal Blue Stone Existing rear & side fencing to remain, front picket fence to be replaced with new 1" x 3" pressure treated white picket fence. **DECKS: PAINTING:** Siding: HC-144 Palladian Blue Trim: OC-64 White Natural Thermal Blue Stone Porch Ceiling: CW-585 Ewing Blue Shutters: HC-155 Newberryport Blue POOLS (INCLUDING EQUIPMENT): SITE (INCLUDING GRADING, FILL, TREES, ETC): See Site Plan, there is no Landscape Plan submission at this 24' x 14' pool between structures in back yard. time. All palm trees to be removed and replaced with native/ Equipment to be located along north side of house. approved trees, shrubs, etc ACCESSORY EQUIPMENT (GAS, A/C, VENTS, ETC.): OTHER: 2 ground mounted a/c compressors, pool filter, pool heater/chiller, dryer vent to rear 2nd floor, stove to vent below building.

OFFICIAL USE ONLY:		HARC COMMI	EXPIRES ON:	
MEETING DATE:	APPROVED	NOT APPROVED	DEFERRED FOR FUTURE CONS	INITIAL:
MEETING DATE:	ATTROVED _	NOTATIROVED		INITIAL:
MEETING DATE	APPROVED _	NOT APPROVED	DEFERRED FOR FUTURE CONS	
MEETING DATE:	APPROVED	NOT APPROVED	DEFERRED FOR FUTURE CONS	INITIAL: SIDERATION
REASONS OR CONDITIONS:				<u>'</u>
STAFF REVIEW COMMENTS:				
FIRST READING FOR DEMO:		SE	ECOND READING FOR DEMO:	
HARC STAFF SIGNATURE AND DA	ATE:	HA	ARC CHAIRPERSON SIGNATURE AND DATE:	

THIS APPLICATION MAY BE REVIEWED BY PLANNING DEPARTMENT STAFF.

HARC Certificate of Appropriateness: Demolition Appendix



HARC COA #	INITIAL & DATE
ZONING DISTRICT	BLDG PERMIT #

ADDRESS OF PROPOSED PROJECT:	617 Frances Street						
PROPERTY OWNER'S NAME:	Thomas J. Gosline & William F. Fritz						
APPLICANT NAME:	Thomas J. Gosline & William F. Fritz	2					
Appropriateness, I realize that this project final inspection is required under this apparate submitted for review.	t will require a Building Permit approval I lication. I also understand that any chan	PRIOR to proceeding with the work outlined above and that a ages to an approved Certificate of Appropriateness must be					
PROPERTY OWNER'S SIGNATURE	of Doslo Mismo Al.	Thomas J. Gosline & William F. Fritz DATE AND PRINT NAMI					
	DETAILED PROJECT DESCRIPTION	ON OF DEMOLITION					
Three items are proposed for de	emolition:						
	ructure (shed) to be demolished to historic 1880's Cottage to be demolished porch floor & steps and metal railings to be						
CRITERIA	FOR DEMOLITION OF CONTRIBUTIN	NG OR HISTORIC STRUCTURES:					
1	-	on request, the Historic Architectural Review Commission nment on each criterion that applies);					
(1) If the subject of the application is a cirrevocably compromised by extreme de		ure, then it should not be demolished unless its condition is he following criteria:					
(a) The existing condition	of the building or structure is irrevocable	y compromised by extreme deterioration.					
Non-Contributing Structu	res or Elements						
-							
(0) O	and the effect below						
(2) Or explain how the building or struct							
, ,	* * *	ethod of construction of aesthetic or historic significance in the ose components may lack individual distinction.					
None							

С	is provided in Section 102-218 of the Land Development Regulations and Chapter 14 of the Code of Ordinances.
	(b) Is not specifically associated with events that have made a significant contribution to local, state, or national history.
	None
	(c) Has no significant character, interest, or value as part fo the development, heritage, or cultural characteristics of the ci state or nation, and is not associated with the life of a person significant in the past.
	None
	(d) Is not the site of a historic event with significant effect upon society.
	None
	(e) Does not exemplify the cultural, political, economic, social, or historic heritage of the city.
	None
	(f) Does not portray the environment in an era of history characterized by a distinctive architectural style.
	None
	(g) If a part of or related to a square, park, or other distinctive area, nevertheless should not be developed or preserved according to a plan based on the area's historic, cultural, natural, or architectural motif.
	Not Applicable
	(h) Does not have a unique location or singular physical characteristic which represents an established and familiar visual feature of its paid barbard or of the city, and does not examplify the best remaining prohitectural type in a paid barbard.
	feature of its neighborhood or of the city, and does not exemplify the best remaining architectural type in a neighborhood.

Nothing in this application is intended to alter the authority of the Building Official to condemn for demolition dangerous buildings,

as provided in Section 102-218 of the Land Development Regulations and Chapter 14 of the Code of Ordinances.
None
(i) Has not yielded, and is not likely to yield, information important in history.
None
CRITERIA FOR DEMOLITION OF NON-CONTRIBUTING OR NON-HISTORIC STRUCTURES:
The following criteria will also be reviewed by the Historic Architectural Review Commission for proposed demolitions. The Commission shall not issue a Certificate of Appropriateness that would result in the following conditions (please review and comment on each criterion that applies);
(1) Removing buildings or structures that are important in defining the overall historic character of a district or neighborhood so that the character is diminished.
None
(2) Removing historic buildings or structures and thus destroying the historic relationship between buildings or structures and open space.
None
(3) Removing an historic building or structure in a complex; or removing a building facade; or removing a significant later addition that is important in defining the historic character of a site or the surrounding district or neighborhood.
- None
(4) Removing buildings or structures that would otherwise qualify as contributing.
None

Nothing in this application is intended to alter the authority of the Building Official to condemn for demolition dangerous buildings,

U.S. DEPARTMENT OF HOMELAND SECURITY Federal Emergency Management Agency National Flood Insurance Program

OMB No. 1660-0008 Expiration Date: November 30, 2022

ELEVATION CERTIFICATE Important: Follow the instructions on pages 1–9.

Copy all pages of this Elevation Certificate and all attachments for (1) community official, (2) insurance agent/company, and (3) building owner.

SECTION A - PROPERTY INFORMATION							FOR INSURANCE COMPANY US	
A1. Building Owner's Name THOMAS J. GOSLINE & WILLIAM F. FRITZ							Policy Numbe	r:
 A2. Building Street Address (including Apt., Unit, Suite, and/or Bldg. No.) or P.O. Route and Box No. 617 FRANCES STREET 							Company NAI	C Number:
City State KEY WEST Florida						ZIP Code 33040		
		nd Block Numbers, Ta 200) (KW PT LOT 4 S		Number, Le	gal Description	n, etc.)		
A4. Building Use	(e.g., Resider	itial, Non-Residential,	Addition	, Accessory,	etc.) RESI	DENTIAL		
A5. Latitude/Long	itude: Lat. 24	4.5586 N	Long8	31.7945 W	Horize	ontal Datu	m: NAD 192	27 × NAD 1983
A6. Attach at least	t 2 photograp	hs of the building if th	e Certific	ate is being	used to obtain	flood insu	rance.	
A7. Building Diag	ram Number	5						
A8. For a building	with a crawls	pace or enclosure(s):						
a) Square fo	otage of crawl	space or enclosure(s			N/A sq ft			
b) Number of	permanent flo	ood openings in the co	rawlspace	e or enclosur	e(s) within 1.0	foot above	e adjacent grad	e N/A
c) Total net a	rea of flood o	penings in A8.b		N/A sq i	n			
d) Engineere	d flood openir	ngs? Yes 🗵	No					
A9. For a building	with an attach	ned garage:						
		ned garage		N/A sa f	+			
							sequitin	
		ood openings in the a	ttached g			adjacent	grade N/A	
		penings in A9.b		N/A so	in in			
d) Engineere	d flood openin	gs? Yes X	No					
	SE	ECTION B - FLOOD	INSURA	NCE RATE	MAP (FIRM)	INFORM	ATION	
B1, NFIP Commu		Community Number		B2. County		in Ortin		B3. State
CITY OF KEY WE	The state of the s	20168		MONROE				Florida
B4. Map/Panel Number	B5. Suffix	B6. FIRM Index Date	Effe	RM Panel ective/ vised Date	B8. Flood Zone(s)	B9.	Base Flood Ele (Zone AO, use	vation(s) Base Flood Depth)
12087C1516	K	02-18-2005	02-18-	2005	X			
		Base Flood Elevation Community Dete				ered in Ite	em B9:	
B11. Indicate ele	vation datum	used for BFE in Item I	B9: ⊠ N	IGVD 1929	☐ NAVD 198	38 🗆 0	Other/Source:	
B12. Is the buildi	ng located in a	a Coastal Barrier Res	ources S	ystem (CBR	S) area or Othe	erwise Pro	tected Area (OF	PA)? ☐ Yes ☑ No
Designation		Г	No allega	П ОРА	, = = = = = = = = = = = = = = = = = = =			.,, [] .50 [] 110
	-		,					

ELEVATION CERTIFICATE

OMB No. 1660-0008 Expiration Date: November 30, 2022

IMPORTANT: In these spaces, copy the corresponding information from Section A.						FOR INSURANCE COMPANY USE		
617 FRANCES STREET						Number:		
City KEY WEST		State Florida	ZIP 0 3304		Compa	ny NAIC I	Number	
	SECTION C - BUIL	DING ELEVATION I	NFORMATI	ON (SURVEY R	EQUIRE	D)		
	ations are based on:	Construction Drawings		ing Under Constru	uction*	× Finis	ned Construction	
C2. Elevations – Complete Ite	Zones A1–A30, AE, AH, A (vms C2.a–h below according Itilized: BASIC	with BFE), VE, V1–V30 to the building diagram	V (with BF	E), AR, AR/A, AR I Item A7. In Puer	/AE, AR// to Rico of	A1–A30, Anly, enter	AR/AH, AR/AO. meters.	
	ation datum used for the elev	vations in items a) thro						
	for building elevations must t		ed for the BI	FE.				
a) Tag as ha	Hana Alasa dia akadian kanana	-					easurement used.	
	ttom floor (including baseme	nt, crawlspace, or end	losure floor)		9.3	X feet	meters	
	e next higher floor				19.0	× feet	meters	
	the lowest horizontal structu	iral member (V Zones	only)		N/A	feet	meters	
	garage (top of slab)			_	N/A	feet	meters	
e) Lowest el (Describe	evation of machinery or equitype of equipment and local	ipment servicing the bition in Comments)	uilding		7.1		meters meters	
f) Lowest a	djacent (finished) grade next	to building (LAG)			6.5	X feet	meters	
g) Highest a	g) Highest adjacent (finished) grade next to building (HAG)					X feet	meters	
h) Lowest ac structural	djacent grade at lowest eleva support	ation of deck or stairs,	including		6.5	★ feet	meters	
	SECTION D - SU	RVEYOR, ENGINEE	R, OR ARC	HITECT CERTIF	ICATIO	N		
I certify that the ir	s to be signed and sealed by formation on this Certificate a punishable by fine or impris	represents my best et	forts to interi	oret the data avail.	y law to o	certify elev derstand	vation information. that any false	
Were latitude and	longitude in Section A provi	ded by a licensed land	surveyor?	Yes □ No	T/O	Check her	e if attachments.	
Certifier's Name		License 1	Number		1	/		
J. LYNN O'FLYN	N	6298			\/	1		
Title					- X	1	0	
P.S.M.					/ `	P	lace V	
Company Name J. LYNN O'FLYN	N INC				1/-	1 3	40	
Address	N, INC.				- (1	C	
3430 DUCK AVE	NUE				-	1	rere	
City KEY WEST		State Florida		ZIP Code 33040		(d'		
Signature	—	Date 10-19-20	20	Telephone (305) 296-7422	Ext.			
Controll pages of	this Flavotion Cortificate and			110100			-d (0) building	
	this Elevation Certificate and			riciai, (2) insurance	agenvco	mpany, a	na (3) building owne	
	ding type of equipment and l	ocation, per C2(e), if a	pplicable)					
C2. e) - WATER	ILAIEN							
LONGITUDE & L	ATITUDE WERE DETERMI	NED BY USING GOO	GLE EARTH					

ELEVATION CERTIFICATE

OMB No. 1660-0008 Expiration Date: November 30, 2022

MPORTANT: In these spaces, copy the corresponding		FOR INSURAI	NCE COMPANY USE		
Building Street Address (including Apt., Unit, Suite, and/ 617 FRANCES STREET	x No.	Policy Number			
CTV LA FOR	tate lorida	ZIP Code 33040		Company NAI	C Number
SECTION E – BUILDING ELE	VATION INFO	RMATION (SURVE A (WITHOUT B	EY NOT	REQUIRED)	
or Zones AO and A (without BFE), complete Items E1- omplete Sections A, B,and C. For Items E1–E4, use na nter meters.	E5. If the Certif	icate is intended to	support a	LOMA or LOM nent used. In P	R-F request, uerto Rico only,
Provide elevation information for the following and the highest adjacent grade (HAG) and the lowest grade (HAG) and the lowe	check the appro djacent grade (L	priate boxes to sho .AG).	w whether	the elevation is	s above or below
 a) Top of bottom floor (including basement, crawlspace, or enclosure) is b) Top of bottom floor (including basement, 	_	feet	meters	s above o	r 🗌 below the HAG
crawlspace, or enclosure) is	-	[] feet	meters	above o	r 🔲 below the LAG
 For Building Diagrams 6–9 with permanent flood op the next higher floor (elevation C2.b in the diagrams) of the building is 	enings provided	_	8 and/or		
E3. Attached garage (top of slab) is		_		_	r below the HAG
Top of platform of machinery and/or equipment servicing the building is		[feet			r below the HAG
5. Zone AO only: If no flood depth number is available floodplain management ordinance? Yes	, is the top of th	e bottom floor elev	meters ated in acc	cordance with the	r ☐ below the HAG ne community's
The property owner or owner's authorized representative community-issued BFE) or Zone AO must sign here. The Property Owner or Owner's Authorized Representative's	e statements in	Sections A, B, and	E are corr	ect to the best	rema-issued or of my knowledge.
Address		City	Sta	ate	ZIP Code
Signature		Date	Te	lephone	
Comments					
				☐ Check	here if attachments

ELEVATION CERTIFICATE

OMB No. 1660-0008 Expiration Date: November 30, 2022

MPORTANT: In these spaces, copy the co	FOR INSURANCE COMPANY USE		
Building Street Address (including Apt., Unit, 617 FRANCES STREET	policy Number:		
City KEY WEST	State Florida	ZIP Code 33040	Company NAIC Number
SECT	TION G - COMMUNITY I	INFORMATION (OPTION	AL)
The local official who is authorized by law or Sections A, B, C (or E), and G of this Elevati used in Items G8–G10. In Puerto Rico only,	ordinance to administer to Certificate. Complete	the community's floodolair	n management ordinance can complete
The information in Section C was to engineer, or architect who is authorized data in the Comments area below.	rized by law to certify ele	ntation that has been sign vation information. (Indica	ned and sealed by a licensed surveyor, ate the source and date of the elevation
A community official completed Se or Zone AO.	ection E for a building loca	ated in Zone A (without a f	FEMA-issued or community-issued BFE)
33. The following information (Items G	4-G10) is provided for co	ommunity floodplain mana	agement purposes.
G4. Permit Number	G5. Date Permit Issu	ued	G6. Date Certificate of Compliance/Occupancy Issued
67. This permit has been issued for:	☐ New Construction ☐	Substantial Improvemen	nt
 Elevation of as-built lowest floor (included the building: 	ling basement)		feet meters Datum
69. BFE or (in Zone AO) depth of flooding		feet meters Datum	
G10. Community's design flood elevation:	_		feet meters Datum
ocal Official's Name		Title	
Community Name		Telephone	
Signature		Date	
Comments (including type of equipment and	location, per C2(e), if ap	plicable)	
			C Charle have 10 minutes
			☐ Check here if attachments

BUILDING PHOTOGRAPHS

See Instructions for Item A6.

OMB No. 1660-0008

Expiration Date: November 30, 2022

ELEVATION CERTIFICATE

IMPORTANT: In these spaces, of Building Street Address (including	FOR INSURANCE COMPANY USE Policy Number:		
617 FRANCES STREET			
City	Company NAIC Number		
KEY WEST	Florida	33040	

If using the Elevation Certificate to obtain NFIP flood insurance, affix at least 2 building photographs below according to the instructions for Item A6. Identify all photographs with date taken; "Front View" and "Rear View"; and, if required, "Right Side View" and "Left Side View." When applicable, photographs must show the foundation with representative examples of the flood openings or vents, as indicated in Section A8. If submitting more photographs than will fit on this page, use the Continuation Page.



Photo One

Photo One Caption

FRONT/SIDE VIEW & FOUNDATION

10-19-2020

Clear Photo One



Photo Two Caption

REAR/SIDE VIEW, FOUNDATION & WATER HEATER

10-19-2020

Clear Photo Two

BUILDING PHOTOGRAPHS

Continuation Page

OMB No. 1660-0008

Expiration Date: November 30, 2022

ELEVATION CERTIFICATE IMPORTANT: In these spaces, copy the corresponding information from Section A. FOR INSURANCE COMPANY USE Building Street Address (including Apt., Unit, Suite, and/or Bldg. No.) or P.O. Route and Box No. Policy Number: 617 FRANCES STREET Company NAIC Number ZIP Code State City 33040 Florida KEY WEST

If submitting more photographs than will fit on the preceding page, affix the additional photographs below. Identify all photographs with: date taken; "Front View" and "Rear View"; and, if required, "Right Side View" and "Left Side View." When applicable, photographs must show the foundation with representative examples of the flood openings or vents, as indicated in Section A8.



Photo Three

Photo Three Caption

SIDE VIEW

10-19-2020

Clear Photo Three

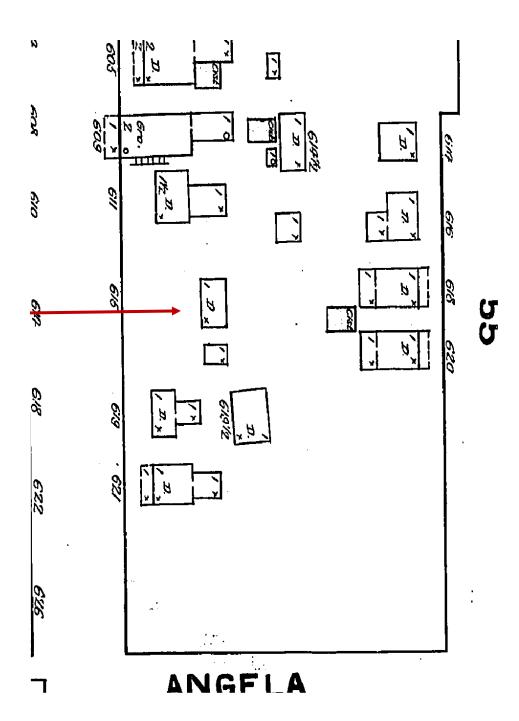


Photo Four Caption

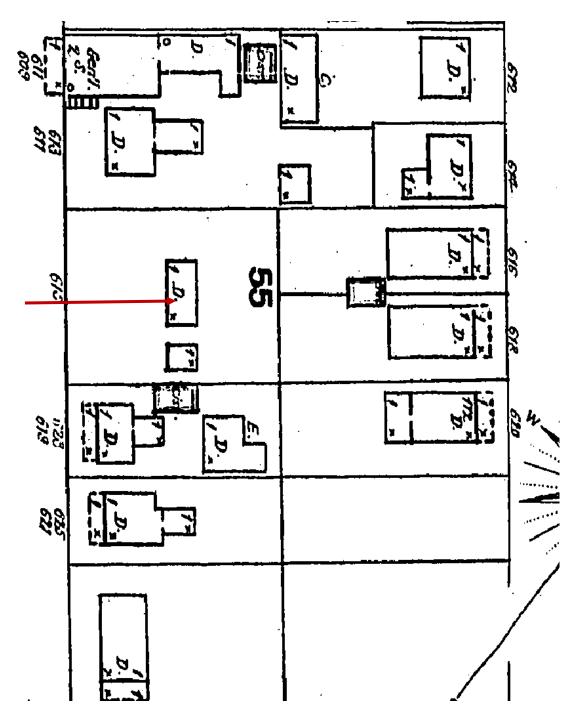
FRONT VIEW

10-19-2020

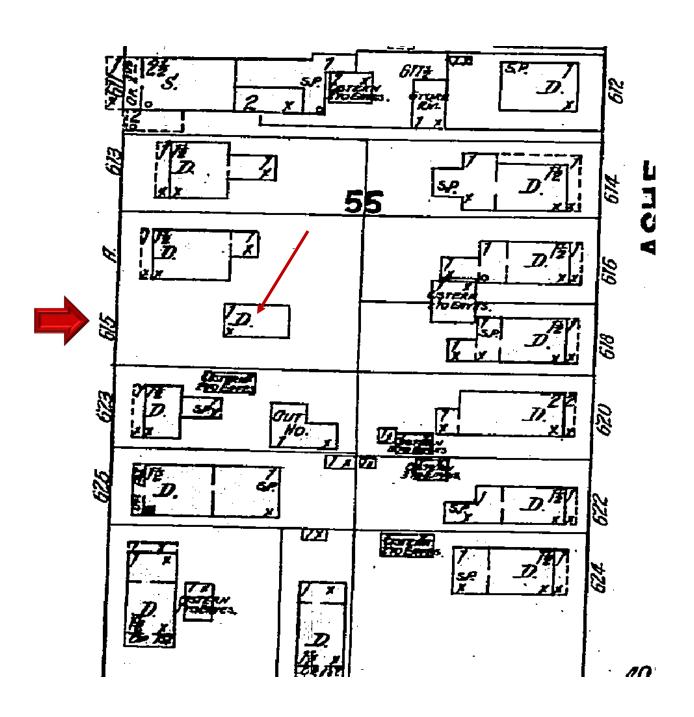
Clear Photo Four



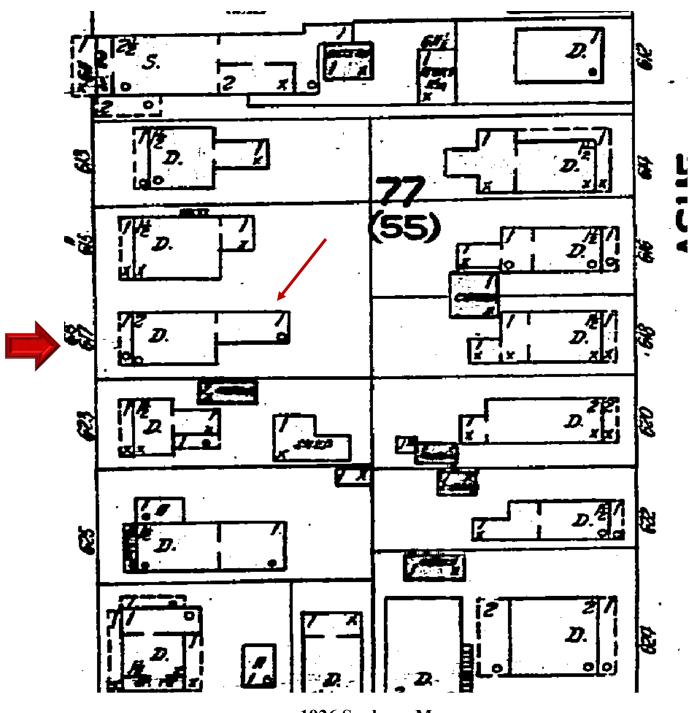
1892 Sanborn Map



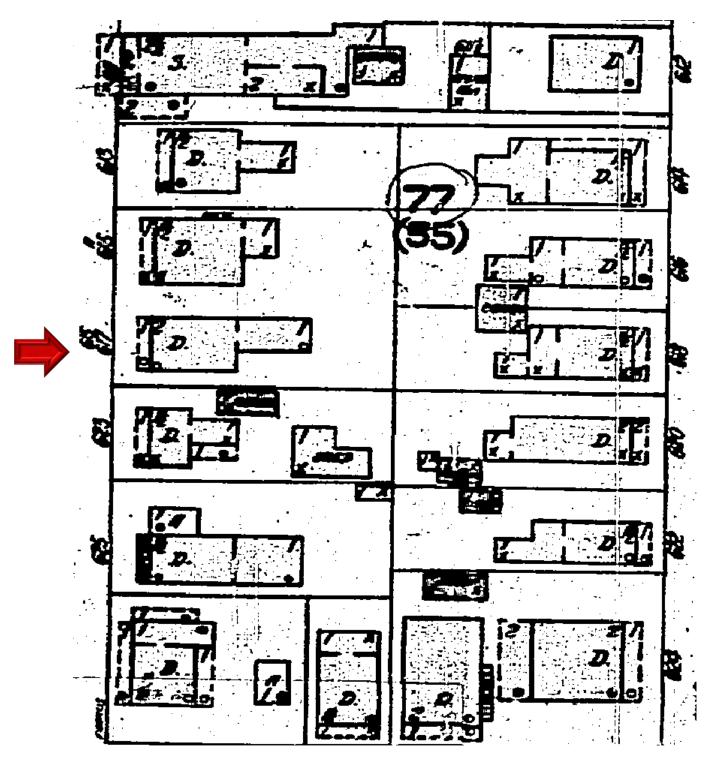
1899 Sanborn Map



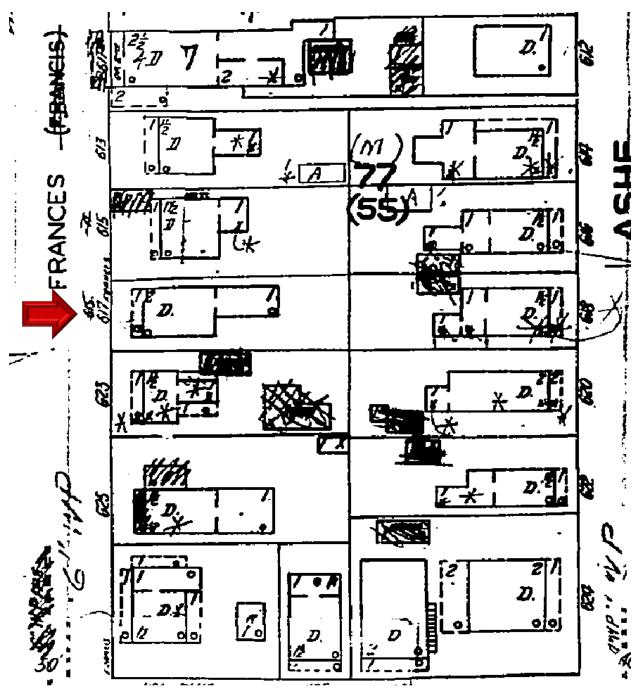
1912 Sanborn Map



1926 Sanborn Map



1948 Sanborn Map



1962 Sanborn Map

PROJECT PHOTOS



617 Frances Street circa 1965. Monroe County Library.







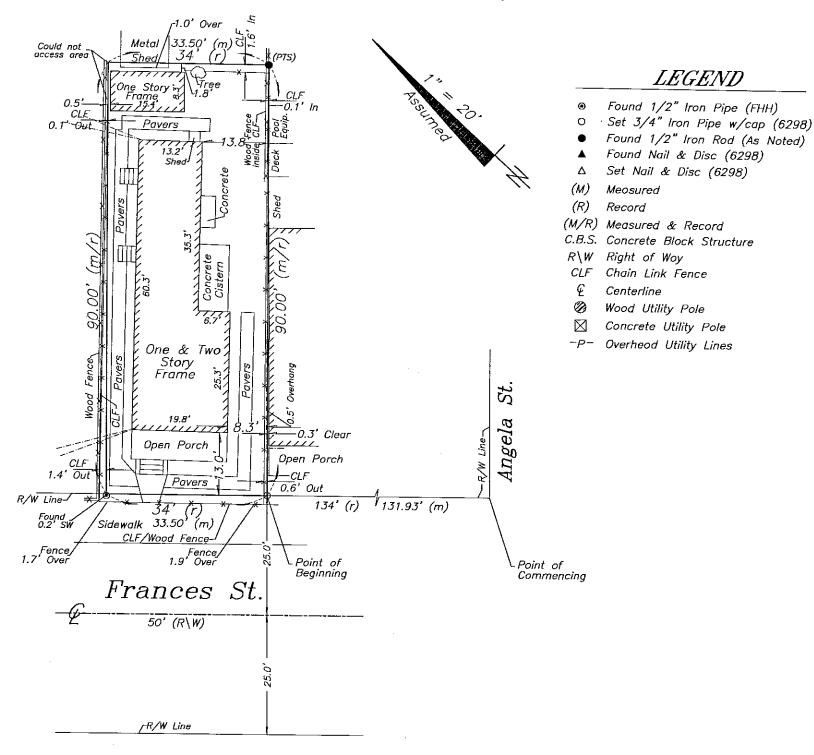








Boundary Survey Map of of part of Lot 4, Square 55, Island of Key West



NOTES.

- 1. The legal description shown hereon was furnished by the client or their agent.
- This survey does not determine or imply ownership.
 2. Underground foundations and utilities were not located.
- 3. All angles are 90° (Measured & Record) unless otherwise noted.
- 4. Street address: 617 Frances Street, Key West, FL.
- 5. This survey is not valid without the signature and the original raised seal of a Florida licensed surveyor and mapper.
- 6. Lands shown hereon were not abstracted for rights-of-way, easements, ownership, or other instruments of record.
- 7. North Arrow is assumed and based on the legal description.
- 8. Date of field work: October 18, 2020
- 9. Ownership of fences is undeterminable, unless otherwise noted.
- 10. Adjoiners are not furnished.

BOUNDARY SURVEY OF: Part of Lot 4, Square 55, but better known as part of Lot 4 according to a plan of the said Square 55, a diagram of which is recorded in Book "I", Pages 36-37, Monroe County Records. COMMENCING at a point distant from the corner of Frances and Angela Street, on the said France Street, One Hundred Thirty-four (134) feet; and running thence along Frances Street in a Northwesterly direction Thirty-four (34) feet; thence at right angles in a Northeasterly direction Ninety (90) feet; thence at right angles in a Southwesterly direction Ninety (90) feet, back to the Point of Beginning on Frances Street.

BOUNDARY SURVEY FOR: Thomas J. Gosline as Trustee of the Thomas J. Gosline 2012 Revocable Trust;
William F. Fritz as Trustee of the William F. Fritz 2012 Revocable Trust;
Spottswood, Spottswood, Spottswood & Sterling, PLLC; Chicago Title Insurance Company;

I HEREBY CERTIFY that this survey was made under my responsible charge and meets the Standard of Practice as set forth by the Florida Board of Professional Surveyors & Mappers in Chapter 5J-17, Florida Administrative Code, pursuant to Section 472.027, Florida Statutes.

J. LYNN O'FLYNN, INC.

J. Lynn O'Flynn, PSM Florida Reg. #6298 THIS SURVEY
IS NOT
ASSIGNABLE

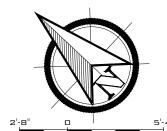


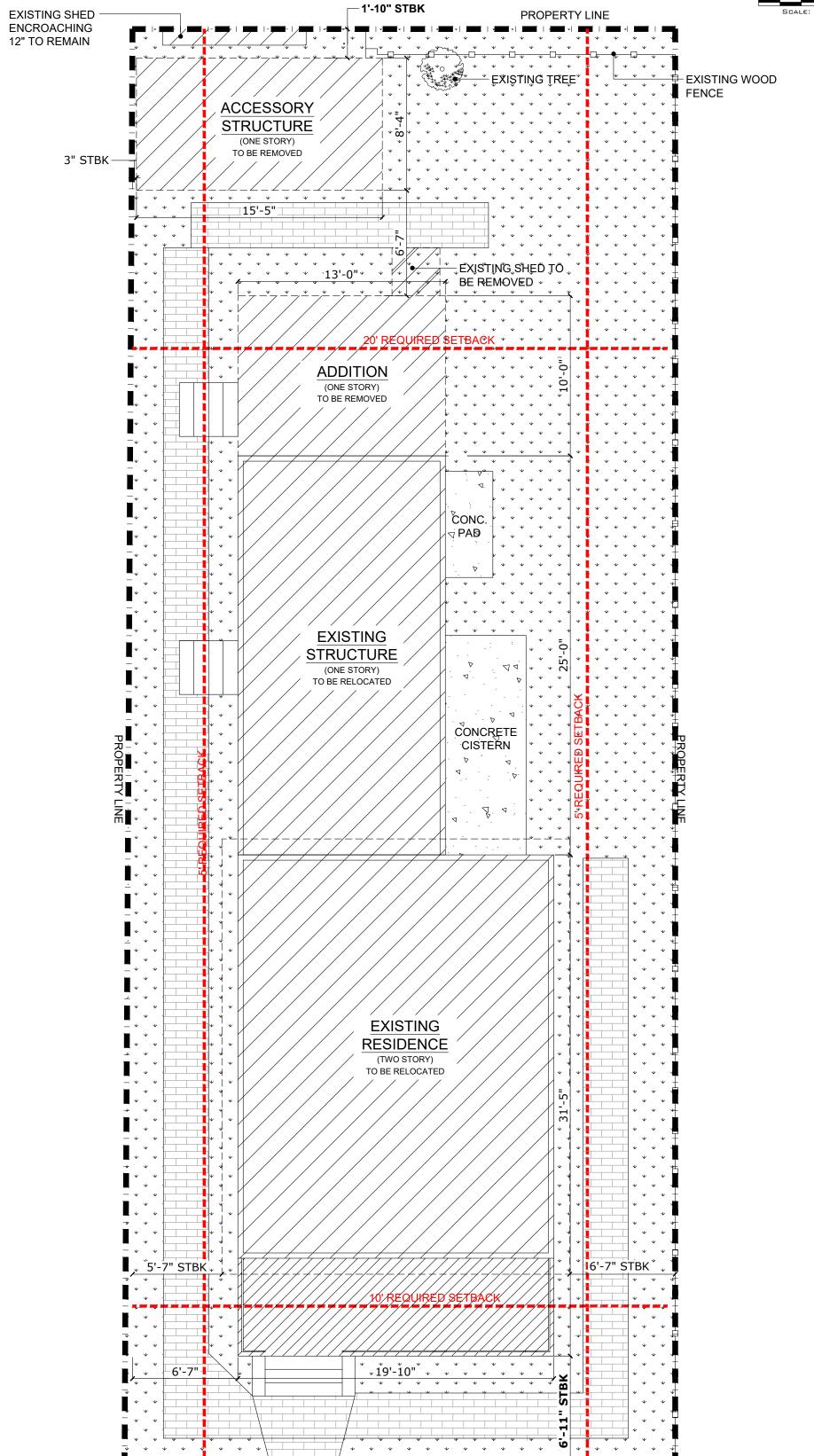
Professional Surveyor & Mapper PSM #8298

3430 Duck Ave., Key West, FL 33040 (305) 296-7422 FAX (305) 296-2244

October 20, 2020

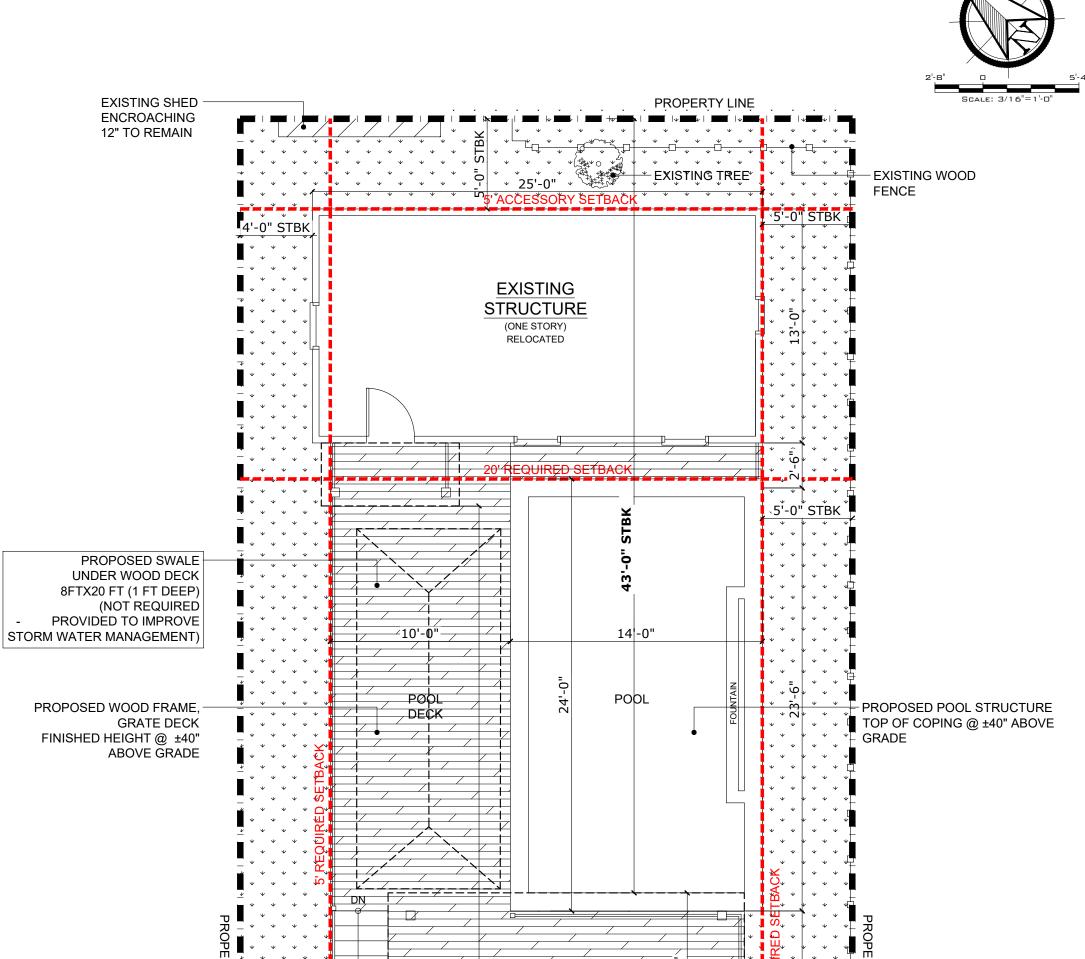
PROPOSED DESIGN











COVERED PORCH

EXISTING

RESIDENCE

RELOCATED

FRONT PORCH

5'-0" STBK

POOL

DUMP:

PROPOSED SITE PLAN SCALE: 3/16"=1'-0"

SITE DEVELOPMENT SUMMARY

C	DA	ТΛ.
· •	DA	$I \rightarrow I$

TOTAL SITE AREA: 3,060 SQ.FT LAND USE: HHDR FLOOD ZONE: ZONE X

SETBACKS

FRONT: REQUIRED 10'-0" **EXISTING** ±6'-11' PROPOSED ±6'-11"

SIDE: REQUIRED 5'-0" ±0'-3" (±5'-7") **EXISTING** ±7'-3" **PROPOSED**

REQUIRED 5'-0" **EXISTING** ±6'-7" PROPOSED ±5'-0"

REAR: 20'-0" REQUIRED **EXISTING** ±1'-10" PROPOSED ±43'-0"

MAXIMUM IMPERVIOUS SURFACE RATIO:

REQUIRED 60% (1,836 SQ.FT.) **EXISTING** 58.00% (±1,775 SQ.FT.) 48.93 (±1,497.5 SQ.FT.) PROPOSED **IMPROVEMENT**

±1,048 SQ.FT. BUILDINGS ±336 SQ.FT. POOL EQUIPMENT ±33 SQ.FT.

PERMEABLE PAVERS ±113 SQ.FT. @50%=± 56.5 SQ.FT. **EXISTING SHED** ±9 SQ.FT.(ENCROACHMENT)

CONC. PAD AND STAIRS ±15 SQ.FT.

± 1,497.5 SQ.FT.

MAXIMUM BUILDING COVERAGE:

REQUIRED 50% MAX. (±1,530 SQ.FT.) 39.38% (±1,205 SQ.FT.) **EXISTING**

59.28% (±1,814 SQ.FT. - INCLUDING 584 SQ.FT. FOR 40" PROPOSED

POOL DECK AND POOL) **VARIANCE REQUIRED**

MINIMUM OPEN SPACE:

REQUIRED 35% (±1,071.0 SQ.FT) 38.80% (± 1,170.0 SQ.FT.) **EXISTING** PROPOSED 35.35% (±1,082.0 SQ.FT.)

30 FT MAXIMUM HEIGHT: **EXISTING** 23'-9" 24'-9" PROPOSED

REAR SETBACK COVERAGE: < 30% (±204 SQ.FT.) ±680 SQ.FT. TOTAL AREA: RELOCATED BUILDING:

COVERED BY EXIS. SHED: TOTAL COVERAGE:

±9 SQ.FT. ±392 SQ.FT. (57.65%) **VARIANCE REQUIRED**

±383 SQ.FT.

ARTIBUS DESIGN ENGINEERING AND PLANNING

BY: DATE:

ARTIBUS DESIGN

REV: DESCRIPTION:

SETBACKS - ACCESSORY

10'-0"

68'-6"

5'-0"

5'-0"

4'-0"

5'-0"

5'-0"

FRONT:

SIDE:

SIDE:

REAR:

REQUIRED

PROPOSED

REQUIRED

PROPOSED

REQUIRED

PROPOSED

REQUIRED

PROPOSED

VARIANCE REQUIRED

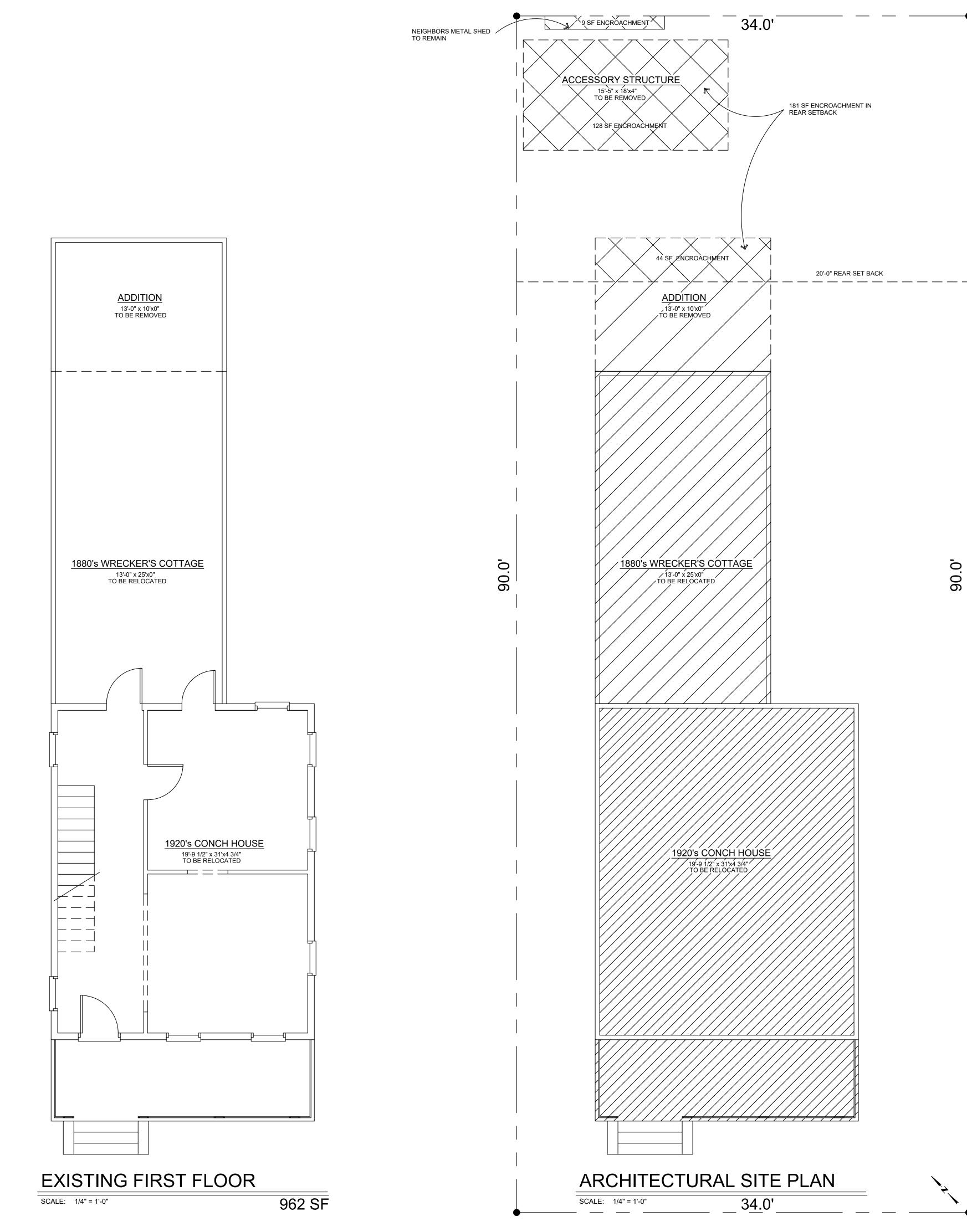
3710 N. ROOSEVELT BLVD KEY WEST, FL 33040 (305) 304-3512 WWW.ARTIBUSDESIGN.COM CA # 30835

THOMAS GOSLINE & WILLIAM FRITZ

617 FRANCES STREET

S DRAWING IS NOT VALID WITHOUT TH SIGNATURE AND ORIGINAL SEAL SERGE MASHTAKOV PROFESSIONAL ENGINEER STATE OF FLORIDA LICENSE NO 71480

617 FRANCES STREET KEY WEST, FL 33040					
SITE PLAN					
SCALE AT 11x17:	DATE:	DRAWN:	CHECKED:		
AS SHOWN	03/16/21	VF	SM		
PROJECT NO:	DRAWING NO:		REVISION:		
2103-09	C-101		1		




EXISTING SECOND FLOOR

501 SF SCALE: 1/4" = 1'-0"

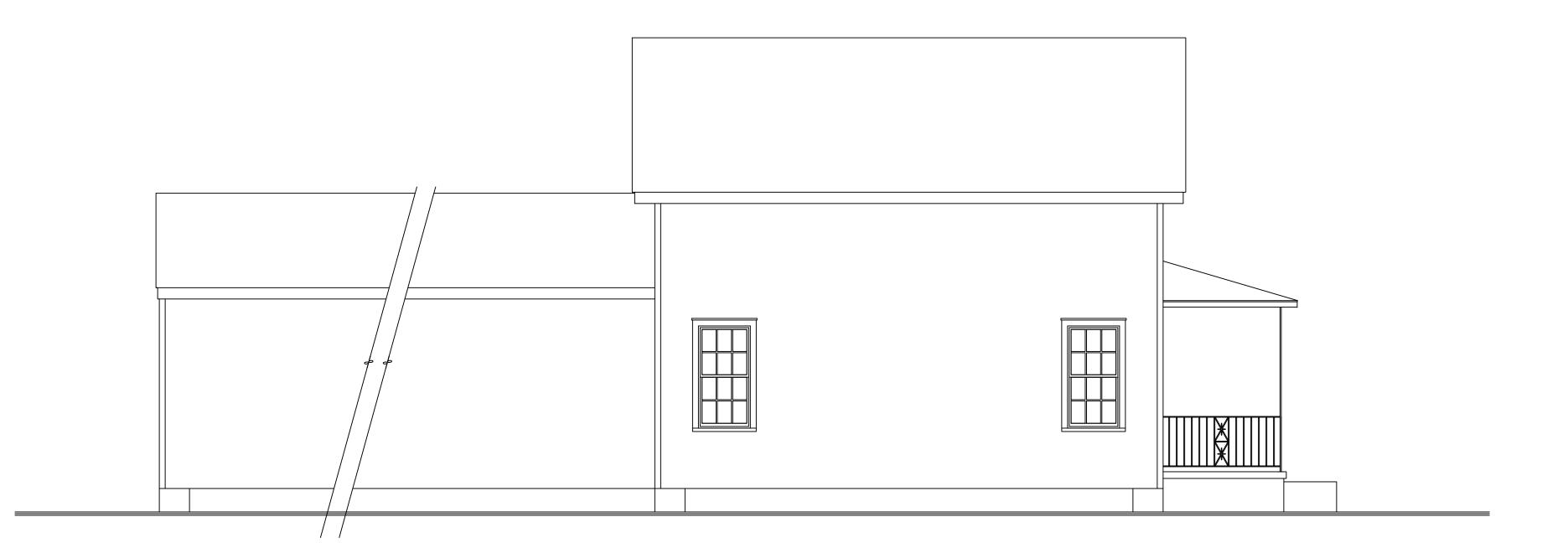
STEELE c t u

ROBERT
i t e
ak nashville





EXISTING SOUTH ELEVATION



EXISTING EAST ELEVATION



EXISTING NORTH ELEVATION

EXISTING WEST ELEVATION

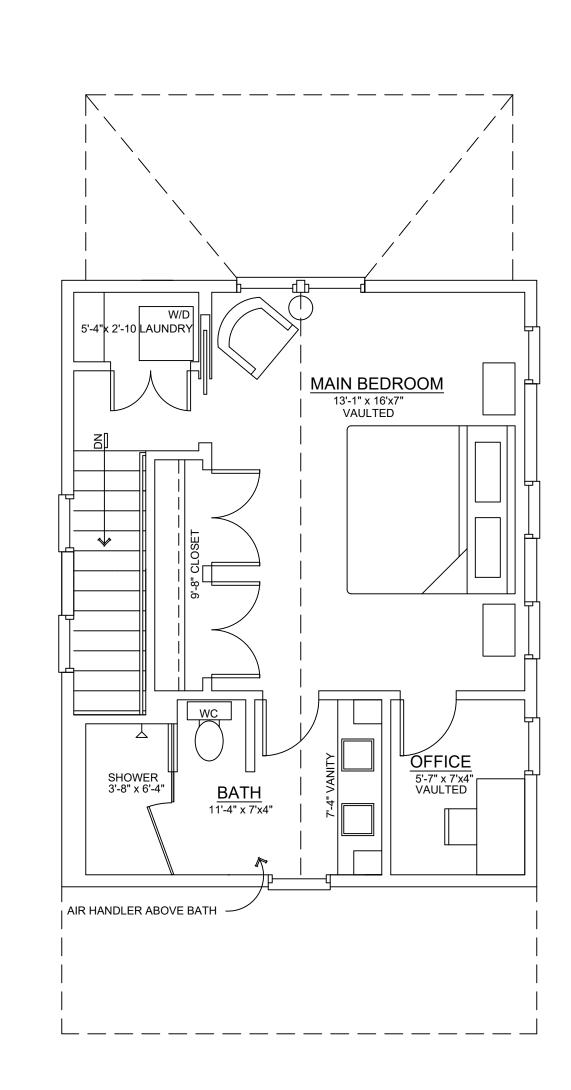
EY ROBERT
c h i t e
n oak nashville
e15.804.1431 jeffs

JEFFREY
a r c
42 wyn c
mobile = 615

Remodeling 1880's Wrecker's Cottage and FRITZ - GOSLINE 617 Francis Street Key West, FL

501 SF

SCALE: 1/4" = 1'-0"



REMODELED SECOND FLOOR

SCALE: 1/4" = 1'-0"

501 SF

Copyright by Jeffrey Robert Steele Design and Construction Documents.

Not to be reproduced. © 2021

Seele Z021

We will be compared to the co

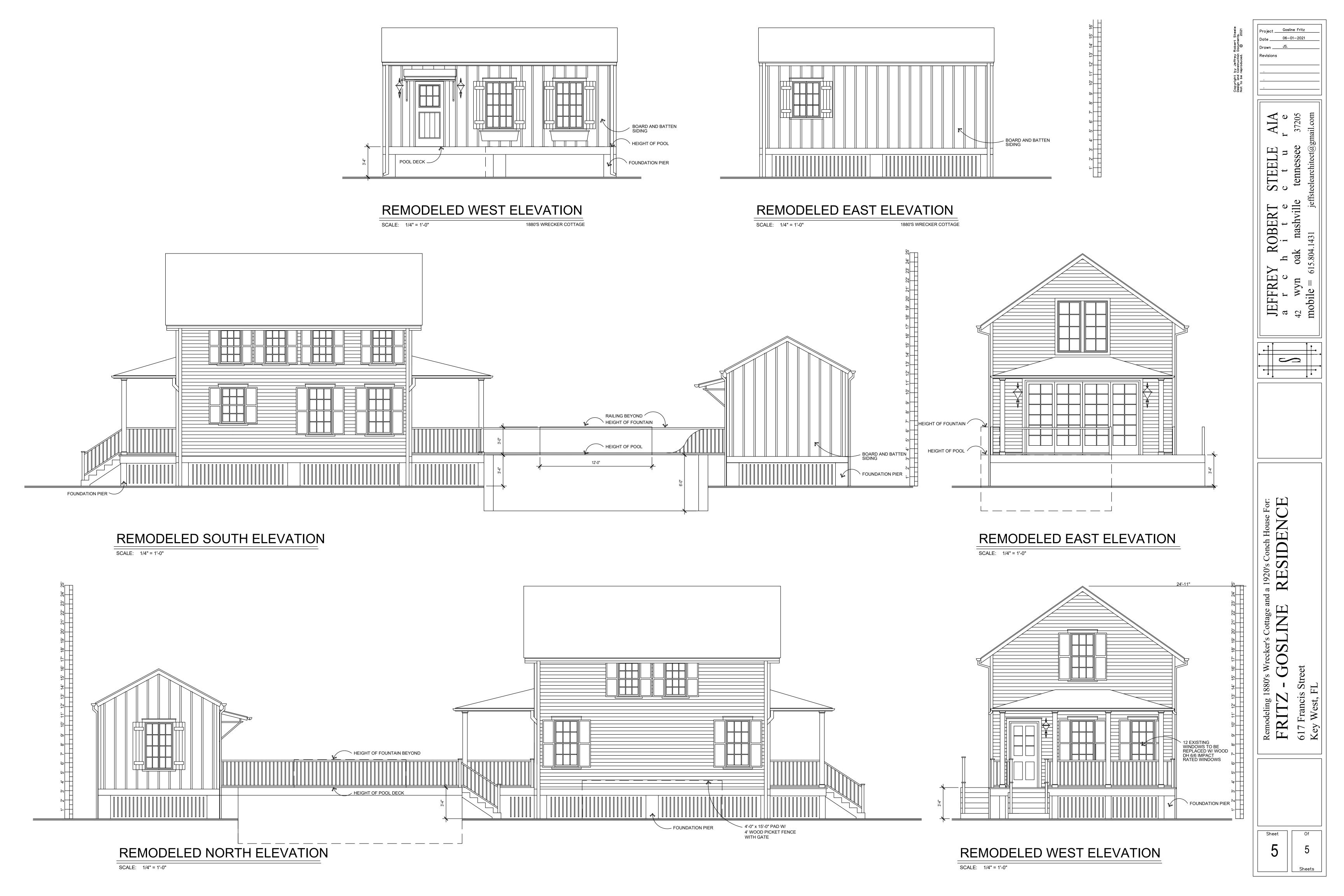
STEELE c t u

ROBERT

i t e
ak nashville

Remodeling 1880's Wrecker's Cottage and a 1920's Conch House For:

FRITZ - GOSLINE RESIDENCE





The Historic Architectural Review Commission will hold a public meeting at <u>5:00 p.m.</u>, <u>July 28, 2021 at City Hall, 1300 White Street</u>, Key West, Florida. In order to view the live feed of the meeting, you can tune in to Comcast channel 77, AT&T Uverse channel 99, or type this link into your browser:

http://keywestcity.granicus.com/MediaPlayer.php?publish_id=1&embed=1 If you wish to participate virtually, please contact HARC staff at 305-809-3975. The purpose of the hearing will be to consider a request for:

SEPARATION, RENOVATION, AND ELEVATION OF TWO HISTORIC STRUCTURES. RELOCATION OF ONE HISTORIC STRUCTURE.
REPLACEMENT OF ALL WINDOWS WITH WOOD IMPACT UNITS.
DEMOLITION OF A NON-HISTORIC SHED AND A NON-HISTORIC REAR ADDITION.

#617 FRANCES STREET

Applicant – Tom Gosline

Application #H2021-0038

If you wish to see the application or have any questions, you may visit the Planning Department during regular office hours at 1300 White Street, call 305-809-3973 or visit our website at www.citvofkevwest-fl.gov.

THIS NOTICE CAN NOT BE REMOVED FROM THE SITE UNTIL HARC FINAL DETERMINATION

ADA ASSISTANCE: It is the policy of the City of Key West to comply with all requirements of the Americans with Disabilities Act (ADA). Please call the TTY number at 800-955-8771 or 800-955-8770 (Voice) or the ADA Coordinator at 305-809-3811 at least five business days in advance for sign language interpreters, assistive listening devices, or materials in accessible format.



HARC POSTING AFFIDAVIT

STATE OF FLORIDA: COUNTY OF MONROE:
BEFORE ME, the undersigned authority, personally appeared
depose and says that the following statements are true and correct to the best of his/her knowledge and belief:
1. That a legal notice for Public Notice of Hearing of the Historic Architectural Review Commission (HARC) was placed on the following address: 617 trances steef on the
al day of July , 2021.
This legal notice(s) contained an area of at least 8.5"x11".
The property was posted to notice a public hearing before the Key West Historic Architectural Review Commission to be held on
The legal notice(s) is/are clearly visible from the public street adjacent to the property.
The Certificate of Appropriateness number for this legal notice is # 2021 - 0038
2. A photograph of that legal notice posted in the property is attached hereto.
Signed Name of Affiant:
Date: July 21. 2021
City: Key west
State, Zip: 133040
The forgoing instrument was acknowledged before me on this $2l$ day of $34/q$, $202l$.
By (Print name of Affiant) who is
personally known to me or has produced as
identification and who did take an oath.
Sign Name: Spale Robert HII
Notary Public - State of Florida (seal)
My Commission Expires:

PROPERTY APPRAISER INFORMATION



Disclaimer

The Monroe County Property Appraiser's office maintains data on property within the County solely for the purpose of fulfilling its responsibility to secure a just valuation for ad valorem tax purposes of all property within the County. The Monroe County Property Appraiser's office cannot guarantee its accuracy for any other purpose. Likewise, data provided regarding one tax year may not be applicable in prior or subsequent years. By requesting such data, you hereby understand and agree that the data is intended for ad valorem tax purposes only and should not be relied on for any other purpose.

By continuing into this site you assert that you have read and agree to the above statement.

Summary

00010430-000000 Parcel ID Account# 1010723 1010723 Property ID Millage Group 10KW

617 FRANCES St, KEY WEST Location

Address

KW PT LOT 4 SQR 55 A1-220 OR479-835 OR626-527 OR646-47 OR2381-2460 Legal

OR2451-2087/88 OR3052-2262 Description (Note: Not to be used on legal documents.)

Neighborhood

SINGLE FAMILY RESID (0100) **Property**

Class

Subdivision Sec/Twp/Rng 06/68/25

Affordable Nο Housing



Owner

GOSLINE THOMAS J 2012 REVOCABLE TRUST

595 Lincoln Ave Glencoe IL 60022 FRITZ WILLIAM F 2012 REVOCABLE TRUST

595 Lincoln Ave Glencoe IL 60022

Valuation

	2020	2019	2018	2017
+ Market Improvement Value	\$153,538	\$126,917	\$128,840	\$130,763
+ Market Misc Value	\$3,199	\$3,199	\$3,219	\$3,238
+ Market Land Value	\$601,122	\$633,573	\$557,853	\$557,853
= Just Market Value	\$757,859	\$763,689	\$689,912	\$691,854
= Total Assessed Value	\$496,437	\$485,276	\$476,228	\$466,433
- School Exempt Value	(\$25,000)	(\$25,000)	(\$25,000)	(\$25,000)
= School Taxable Value	\$471,437	\$460,276	\$451,228	\$441,433

Land

Land Use	Number of Units	Unit Type	Frontage	Depth
RESIDENTIAL DRY (010D)	3.060.00	Square Foot	33.5	90

Number of Fire PI

0

Buildings

Building ID 702 **Exterior Walls WD FRAME** 2 STORY ELEV FOUNDATION Year Built 1933 Style Building Type S.F.R. - R1/R1 **EffectiveYearBuilt** 1975 Foundation WD CONC PADS Gross Sa Ft 1673 GABLE/HIP Finished Sa Ft 955 Roof Type Stories 2 Floor **Roof Coverage METAL** Condition **AVERAGE** Flooring Type SFT/HD WD Perimeter 160 Heating Type **Functional Obs** Bedrooms Economic Obs **Full Bathrooms** 2 Depreciation % Half Bathrooms 0 44 Interior Walls WALL BD/WD WAL 400 Grade

Code	Description	Sketch Area	Finished Area	Perimeter
FAT	FINISHED ATTIC	500	0	90
FLA	FLOOR LIV AREA	955	955	160
OPU	OP PR UNFIN LL	98	0	42
OPF	OP PRCH FIN LL	120	0	52
TOTAL		1,673	955	344

Yard Items

Description	Year Built	Roll Year	Quantity	Units	Grade
FENCES	2001	2002	1	132 SF	2
CH LINK FENCE	1964	1965	1	720 SF	1

Sales

Sale Date	Sale Price	Instrument	Instrument Number	Deed Book	Deed Page	
10/23/2020	\$730,000	Warranty Deed	2288101	3052	2262	
2/2/2010	\$487,500	Warranty Deed		2451	2087	
2/1/1976	\$36.000	Conversion Code		646	47	

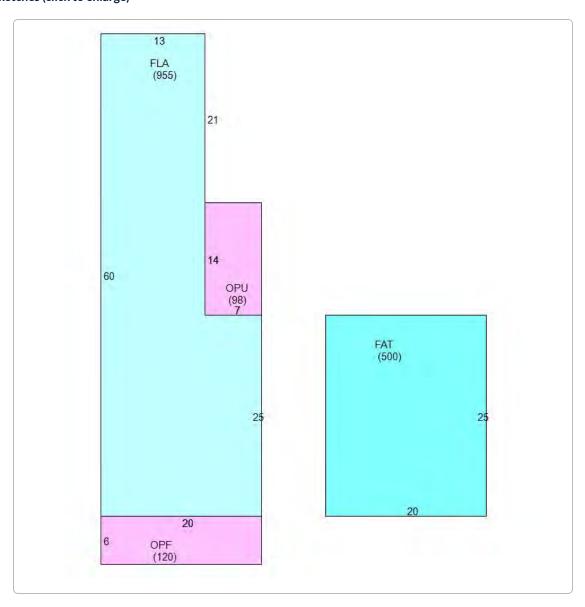
Permits

Number ♦	Date Issued ♦	Date Completed ♦	Amount ♦	Permit Type ◆
03-4094	12/4/2003	9/27/2004	\$12,000	
0003158	10/6/2000	12/21/2000	\$2,000	
0001687	6/22/2000	7/20/2000	\$400	
0000812	3/29/2000	7/20/2000	\$3,000	

View Tax Info

View Taxes for this Parcel

Sketches (click to enlarge)



Photos



Мар



TRIM Notice

2020 TRIM Notice (PDF)

2020 Notices Only

No data available for the following modules: Commercial Buildings, Mobile Home Buildings, Exemptions.

The Monroe County Property Appraiser's office maintains data on property within the County solely for the purpose of fulfilling its responsibility to secure a just valuation for ad valorem tax purposes of all property within the County. The Monroe County Property Appraiser's office cannot guarantee its accuracy for any other purpose. Likewise, data provided regarding one tax year may not be applicable in prior or subsequent years. By requesting such data, you hereby understand and agree that the User Privacy Policy
GDPR Privacy Notice

Last Data Upload: 7/21/2021, 2:36:52 AM

Version 2.3.134