

#### Key West Treasure Exhibit, Inc.

(a Mel Fisher Family Company)

1200 Fourth Street - PMB#582 - Key West, FL 33040

May 21, 2021,

To whom it may concern,

Key West Treasure Exhibit, Inc. is the owner of the property located at 1122 Watson Street, Key West, FL 33040. The property currently has three tenants (Suite #1-3), each with a designated off-street parking spot. We are in the process of repairing and remodeling our existing 42'x29' (1,218 sq ft) private storage area located at the front downstairs section of this property to use this space as a confidential, private shipwreck artifact curating and storage space. There will be no signage or public access to this space. It will have its own power, water and restroom facilities.

We will have several computer workstations, secure inventory storage and shelving, historic salvage archives documents, artifact curating maintenance tools and equipment located here. We will not store any hazardous materials at this location and will have proper safety and security equipment in place for our staff such as monitored alarm and fire detection devices as well as fire extinguishers and a basic first aid kit as any normal small office would have.

We have a separate off-street parking area for our staff to use when needed on the left side of the building and it will not impact the current tenants parking spaces or the neighborhood in any negative way.

Best Regards,

Kim Fisher

**Property Owner** 

305-509-0816 mobile

kfisher@melfisher.com



Application for Development Plan &

Conditional Use



1	1300 White Street • Key West, Florida 33040 • 305-809-3764	· www	ityofkeywest-fl.go
	Development Plan & Conditional Use Application Fee	schadul	
	(Fees listed include the \$210.00 advertising/noticing fee and the \$10		
	Development Plan		
	Minor:		
	Within Historic District	\$	3,150.00
	Outside Historic District	\$	2,520.00
	Conditional Use	\$	1,155.00
	Extension	\$	840.00
	Major:	\$	4,200.00
	Conditional Use	\$	1,155.00
	Extension	\$	840.00
	Minor Deviation	\$	840.00
	Major Deviation	\$	1,470.00
	Conditional Use (not part of a development plan)	\$	2,940.00
	Extension (not part of a development plan)	\$	840.00
	Applications will not be accepted unless comple	<u>ete</u>	
	Development Plan Conditional Use		<u>District</u>
	Major	Yes	
	Minor	No	
Pleas	e print or type:		
1)	Site Address: //22 WATSON ST.  Name of Applicant: Michael Lepine	,	
2)	Name of Applicant: Michael Legiste		
3)	Applicant is:  Property Owner: Authorized Representative: (attached Authorization and Verification Forms must be completed)	7	
4)	Address of Applicant: 1/07 Kay Plaza #247 K.W. 33040		
5)	Applicant's Phone #: 305-304-0202 Email:		
6)	Email Address: /Epina 310 @ 9 MAIL, COM		
7)	Name of Owner, if different than above: KIM FISHER		\$1-
8)	Address of Owner: 613 Daval ST,		
9)	Owner Phone #: 305-509-0816 Email: Kfishek6	MILE FIS	sher, COM



City of Key West, Florida • Planning Department 1300 White Street • Key West, Florida 33040 • 305-809-3764 • www.cityofkeywest-fl.gov

10)	Zoning District of Parcel: HMDR RE# 00031840 - 0000000
11)	Is Subject Property located within the Historic District? Yes No
	If Yes: Date of approval \(\cappa / \alpha \)
	HARC approval #
	OR: Date of meeting
12)	Description of Proposed Development and Use. Please be specific, list existing and proposed buildings and uses, number of dwelling units, parking, restaurant seats, vehicles proposed, etc. If there is more than one use, describe in detail the nature of each use (Give concise description here and use a separate sheet if necessary).
13)	Has subject Property received any variance(s)? Yes No No If Yes: Date of approval Resolution #
	Attach resolution(s).
14)	Are there any easements, deed restrictions or other encumbrances on the subject property?
	Yes NoX
	If Yes, describe and attach relevant documents.
	A. For both Conditional Uses and Development Plans, provide the information requested from the attached Conditional Use and Development Plan sheet.
	B. For Conditional Uses only, also include the Conditional Use Criteria required under Chapter 122, Article III, Sections 122-61 and 122-62 of the Land Development Regulations (see attached copy of criteria).
	C. For Major Development Plans only, also provide the Development Plan Submission Materials required under Chapter 108, Article II, Division 7, Sections 108-226 through 108-248 of the Land Development Regulations (see attached copy of criteria) and any additional information as determined by the Planning Staff.
	D. For both Conditional Uses and Development Plans, one set of plans MUST be signed & sealed by an Engineer or Architect.

Please note, development plan and conditional use approvals are quasi-judicial hearings and it is improper to speak to a Planning Board member or City Commissioner about the project outside of the

Development Plan & Conditional Use app.

hearing.

Revised 9/21/20

2 | Page



City of Key West, Florida • Planning Department 1300 White Street • Key West, Florida 33040 • 305-809-3764 • www.cityofkeywest-fl.gov

### Required Plans and Related Materials for both a Conditional Use and Minor/Major Development Plan

#### I. Existing Conditions.

- A) Recent Survey of the site by a licensed Surveyor (Survey must be within 10 years from submittal date of this application) showing all dimensions including distances from property lines, and including:
  - 1) Size of site:
  - 2) Buildings, structures, and parking;
  - 3) FEMA Flood Zone;
  - 4) Topography;
  - 5) Easements; and
  - 6) Location of Utility Lines (sewer, water, electric, cable) adjacent and extending into the site.
  - B) Existing size, type and location of trees, hedges, and other features.
  - C) Existing stormwater retention areas and drainage flows.
  - D) A sketch showing adjacent land uses, buildings, and driveways.
- II. Proposed Development: Plans at 11" X 17" (10,000 Sq. ft. or less); 24" X 36" if site is over 10,000 sq. ft.
  - A) Site Plan to scale of with north arrow and dimensions by a licensed architect or engineer.
    - 1) Buildings
    - 2) Setbacks
    - 3) Parking:
      - a. Number, location and size of automobile and bicycle spaces
      - b. Handicapped spaces
      - c. Curbs or wheel stops around landscaping
      - d. Type of pavement
    - 4) Driveway dimensions and material
    - 5) Location of Utility Lines (sewer, water, electric, cable) adjacent and extending into the site.
    - 6) Location of garbage and recycling
    - 7) Signs
    - 8) Lighting
    - 8) Project Statistics:
      - a. Zoning
      - b. Size of site
      - c. Number of units (or units and Licenses)
      - d. If non-residential, floor area & proposed floor area ratio
      - e. Consumption area of restaurants & bars
      - f. Open space area and open space ratio
      - g. Impermeable surface area and impermeable surface ratio
      - h. Number of automobile and bicycle spaces required and proposed
  - B) Building Elevations
    - 1) Drawings of all building from every direction. If the project is in the Historic District please submit HARC approved site plans.
    - Height of building.
    - 3) Finished floor elevations and bottom of first horizontal structure
    - 4) Height of existing and proposed grades
  - C) Drainage Plan: Existing & Proposed retention areas and calculations approved by the City Engineer. See one of the attached commercial and residential use Stormwater Retention Forms.
  - D) Landscape Plan: Size, type, location and number of plants to be removed, kept, and installed. The plan must be approved by the City Landscape Coordinator through a letter of approval. If the project is a Major Development Plan a landscape design prepared by a licensed Landscape Architect is required per Section 108-511(b) of the Land Development Regulations.



City of Key West, Florida • Planning Department

1300 White Street • Key West, Florida 33040 • 305-809-3764 • www.cityofkeywest-fl.gov

III. <u>Solutions Statement</u>. Aspects of the design that address community issues including but not limited to water pollution from stormwater runoff, potable water conservation, waste disposal, recycling, energy conservation, affordable housing, and impacts on neighbors such as lighting, noise, traffic and parking.

#### **Development Plan Submission Materials**

#### Sec. 108-226. Scope.

A development plan, for the purposes of this division, shall include but not necessarily be limited to the requirements in this division. With the exception of sections 108-227 through 108-229, the city planner may waive or modify requirements, information and specific performance criteria for development plan review after rendering a finding in writing that such requirements:

- (1) Are not necessary prior to development plan approval in order to protect the public interest or adjacent properties;
- (2) Bear no relationship to the proposed project or its impacts; and
- (3) Are found to be impractical based on the characteristics of the use, including the proposed scale, density/intensity, and anticipated impacts on the environment, public facilities and adjacent land uses.

#### Sec. 108-227. Title block.

The development plan shall contain the following pertaining to the title block:

- (1) Name of development.
- (2) Name of owner/developer.
- (3) Scale.
- (4) North arrow.
- (5) Preparation and revision date.
- (6) Location/street address of development.

#### Sec. 108-228. Identification of key persons.

The development plan shall contain the following pertaining to identification of key persons:

- (1) Owner.
- (2) Owner's authorized agent.
- (3) Engineer and architect.
- (4) Surveyor.
- (5) Landscape architect and/or environmental consultant.
- (6) Others involved in the application.
- (7) A verified statement showing each and every individual person having a legal and/or equitable ownership interest in the subject property, except publicly held corporations whose stock is traded on a nationally recognized stock exchange, in which case the names and addresses of the corporation and principal executive officers together with any majority stockholders will be sufficient.

#### Sec. 108-229. Project description.

Project description should be included on the site plan sheet. The development plan shall contain the following pertaining to the project description:

- (1) Zoning (include any special districts).
- (2) Project site size (acreage and/or square footage).
- (3) Legal description.
- (4) Building size.
- (5) Floor area ratio permitted and proposed.
- (6) Lot coverage permitted and proposed.
- (7) Impervious surface.
- (8) Pervious surface.
- (9) Landscape areas.



### **Application for Development Plan &**

### **Conditional Use**

City of Key West, Florida • Planning Department

1300 White Street • Key West, Florida 33040 • 305-809-3764 • www.citvofkeywest-fl.gov

- (10) Parking spaces permitted and proposed.
- (11) Delineation of location of existing and proposed structures.
- (12) Existing and proposed development type denoted by land use including density/intensity.
- (13) Setbacks.

#### Sec. 108-230. Other project information.

A general outline of the proposed development shall include the following criteria where applicable:

- (1) Proposed stages or phases of development or operation and facility utilization.
- Target dates for each phase.
- (3) Expected date of completion.
- (4) Proposed development plan for the site.
- (5) A written description of characteristics of the proposed development (i.e., number and type of residential units; floor area by land use; number of tourist accommodations units; seating or parking capacities; number of hospital beds; any proposed outside facilities or areas to be used for storage, display, outside sales, waste disposal or similar use; and any other proposed uses).
- (6) For planned unit developments, indicate design techniques (i.e., clustering, zero lot line, or other techniques) used to reduce public facility costs, reduce disturbance of natural resources, and preserve scenic quality of the site.
- (7) Buildings and sitting specifications which shall be utilized to reduce damage potential and to comply with federal flood insurance regulations.
- (8) Protection against encroachment together with proposed mitigation measures to be employed within environmentally sensitive areas.

#### Sec. 108-231. Residential developments.

- (a) If the development includes residential units, the following characteristics shall be discussed in the written description:
  - (1) A breakdown of the proposed residential units by number of bedrooms;
  - (2) Tenure (i.e., owner-occupied or rental); and
  - (3) Structure type, such as single-family, duplex, multiple-family, mobile home.
- (b) Refer to division 10 of article V of chapter 122 for information and legal instruments needed to satisfy the city's affordable housing requirements.

#### Sec. 108-232. Intergovernmental coordination.

The development plan shall contain the following pertaining to intergovernmental coordination:

- (1) Provide proof of coordination with applicable local, regional, state and federal agencies, including but not limited to the following agencies that will be involved in the project:
  - a. South Florida Regional Planning Council (SFRPC).
  - b. City electric system (CES).
  - c. State department of environmental protection (DEP).
  - d. Army Corps of Engineers (ACOE).
  - e. South Florida Water Management District (SFWMD).
  - f. State department of transportation (DOT).
  - g. State department of community affairs (DCA).
  - h. Florida Keys Aqueduct Authority (FKAA).
  - i. State fish and wildlife conservation commission (F&GC).
  - The county.
- (2) Provide evidence that any necessary permit, lease or other permission from applicable local, regional, state and federal agencies has been obtained for any activity that will impact wetland communities or submerged land.
- (3) When intergovernmental coordination efforts are incomplete, the applicant shall provide evidence of good faith efforts towards resolving intergovernmental coordination issues.



City of Key West, Florida • Planning Department 1300 White Street • Key West, Florida 33040 • 305-809-3764 • www.cityofkeywest-fl.gov

#### **CONDITIONAL USE CRITERIA**

#### Sec. 122-61. Purpose and intent.

The purpose of this article is to ensure that a conditional use shall only be permitted on specific sites where the proposed use may be adequately accommodated without generating adverse impacts on properties and land uses within the immediate vicinity. This article sets forth provisions and criteria for consideration of conditional uses on specific sites. Conditional uses shall be permitted only upon a finding that the proposed use satisfies this article.

#### Sec. 122-62. Specific criteria for approval.

- (a) Findings. A conditional use shall be permitted upon a finding by the planning board that the proposed use, application and, if applicable, development plan comply with the criteria specified in this section, including specific conditions established by the planning board and or the city commission during review of the respective application in order to ensure compliance with the comprehensive plan and land development regulations. If the proposed conditional use is a major development pursuant to sections 108-165 and 108-166, the city commission shall render the final determination pursuant to section 122-63. A conditional use shall be denied if the city determines that the proposed use does not meet the criteria provided in this section and, further, that the proposed conditional use is adverse to the public's interest. An application for a conditional use shall describe how the specific land use characteristics proposed meet the criteria described in subsection (c) of this section and shall include a description of any measures proposed to mitigate against possible adverse impacts of the proposed conditional use on properties in the immediate vicinity.
- (b) <u>Characteristics of use described</u>. The following characteristics of a proposed conditional use shall be clearly described as part of the conditional use application:
  - (1) Scale and intensity of the proposed conditional use as measured by the following:
    - a. Floor area ratio:
    - b. Traffic generation;
    - c. Square feet of enclosed building for each specific use;
    - d. Proposed employment;
    - e. Proposed number and type of service vehicles; and
    - Off-street parking needs.
  - (2) On- or off-site improvement needs generated by the proposed conditional use and not identified on the list in subsection (b)(1) of this section including the following:
    - a. Utilities;
    - b. Public facilities, especially any improvements required to ensure compliance with concurrency management as provided in chapter 94;
    - c. Roadway or signalization improvements, or other similar improvements;
    - d. Accessory structures or facilities; and
    - e. Other unique facilities/structures proposed as part of site improvements.
  - (3) On-site amenities proposed to enhance site and planned improvements. Amenities including mitigative techniques such as:
    - a. Open space;
    - b. Setbacks from adjacent properties;
    - c. Screening and buffers;
    - d. Landscaped berms proposed to mitigate against adverse impacts to adjacent sites; and
    - e. Mitigative techniques for abating smoke, odor, noise, and other noxious impacts.



City of Key West, Florida • Planning Department

1300 White Street • Key West, Florida 33040 • 305-809-3764 • www.cityofkeywest-fl.gov


- (c) <u>Criteria for conditional use review and approval</u>. Applications for a conditional use shall clearly demonstrate the following:
  - (1) <u>Land use compatibility</u>. The applicant shall demonstrate that the conditional use, including its proposed scale and intensity, traffic-generating characteristics, and off-site impacts are compatible and harmonious with adjacent land use and will not adversely impact land use activities in the immediate vicinity.
  - (2) <u>Sufficient site size, adequate site specifications, and infrastructure to accommodate the proposed use</u>. The size and shape of the site, the proposed access and internal circulation, and the urban design enhancements must be adequate to accommodate the proposed scale and intensity of the conditional use requested. The site shall be of sufficient size to accommodate urban design amenities such as screening, buffers, landscaping, open space, off-street parking, efficient internal traffic circulation, infrastructure (i.e., refer to chapter 94 to ensure concurrency management requirements are met) and similar site plan improvements needed to mitigate against potential adverse impacts of the proposed use.
  - (3) <u>Proper use of mitigative techniques</u>. The applicant shall demonstrate that the conditional use and site plan have been designed to incorporate mitigative techniques needed to prevent adverse impacts to adjacent land uses. In addition, the design scheme shall appropriately address off-site impacts to ensure that land use activities in the immediate vicinity, including community infrastructure, are not burdened with adverse impacts detrimental to the general public health, safety and welfare.
  - (4) <u>Hazardous waste</u>. The proposed use shall not generate hazardous waste or require use of hazardous materials in its operation without use of city-approved mitigative techniques designed to prevent any adverse impact to the general health, safety and welfare. The plan shall provide for appropriate identification of hazardous waste and hazardous material and shall regulate its use, storage and transfer consistent with best management principles and practices. No use which generates hazardous waste or uses hazardous materials shall be located in the city unless the specific location is consistent with the comprehensive plan and land development regulations and does not adversely impact wellfields, aquifer recharge areas, or other conservation resources.
  - (5) Compliance with applicable laws and ordinances. A conditional use application shall demonstrate compliance with all applicable federal, state, county, and city laws and ordinances. Where permits are required from governmental agencies other than the city, these permits shall be obtained as a condition of approval. The city may affix other conditions to any approval of a conditional use in order to protect the public health, safety, and welfare.
  - (6) <u>Additional criteria applicable to specific land uses</u>. Applicants for conditional use approval shall demonstrate that the proposed conditional use satisfies the following specific criteria designed to ensure against potential adverse impacts which may be associated with the proposed land use:
    - a. <u>Land uses within a conservation area</u>. Land uses in conservation areas shall be reviewed with emphasis on compliance with section 108-1 and articles III, IV, V, VII and VIII of chapter 110 pertaining to environmental protection, especially compliance with criteria, including land use compatibility and mitigative measures related to wetland preservation, coastal resource impact analysis and shoreline protection, protection of marine life and fisheries, protection of flora and fauna, and floodplain protection. The size, scale and design of structures located within a conservation area shall be restricted in order to prevent and/or minimize adverse impacts on natural resources. Similarly, public uses should only be approved within a wetland or coastal high hazard area V zone when alternative upland locations are not feasible on an upland site outside the V zone.



City of Key West, Florida • Planning Department

1300 White Street • Key West, Florida 33040 • 305-809-3764 • www.cityofkeywest-fl.gov

- b. Residential development. Residential development proposed as a conditional use shall be reviewed for land use compatibility based on compliance with divisions 2 through 14 of article IV and divisions 2 and 3 of article V of this chapter pertaining to zoning district regulations, including size and dimension regulations impacting setbacks, lot coverage, height, mass of building, building coverage, and open space criteria. Land use compatibility also shall be measured by appearance, design, and land use compatibility criteria established in chapter 102; articles III, IV and V of chapter 108; section 108-956; and article II of chapter 110; especially protection of historic resources; subdivision of land; access, internal circulation, and off-street parking; as well as possible required mitigative measures such as landscaping and site design amenities.
- c. Commercial or mixed-use development. Commercial or mixed use development proposed as a conditional use shall be reviewed for land use compatibility based on compliance with divisions 2 through 14 of article IV and divisions 2 and 3 of article V of this chapter pertaining to zoning district regulations, including size and dimension regulations impacting floor area ratio, setbacks, lot coverage, height, mass of buildings, building coverage, and open space criteria. Land use compatibility also shall be measured by appearance, design, and land use compatibility criteria established in chapter 102; articles I, II, IV and V of chapter 108; section 108-956; and article II of chapter 110; especially protection of historic resources; subdivision of land; access, pedestrian access and circulation; internal vehicular circulation together with access and egress to the site, and off-street parking; as well as possible required mitigative measures such as landscaping, buffering, and other site design amenities. Where commercial or mixed use development is proposed as a conditional use adjacent to U.S. 1, the development shall be required to provide mitigative measures to avoid potential adverse impacts to traffic flow along the U.S. 1 corridor, including but not limited to restrictions on access from and egress to U.S. 1, providing for signalization, acceleration and deceleration lanes, and/or other appropriate mitigative measures.
- d. <u>Development within or adjacent to historic district</u>. All development proposed as a conditional use within or adjacent to the historic district shall be reviewed based on applicable criteria stated in this section for residential, commercial, or mixed use development and shall also comply with appearance and design guidelines for historic structures and contributing structures and/or shall be required to provide special mitigative site and structural appearance and design attributes or amenities that reinforce the appearance, historic attributes, and amenities of structures within the historic district.
- e. <a href="Public facilities or institutional development">Public facilities or other institutional development proposed as a conditional use shall be reviewed based on land use compatibility and design criteria established for commercial and mixed-use development. In addition, the city shall analyze the proposed site location and design attributes relative to other available sites and the comparative merits of the proposed site, considering professionally accepted principles and standards for the design and location of similar community facilities and public infrastructure. The city shall also consider compliance with relevant comprehensive plan assessments of community facility and infrastructure needs and location impacts relative to service area deficiencies or improvement needs.
- f. <u>Commercial structures, uses and related activities within tidal waters</u>. The criteria for commercial structures, uses and related activities within tidal waters are as provided in section 122-1186.
- g. <u>Adult entertainment establishments</u>. The criteria for adult entertainment establishments are as provided in division 12 of article V of this chapter.




### **City of Key West Planning Department**



#### **Verification Form**

(Where Authorized Representative is an individual)

I, M. Charles, being duly sworn, depose and say that I am the Authorized Representative of the Owner (as appears on the deed), for the following property identified as the subject matter of this application:
1122 WATSON Street address of subject property
I, the undersigned, declare under penalty of perjury under the laws of the State of Florida that the information on all plans, drawings and sketches attached hereto and all the statements and answers contained herein are in all respects true and correct.
In the event the City or the Planning Department relies on any representation herein which proves to be untrue or incorrect, any action or approval based on said representation shall be subject to revocation.
Signature of Authorized Representative
Subscribed and sworn to (or affirmed) before me on this 21 st strue 20 2 by  Many Latter 20 2 by  Name of Authorized Representative
He/Site is personally in payed me or has presented  Commission # GG 367847  Expires August 20, 2023  Bonded Thru Trey Fain Insurance 800-385-7019  Notary's Signature and Seal  MARGARITA PEDROZA  Commission # GG 367847  Expires August 20, 2023  Bonded Thru Trey Fain Insurance 800-385-7019  Margarita PedroZa  Commission # GG 367847  Expires August 20, 2023  Bonded Thru Trey Fain Insurance 800-385-7019
Name of Acknowledger typed, printed or stamped  GG 367847  Commission Number, if any



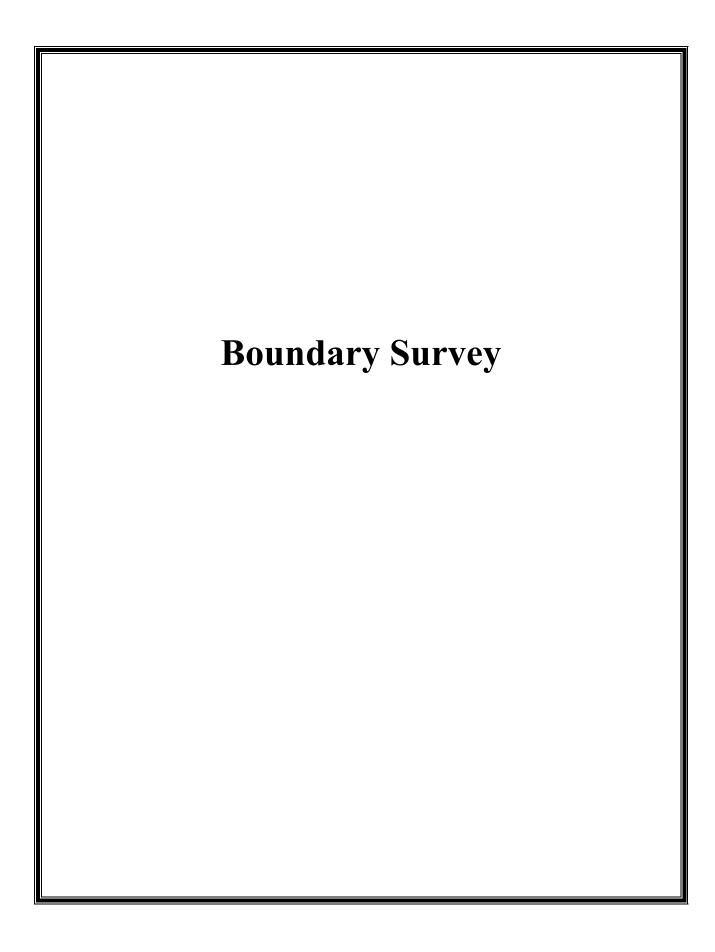


### City of Key West Planning Department

#### **Authorization Form**

(Where Owner is a Business Entity)

Please complete this form if someone other than the owner is representing the property owner in this matter.
I, Kim Fisher  Please Print Name of person with authority to execute documents on behalf of entity
President of Key West Treasure Exhib  Name of office (President, Managing Member)  Name of owner from deed
authorize Michael Lepine  Please Print Name of Representative
to be the representative for this application and act on my/our behalf before the City of Key West.
Signature of person with authority to execute documents on behalf of entity owner
Signature of person with authority to execute documents on behalf of entity owner
Subscribed and sworn to (or affirmed) before me on this May 21 2021  by Kim Fisher  Name of person with authority to execute documents on behalf of entity owner
Name of person with authority to execute documents on behalf of entity owner
He/She is personally known to me or has presented personally known to me as identification.  SUSAN CATERINO MY COMMISSION #HH062418 EXPIRES: NOV 29, 2024 Bonded through 1st State Insurance  Notary's Signature and Seal
Susan CATERINO
Name of Acknowledger typed, printed or stamped
144062418
Commission Number, if any



Square 6, Tract 13 City of Key West

#### LEGAL DESCRIPTION:

On the island of Key West, known on Wm. A. Whitehead's Map, delineated in Feb. 1829, as a Part of Tract 13 but now better known as Lot Eleven (11) of Square Six (6) of soid Tract Thirteen (13) according to Geo. G. Watson's Subdivision of Part of said Tract 13, recorded in Book "1" of Deeds of Monroe County, Fla. Records on Page 209, Commencing at a point 53 feet, 4-4/5 inches from the corner of Catherine and Watson Streets, and running thence along Watson Street in a Northwesterly direction 53 feet, 4-4/5 inches; thence at right angles in a Southwesterly direction 108 feet, 6 inches; thence at right angles in a Southeasterly direction 53 feet, 4-4/5 inches; thence at right angles in a Northeasterly direction 108 feet, 6 inches to the place of beginning.

#### SURVEYOR'S NOTES:

North arrow based on plat Reference Bearing: R/W Watson Street And denotes existing elevation

Elevations based on N.G.V.D. 1929 Datum Bench Mark No. V-267 Elevation:7.215

#### Monumentation:

set 1/2" Iron Pipe, P.L.S. No. 2749
 = Found 1/2" Iron Bar

▲ = Set P.K. Noil, P.L.S. No. 2749

#### Abbreviations:

Sty. = Story R/W = Right-of-Way fd = Found p. = Plot

m = Measured
d. = Deed
M.H.W.= Mean High Water
O.R. = Official Records

N.T.S.= Not to Scale

© = Centerline

Elev. = Elevation B.M. = Bench Mark P.B. = Plat Book

B = Concrete Utility Pole
O = Wood utility Pole

o/h = Overhead

F.FL. = Finish Floor Elevation

Irr. = Irregular conc.= concrete I.P. = Iron Pipe I.B. = Iron Bar

C.B.S.= Concrete Block Stucco cov'd.= Covered

wd. = Wood
Pl. = Planter

A/C = Air Conditioner ←O = Wood Utility Pole with Guy wire

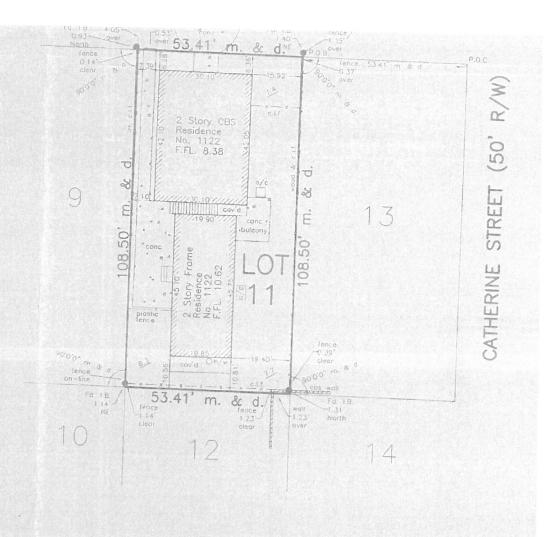
Field Work performed on: 4/11/06

#### CERTIFICATION:

I HEREBY CERTIFY that the attached BOUNDARY SURVEY is true and correct to the best of my knowledge and belief; that it meets the minimum technical standards adopted by the Platida Board of Land Surveyors, Chapter 61617-6, there are no visible encroachments unless shown hereon.

FREDERICK H. HILDEBRANDT Professional Land Surveyor & Mapper No 2749 Professional Engineer No 36810 State of Florido

VALO UNIT S EMPIOSED WITH BAISED SEAL & SIGNATURE



Key West Treasure Exhibit

1122 Watson Street, Key West, Florida 33040

BOUNDARY SURVEY

Determine 1"=20"


Ref. | Flood panel No. | 1516 K | Dwn. By Fish H | Flood Zone | X | Flood Etev |

REVISIONS AND/OR ADDITIONS

FREDERICK H. HILDEBRANDT ENGINEER PLANNER SURVEYOR

Block 128

3152 Northside Drive Suite 201 Key West, Fl. 33040 (305) 293-0466 Fox (305) 293-0237



# CONSTRUCTION PLANS FOR 1122 WATSON ST OFFICE

SITE LOCATION



LOCATION MAP:



PROJECT LOCATION: 1122 WATSON ST, KEY WEST, FL 33040

CLIENT:

THIS DRAWING IS NOT VALID WITHOUT THE SIGNATURE AND ORIGINAL SEAL


Digitally signed by Serge Mashtakov P.E. 71480 State of Florida Date: 2021.03.10 15:15:46 -05'00'

DATE

SERGE MASHTAKOV
PROFESSIONAL ENGINEER
STATE OF FLORIDA

STATUS FINAL

ARTIBUS DESIGN



ARTIBUS DESIGN
3710 N. RODSEVELT BLVD
KEY WEST, FL 33040
(305) 304-3512
www.ARTIBUSDESIGN.COM
CA # 30835

GARY RANDOLPH

OFFICE

1122 WATSON ST KEY WEST, FL 33040

COVER

#### GENERAL REQUIREMENTS:

- GENERAL REQUIREMENTS:

  1. PRIOR TO STARTING ANY WORK THE CONTRACTOR SHALL REVIEW THESE PLANS AND SITE CONDITIONS AND NOTIFY THE ENGINEER IF ANY DISOREPANCIES ARE DISCOVERED.

  2. THE ENGINEER IS NOT RESPONSIBLE FOR THE SUPERVISION OF THE CONTRACTOR NOR HIS EMPLOYEES DURING THE CONSTRUCTION. IT IS THE CONTRACTOR'S RESPONSIBILITY TO PROVIDE MEANS AND ESTABLISH METHODS OF THE CONSTRUCTION TO MEET REQUIREMENTS OF ALL APPLICABLE CODES, INDUSTRY STANDARD AND RESPONSIBLE FOR THESE PLANS.

  3. QUALITY OF THE WORK SHALL MEET OR EXCECD INDUSTRY STANDARD PRACTICES.

  4. ANY DEVIATIONS FROM THESE PLANS SHALL BE REVIEWED AND APPROVED BY THE ENGINEER.

DESIGN DATA:

1. APPLICABLE BUILDING CODE: FBC EXISTING BUILDING 7TH EDITION (2020)

2. APPLICABLE DESIGN LOADS: PER ASCI/SEI 7-16

FLOOR LIVE LOAD: 50 PSF

ROOF LIVE LOAD: 20 PSF (300 LB CONC.) BASIC WIND SPEED: 180 MPH

EXPOSURE: D

STRUCTURAL CATEGORY: II

#### 3.ASCE 24-14 FLOOD RESISTANT DESIGN AND CONSTRUCTION

#### SOILS AND FOUNDATIONS:

PRESUMPTIVE LOAD-BEARING VALUES OF FOUNDATION MATERIALS ARE USED IN LIEU OF A

PRESUMPTIVE LOAD-BEARING VALUES OF A SOCIO-COMPLETE GEOTECHNICAL EXPLORATION. FOUNDATIONS SHALL BE PLACED ON A "SEDIMENTARY AND FOLIATED ROCK" WITH AN ALLOWABLE LOAD BEARING PRESSURE OF 3,000 PSF. NOTIFY THE ENGINEER IF SOIL CONDITIONS ARE

- 1. ALL FOUNDATIONS, SLABS AND FOOTERS SHALL BE PLACED ON STABILIZED UNDISTURBED
- SUBGRADE SOIL.
   MINIMUM FOUNDATION DEPTH SHALL BE 24" UNLESS OTHERWISE IS SPECIFIED ON THE PLANS.
   IF OVER-EXCAVATED FILL SHALL NOT BE PLACED BACK INTO THE TRENCH UNLESS APPROVED.
- 3. FILL UNDER THE FOUNDATIONS SHALL BE USED ONLY IF APPROVED BY THE ENGINEER. CLEAN FILL MATERIAL SHALL BE PLACED IN 6"-8" LAYERS AND COMPACTED TO 98% DENSITY USING THE MODIFED PROTOTOR TEST.
- 4. FILL MUDIFIED PROCTOR IEST.

  4. FILL MATERIAL SHALL BE CLEAN GRANULAR SAND OR LIMEROOK MIX WITHOUT ANY ORGANIC MATERIALS, CLAY, MUCK AND ROCKS LARGER THAN 4". BACKFILL SHALL NOT CONTAIN ANY WOOD OR CELLULOSE DEBRIS.

#### AUGERCAST PILES

- A AUGENCIAST PILES SHALL BE 16" DIAMETER WITH MINIMUM EMBEDMENT OF 3FT INTO THE CAP
  ROCK UNLESS OTHERWISE SHOWN ON THE PLANS.

  CONCRETE FOR PILES SHALL HAVE A MIN. COMPRESSIVE STRENGTH OF 5000 PSI.
  WATER/CEMENT RATIO SHALL NOT EXCEED W/C=0.40.
- 3. REINFORCEMENT SHALL BE FOUR (4) #5 REBAR VERTICALLY WITH #3 STIRRUPS AT 12" O.C. CONTRACTOR SHALL USE PLASTIC CHARS OR CENTRALIZERS TO PROVIDE A 3" COVER ON ALL SIDES OF THE REINFORCEMENT.

- 1. APPLICABLE CODE ACI 318 LATEST EDITION AND ACI 301.
- APPLICABLE CODE ACI 318 LATEST EDITION AND ACI 301.
   ALL CONDRETE ELEMENTS SHALL HAVE A MIN. COMPRESSIVE STRENGTH OF 4000 PSI UNLESS OTHERWISE IS SHOWN ON THE PLANS. WATER/CEMENT RATIO SHALL NOT EXCEED W/C=0.40.
   ALL CAST-IN-PLAGE CONDRETE SHALL BE CURED AND PROTECTED FROM OVERDRYING PER ACI 305R-10 "HOT WEATHER CONCRETING".

- SUSR-10 MOT WEATHER CONCRETING:
  4. ALL EXPOSED EDGES SHALL HAVE 1/2 CHAMPERS.
  5. NO COLD JOINTS ARE ALLOWED UNLESS OTHERWISE APPROVED BY THE ENGINEER.
  6. TESTING: ALL FIELD AND LABORATORY TESTING SHALL BE PERFORMED BY AN INDEPENDENT SPECIALIZED COMPANY.
  THE CONTRACTOR IS RESPONSIBLE FOR ALL SCHEDULING, COGROINATION AND COST OF THE TESTING COMPANY.
- TESTING COMPANY.
  THREE (3) SAMPLES SHALL BE TAKEN AND TESTED EACH TIME.
  MINIMUM SAMPLING FREQUENCY:
  A) EACH DAY OF CONCRETING FOR EVERY CONCRETE MIX:

- B) EVERY 50 CUBIC YARDS; C) EVERY 2000 SQ.FT. OF SLAB AREA.

ALL TESTING SHALL BE PER LATEST ACI AND ASTM REQUIREMENTS.
LABORATORY SHALL SUPPLY THREE (3) ORIGINAL SIGNED&SEALED REPORT RESULTS TO THE
ENGINEER.

CAST-IN-PLACE AND PRECAST MEMBER ERECTION TOLERANCES SHALL BE AS SPECIFIED IN THE TABLE 8.2.2 OR IN SECTION 8.3 OF "PCI DESIGN HANDBOOK/SIXTH EDITION".

#### REINFORCEMENT:

- ALL REBAR SHALL BE DEFORMED CARBON-STEEL ASTM A615/A615M-13 GRADE 60 UNLESS
- 1. ALL REBAR SHALL BE DEFORMED CARBON-STEEL ASIM A615/A615M-13 GRADE 6U UNLESS
  OTHERWISE SPECIFIED ON THE PLANS.

  \* ADD ALTERNATE REINFORCEMENT OPTION: ASTM A1035 GRADE 100 (MMFX2) AS
  CORROSION RESISTANT ALTERNATIVE FOR ALL REINFORCEMENT.
- 2. ALL REQUIREMENTS FOR PLACEMENT, COVER, TOLERANCES, ETC. SHALL BE PER ACI 318-11.
  3. ALL HOCKS AND BENDS SHALL BE FACTORY MADE UNLESS FIELD BENDS ARE APPROVED BY THE
- 4. ONLY PLASTIC CHAIRS AND CENTRALIZERS SHALL BE USED FOR REBAR SUPPORT.

#### ALUMINUM COMPONENTS:

- 1. TYPE 6061-T6 ALUMINUM.
- THE OUG I-TO ALUMINUM.

  2. MIG WELD ALL JOINTS W CONTINUOUS 1/8" WELD. USE 5356 FILLER WIRE ALLOY.

  3. ALL ALUMINUM IN CONTACT WITH CONCRETE, PT WOOD, DISSIMILAR METALS AND OTHER CORROSIVE MATERIALS SHALL COATED WITH COAL-TAR EPOXY OR PROTECTED BY OTHER ENGINEER APPROVED METHOD.

HARDWARE SHALL BE 304 STAINLESS STEEL OR BETTER OR ZMAX GALVANIZED FOR NON EXPOSED SIMPSON PRODUCTS, UNLESS OTHERWISE SPECIFIED.

#### STRUCTURAL LUMBER:

- ALL WOOD MEMBERS SHALL MEET OR EXCEED REQUIREMENTS SPECIFIED IN "ANSI/AF&PA NATIONAL DESIGN SPECIFICATION (NDS) FOR WOOD CONSTRUCTION" AND ALL REFERENCED

- NATIONAL DESIGN SPECIFICATION (NDS) FOR WOOD CONSTRUCTION" AND ALL REFERENCED STANDARDS.

  2. ALL WOOD MEMBERS SHALL BE PRESSURE TREATED SOUTHER PINE NOZ OR GREATER KILN DRIED AS SPECIFICO IN THE STANDARDS, UNLESS OTHERWISE SPECIFICO.

  3. ALL WOOD MEMBERS EXPOSED TO EXTERIOR, IN DIRECT CONTACT WITH CONCRETE OR STEEL SHALL BE PRESSURE-TREATED (PT) UC38 GRADE PER AWPA STANDARDS.

  4. ALL FIELD CUTS IN PT LUMBER SHALL BE TREATED ON SITE.

  5. NAILING SHALL BE IN ACCORDANCE WITH FBC 7TH EDITION (2020). NAILS AND OTHER FASTENERS FOR PT WOOD SHALL BE STAINLESS STEEL OR ACQ APPROVED TREATED.

  6. SHEATHING SHALL BE 19/32" CDX PLYWOOD SHEATHING GRADE, UNLESS OTHERWISE IS SPECIFIED ON THE PLANS, USE 8D RING-SHANK NAILS WITH SPACING OF 4" O.C. ON ALL EDGES AND 6" O.C. IN THE FIELD.

#### STRUCTUAL STEEL:

- 1. STRUCTURAL STEEL COMPONENTS SHALL BE AS DESCRIBED IN "SPECIFICATIONS FOR STRUCTURAL STEEL BUILDINGS" AISC 2005 OR LATER EDUTION.
  2. HSS SHAPES (STRUCTURAL TUBING) SHALL BE ASTM A500 (FY=46 KSI).
  3. STEEL PLATES, FLANGES AND MISCELENIOUS ELEMENTS SHALL BE ASTM A36 (FY=36 KSI) UNLESS NOTED OTHERWISE ON THE PLANS.
- UNLESS MUTED GITHERWISE ON THE PLANS.
  WESHAPES, C-SHAPES AND OTHER FORMED STEEL SHALL BE ASTM A992 (FY=50 KSI).
  ALL WELDING SHALL BE IN CONFORMANCE WITH THE LATEST SPECIFICATIONS AWS
  D1.1/D1.1M:2010, STRUCTURAL WELDING CODE: STEEL

#### STRUCTURAL STEEL COATING:

- 1. ALL SURFACES SHALL BE ABRASIVE BLAST CLEANED TO NEAR-WHITE METAL (PER SSPC-SP10)
- EXPOSED STEEL:

  2. ALL SUBFACES SHALL BE PRIMED WITH POLYAMIDE EPOXY ONE COAT (8.0 MILS DFT).

  3. APPLY SEALANT AT ALL LOCATIONS WHERE STEELIS WELDED, LAPPED, ETC. SEALANT MATERIAL SHALL BE COMPATIBLE WITH THE PAINTING SYSTEM.

  4. TOP LAYER SHALL BE TWO (2) COAT POLYURETHANE (3.0 MILS DFT EACH).

  5. TOP PAINT SHALL BE UV RESISTANT OR HAVE A UV RESISTANT COATING.

  6. COLORS SHALL MATCH EXISTING OR TO BE SELECTED BY THE DWNER.

- NON-EXPOSED STEEL (INTERIOR):
  7. 2 COATS OF "SUMTER COATINGS" UNIVERSAL PRIMER (6.0 MILS DFT) OR APPROVED EQUAL.

#### REINFORCED MASONRY (CMU):

- 1. ALL MASONRY SHALL BE REINFORCED CONCRETE MASONRY UNIT IN ACCORDANCE WITH THE LATEST EDITION OF ACI 530/ASCE 5/TMS 402.

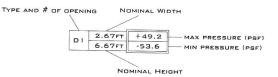
  2. INSTALL ALL BLOCKS IN RUNNING BOND.

- 2. INSTACL ALL BLUCKS IN KUNNING BUND.
  3. MINIMUM MASONNY BLOCK (ASTM C90) STRENGTH SHALL (FM) BE 2000 PSI.
  4. TYPE "S" MORTAR (ASTM C270) SHALL BE USED USING 3/8" FULL BEDDING REINFORCED W/ 9 GAGE GALVANIZED LADDER WIRE EVERY 2ND ROW.
- 5. FILLED CELLS SHALL BE REINFORCED WITH #5 REBARS @ 24" O.C. (UNLESS
- 5. FILLED CELLS SHALL BE REINFURGED WITH #3 REBARS \$ 37 0.0. INTEREST OTHERWISE IS SPECIFIED ON THE PLANS).

  6. GROUT SHALL BE PEA ROCK PUMP MIX (ASTM C476) WITH A MINIMUM COMPRESSIVE STRENGTH OF 4000 PSI (28 DAY) (ASTM C1019). TARGETED SLUMP SHALL BE
- 6 11 . 6 EACH GROUTED CELL SHALL HAVE CLEANOUT OPENINGS AT THE BOTTOM. THERE SHALL BE NO LOOSE MORTAR OR OTHER DEBRIS IN THE BOTTOM OF THE CELL. USE BLAST PRESSURE WASHING FOR SURFACE PREPARATION.

#### WINDOWS & DOORS:

- ALL EXTERIOR WINDOWS SHALL BE LARGE AND SMALL MISSILE IMPACT RATED.
   ALL EXTERIOR WINDOWS SHALL HAVE FLORIDA PRODUCT APPROVAL AND NOA.
   PRODUCT APPROVAL LABELS SHALL BE PERMANENTLY ATTACHED TO THE FRAME.
   WIND PRESSURE ON COMPONENTS AND CLADDING (CH 30 PART 1)



THIS DRAWING IS NOT VALID WITHOUT THE SIGNATURE AND ORIGINAL SEAL SIGNATURE: DATE: SERGE MASHTAKOV PROFESSIONAL ENGINEER STATE OF FLORIDA LICENSE NO 71480

100	-	ARTIBUS	DES	IGN			
STAT	US:	FINAL					
REV:	DE	SCRIPTION:	BY: DATE:				

ENGINEERING AND PLANNI

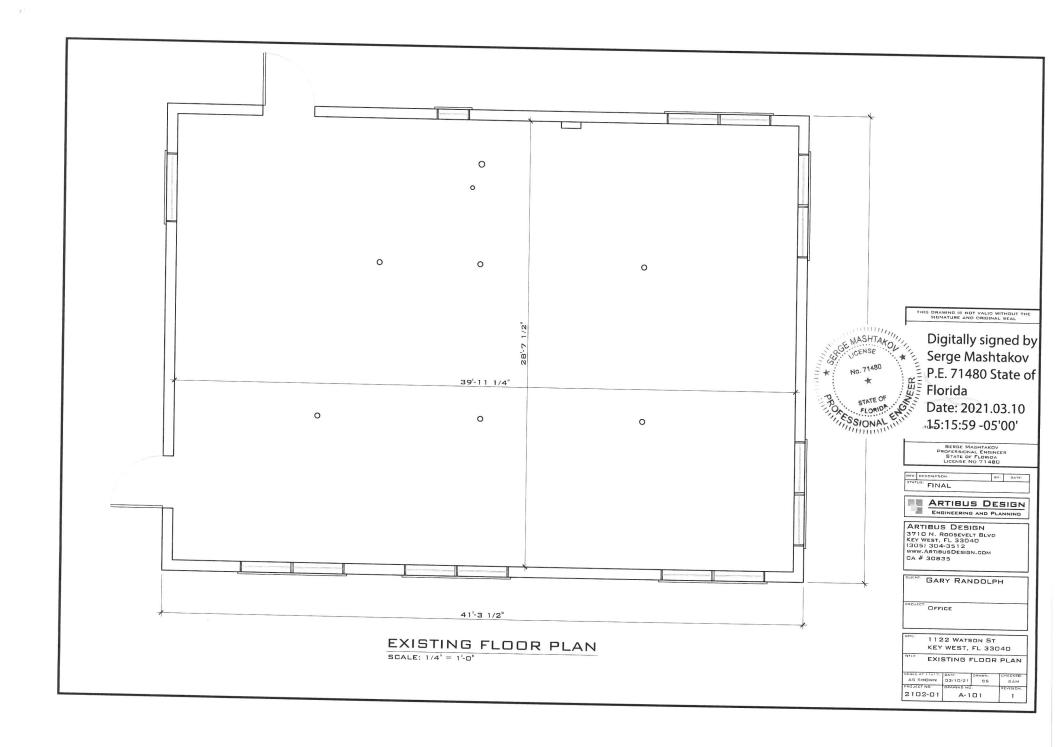


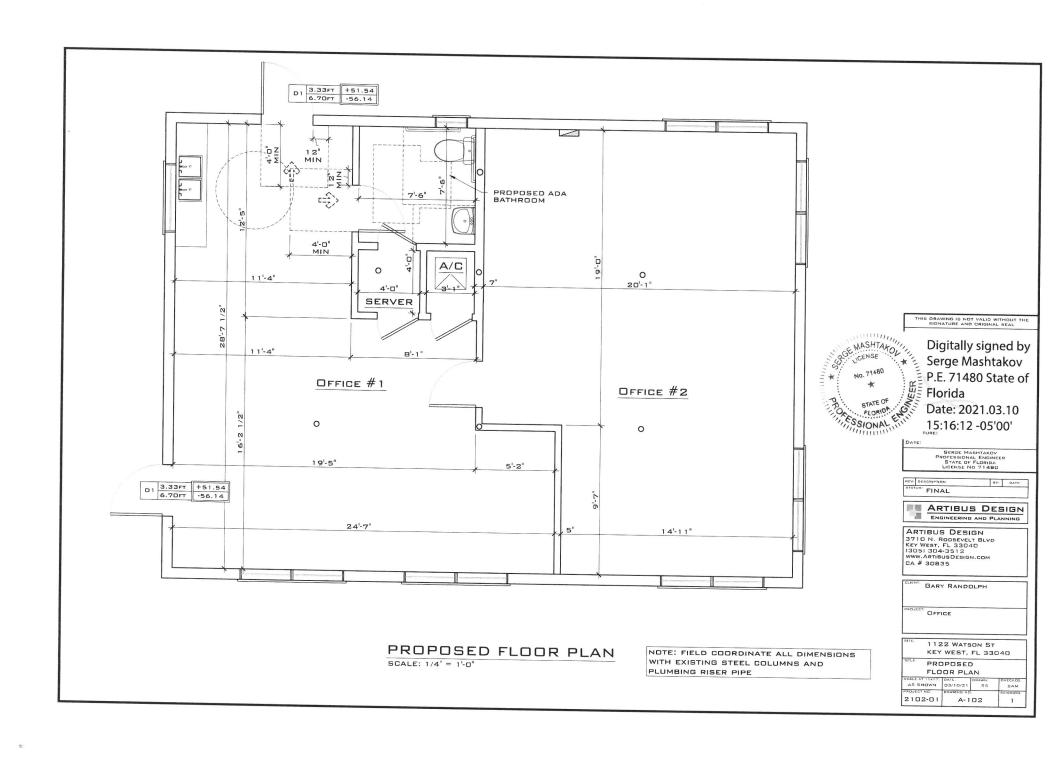
	GARY RANDOLPH	
PROJECT	OFFICE	

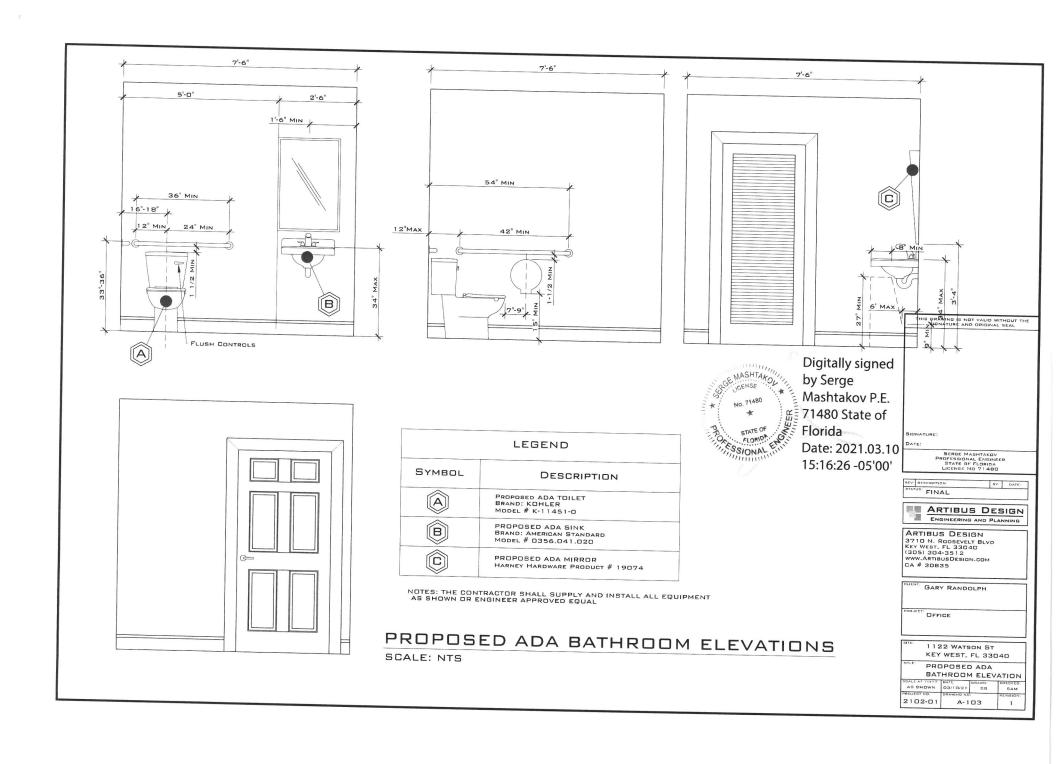
1122 WATSON ST

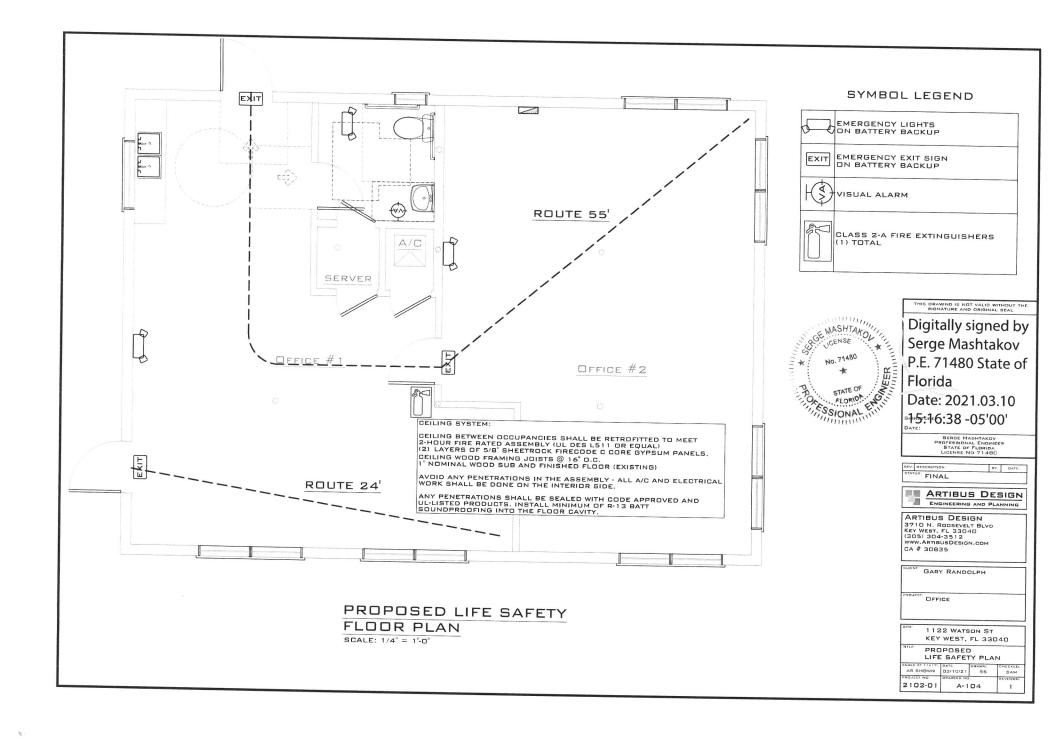
KEY WEST, FL 33040

HILE: NO	NOTES						
AS SHOWN	DATE: 03/10/21	DRAWN;	SAM				
2102-01	G-1		REVISION:				









#### DESIGN DATA:

1. APPLICABLE BUILDING CODE: FBC EXISTING BUILDING 7TH EDITION (2020)

2. APPLICABLE DESIGN LOADS: PER ASCI/SEI 7-16 FLOOR LIVE LOAD: 50 PSF ROOF LIVE LOAD: 20 PSF (300 LB CONC.) BASIC WIND SPEED: 180 MPH EXPOSURE: D STRUCTURAL CATEGORY: II

ASCE 24-14 FLOOD RESISTANT DESIGN AND CONSTRUCTION

LEVEL 2 ALTERATIONS

OCCUPANCY: MIXED USE MERCANTILE GROUP B (OFFICE), RESIDENTIAL R-2 (APARTMENTS UPSTAIRS)

MAXIMUM EMERGENCY EGRESS TRAVEL DISTANCE FBC TABLE 1017.2, OCCUPANCY B OR R, WITHOUT SPRINKLER SYSTEM: 200 FT

MAXIMUM ROUTE: ±55 FT

#### CONSTRUCTION TYPE:

TYPE II - B

EXISTING FBC TABLE 504.3 NO CHANGE CONSTRUCTION TYPE TYPE II - B TYPE II - B NO CHANGE MAX HEIGHT (FEET) < 55' 55'-0" NO CHANGE OCCUPANCY GROUP B GROUP B NO CHANGE MAX STORIES 2.0 3.0 NO CHANGE MAX AREA 2,472 SF 16,500 SF NO CHANGE

OCCUPANCY LOAD: PER TABLE 1004.5 FBC

AREA LOAD (PER 1004.5) REQ. EGRESS (PER 1005.3.2) PROVIDED NET

1.143 SF MAX 7 (1 PER 150 SQ FT) (7) X (0.20) = 1.4" WIDTH

7 PERSONS TOTAL

FBC TABLE 906.3(1) FIRE EXTINGUISHERS CLASS: 2-A MAXIMUM FLOOR AREA PER EXTINGUISHER: 3,000 SF MAXIMUM TRAVEL DISTANCE TO EXTINGUISHER: 75 FT

FIRE ALARM & DETECTION SYSTEMS: GROUP B

THE BUILDING SHALL NOT BE EQUIPPED WITH A FIRE ALARM & DETECTION SYSTEM

THIS DRAWING IS NOT VALID WITHOUT THE SIGNATURE AND ORIGINAL SEAL

ASHTAKOVIIII D. Digitally signed by Serge Mashtakov P.E. 71480 State of Florida Date: 2021.03.10 15:16:54 -05'00'

IGNATURE

PATE:

CE MASHTAKOL

女

STATE OF

FLORIOR

SSIONAL ...

SERGE MASHTAKOV
PROFESSIONAL ENGINEER
STATE OF FLORIDA
LICENSE NO 71480 BY: DATE:

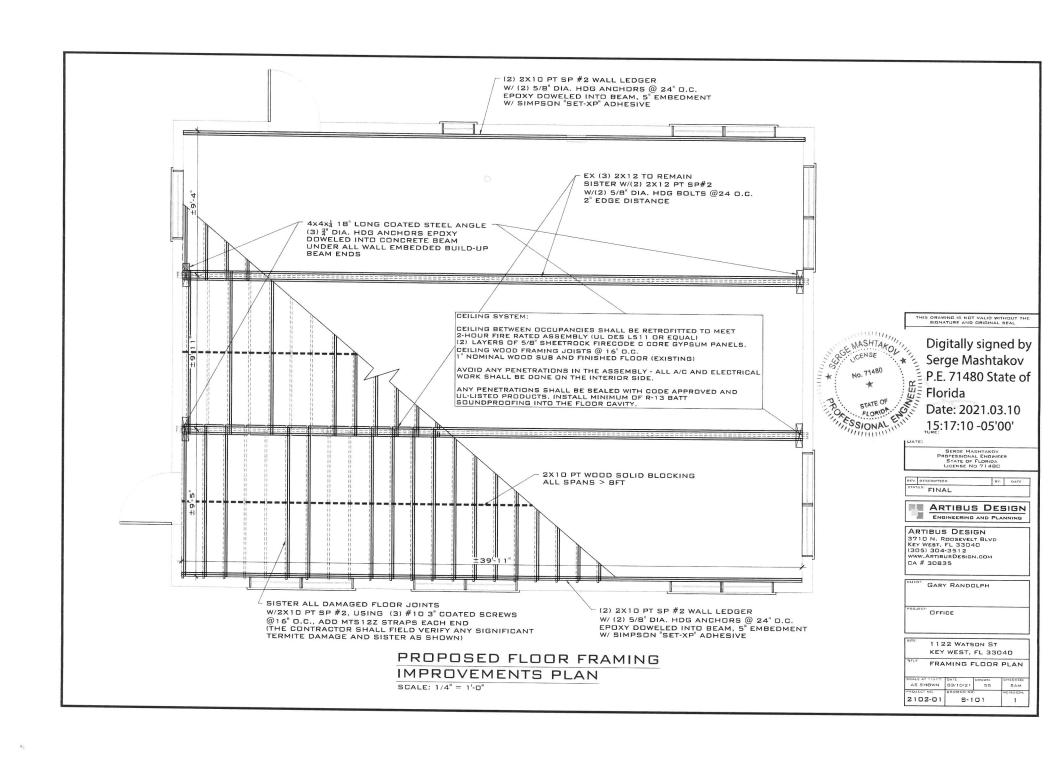
FINAL ARTIBUS DESIGN ENGINEERING AND PLANNING

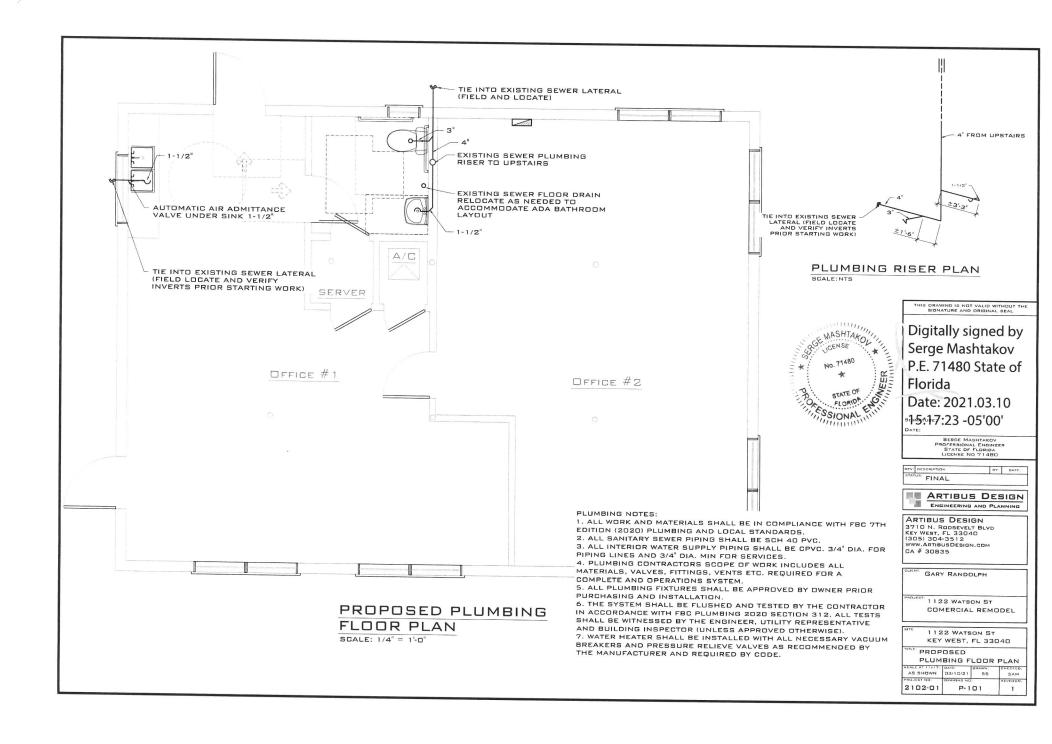
ARTIBUS DESIGN 3710 N. ROOSEVELT BLVD KEY WEST, FL 33040 (305) 304-3512 WWW.ARTIBUSDESIGN.COM CA # 30835

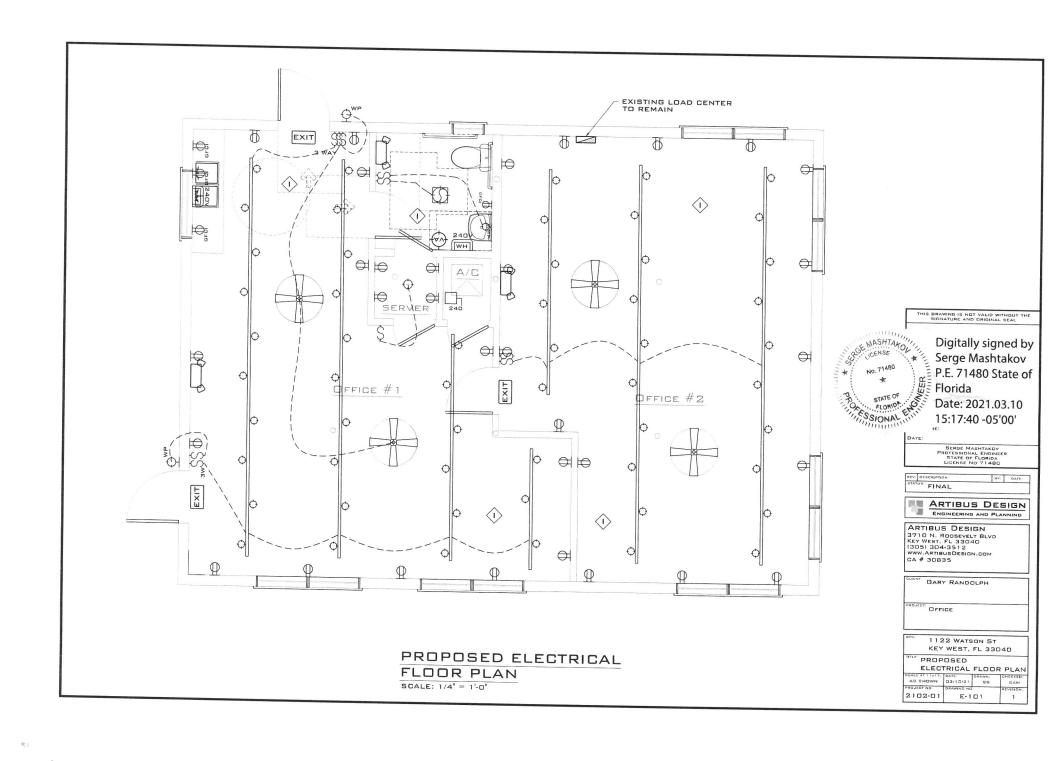
GARY RANDOLPH OFFICE

1122 WATSON ST KEY WEST, FL 33040 PROPOSED LIFE SAFETY PLAN

AS SHOWN 03/10/21 SS SAM 2102-01 A-104







	ELECTRICAL SYMBOL LEGEND										
Φ	20A/120V DUPLEX RECEPTACLE W/ GROUNDING	오	PHOTOCELL	1	$\overline{D}$						
Φ	20A/120V SINGLE RECEPTABLE W/ GROUNDING	<b>\$\dagger</b>	RECESSED LIGHT FIXTURE, SUBSCRIPT FOR FIXTURE GROUP DESIGNATION			CEILING FAN					
Ω	20A/120V SPLIT WIRED DUPLEX RECEPTACLE W/ GROUNDING	Φ^	CEILING MOUNT LIGHT FIXTURE, SUBSCRIPT FOR FIXTURE GROUP DESIGNATION								
∯ <sup>aFCI</sup>	2DA/12OV GROUND FAULT CIRCUIT INTERRUPTER DUPLEX OUTLET	₾^	WALL MOUNT LIGHT FIXTURE. SUBSCRIPT FOR FIXTURE GROUP DESIGNATION			CEILING FAN W/LIGHT					
∯ <sup>ĕFC</sup>	20A/120V GROUND FAULT CIRCUIT INTERRUPTER DUPLEX OUTLET W/ WATERPROOF COVER	Ŷwp	WALL MOUNT LIGHT FIXTURE WATERPROOFED, SUBSCRIPT FOR FIXTURE GROUP DESIGNATION			POWER PANEL.					
Φ	2DA/12OV FLOOR DUPLEX RECEPTACLE W/ GROUNDING	45	EMERGENCY LIGHT FIXTURE, RECHARGEABLE BATTERY TYPE		andth.	SWITCHBOARD					
Ŷ240v	SPECIAL PURPOSE OUTLET, SUBSCRIPT FOR IDENTIFICATION	⊗ <b>X</b>	CEILING MOUNT EXIT SIGN			CEILING MOUNT FLUORESCENT LIGHT					
\$.	SINGLE POLE SWITCH, SUBSCRIPT FOR FIXTURE GROUP DESIGNATION	Н⊗И	WALL MOUNT EXIT SIGN	Ų		FIXTURE, SUBSCRIPT FOR FIXTURE GROUP DESIGNATION					
<sub>2</sub> \$₄	2-WAY SWITCH, SUBSCRIPT FOR FIXTURE GROUP DESIGNATION	0	TWO SIDE EXIT SIGN	<u></u>		WALL MOUNT FLUORESCENT LIGHT FIXTURE, SUBSCRIPT FOR					
\$\$▲	3-WAY SWITCH, SUBSCRIPT FOR FIXTURE GROUP DESIGNATION	0	EXHAUST FAN			FIXTURE, SUBSCRIPT FOR FIXTURE GROUP DESIGNATION					
4\$ <sub>A</sub>	4-WAY SWITCH, SUBSCRIPT FOR FIXTURE GROUP DESIGNATION	0	EXHAUST FAN W/ LIGHT	E	PULL BO	JX					
<sub>۵</sub> \$ <sub>Α</sub>	DIMMER SWITCH, SUBSCRIPT FOR FIXTURE GROUP DESIGNATION	240	SERVICE RATED NON-FUSABLE DISCONNECT SWITCH	Ŧ	GROUND						
,\$ <u>,</u>	TIMER SWITCH, SUBSCRIPT FOR FIXTURE GROUP DESIGNATION	G	GENERATOR	<b>(</b> )	IONIZAT	ION SMOKE DETECTOR					
오	JUNCTION BOX, WALL MOUNT		TV CABLE OUTLET	<u>©</u>	CARBON MONOXIDE DETECTOR						
0	JUNCTION BOX. CEILING MOUNT	∇	TELEPHONE OUTLET		POWER COMPANY METER						
DB	DOOR BELL	<b>A</b>	TELEPHONE/DATA OUTLET	G	UTILITY	POLE					
240V WH	TANKLESS WATER HEATER	(WH)	WATER HEATER	D	STAIR L W/ DUSI	IGHT K TO DAWN SENSOR					
	<b>♦</b>	LBL MONO LAMP: FINISH: BULD:	THING SYSTEM  RALL SYSTEM  BRIDDAY  MS IO LAMP (6W LED)  MS IO LAMP (7W LED)  PRIOR TO GROEFING  LL	<b>@</b>	VISUAL INTERO DETECT (IF ANY	ALARM ONNECTED WITH SMOKE ORS AND FIRE ALARM					

#### NOTES:

- 1. ALL WORK SHALL BE PER NATIONAL ELECTRIC CODE, FBC 7TH EDITION (2020). LOCAL POWER COMPANY RULES AND ANY OTHER APPLICABLE STANDARDS. 2. DRAWINGS SHOWN ARE DIAGRAMMATIC IN NATURE AND WILL NOT SHOW ALL FITTINGS, BENDS AND ACCESSORIES REQUIRED FOR THE CONSTRUCTION. CONTRACTOR SHALL BE RESPONSIBLE FOR EVALUATING FIELD CONDITIONS PRIOR COMMENCING THE WORK
- 3. CONTRACTOR SHALL VERIFY AND TEST GROUNDING AND INSURE IT COMPLIES WITH
- 4. ELECTRICAL CONDUIT SHALL BE BEDDED IN COMPACTED CLEAN PEA-ROCK 6" ALL SIDES MINIMUM
- 5. ALL BACKFILL MATERIAL SHALL BE COMPACTED TO 95% OF STANDARD PROCTOR
- 6. ALL ELECTRICAL EQUIPMENT SHALL BE GROUNDED PER NEC.
- 7. ALL HARDWARE AND EQUIPMENT SHALL BE UL LABELED AND UV RATED FOR EXTERIOR USE.
- B. CONTRACTOR SHALL NOT CUT ANY STRUCTURAL MEMBERS WITHOUT PRIOR APPROVAL BY THE ENGINEER.
- 9. MINIMUM WIRE SIZES SHALL BE #12 THHN/THWN UNLESS OTHERWISE IS SPECIFIED.
- 10. ALL CONDUCTORS SHALL BE COPPER RUN IN GALVANIZED METALLIC CONDUITS UNLESS OTHERWISE IS SPECIFIED.
- 11. ALL PULL AND JUNCTION BOXES SHALL BE ACCESSIBLE AT ALL TIMES.
- 12. ALL CONDUCTORS SHALL BE RAN WITHOUT SPLICES.
- 13. ALL FIXTURES SHALL BE SUPPORTED IN ACCORDANCE WITH MANUFACTURER SPECIFICATIONS AND PER NEC.
- 14. SMOKE DETECTORS SHALL BE HARDWIRED AND HAVE BATTERY BACK-UP. INTERCONNECTION OF THE DETECTORS SHALL ALLOW ALL TO SOUND AT ONCE.
- 15. ALL BREAKERS SHALL BE COMBINATION AFCI UNLESS OTHERWISE IS PERMITTED BY THE LATEST NEC. 16. ALL RECEPTACLES IN BATHROOMS, KITCHEN AND GARAGE SHALL BE GROUND
- FAULT CIRCUIT INTERRUPTED TYPE (GFCI).
- 17. ALL DUTDOOR RECEPTACLES SHALL BE WATER AND TAMPERPROOF GFCI TYPE.
- 18. BRANCH CIRCUITS SHALL BE PROPERLY BALANCED. 19. ELECTRICAL CONTRACTOR SHALL COORDINATE HIS WORK WITH OTHER TRADES TO
- ELIMINATE CONFLICTS AND PROVIDE FUNCTIONAL SYSTEM. 20. FOUNDATION REINFORCEMENT SHALL BE BONDED WITH GROUNDING PER NEC.
- 21. ALL ELECTRICAL EQUIPMENT SHALL BE LOCATED ABOVE BASE FLOOD ELEVATION.
- 22. STYLES OF ALL ELECTRICAL FIXTURES, OUTLETS, SWITCHES SHALL BE REVIEWED AND APPROVED BY THE OWNER PRIOR ANY PURCHASING OR INSTALLATION.

THIS DRAWING IS NOT VALID WITHOUT THE SIGNATURE AND ORIGINAL SEAL SIGNATURE SERGE MASHTAKOV PROFESSIONAL ENGINEER STATE OF FLORIDA LICENSE NO 71480

BY: DATE: FINAL

ARTIBUS DESIGN ENGINEERING AND PLANNING

ARTIBUS DESIGN XTIO N. ROOSEVELT BLVD KEY WEST, FL 33040 (305) 304-3512 WWW.ARTIBUSDESIGN.COM CA # 30835

GARY RANDOLPH

OFFICE

1122 WATSON ST KEY WEST, FL 33040

ELECTRICAL NOTES

AS SHOWN 03/10/21 SS SAM 2102-01 E-102 1

SHTAKOLINI D GE MASHTAKOL STATE OF FLORIDA. SSIONAL ...

Digitally signed by Serge Mashtakov P.E. ≝ 71480 State of Florida Date: 2021.03.10 15:17:53 -05'00'

		L	□#,	EXISTING 200 AN	MPS	12	0/240 VOLT 30 s	SPAC	:E		
KVA	WIRE	POLE		DESCRIPTION	CKT	CKT	DESCRIPTION	BRK		WIRE	KVA
1.0	12	1	15	OFFICE #1 LIGHTS	D 1	02	EVAPORATOR (A/C)	30*	2	6	5.0*
2.0	12	1	20	OFFICE #1 REC. #1	03	04	<b>+</b>	1	1	1	
2.0	12	1	20	OFFICE #1 REC. #1	05	06	CONDENSER (A/C)	40*	2	6	8.0*
2.0	12	1	20	SERVERS REC.	07	08	<b>\</b>	1	1	1	
1.5	12	1	20	REFRIGERATOR	09	10	ECOSMART POU 3.5 WATER HEATER #1	30	1	10	3.5
1.5	12	1	20	SMALL APPLIANCE #1	11	12	ECOSMART POU 3.5 WATER HEATER #1	30	1	10	3.5
1.5	12	1	20	SMALL APPLIANCE #2	13	14	EMERGENCY LIGHTS	1.0	1	12	1.0
1.0	12	1	15	OFFICE #2 LIGHTS	15	16	EXTERIOR LIGHTS	1.0	1	12	1.0
2.0	12	1	20	OFFICE #2 REC. #1	17	18	BATHROOM LIGHTS	1.0	1	12	1.0
2.0	12	1	20	OFFICE #2 REC. #1	19	20	SPACE	-	-	-	
-	-	-	-	SPACE	21	22	SPACE	-	-	-	
-	-	-	-	SPACE	23	24	SPACE	-	-	-	
-	-	-	-	SPACE	25	26	SPACE	-	-		
-	-	-	-	SPACE	27	28	SPACE	-	-	-	-
-	-	-	-	SPACE	29	30	SPACE	-	-		
16.5	SUBT	OTAL									

NOTES: ALL WIRING SHALL BE SINGLE PHASE T.H.W. COPPER IN

E.M.T. OR CONDUIT (FOR EXPOSED) \* ALL BREAKER SIZES SHALL BE COORDINATED WITH FINAL EQUIPMENT REQUIREMENTS.

29.2 KVA \* 1000 / 240V = 121.67 AMPS 30 CIRCUIT 200 AMP PANEL



FIRST 10 KVA @ 100% DEMAND 16.5 KVA @ 40% DEMAND 6.6 Digitally signed by DEMAND 16.2 Serge Mashtakov A/C DEMAND 13.0 P.E. 71480 State of Florida TOTAL DEMAND 29.2

SUBTOTAL

TOTAL

23.0

39.5

10.0

Date: 2021.03.10 15:18:08 -05'00'

SERGE MASHTAKOV
PROFESSIONAL ENGINEER
STATE OF FLORIDA
LICENSE NO 71480

FINAL ARTIBUS DESIGN ENGINEERING AND PLANNING

ARTIBUS DESIGN
3710 N. RODSEVELT BLVD
KEY WEST, FL 33040
(305) 304-3512
www.ARTIBUSDESIGN.COM
CA # 30835

GARY RANDOLPH

OFFICE

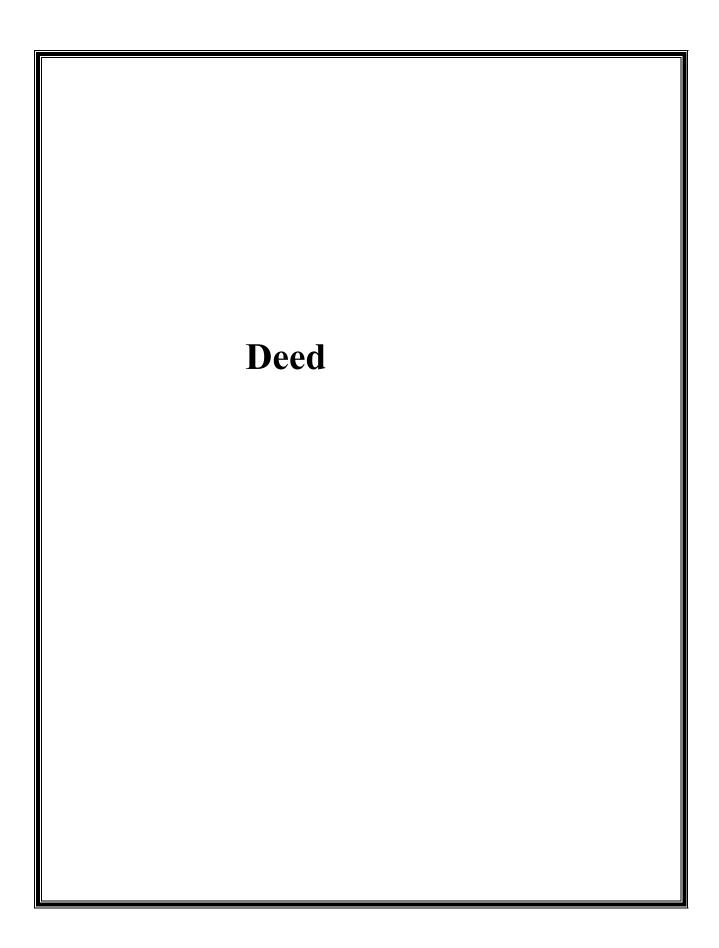
1122 WATSON ST KEY WEST, FL 33040

LOAD CENTER AS SHOWN 03/10/21 SS SAM 2102-01 E-103









MONROE COUNTY OFFICIAL RECORDS

This Document Prepared By and Return to: JOHN M. SPOTTSWOOD, JR., ESQ. SPOTTSWOOD, SPOTTSWOOD & SPOTTSWOOD 500 FLEMING STREET KEY WEST, FL 33040

FILE #1233188 BK#1693 PG#504

> RCD May 03 2001 11:53AM DANNY L KOLHAGE, CLERK

> > DEED DOC STAMPS 3675.00 05/03/2001 DEP CLK

Parcel ID Number:

Warranty Deed

MONROE COUNTY OFFICIAL RECORDS

Made this 2nd day of May , 2001 A.D., Between RAMON GOMEZ and RAQUEL GOMEZ, husband and wife

of the County of Miami-Dade State of Florida , grantors, and KEY WEST TREASURE EXHIBIT, INC., a corporation existing under the laws of the State of Florida whose address is: 200 Greene Street, Key West, FL 33040

of the County of Monroe

State of Florida

, grantee.

Witnesseth that the GRANTORS, for and in consideration of the sum of

DOLLARS, and other good and valuable consideration to GRANTORS in hand paid by GRANTEE, the receipt whereof is hereby acknowledged, have granted, bargained and sold to the said GRANTEE and GRANTEE'S heirs, successors and assigns forever, the following described land, situate, lying and being in the County of Monroe State of Florida

On the island of Key West, known on Wm. A. Whitehead's Map, delineated in Feb. 1829, as a Part of Tract 13 but now better known as Lot Eleven (11) of Square Six (6) of said Tract Thirteen (13) according to Geo. G. Watson's Subdivision of Part of said Tract 13, recorded in Book "I" of Deeds of Monroe County, Fla. Records on Page 209; Commencing at a point 53 feet, 4-4/5 inches from the corner of Catherine and Watson Streets, and running thence along Watson Street in a Northwesterly direction 53 feet, 4-4/5 inches; thence at right angles in Southwesterly direction 108 feet, 6 inches; thence at right angles in a Southeasterly direction 53 feet, 4-4/5 inches; thence at right angles in a Northeasterly direction 108 feet, 6 inches to the place of beginning.

Subject to conditions, limitations, restrictions and easements of record and taxes for the year 2001 and subsequent years.

and the grantors do hereby fully warrant the title to said land, and will defend the same against lawful claims of all persons whomsoever. In Witness Whereof, the grantors have hereunto set their hands and seals the day and year first above written. Signed, sealed and delivered in our presence:

JOHN M. SPOTTSWOOD, JR. Printed Name:

Witnes

Printed Name: ROBIN R. GEDMIN Witness

amon RAMON GOMEZ

P.O. Address: 12520 S.W. 249 Terrace, Miami, FL 33032

P.O. Address: 12520 S.W. 249 Terrace, Miami, FL 33032

RAQUEL GOMEZ

STATE OF Florida COUNTY OF Monroe

The foregoing instrument was acknowledged before me this 2nd day of May RAMON GOMEZ and RAQUEL GOMEZ, husband and wife

, 2001 by


who are personally known to me or who have produced their Florida driver's license as identification

Notary Public

Robin R. Gedmin MY COMMISSION # CC794170 EXPIRES April 1, 2003 BONDED THRU TROY FAIN INSURANCE, INC.

01-13437-JR

Laser Generated by © Display Systems, Inc., 2000 (863) 763-5555 Form FLWD-1



### 

#### Disclaimer

The Monroe County Property Appraiser's office maintains data on property within the County solely for the purpose of fulfilling its responsibility to secure a just valuation for ad valorem tax purposes of all property within the County. The Monroe County Property Appraiser's office cannot guarantee its accuracy for any other purpose. Likewise, data provided regarding one tax year may not be applicable in prior or subsequent years. By requesting such data, you hereby understand and agree that the data is intended for ad valorem tax purposes only and should not be relied on for any other purpose.

By continuing into this site you assert that you have read and agree to the above statement.

#### Summary

Parcel ID 00031840-000000 Account# 1032620 Property ID 1032620 Millage Group 10KW

Location Address 1122 WATSON St, KEY WEST

Legal Description KW G G WATSON SUB I-209 LOT 11 SQR 6 TR 13 OR86-431 OR1412-

2248/49Q/C OR1693-504(LG)

(Note: Not to be used on legal documents.)

Neighborhood

**Property Class** Subdivision

MULTI FAMILY LESS THAN 10 UNITS (0800)

Sec/Twp/Rng 05/68/25 Affordable

Housing



#### Owner

KEY WEST TREASURE EXHIBIT INC 1200 4th St # 582

Key West FL 33040

#### Valuation

		2020	2019	2018	2017	2016
+	Market Improvement Value	\$653,030	\$644,070	\$537,451	\$552,807	\$473,085
+	Market Misc Value	\$1,828	\$1,828	\$1,828	\$1,828	\$1,828
+	Market Land Value	\$425,311	\$421,279	\$374,918	\$374,918	\$555,279
=	Just Market Value	\$1,080,169	\$1,067,177	\$914,197	\$929,553	\$1,030,192
=	Total Assessed Value	\$1,080,169	\$1,005,617	\$914,197	\$929,553	\$874,789
-	School Exempt Value	\$0	\$0	\$0	\$0	\$0
=	School Taxable Value	\$1,080,169	\$1,067,177	\$914,197	\$929,553	\$1,030,192

#### Land

Land Use	Number of Units	Unit Type	Frontage	Depth
MULTI RES DRY (080D)	5,678.00	Square Foot	52.3	108.5

#### **Buildings**

**Building ID** 2500 **Exterior Walls** C.B.S. Style 2 STORY ON GRADE Year Built 1948 **Building Type** S.F.R. - R1/R1 **EffectiveYearBuilt** 2006 Gross Sq Ft 2520 Foundation **CONCR FTR** Finished Sq Ft 2520 Roof Type GABLE/HIP Stories 2 Floor **Roof Coverage METAL** Condition **AVERAGE** Flooring Type CONC ABOVE GRD Perimeter 288 **Heating Type** FCD/AIR DUCTED **Functional Obs** Bedrooms **Economic Obs Full Bathrooms** Depreciation % 16 Half Bathrooms 0 Interior Walls DRYWALL Grade 550 Number of Fire PI

Code Description Sketch Area Finished Area Perimeter FLA FLOORLIVAREA

2.520 2.520

	Descr	ption	Sket	tch Area	Finished Are	a Peri	meter			
TOTAL			2,52	0	2,520	0		=		
Building ID	25	01				Exterior	Walle	ABOVE AVERAG	EWOOD	
Style	25	TORY ELE	V FOUNDATIO	N		Year Bui		1928	E WOOD	
<b>Building Ty</b>	pe M.	F R2 / R2					YearBuilt	2011		
Gross Sq Ft	27	24				Foundat		WD CONC PADS		
Finished Sc	Ft 18	40				Roof Typ	e	GABLE/HIP	j	
Stories		loor				Roof Cov	erage	METAL		
Condition		ERAGE				Flooring		CONC S/B GRND	)	
Perimeter	26	4				Heating '		FCD/AIR DUCTE	D	
Functional						Bedroom	ıs	2		
Economic C						Full Bath	rooms	3		
Depreciation						Half Bath	rooms	0		
Interior Wa	alls W	LL BD/WI	D WAL			Grade		550		
						Number		0		
Code	Descri	otion	Sketo	ch Area	Finished Area	Perir	neter			
FLA	FLOOI	LIVAREA	1,840	)	1,840	264				
OPU	OP PR	UNFIN LL	444		0	98				
OUU	OP PR	UNFIN UL	108		0	46				
OPF	OP PR	CHFINLL	320		0	138				
OUF	OP PR	HFINUL	12		0	14				
TOTAL			2,724	l	1,840	560		•		
ard Items										
Description	n		Year I	Built	Roll Yea	ar	Quanti	tv I	Jnits	Grade
CH LINK FI	ENCE		1964		1965		1		1184 SF	
CONC PAT	10		1984		1985		1			1
00,101711	,,,		1704		1705		1	1	192 SF	2
les										
				Instrume	ent Number	Deed Book	Deed Pa	ge Sale Qualif		
Sale Date	Sale P	ice ins	strument	IIISU UIIIE	munumber	Deed Book				Vacant or Improv

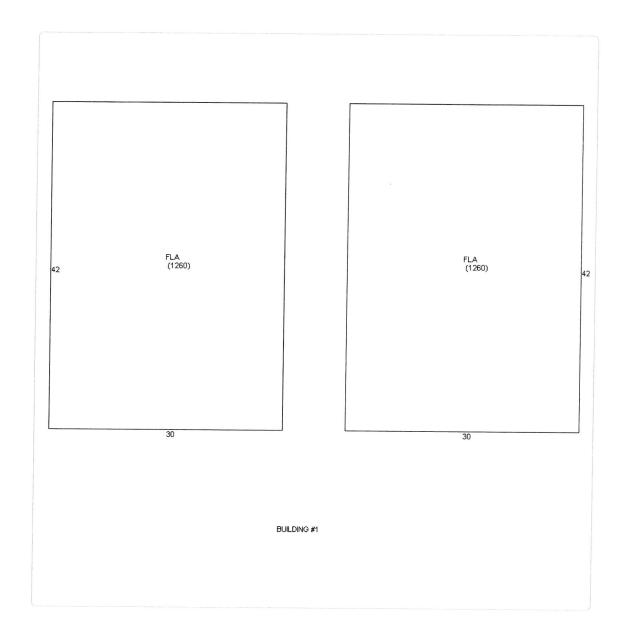
	_			ite	
$\mathbf{r}$	ρ	r	m	IT	_

Permit Type	Amount \$	Date Completed \$	Date Issued	Number <b>♦</b>	
Residential	\$0		5/11/2021	21-0221	
Residential	\$85,000		5/11/2021	21-1040	
Residential	\$0		5/11/2021	21-1276	
Residential	\$6,000	1/5/2021		20-2887	
Residential	\$16,000			20-3451	
Residential	\$10,500	9/26/2018	5/20/2018	18-484	
Residential	\$31,500	4/8/2012	10/7/2011	11-3699	
Residential	\$3,000	11/22/2004	9/11/2003	03-2910	
Residential	\$3,500	12/26/2001	8/22/2001	0102890	
Residential	\$200	7/1/1995	4/1/1995	E951291	
	Residential Residential Residential Residential Residential Residential Residential Residential Residential	\$0 Residential \$85,000 Residential \$6,000 Residential \$16,000 Residential \$10,500 Residential \$31,500 Residential \$3,000 Residential \$3,500 Residential	Completed	♦         Completed ♦         ♦         ♦           5/11/2021         \$0         Residential           5/11/2021         \$85,000         Residential           5/11/2021         \$0         Residential           1/12/2021         \$6,000         Residential           1/12/2021         \$16,000         Residential           5/20/2018         9/26/2018         \$10,500         Residential           10/7/2011         4/8/2012         \$31,500         Residential           9/11/2003         11/22/2004         \$3,000         Residential           8/22/2001         12/26/2001         \$3,500         Residential	

#### View Tax Info

View Taxes for this Parcel

Sketches (click to enlarge)





#### **Photos**





Мар



#### **TRIM Notice**

2020 TRIM Notice (PDF)

2020 Notices Only

 $\textbf{No data available for the following modules:} \ Commercial \ Buildings, \ Mobile \ Home \ Buildings, \ Exemptions.$ 

The Monroe County Property Appraiser's office maintains data on property within the County solely for the purpose of fulfilling its responsibility to secure a just valuation for ad valorem tax purposes of all property within the County. The Monroe County Property Appraiser's office cannot guarantee its accuracy for any other purpose. Likewise, data provided regarding one tax year may not be applicable in prior or subsequent years. By requesting such data, you hereby understand and agree that the <a href="User-Privacy Policy GDPR Privacy Notice">User Privacy Notice</a>

Developed by

Schneider
GEOSPATIAL

Last Data Upload: 6/15/2021 2:51:29 AM

Version 2.3.125