

Historic Architectural Review Commission Staff Report for Item 14

To: Chairman Bryan Green and Historic Architectural Review Commission

Members

From: Kathleen McDonald, MHP

Historic Preservation Planner II

Meeting Date: August 24, 2021

Applicant: Raymond and LeeAnn Grundhoefer

Address: #1009 South Street

Description of Work:

Demolition of existing decking and gazebo structure.

Site Facts:

The site under review is located on the Northeast corner of South and Grinnell Streets. According to our survey, the structure on site is historic circa 1933, but is considered non-contributing. The 1948 and 1962 Sanborn maps show that the house originally had a U-shaped porch. The historic 1965 photo indicates that the U-shaped porch was enclosed sometime between 1962 and 1965. There is currently a non-historic gazebo structure and a wood deck at the Southwest corner of the property.

Ordinances Cited on Review:

- Section 102-217 (3), demolition for non-historic or non-contributing structures of the Land Development Regulations.
- Section 102-218 (b), Criteria for demolitions.

Staff Analysis:

The Certificate of Appropriateness under review proposes the demolition of an existing deck and non-historic gazebo structure at the Southwest corner of the property at 1009 South Street. The demolition would also include an existing porch at the rear of the house. Construction of an L-shaped front porch, a new pool, and a new deck are proposed as part of this application.

It is staff's opinion that the request for the demolition of the existing decking and non-historic gazebo and porch structures shall be based on the demolition criteria of Chapter 102 Section 218(b) of the LDR's. The criteria state the following;

- b) The historic architectural review commission shall not issue a certificate of appropriateness that would result in:
 - (1) Removing buildings or structures that are important in defining the overall historic character of a district or neighborhood so that the character is diminished;
 - It is staff's opinion that the removal of the existing structures will not have a negative effect on the character of the surrounding neighborhood.
 - (2) Removing historic buildings or structures and thus destroying the historic relationship between buildings or structures and open space;
 - The structures under review for demolition are not historic.
 - (3) Removing an historic building or structure in a complex; or removing a building façade; or removing a significant later addition that is important in defining the historic character of a site or the surrounding district or neighborhood;
 - The structures under review are not significant later additions, and they have not acquired historic significance that is important to the site or surrounding district.
 - (4) Removing buildings or structures that would otherwise qualify as contributing, as set forth in section 102-62(3).
 - It is staff's opinion that the structures in question will not qualify as contributing elements to the site or to the historic district in the near future.

It is staff's opinion that the Commission can review the request for demolition. If approved, this will be the only required reading for demolition.

APPLICATION

HARC MAJOR PROJECTS CERTIFICATE OF APPROPRIATENESS

\$420 NON-REFUNDABLE BASE APPLICATION FEE - OTHER FEES MAY BE APPLICABLE Rev 12/14/2020 ET



City of Key West 1300 White Street Key West, Florida 33040

HARC COA#	REVISION #	INITIAL & DATE
2021-0042		
FLOOD ZONE	ZONING DISTRICT	BLDG PERMIT #

A PRE-APPLICATION MEETING WITH HARC STAFF IS REQUIRED PRIOR TO SUBMITTAL

ADDRESS OF PROPOSED PROJECT:	1009 South St. Key West FL 33040
NAME ON DEED:	Raymond and Leafin Grundhoeter 858-204-2528
OWNER'S MAILING ADDRESS:	1009 South St. Pay-Grundhoeferio
	Key West, FL 33040 hotmail.com
APPLICANT NAME:	Raymond and Leston Grundhover Sty -204-258
APPLICANT'S ADDRESS:	1009 South St. EMAIL Grundhoeser @
	Key West FL 33-40 hotmail. com
APPLICANT'S SIGNATURE:	DATE 7/24/2, 7-22-2,
ANY PERSON THAT MAKES CHANGES	TO AN APPROVED CERTIFICATE OFAPPROPRIATENESS MUST SUBMIT A NEW APPLICATION.
PUNISHABLE PER SECTION 775.082 OR DESCRIBED IN THE APPLICATION SHALL APPLICANT FURTHER STIPULATES THAT DESCRIPTION OF WORK, AS DESCRIBED AND THE SUBMITTED PLANS, THE AFORE PROJECT INCLUDES: REPLACEMENT OF PROJECT INVOLVES A CONTRIBUTING SET	S OR HER OFFICIAL DUTY SHALL BE GUILTY OF A MISDEMEANOR OF THE SECOND-DEGRE 775.083. THE APPLICANT FURTHER HEREBY ACKNOWLEDGES THAT THE SCOPE OF WORK A BE THE SCOPE OF WORK THAT IS CONTEMPLATED BY THE APPLICANT AND THE CITY. THE SHOULD FURTHER ACTION BE TAKEN BY THE CITY FOR EXCEEDING THE SCOPE OF THE HEREIN, AND IF THERE IS CONFLICTING INFORMATION BETWEEN THE DESCRIPTION OF WOR MENTIONED DESCRIPTION OF WORK SHALL BE CONTROLLING. OF WINDOWS RELOCATION OF A STRUCTURE ELEVATION OF A STRUCTURE INVOLVES A HISTORIC STRUCTURE: YES NO TIS INDIVIDUALLY LISTED ON THE NATIONAL REGISTER: YES NO
DETAILED PROJECT DESCRIPTIO	N INCLUDING MATERIALS, HEIGHT, DIMENSIONS, SQUARE FOOTAGE, LOCATION, ETC.
GENERAL: Encling a	ourch on the South and west Sides of the
buildire. Improvin	g the amount of Impervious surface and
lessening the total	1 building coverage. Also inclalling a pool
that will still in	mprove surface ratio
MAIN BUILDING: Acding a	parch on the South are West Sides of the
building.	
30, 6, 7	
DEMOLITION (PLEASE FILL OUT AND AT	TACH DEMOLITION APPENDIX):
Demolishing rear	decking and overhang. All area is behind
the house	and is not viewable from the street.
JUL 2 3 2021	Page 1 of 2
RV. M	

APPLICATIONS MUST BE SUBMITTED IN PERSON WITH HARD COPIES BY 3PM ON THE SCHEDULED DEADLINE PLEASE SEND AN ELECTRONIC COPY OF ALL DOCUMENTS CITY_HARC@CITYOFKEYWEST-FL.GOV

ACCESSORY STRUCTUR	RE(S): We are just	building a porch and	10001.
	<u> </u>	V	
PAVERS:		FENCES:	
Pool decking	7854ft.	HARC approved for	nces.
		1	
DECKS:		PAINTING:	
	Concrete Slab For	white on parch and.	fences
pool Seck	_	1	
SITE (INCLUDING GRADING, FILL, TREES, ETC):		POOLS (INCLUDING EQUIPMENT):	
Landscapin	y tofillin	Yes 152 sqft. bad	< half
	1	of property fifer,	heater
ACCESSORY EQUIPMENT	T (GAS, A/C, VENTS, ETC):	OTHER:	
N/P		NA	
('		1 / /-	
OFFICIAL USE ONLY:	HARC COM	MISSION REVIEW	EXPIRES ON:
MEETING DATE:	APPROVEDNOT APPROVED _	DEFERRED FOR FUTURE CONSIDERATION	INITIAL:
MEETING DATE:			INITIAL:

OFFICIAL USE ONLY:	HARC COMMISSION REVIEW	EXPIRES ON:
MEETING DATE:		INITIAL:
	APPROVEDNOT APPROVEDDEFERRED FOR FUTURE CONSIDERATION	
MEETING DATE:	ADDDOVED NOT ADDDOVED	INITIAL:
145571110 0 175	APPROVEDNOT APPROVEDDEFERRED FOR FUTURE CONSIDERATION	
MEETING DATE:	APPROVEDNOT APPROVEDDEFERRED FOR FUTURE CONSIDERATION	INITIAL:
REASONS OR CONDITIONS:		
OTAFF DEVIEW COMMENTS		
STAFF REVIEW COMMENTS:		
SIROT DE LOUIS		
FIRST READING FOR DEMO:	SECOND READING FOR DEMO:	
HARC STAFF SIGNATURE AND DA	ATE: HARC CHAIRPERSON SIGNATURE AND DATE:	

THIS APPLICATION MAY BE REVIEWED BY PLANNING DEPARTMENT STAFF.

HARC Certificate of Appropriateness: Demolition Appendix

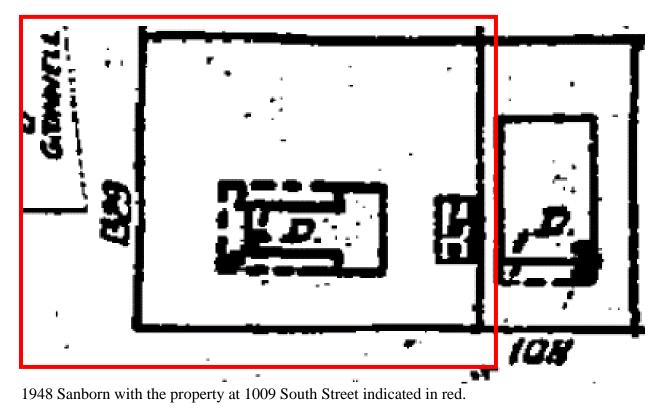


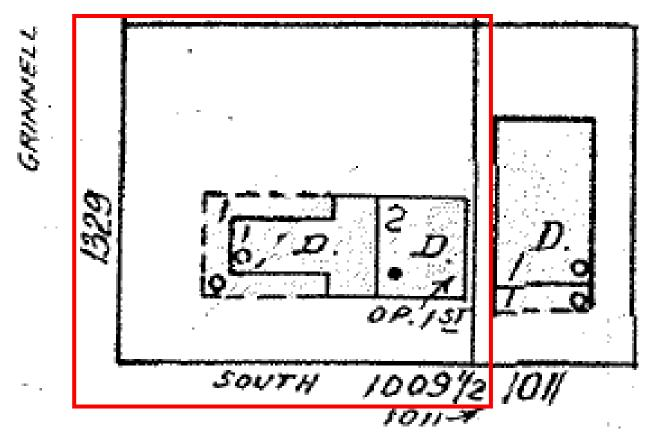
INITIAL & DATE
BLDG PERMIT #

ADDRESS OF PROPOSED PROJECT: PROPERTY OWNER'S NAME: APPLICANT NAME:	Raymond and L Raymond and L	St. Key Wes	+ F1 33040
	Raymond and L		1 600 000
APPLICANT NAME:		ecAnn Grun	idhoefer
	Raymond and	LeeAnn Gru	ndhloefer
Appropriateness, I realize that this projec	and that the work shall conform to all app of will require a Building Permit approval I plication. I also understand that any chan	plicable laws of this jurisdiction	a. By receiving a Certificate of the work outlined above and that a
PROPERTY OWNER'S SIGNATURE	ansi	7/22/21	7-22-21 GrandhocTe DATE AND PRINT NAME
	DETAILED PROJECT DESCRIPTION	ON OF DEMOLITION	
Demolishing read	- deckand overhan	for All arra	is behind
	•		
CRITERIA	FOR DEMOLITION OF CONTRIBUTIN	IG OR HISTORIC STRUCTI	JRES:
Before any Certificate of Appropriate nust find that the following requirem	eness may be issued for a demolition	on request, the Historic Ar nment on each criterion tha	chitectural Review Commission at applies);
I) If the subject of the application is a correvocably compromised by extreme defined by the control of the control	contributing or historic building or structueterioration or it does not meet any of the	ure, then it should not be der	molished unless its condition is
(a) The existing condition of	of the building or structure is irrevocably	compromised by extreme d	leterioration.
2) Or explain how the building or structu	ure meets the criteria below:		I

(b) Is not specifically associated with events that have made a significant contribution to local, state, or national history.
(c) Has no significant character, interest, or value as part fo the development, heritage, or cultural characteristics of the cit state or nation, and is not associated with the life of a person significant in the past.
(d) Is not the site of a historic event with significant effect upon society.
(e) Does not exemplify the cultural, political, economic, social, or historic heritage of the city.
(f) Does not portray the environment in an era of history characterized by a distinctive architectural style.
(g) If a part of or related to a square, park, or other distinctive area, nevertheless should not be developed or preserved according to a plan based on the area's historic, cultural, natural, or architectural motif.
and a second street of the second street, reducing of distribution information.
(h) Does not have a unique location or singular physical characteristic which represents an established and familiar visual

as provided in Section 102-218 of the Land Development Regulations and Chapter 14 of the Code of Ordinances.
(i) Has not yielded, and is not likely to yield, information important in history.
CRITERIA FOR DEMOLITION OF NON-CONTRIBUTING OR NON-HISTORIC STRUCTURES:
The following criteria will also be reviewed by the Historic Architectural Review Commission for proposed demolitions. The Commission shall not issue a Certificate of Appropriateness that would result in the following conditions (please review an comment on each criterion that applies);
(1) Removing buildings or structures that are important in defining the overall historic character of a district or neighborhood so that the character is diminished.
The area to be demolished is behind the building. No character is diminished.
(2) Removing historic buildings or structures and thus destroying the historic relationship between buildings or structures and open space.
We are not removing carythough is horici
(3) Removing an historic building or structure in a complex; or removing a building facade; or removing a significant later addition that is important in defining the historic character of a site or the surrounding district or neighborhood.
The area being removed is not a defining historic characteristic.
, , , , , , , , , , , , , , , , , , , ,
(4) Removing buildings or structures that would otherwise qualify as contributing.
The area is not contributing.
'





1962 Sanborn with the property at 1009 South Street indicated in red.

PROJECT PHOTOS



1965 photo of the house at 1009 South Street.



Outside Property Looking Northwest



Outside Property Looking North Towards the Corner



Outside Property Looking East





Inside Property Front Yard Looking Northwest



Inside Property Front Yard Looking North

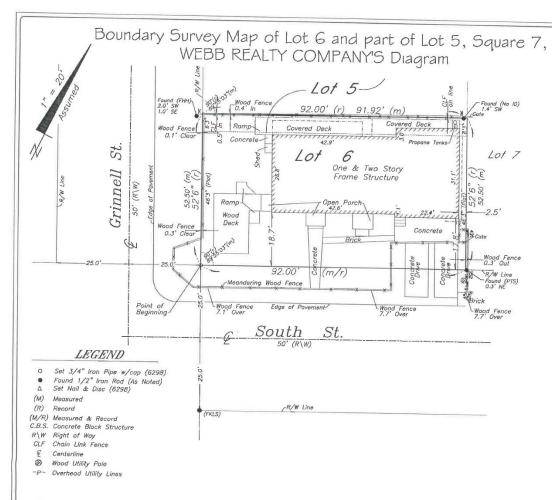


Inside Property Front Yard Looking West





Inside West Side of Property Looking South



NOTES:

- NOTES:

 1. The legal description shown hereon was furnished by the client or their agent. This survey does not determine or imply ownership.

 2. Underground foundations and utilities were not located.

 3. All angles are 90° (Measured & Record) unless otherwise noted.

 4. Street address: 1009-1009 1/2 South Street, Key West, FL.

 5. This survey is not valid without the signature and the original raised seal of a Florida licensed surveyor and mapper. This survey is not valid without the signature and the original raised seal of a Florida licensed surveyor and mapper. Lands shown hereon were not abstracted for rights—of—way, easements, ownership, or other instruments of record.

 North Arrow is assumed and based on the legal description.


- Date of field work: August 22, 2019 Ownership of fences is undeterminable, unless otherwise noted.
- 10. Adjoiners are not furnished.

BOUNDARY SURVEY OF: On the Island of Key West, known as William Whitehead's map, delineated in February, A.D. 1829, as part of Tract 18, but better known as Lot 6 and part of Lot 5, of Square Seven, according to the Webb Realty Company's diagram of said Tract 18, recorded in Plat Book 1, Page 42, of the Public Records of Monroe County, Florida, commencing at the corner of Grinnell and South Streets and running thence along the line of South Street in a Northeasterly direction 92 feet; thence at right angles in a Northwesterly direction 52 feet, 6 inches; thence at right angles in a Southeasterly direction 92 feet out to Grinnell Street; thence at right angles along the line of Grinnell Street in a Southeasterly direction 52 feet, 6 inches to the Point of Beginning.

BOUNDARY SURVEY FOR: Christopher J. Rounds and Patrick T. Hegarty; Branch Banking and Trust; Oropeza Stones Cardenas, PLLC;

Old Republic National Title Insurance Company;

I HEREBY CERTIFY that this survey was made under my responsible charge and meets the Standard of Practice as set forth by the Florida Board of Professional Surveyors & Mappers in Chapter 5J-17, Florida Administrative Code, pursuant to Section 472.027, Florida Statutes.




THIS SURVEY IS NOT ASSIGNABLE



PROPOSED DESIGN

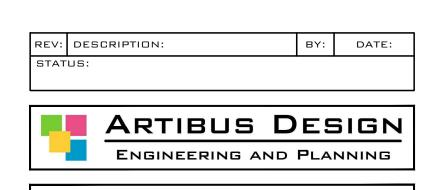
REQUEST FOR HARC APPROVAL 1009 SOUTH STREET



SITE LOCATION

PROJECT LOCATION: 1009 SOUTH STREET KEY WEST, FL 33040

CLIENT:
RAYMOND GRUNDHOEFER



ARTIBUS DESIGN

3710 N. ROOSEVELT BLVD KEY WEST, FL 33040 (305) 304-3512 www.ARTIBUSDESIGN.COM CA # 30835

RAYMOND GRUNDHOEFER

PROJECT: 1009 SOUTH STREET

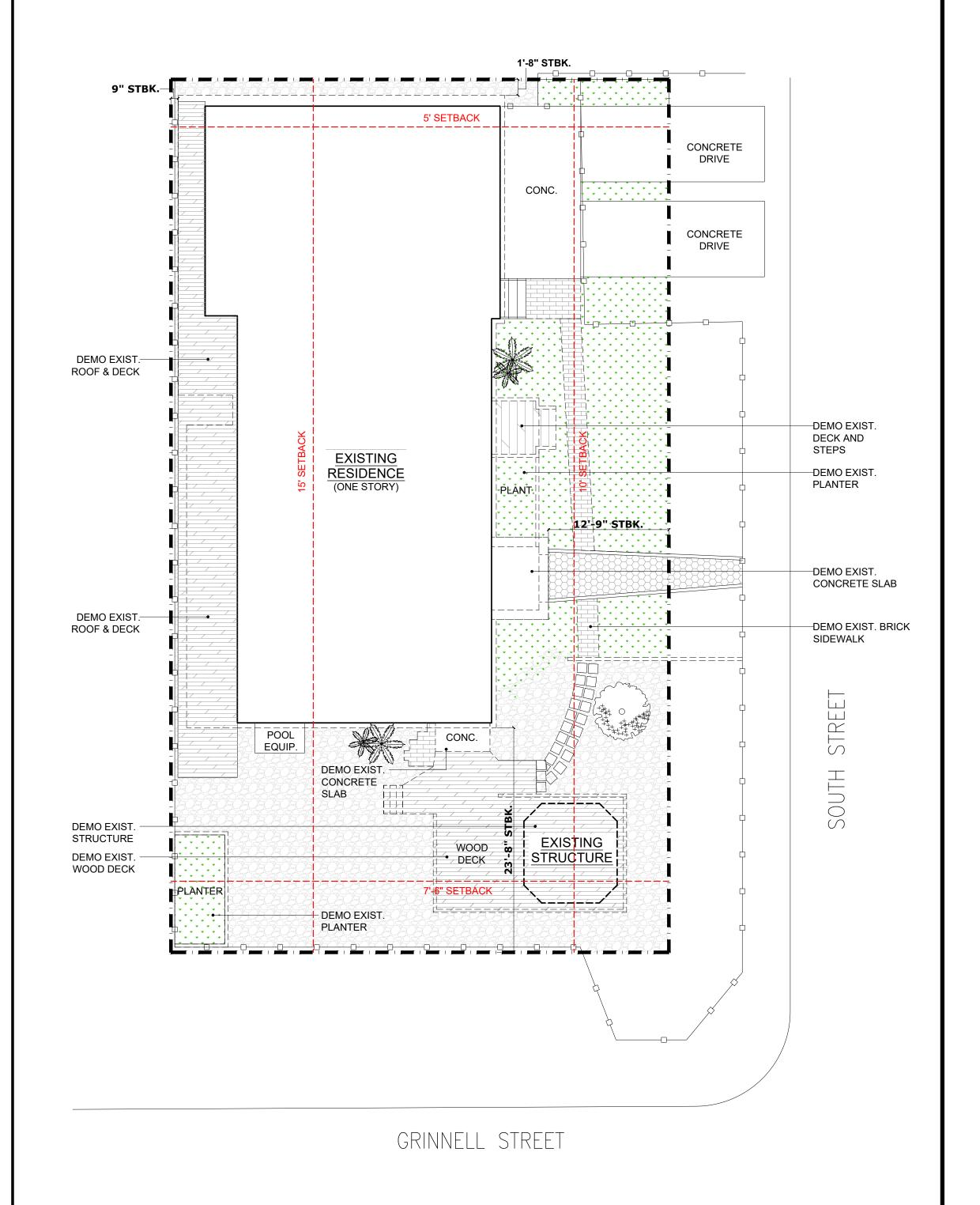
THIS DRAWING IS NOT VALID WITHOUT THE SIGNATURE AND ORIGINAL SEAL

SIGNATURE:

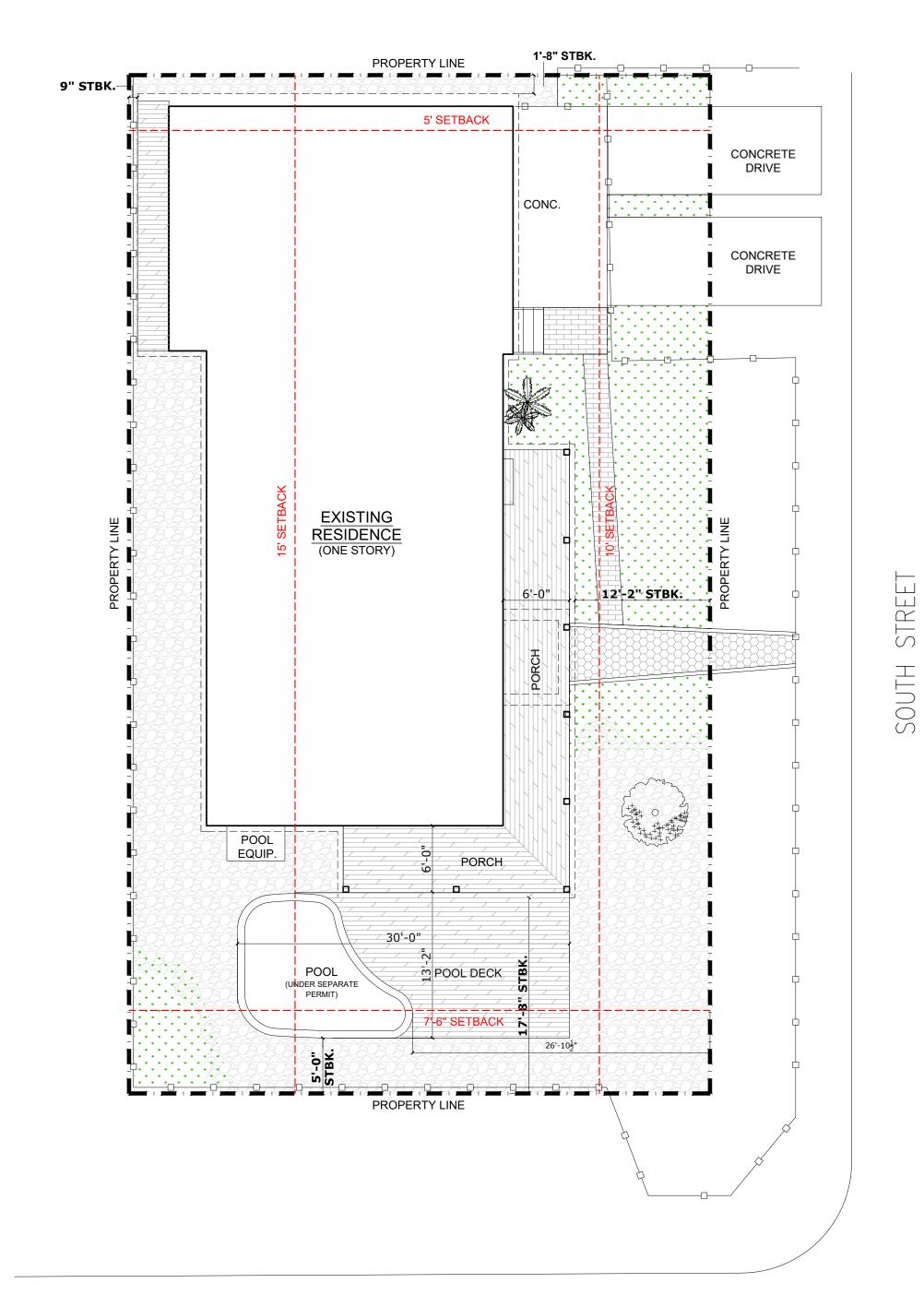
DATE:

SERGE MASHTAKOV
PROFESSIONAL ENGINEER

	SITE: 1 🗆 🗆	19 Sout	H STRE	ET
	KEY V	WEST, FL	33040	
	TITLE: COV	ER		
	SCALE AT 11x17:	DATE:	DRAWN:	CHECKED
	AS SHOWN	06/11/21	VF	SM
	PROJECT NO:	DRAWING NO	i:	REVISION
	2011-08	G-1		1



SITE PLAN EXISTING AND DEMO SCALE : 1/8"=1'-0"



GRINNELL STREET

SITE PLAN PROPOSED SCALE : 1/8"=1'-0"

SITE DEVELOPMENT SUMMARY

SITE DATA:

TOTAL SITE AREA: 4,830 SQ.FT

LAND USE: HMDR - HISTORIC MEDIUM DENSITY RESIDENTIAL DISTRICT

FLOOD ZONE: ZONE X

SETBACKS - TWO STORY RESIDENCE

FRONT:

REQUIRED 10'-0" ±12'-9" **EXISTING** PROPOSED ±12'-2"

STREET SIDE:

7'-6" REQUIRED **EXISTING** ±23'-8" PROPOSED ±17'-8"

SIDE: REQUIRED

5'-0" **EXISTING** ±1'-8" NO CHANGE PROPOSED

REAR:

REQUIRED 15'-0" **EXISTING** ±0'-9" PROPOSED NO CHANGE

MAXIMUM IMPERVIOUS SURFACE RATIO:

60% (2,898 SQ.FT.) REQUIRED **EXISTING** 62.28% (±3,008 SQ.FT.) 59.97% (±2,897 SQ.FT.) PROPOSED **IMPROVEMENT**

BUILDINGS ± 2,349 SQ.FT. ± 152 SQ.FT. POOL EQUIPMENT ± 14 SQ.FT. CONCRETE SLAB ± 294 SQ.FT. ± 10 SQ.FT. STAIRS ± 78 SQ.FT. **BRICK PAVERS**

> ± 2,897 SQ.FT. TOTAL

MAXIMUM BUILDING COVERAGE:

40% MAX. (±1,932 SQ.FT.) REQUIRED 49.32% (±2,382 SQ.FT.) **EXISTING** PROPOSED 48.63% (±2,349 SQ.FT.) **IMPROVEMENT**

MINIMUM OPEN SPACE:

REQUIRED 35% (±1,690.5 SQ.FT) **EXISTING** 33.37% (±1,612 SQ.FT.) PROPOSED 34.16% (±1,650 SQ.FT.)

IMPROVEMENT

30 FT MAXIMUM HEIGHT: NO CHANGE PROPOSED

REAR SETBACK COVERAGE: < 30% (±414 SQ.FT.) ± 1,380 SQ.FT. TOTAL AREA: **EXISTING**: ± 902 SQ.FT.(65.36%) ± 703 SQ.FT. (50.94%) IMPROVEMENT PROPOSED:

REV: DESCRIPTION: STATUS: BY: DATE:

ARTIBUS DESIGN

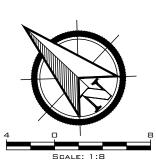



3710 N. ROOSEVELT BLVD KEY WEST, FL 33040 (305) 304-3512 www.ArtibusDesign.com

CA # 30835

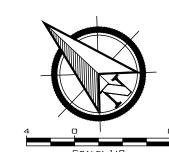
RAYMOND GRUNDHOEFER

PROJECT: 1009 SOUTH STREET

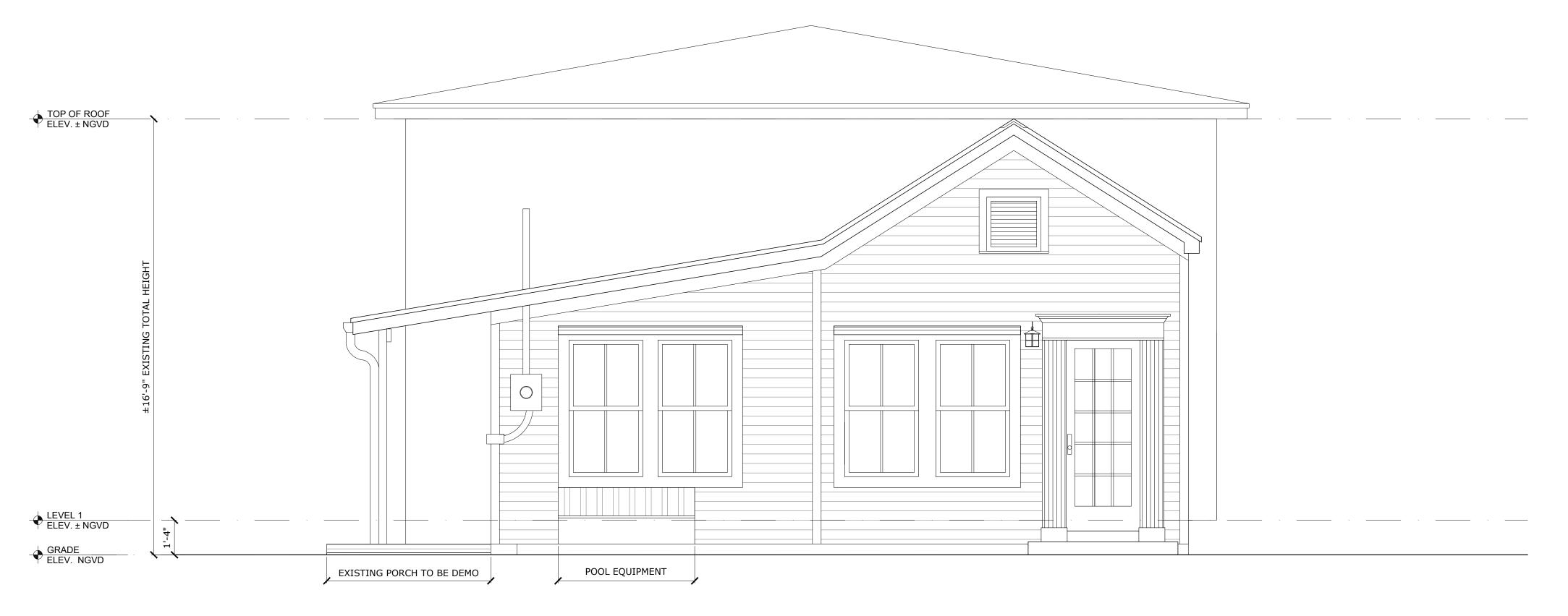




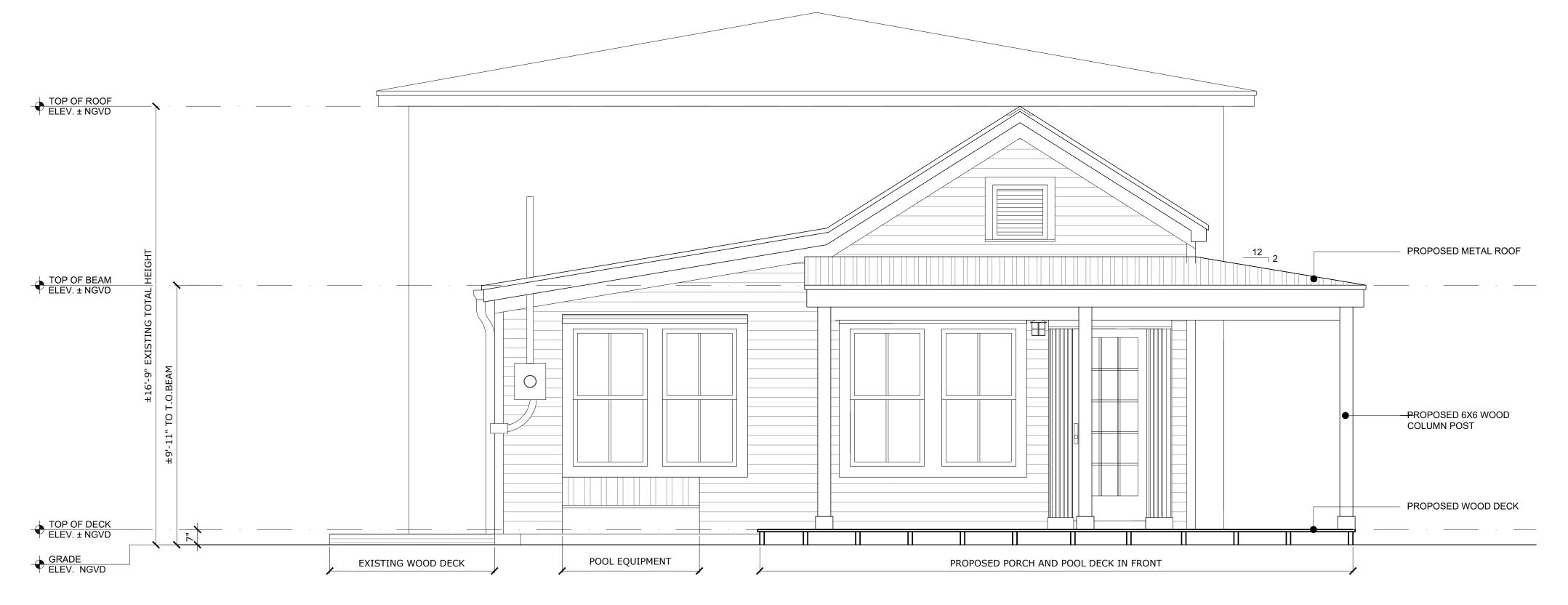
1009 South Street KEY WEST, FL 33040 SITE PLAN VF AS SHOWN SM 06/11/21 C-1 O 1


















ARTIBUS DESIGN

3710 N. ROOSEVELT BLVD KEY WEST, FL 33040 (305) 304-3512 www.ARTIBUSDESIGN.COM CA # 30835

RAYMOND GRUNDHOEFER

PROJECT: 1009 SOUTH STREET

THIS DRAWING IS NOT VALID WITHOUT THE SIGNATURE AND ORIGINAL SEAL
SIGNATURE:

SITE:	1009 South Stree
	KEY WEST, FL 33040
TITLE:	ELEVATIONS

 SCALE AT 11x17:
 DATE:
 DRAWN:
 CHECKED:

 AS SHOWN
 D6/11/21
 VF
 SM

 PROJECT NO:
 DRAWING NO:
 REVISION:

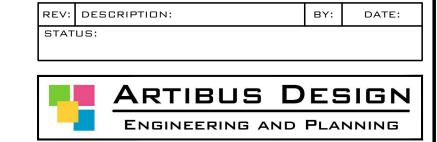
 2011-08
 A-202
 1

RE:

SERGE MASHTAKOV
PROFESSIONAL ENGINEER
STATE OF FLORIDA
LICENSE NO 71480







ARTIBUS DESIGN

3710 N. ROOSEVELT BLVD KEY WEST, FL 33040 (305) 304-3512 www.ARTIBUSDESIGN.COM CA # 30835

RAYMOND GRUNDHOEFER

PROJECT: 1009 SOUTH STREET

THIS DRAWING IS NOT VALID WITHOUT THE SIGNATURE AND ORIGINAL SEAL

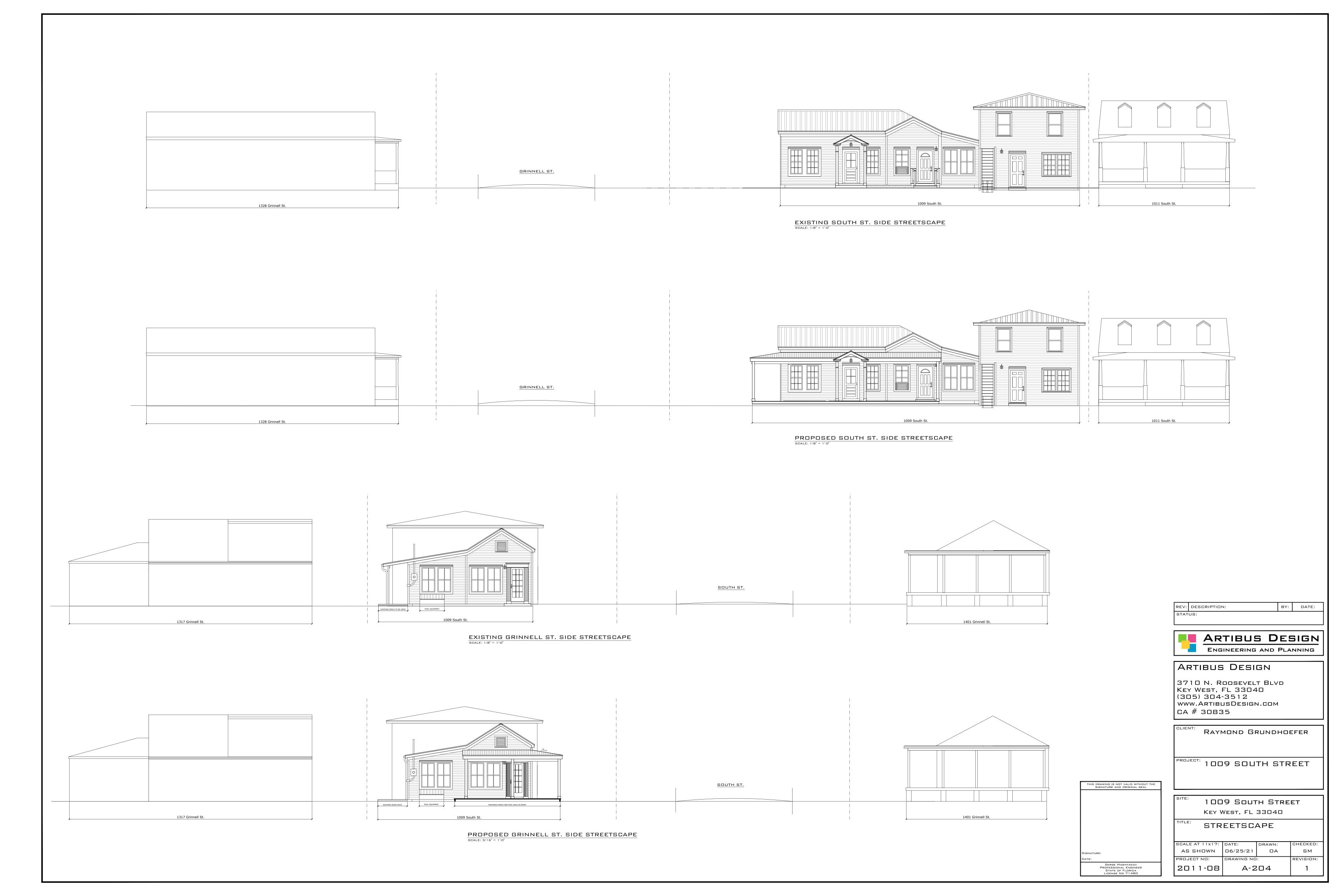
SITE:	1009 South Street
	KEY WEST, FL 33040

SCALE AT 11×17: DATE: DRAWN: CHECKED:
AS SHOWN 06/11/21 VF SM

A-203

2011-08

SERGE MASHTAKOV OFESSIONAL ENGINEER STATE OF FLORIDA LIGENSE NO 71480



The Historic Architectural Review Commission will hold a public meeting at <u>5:00 p.m.</u>, <u>August 24, 2021 at City Hall, 1300 White Street</u>, Key West, Florida. In order to view the live feed of the meeting, you can tune in to Comcast channel 77, AT&T Uverse channel 99, or type this link into your browser:

http://keywestcity.granicus.com/MediaPlayer.php?publish_id=1&embed=1 If you wish to participate virtually, please contact HARC staff at 305-809-3975. The purpose of the hearing will be to consider a request for:

NEW WRAP AROUND PORCH. NEW POOL. DEMOLITION OF EXISTING DECKING AND GAZEBO STRUCTURE.

#1009 SOUTH STREET

Applicant – Raymond and LeeAnn Grundhoefer Application #H2021-0042

If you wish to see the application or have any questions, you may visit the Planning Department during regular office hours at 1300 White Street, call 305-809-3975 or visit our website at www.citvofkevwest-fl.gov.

THIS NOTICE CAN NOT BE REMOVED FROM THE SITE UNTIL HARC FINAL DETERMINATION

ADA ASSISTANCE: It is the policy of the City of Key West to comply with all requirements of the Americans with Disabilities Act (ADA). Please call the TTY number at 800-955-8771 or 800-955-8770 (Voice) or the ADA Coordinator at 305-809-3811 at least five business days in advance for sign language interpreters, assistive listening devices, or materials in accessible format.

HARC POSTING AFFIDAVIT

STATE OF FLORIDA: COUNTY OF MONROE:

BEFORE ME, the undersigned authority, personally appeared, who, first being duly sworn, on oath, depose and says that the following statements are true and correct to the best of his/her knowledge and belief:
1. That a legal notice for Public Notice of Hearing of the Historic Architectural Review Commission (HARC) was placed on the following address:
This legal notice(s) contained an area of at least 8.5"x11".
The property was posted to notice a public hearing before the Key West Historic Architectural Review Commission to be held on August 24,
The legal notice(s) is/are clearly visible from the public street adjacent to the property.
The Certificate of Appropriateness number for this legal notice is 2021-0042.
2. A photograph of that legal notice posted in the property is attached hereto.
Signed Name of Affiant: Affigur Affiant: Date: \$ 8/2 Address: 13/00 White St. City: Key West State, Zip: FL, 33040
The forgoing instrument was acknowledged before me on this day of, 20_21
By (Print name of Affiant) Kathleen MC Donald who is personally known to me or has produced as
identification and who did take an oath.
NOTARY PUBLIC Sign Name: Print Name: Notary Public - State of Florida (seal) My Commission Expires: Notary Public - State of Florida (seal)



PROPERTY APPRAISER INFORMATION



Disclaimer

The Monroe County Property Appraiser's office maintains data on property within the County solely for the purpose of fulfilling its responsibility to secure a just valuation for ad valorem tax purposes of all property within the County. The Monroe County Property Appraiser's office cannot guarantee its accuracy for any other purpose. Likewise, data provided regarding one tax year may not be applicable in prior or subsequent years. By requesting such data, you hereby understand and agree that the data is intended for ad valorem tax purposes only and should not be relied on for any other purpose.

By continuing into this site you assert that you have read and agree to the above statement.

Summary

Parcel ID
Account#
Property ID
Millage Group
Location
Address
Legal
Description 00039330-000000 1040070 1040070 10KW 1009 SOUTH St, KEY WEST

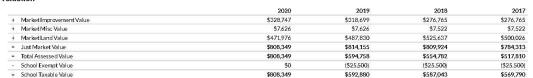
KW WEBB REALTY CO SUB PB1-42 PT LOT 5 ALLLOT 6 SQR 7 TR 18 G45-440/41 OR 374-40/41 OR 375-381/82 OR 1221-1198/99 OR 1672-1 OR 1468-147/149 OR 1474-1063/65 OR 1474-1066 OR 1474-1073/75 OR 1493-1429 OR 1672-7 OR 1672-8 OR 2838-1736 OR 2989-0443 OR 3050-0394 (Note: Not to be used on legal documents.)

MULTI FAMILY LESS THAN 10 UNITS (0800)

Neighborhood Property Class Subdivision Sec/Twp/Rng Affordable Housing The Webb Realty Co 05/68/25







Land

Land Use	Number of Units	Unit Type	Frontage	Depth	
MULTI RES DRY (080D)	4,830.00	Square Foot	0	0	

Buildings

Building ID Exterior Walls ABOVE AVERAGE WOOD Exterior Walls
Year Built
Effective Year Built
Foundation
Roof Type
Roof Coverage
Flooring Type
Heating Type
Bedrooms 1933 2010 CONCRETE GABLE/HIP Stories 2 Fl Condition AVI Perimeter 314 Functional Obs 0 Economic Obs 0 Depreciation % 10 METAL SFT/HDWD AVERAGE 314 NONE with 0% NONE Interior Walls WALL BD/WD WAL

Code	Description	Sketch Area	Finished Area	Perimeter
FLA	FLOOR LIV AREA	2,381	2,381	374
OPU	OP PR UNFIN LL	20	0	18
OPF	OP PRCH FIN LL	399	0	194
PTO	PATIO	303	0	78
SBU	UTIL UNFIN BLK	60	0	34
TOTAL		3 163	2 381	898

Yard Items

Description	Year Built	Roll Year	Quantity	Units	Grade
FENCES	1969	1970	1	210 SF	2
FENCES	1969	1970	1	312 SF	2
CUSTOM PATIO	1969	1970	1	45 SF	4
WALL AIR COND	1993	1994	1	1UT	1
WALLAIRCOND	1993	1994	1	2UT	2

Sales

Sale Date	Sale Price	Instrument	Instrument Number	Deed Book	Deed Page	Sale Qualification	Vacant or Improved
10/13/2020	\$1,125,000	Warranty Deed	2285901	3050	0394	01 - Qualified	Improved
8/29/2019	\$975,000	Warranty Deed	2235266	2983	0443	01 - Qualified	Improved
1/12/2001	\$67,500	Warranty Deed		1672	8000	P - Unqualified	Improved
1/11/2001	\$67,500	Warranty Deed		1672	0007	P - Unqualified	Improved
7/1/1997	\$129.200	Warranty Deed		1468	0147	H - Unqualified	Improved

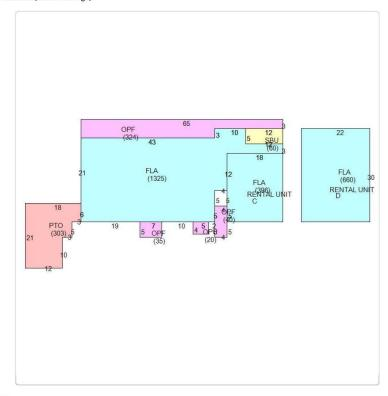
Permits

Notes ♦	Permit Type ♦	Amount ♦	Date Completed ♦	Date Issued ♦	Number ♦
Remove flat ceiling install new framing for vaulted ceiling. See drawing for full scope of work		\$18,950		4/21/2021	21-0582
install new ceiling fans, light in attic, low voltage lights in living room area		\$3,958	4/20/2021	4/21/2021	21-0786
DECKING FOR PATIO		\$9,000	9/24/2003	5/21/2003	03-1063
PAINTING		\$1,000	10/22/2001	4/20/2001	0101615
DEDAUG (DENOVATIONS		és non	10/22/2001	2/12/2001	0100001

View Tax Info

View Taxes for this Parcel

Sketches (click to enlarge)



Photos





Мар



TRIM Notice

2020 TRIM Notice (PDF)

2020 Notices Only

$\textbf{No data available for the following modules:} Commercial Buildings, \\ \textbf{Mobile Home Buildings, Exemptions.}$

The Monroe County Property Appraiser's office maintains data on property within the County solely for the purpose of fulfilling its responsibility to secure a just valuation for ad valorem tax purposes of all property within the County. The Monroe County Property Appraiser's office cannot guarantee its accuracy for any other purpose. Likewise, data provided regarding one tax year may not be applicable in prior or subsequent years. By requesting such data, you hereby understand and agree that the

User Privacy Policy GDPR Privacy Notice

Last Data Upload: 8/17/2021, 2:14:33 AM

Schneider

Version 2.3.141