

### Historic Architectural Review Commission Staff Report for Item 10

To: Chairman Bryan Green and Historic Architectural Review Commission

Members

From: Kathleen McDonald, MHP

Historic Preservation Planner II

Meeting Date: September 28, 2021

Applicant: Rick Milelli

Address: #1011 Truman Avenue (rear)

### Description of Work:

Construct first and second floor additions with new windows and door.

### Site Facts:

The site under review is located at the rear of the structure fronting 1011 Truman Avenue. The site contains a two-story structure, which staff considers to be non-contributing. The structure does not appear specifically on the historic resource survey and an exact year built is not known. The property appraiser lists the year built as 1928, but staff finds this date to be incorrect.

A one-story structure appears in this location on Sanborn maps dating back to 1912, but the footprint appears to be that of an entirely different structure. A two-story structure does not show up in this general location until the 1962 Sanborn map, but the structure that appears on the map is smaller in footprint than what exists today. It is likely that the structure shown on the 1962 map was expanded and added onto in the 1960s, and that is how the structure came to be in its current form. The structure is historic, but not contributing, and has been heavily altered.

In May 2021, the applicant received a variance to the minimum side setback from the Planning Board for the project in this application.

### Guidelines Cited on Review:

• Guidelines for Additions and Alterations to Contributing, Non-Contributing and Non-Historic Buildings and Structures (pages 37a-37k), specifically guidelines 1, 6, 7, 11, 12, 13, 14, 19, 22 and 26.

### **Staff Analysis:**

The Certificate of Appropriateness under review proposes construction of first and second floor additions to the structure at 1011 Truman Avenue (rear).

The new additions would enclose the footprint of two existing shed roofs. The additions would be utilized to expand existing rooms and create an office space. Siding for the new additions would be novelty siding and roofing would be v-crimp. The additions would have 2-over-2 impact windows and a new glass door on the front (South) elevation.

### **Consistency with Cited Guidelines:**

Staff finds the proposal to be consistent with the cited guidelines.

The existing structure has no real character defining features, as it has been heavily altered over time. Though the proposed addition would technically be located on the front of a historic structure, the structure was built sometime in the 1960s and is considered non-contributing. The existing structure is also not visible from the right-of-way, and so the proposed addition would not be publicly visible.

The proposed addition would not be out of scale in relationship to the existing building and would not overshadow any surrounding historic buildings. The form and massing of the proposed addition are similar to those found in the existing building. The form and massing of the proposed addition also keep an appropriate proportion to the existing building and to the lot.

Proposed proportions, rhythms, windows, door, and materials of the new addition are also appropriate to the existing structure.

### APPLICATION

### HARC MAJOR PROJECTS CERTIFICATE OF APPROPRIATENESS

\$400 NON-REFUNDABLE BASE APPLICATION FEE - OTHER FEES MAY BE APPLICABLE



### City of Key West

1300 WHITE STREET KEY WEST, FLORIDA 33040

HARC COA #	REVISION #	INITIAL & DATE	
2021-004	17		
FLOOD ZONE	ZONING DISTRICT	BLDG PERMIT #	

### A PRE-APPLICATION MEETING WITH HARC STAFF IS REQUIRED PRIOR TO SUBMITTAL

ADDRESS OF PROPOSED PROJECT:	1011 Truman Ave.	
NAME ON DEED:	Douglas Hansen	PHONE NUMBER 202 276 - 0311
OWNER'S MAILING ADDRESS:	1011 Truman Ave	EMAIL dh 2415@ icloud. com
	Key West FL 33240	
APPLICANT NAME:	Rick Milelli	PHONE NUMBER 305-4B1-0400
APPLICANT'S ADDRESS:	201 Front St. Ste 203	msefikeys@gmail.com
9	Key West FL 33040	<del></del>
APPLICANT'S SIGNATURE:		DATE elsulu
FLORIDA STATUTE 837.06: WHOEVER KNOWIN PERFORMANCE OF HIS OR HER OFFICIAL DUT THE APPLICANT FURTHER HEREBY ACKNOWL	SES TO AN APPROVED CERTIFICATE OF APPROPRIA GLY MAKES A FALSE STATEMENT IN WRITING AND WITH TH Y SHALL BE GUILTY OF A MISDEMEANOR OF THE SECOND DE EDGES THAT THE SCOPE OF WORK AS DESCRIBED IN THE A	E INTENT TO MISLEAD A PUBLIC SERVANT IN THE DEGREE PUNISHABLE PER SECTION 775.082 OR 775.083. APPLICATION SHALL BE THE SCOPE OF WORK THAT IS
EXCEEDING THE SCOPE OF THE DESCRIPTION WORK AND THE SUBMITTED PLANS, THE AFOR	CITY. THE APPLICANT FURTHER STIPULATES THAT SHOULD OF WORK, AS DESCRIBED HEREIN, AND IF THERE IS CONFIBERATIONED DESCRIPTION OF WORK SHALL BE CONTROL	LICTING INFORMATION BETWEEN THE DESCRIPTION OF LING.
PROJECT INCLUDES: REPLACEMENT		RE ELEVATION OF A STRUCTURE
	STRUCTURE: YES NO INVOLVES A	
PROJECT INVOLVES A STRUCTURE THA	T IS INDIVIDUALLY LISTED ON THE NATIONAL REG	ISTER: YES NO.Z
DETAILED PROJECT DESCRIP	TION INCLUDING MATERIALS, HEIGHT, DIMENSION	S, SQUARE FOOTAGE, LOCATION, ETC.
GENERAL: Remove (2)	existing shed roufs and	portion of existing
exterior wall. Const.	existing shed routs and out 1st and 2nd flour a	dditions w/ new windows
and door.		
MAIN BUILDING: 157 and	2nd floor additions. Ne	in windows in addition
and new door t	o new bathroom. New	exterior 2x6 walls.
DEMOLITION (PLEASE FILL OUT AND AT	TACH DEMOLITION APPENDIX): See e	appendix

### APPLICATIONS MUST BE SUBMITTED IN PERSON WITH HARD COPIES BY 3PM ON THE SCHEDULED DEADLINE PLEASE SEND AN ELECTRONIC COPY OF ALL DOCUMENTS TO HARC@CITYOFKEYWEST-FL.GOV

ACCESSORY STRUCTURE(	(s): NA					
				60 C.A.C.		
PAVERS:	P. Company of the Com		FENCES:			
				1,000 miles la company and		
DECKS:	PRESIDENCE OF THE PRESIDENCE O		PAINTING:	- particular and a second		
SITE (INCLUDING GRADING	, FILL, TREES, ETC)	<b>!</b>	POOLS (INCLUDING EQUIPMENT):			
		TREE OF THE SECOND SECO				
ACCESSORY EQUIPMENT (C	GAS, A/C, VENTS, E1	TC.):	OTHER:			
OFFICIAL USE ONLY:		HARC COMI	MISSION REVIEW	EXPIRES ON:		
MEETING DATE:	APPROVED _	NOT APPROVE	DDEFERRED FOR FUTURE CONSIDERATION	INITIAL:		
MEETING DATE:	APPROVED _	NOT APPROVE		INITIAL:		
MEETING DATE:  REASONS OR CONDITIONS:	APPROVED _	NOT APPROVE	DDEFERRED FOR FUTURE CONSIDERATION	INITIAL:		
(EASONS OR CONDITIONS:						
STAFF REVIEW COMMENTS:						
IRST READING FOR DEMO:			SECOND READING FOR DEMO:			
RC STAFF SIGNATURE AND DATE:			HARC CHAIRPERSON SIGNATURE AND DATE:			

THIS APPLICATION MAY BE REVIEWED BY PLANNING DEPARTMENT STAFF.

### HARC Certificate of Appropriateness: Demolition Appendix



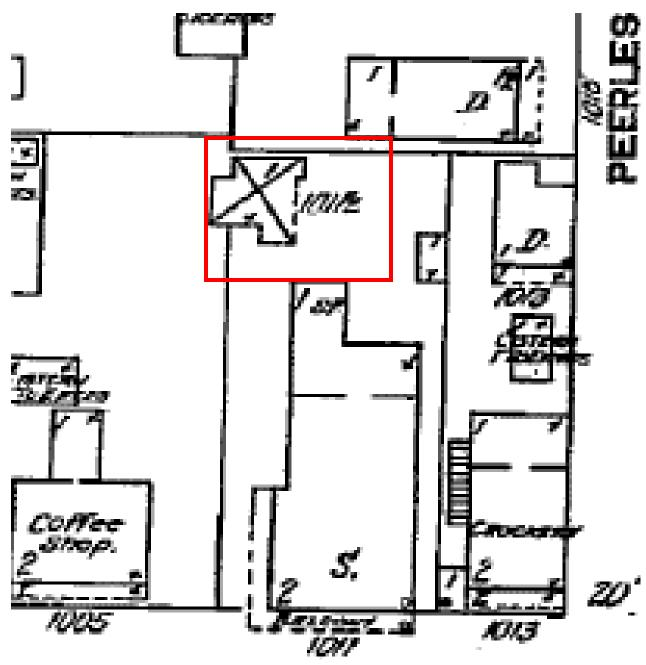
HARC COA #	INITIAL & DATE
ZONING DISTRICT	BLDG PERMIT #

ADDRESS OF PROPOSED PROJECT:	1011 Truman Ave	2		
PROPERTY OWNER'S NAME:	Douslas Hansen			
APPLICANT NAME:	Douglas Hansen Rick Milelli			
	The Prinery			
I hereby certify I am the owner of record a Appropriateness, I realize that this projectinal inspection is required under this app submitted for review.	t will require a Building Permit approval	PRIOR to proceeding	with the work outl	ined above and that a
6 e 3 4/		alast.	March	Horsen
PROPERTY OWNER'S SIGNATURE		8/26/2/	Dosses	DATE AND PRINT NAME
	DETAILED PROJECT DESCRIPTION			
Demo (2) two	shed roofs and our new openings.	posts. Part	ial demo	of existing
extens well for	ur new openings,	-		3
	ALLEGE CONTROL			
CRITERIA	FOR DEMOLITION OF CONTRIBUTION	NG OR HISTORIC S	TRUCTURES:	
Before any Certificate of Appropriat must find that the following requiren				
(1) If the subject of the application is a cirrevocably compromised by extreme d			t be demolished un	less its condition is
(a) The existing condition	of the building or structure is irrevocab	ly compromised by e	ktreme deterioration	1.
NIA				
	44.1.1.1.1.1.1.1.1.1.1.1.1.1.1.1.1.1.1.			
(2) Or explain how the building or struc	ture meets the criteria below:			
	re characteristics of a type, period, or m	nethod of construction	of aesthetic or hist	oric significance in the
city and is not a significan	t and distinguishable building entity wh	ose components may	lack individual dist	inction.
(2) Shed routs	do not embedy an	of Chera	teristics li	sted above
1,000	3 24	7		- 0.000

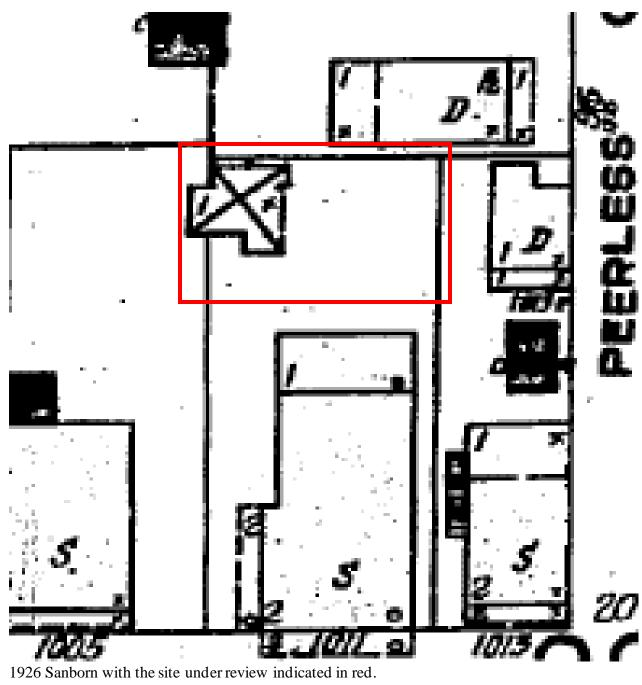
(b) Is not s	pecifically associated with events that have made a significant contribution to local, state, or national history.
Not	associated with any events.
	significant character, interest, or value as part fo the development, heritage, or cultural characteristics of the cition, and is not associated with the life of a person significant in the past.
Nune	d above
(d) Is not t	he site of a historic event with significant effect upon society.
N	it a site of historic event
(e) Does n	ot exemplify the cultural, political, economic, social, or historic heritage of the city.
Doe	s not
(f) Does no	ot portray the environment in an era of history characterized by a distinctive architectural style.
Da	ses, nut
(g) If a par	t of or related to a square, park, or other distinctive area, nevertheless should not be developed or preserved to a plan based on the area's historic, cultural, natural, or architectural motif.
Not	part of park or distinctive area
(h) Doos r	ot have a unique location or singular physical characteristic which represents an established and familiar visua

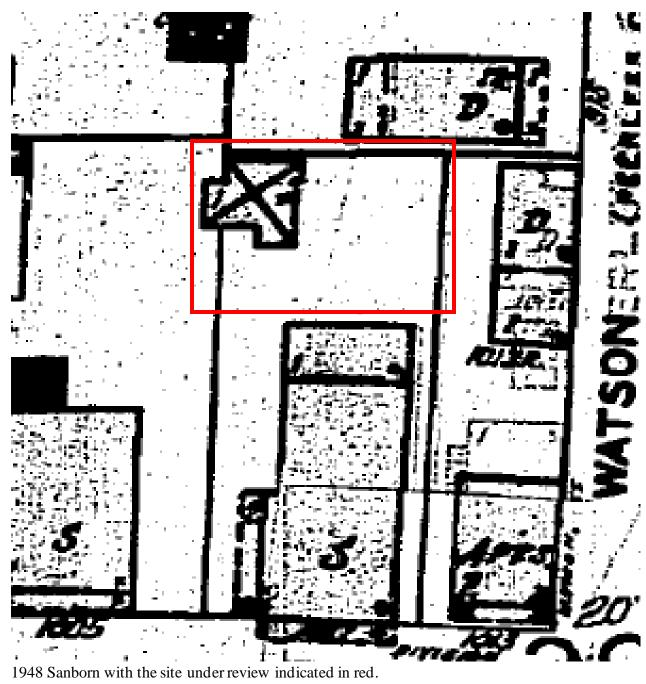
No unique characteristics
(i) Has not yielded, and is not likely to yield, information important in history.
None
CRITERIA FOR DEMOLITION OF NON-CONTRIBUTING OR NON-HISTORIC STRUCTURES:
The following criteria will also be reviewed by the Historic Architectural Review Commission for proposed demolitions. The Commission shall not issue a Certificate of Appropriateness that would result in the following conditions (please review and comment on each criterion that applies);
(1) Removing buildings or structures that are important in defining the overall historic character of a district or neighborhood so that the character is diminished.
Does not apply
(2) Removing historic buildings or structures and thus destroying the historic relationship between buildings or structures and open space.
Dues nut apply (2) shed rowfs
(3) Removing an historic building or structure in a complex; or removing a building facade; or removing a significant later addition that is
important in defining the historic character of a site or the surrounding district or neighborhood.
No défining characteristre.
(4) Removing buildings or structures that would otherwise qualify as contributing.
Not applicable

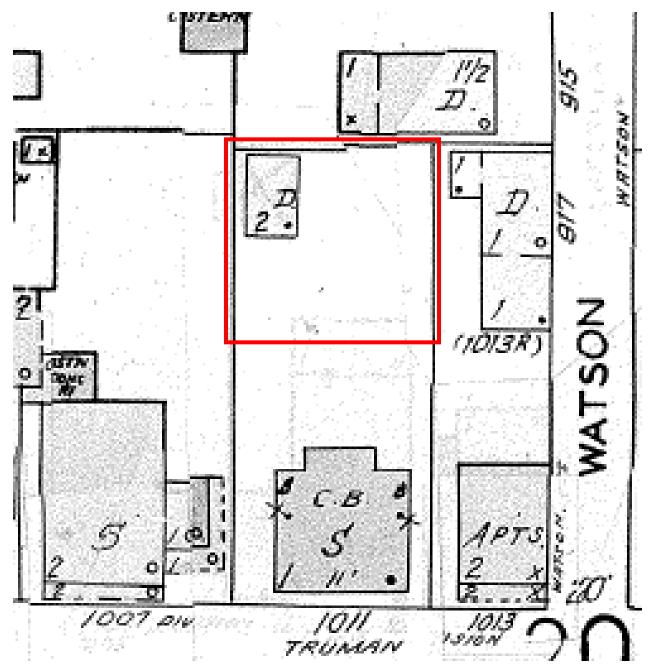
Nothing in this application is intended to alter the authority of the Building Official to condemn for demolition dangerous buildings,



1912 Sanborn with the site under review indicated in red.







1962 Sanborn with the site under review indicated in red.

## PROJECT PHOTOS



1965 photo of the house at 1011 Truman Avenue (rear).



View looking down alley along West side of 1011 Truman Avenue (front).



View looking towards the property along East side of 1011 Truman Avenue (front).



View looking at the front of 1011 Truman Avenue (rear) where the proposed work will occur.



View of the side of the 1011 Truman Avenue (rear) structure where the work will occur. Two shed roofs are shown.



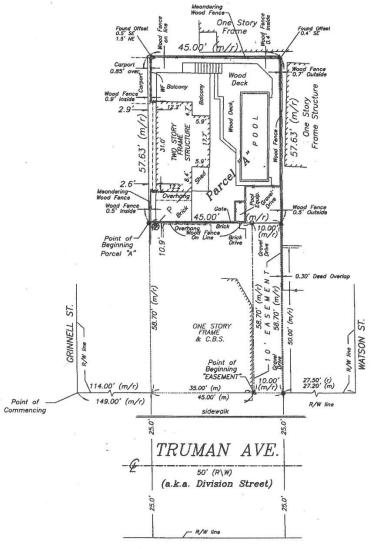
View of Truman Avenue where the alleyway is to the proposed site. View of 1011 Truman Avenue (front) and 1013 Truman Avenue buildings.

### Boundary Survey Map of part of Lots 12 \$ 13, Square 3, Tract 6, Island of Key West, FL



### LEGEND

- Found 2" Iron Pipe (Fence Post) Set 3/4" Iron Pipe w/cap (6298) Found 1/2" Iron Rod (6298)
- Found Nail & Disc (6298)
- Set Nail & Disc (6298)
- Measured
- Record
- (M/R) Measured & Record
- C.B.S. Concrete Block Structure
- Right of Way Chain Link Fence
- Centerline
- Wood Utility Pole
- Concrete Utility Pole
- Overhead Utility Lines



Sheet One of Two Sheets

J. LYNN O'FLYNN, Inc.

This Survey Map is not full and complete without the attached Survey Report.

### Boundary Survey Report of part of Lots 12 \$ 13, Square 3, Tract 6, Island of Key West, FL

The legal descriptions shown hereon were furnished by the client or their agent.
 Underground foundations and utilities were not located.

3. All angles are 90° (Measured & Record) unless otherwise noted. 4. Street address: 1011 Truman Avenue (rear), Key West, FL.

- This survey is not valid without the signature and the original raised seal of a
- Florida licensed surveyor and mapper.

  6. Lands shown hereon were not abstracted for rights-of-way, easements, ownership, or other instruments of record.

7. North Arrow is assumed and based the legal description.
8. This survey is not assignable.
9. Date of field work: January 8, 2016
10. This Survey Report is not complete without the attached Survey Map.

11. Adjoiners are not furnished.

12. Deed overlap of 0.30' feet along the NE'ly boundary line of easement due to block length between the NE'ly right of way line of Grinnell Street and the SW'ly right of way line of Watson Street being short by 0.30 feet measured length and deed length.

### BOUNDARY SURVEY OF:

PARCEL "A": A parcel of land on the Island of Key West and known as a part of Lots 12 and 13, Square 3 in Tract 6 according to John Lowe's Subdivision recorded in Deed Book "T", Page 425, of the Public Records of Monroe County, Florida, said parcel being more particularly described by metes and bounds as follows:

COMMENCE at the intersection of the NE'ly right of way line of Grinnell Street with the NW'ly right of way line of Truman Avenue (Division Street) and run thence NE'ly along the NW'ly right of way line of the said Truman Avenue for a distance of 114.00 feet; thence NW'ly and at right angles for a distance of 58.70 feet to the Point of Beginning; thence continue NW'ly along the previously mentioned course for a distance of 57.63 feet; thence NE'ly and at right angles for a distance of 45.00 feet; thence SE'ly and at right angles for a distance of 57.63 feet; thence SW'ly and at right angles for a distance of 45:00 feet back to the Point of Beginning.

### EASEMENT NOT SURVEYED (SHOWN FOR GRAPHICAL PURPOSES ONLY)

EASEMENT: A parcel of land on the Island of Key West and known as a part of Lot 12, Square 3 in Tract 6 according to John Lowe's Subdivision recorded in Deed Book "T", Page 425, of the Public Records of Monroe County, Florida, said parcel being more particularly described by metes and bounds as follows:

COMMENCE at the intersection of the NE'ly right of way line of Grinnell Street with the NW'ly right of way line of Truman Avenue (Division Street) and run thence NE'ly along the NW'ly right of way line of the said Truman Avenue for a distance of 149.00 feet to the Point of Beginning; thence NW'ly and at right angles for a distance of 58.70 feet; thence NE'ly and at right angles for a distance of 10.00 feet; thence SE'ly and at right angles for a distance of 58.70 feet to the NW'ly right of way line of the said Truman Avenue; thence SW'ly and at right angles along said Truman Avenue for a distance of 10.00 feet back to the Point of Beginning.

BOUNDARY SURVEY FOR: Douglas E. Hansen & Russell S. Conlan; Centennial Bank; The Closing Department, Inc.; Westcor Land Title Insurance Company;

I HEREBY CERTIFY that this survey was made under my responsible charge and meets the Standard of Practice as set forth by the Florida Board of Professional Surveyors & Mappers in Chapter 5J-17, Florida Administrative Code, pursuant to Section 472.027, Florida

O'Flynn, PSM Florida Reg. #6298

January 10, 2016

Sheet Two of Two Sheets



rofessional Surveyor & Mapper PSM #6298

## PROPOSED DESIGN

### SITE DATA

SITE ADDRESS: 1011 TRUMAN AVE. KEY WEST, FL 33040

RE: 00021000-000000

ZONING: HNC-1

FLOOD ZONE: X
F.I.R.M.- COMMUNITY#12087C; MAP & PANEL #1516 SUFFIX K; DATE:02-18-05

SECTION/TOWNSHIP/RANGE: 5-68-25
LEGAL DESCRIPTION: KW PT LOT 12 SQR 3 TR 6
SETBACKS: FRONT 10 FT; SIDE 5 FT; STREET SIDE 7.5 FT REAR 15 FT

OCCUPANCY: R-3 RESIDENTIAL SINGLE FAMILY

TYPE OF CONSTRUCTION: VB

### **DESIGN DATA**

THE WORK DEPICTED HEREIN WAS DESIGNED TO MEET THE REQUIREMENTS OF THE 2020 FLORIDA BUILDING CODE AND THE LATEST EDITIONS OF THE FLORIDA MODEL ENERGY CODE, FIRE CODE, LIFE SAFETY CODE AND THE NATIONAL ELECTRIC CODE.

THE FOLLOWING LOADINGS WERE USED:

DESIGN LOADS: ASCE 7-16
WIND LOAD: 180 mph; 3 sec gust; EXPOSURE C; ROOF LIVE LOAD 20 PSF; DEAD LOAD 15 PSF; FLOOR LL 40 PSF, DECK LL 60 PSF
SOIL BEARING CAPACITY ASSUMED 2000LBS PER SQ.FT.

FEMA FLOOD DESIGN PER ASCE 24-14

### INDEX OF DRAWINGS

SHEET CS-1 - EXISTING AND PROPOSED SITE PLAN SHEET A-1 - PROPOSED FLOOR PLAN AND ELEVATION

### SCOPE OF WORK

- AREA OF WORK IS ON THE FRONT SITE OF THE PROPERTY
- REMOVE SHED AND OVERHANG ON FRONT OF PROPERTY. SEE SITE PLAN 1/CS-1

- REMOVE SHED AND OVERHANG ON FRONT OF PROF - REMOVE EXISTING BATHROOM IN AREA OF WORK

- ENCLOSE AREA FOR NEW BEDROOM AND NEW BATHROOM

### **GENERAL NOTES**

- 1. THESE PLANS ARE FOR THE CONSTRUCTION AT THE LOCATION SO DESIGNATED HEREIN.
- 2. THE CONTRACTOR SHALL PROVIDE ALL MATERIAL, LABOR, EQUIPMENT AND SUPERVISION NECESSARY TO PROVIDE THE WORK COMPLETE AND READY FOR USE.
- 3. THERE SHALL BE NO DEVIATION FROM THESE PLANS WITHOUT PRIOR APPROVAL FROM THE ENGINEER OF RECORD.
  4. THE CONTRACTOR SHALL VISIT THE SITE AND BECOME FAMILIAR WITH EXISTING CONDITIONS BEFORE BID. CHECK AND VERIFY ALL DIMENSIONS AND CONDITIONS OF THE WORK SITE AND REPORT ANY DISCREPANCIES, DIFFERENCES
- OR CONDITIONS THAT ARE UNSATISFACTORY OR UNSAFE.
  5. NOTIFY THE ENGINEER OF RECORD IMMEDIATELY OF ANY DISCREPANCIES, DIFFERENCES, UNSATISFACTORY OR UNSAFE CONDITIONS. ANY MODIFICATIONS OR CHANGES MADE WITHOUT PRIOR WRITTEN APPROVAL FROM THE OWNER AND ENGINEER OF RECORD SHALL NOT BE ALLOWED. ANY REWORK, RESTORATION OR OTHER IMPACT AS A RESULT OF NOT OBTAINING SUCH PRIOR APPROVAL WILL BE MADE BY THE CONTRACTOR WITHOUT ADDITIONAL COST
- OR COMPENSATION FROM THE OWNER.
  6. THE CONTRACTOR SHALL PROVIDE FOR THE SAFETY, PREVENTION OF INJURY OR OTHER LOSS AT THE JOB TO ALL PERSONS EMPLOYED IN THE WORK, PERSONS VISITING THE WORK AND THE GENERAL PUBLIC. THE CONTRACTOR SHALL ALSO BE RESPONSIBLE FOR THE PREVENTION OF DAMAGE, DUE TO THE WORK, TO MATERIALS OR EQUIPMENT
- AND OTHER PROPERTY AT THE SITE OR ADJACENT THERETO.

  7. NO RESEARCH AS TO THE PRESENCE OF UNDERGROUND UTILITIES HAS BEEN INCLUDED ON OR PERFORMED FOR THIS PROJECT. CONTRACTOR SHALL BE RESPONSIBLE FOR CALLING SUNSHINE UTILITY LOCATE SERVICE PRIOR TO
- ANY CONSTRUCTION WITHIN ANY PUBLIC RIGHT-OF-WAY OR OTHER AREAS WHERE UNDERGROUND UTILITIES MAY BE PRESENT (I.E. IN AND AROUND UTILITY EASEMENTS, ETC.)

  8. THE GENERAL CONTRACTOR SHALL PROVIDE AN ON-SITE DUMPSTER IN A LOCATION COORDINATED WITH THE OWNER FOR THE DISPOSAL OF REMOVED MATERIAL AND CONSTRUCTION DEBRIS. THE DUMPSTER SHALL BE EMPTIED
- AT APPROPRIATE INTERVALS TO PREVENT OVERFLOW AND UNSIGHTLY CONDITIONS.

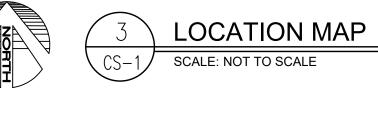
  9. THE CONTRACTOR SHALL PERFORM ALL WORK IN STRICT CONFORMANCE WITH THE PLANS, 2020 FLORIDA BUILDING CODE , LOCAL CODES AND ORDINANCES, MANUFACTURER RECOMMENDATIONS AND ACCEPTABLE TRADE PRACTICES.
- ANY CONFLICT BETWEEN THESE REQUIREMENTS AND THE MOST STRINGENT REQUIREMENTS SHALL GOVERN THE WORK.

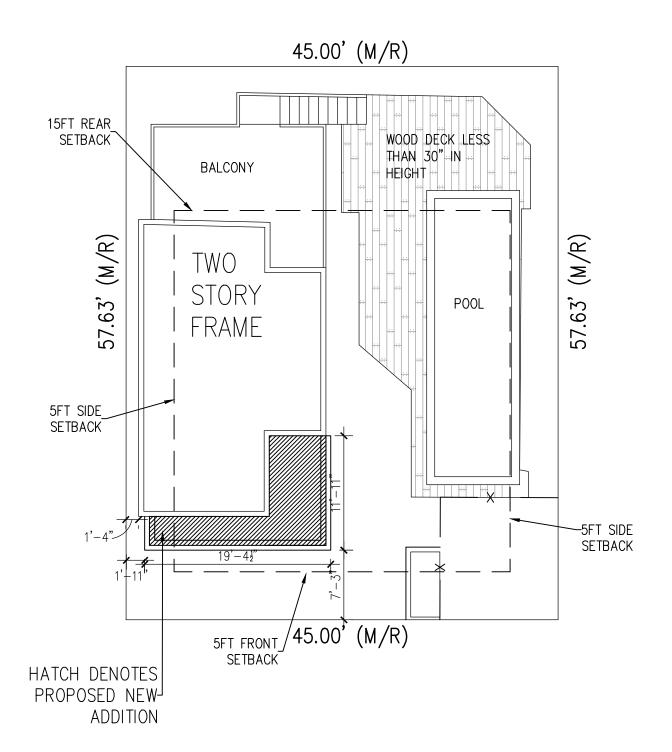
  10. SHOP DRAWINGS OF ALL PREFABRICATED STRUCTURAL FLOOR AND ROOF SYSTEMS AND MECHANICAL SYSTEMS.
- 10. SHOP DRAWINGS OF ALL PREFABRICATED STRUCTURAL FLOOR AND ROOF SYSTEMS AND MECHANICAL SYSTEMS SHALL BEAR THE SEAL OF A FLORIDA PROFESSIONAL ENGINEER AS REQUIRED BY THE 2020 FLORIDA BUILDING CODE AND SHALL BE SUBMITTED TO THE ENGINEER OF RECORD BY THE CONTRACTOR FOR APPROVAL PRIOR TO
- FABRICATION AND INSTALLATION.
  11. THE CONTRACTOR SHALL NOT SCALE DRAWINGS. ANY INFORMATION THAT THE CONTRACTOR CANNOT OBTAIN
- FROM DIMENSIONS, DETAIL OR SCHEDULE SHALL BE OBTAINED FROM THE ENGINEER OF RECORD.

  12. THE CONTRACTOR SHALL COORDINATE THE WORK OF ALL TRADES TO PREVENT ANY CONFLICTS.
- 13. THE CONTRACTOR SHALL FURNISH ALL SUBCONTRACTORS WITH A COMPLETE SET OF PLANS. ALL CHANGES SHALL
- BE NOTED ON THE DRAWINGS AND (2) COMPLETE AS-BUILT SETS SHALL BE DELIVERED TO THE OWNER AFTER COMPLETION OF WORK.

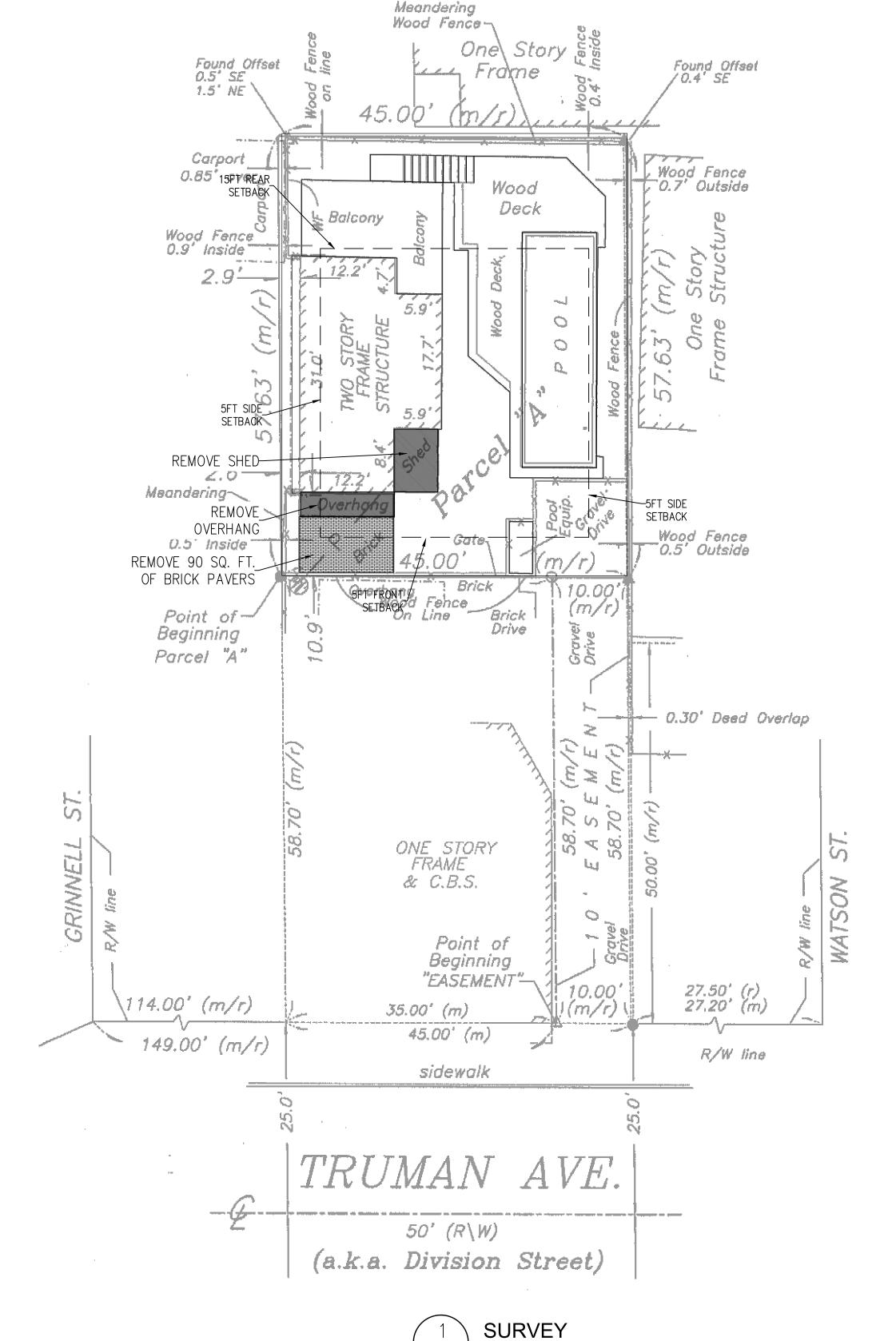
PROJECT DATA						
	PROPOS	SED	EXIST	ING	REQUIRED	VARIANCE REQUESTED
RE NO.	00034820-000000					
SETBACKS:						
FRONT	7'-3"		7'-9"		5'	NONE
STREET SIDE	NO CHANGE		N/A		7.5'	NONE
SIDE	LEFT SIDE (1'-4") RIGHT SIDE (NO CH	'-4")		5'	YES	
REAR	NO CHANGE	CHANGE 2'-9"		15'	NONE	
LOT SIZE	NO CHANGE		2,593 SQ.FT.		4000 SQ.FT.	NONE
BUILDING COVERAGE	885 SQ.FT.	34.1%	850 SQ.FT.	32.7%	50% MAX	NONE
FLOOR AREA	1,305 SQ.FT.	.50	1,200 SQ.FT.	.46	1.0	NONE
BUILDING HEIGHT	NO CHANGE		20'-0"		30' MAX	NONE
IMPERVIOUS AREA	1,563 SQ.FT.	60.3%	1,618 SQ.FT.	62.3%	60% MAX	YES
OPEN SPACE	1,006 SQ.FT.	38.7%	976 SQ.FT.	37.6%	35% MIN	NONE



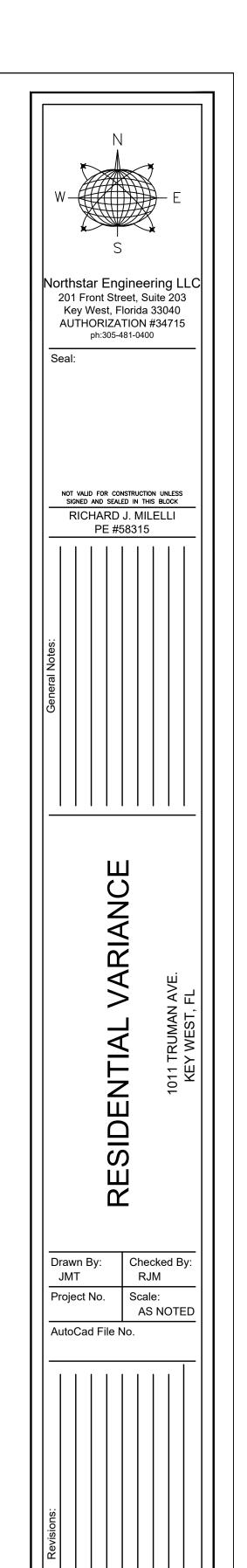








SCALE: 1"=10'-0"

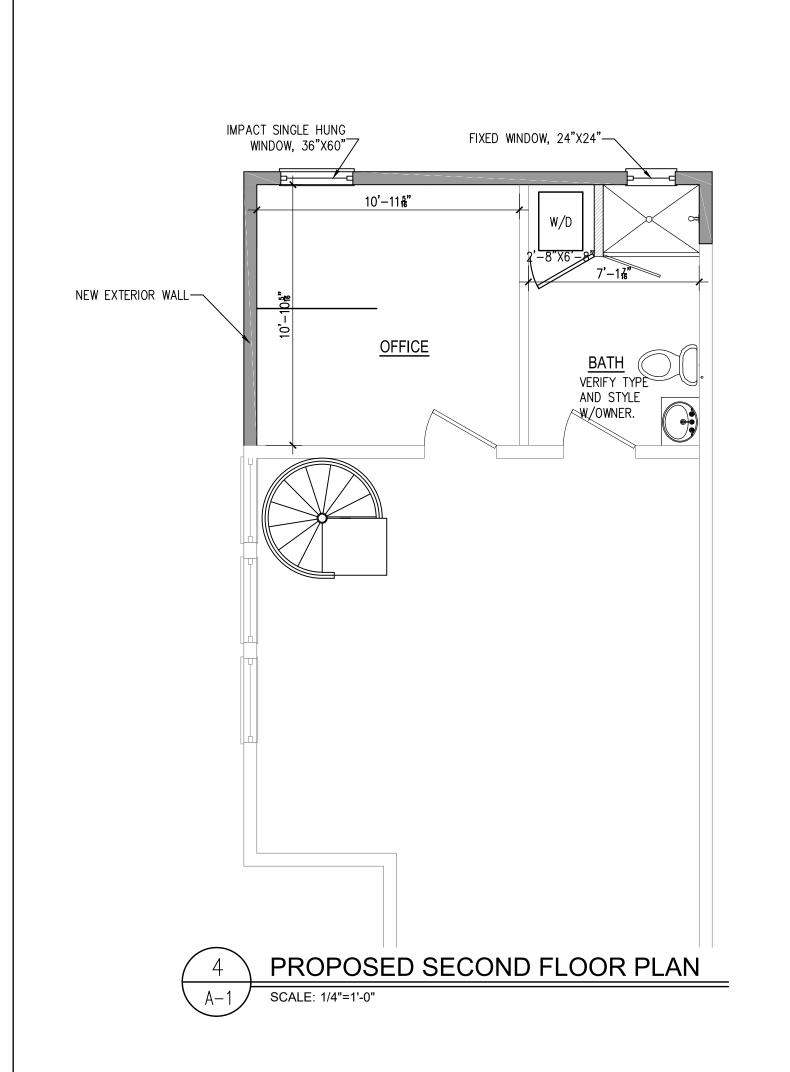


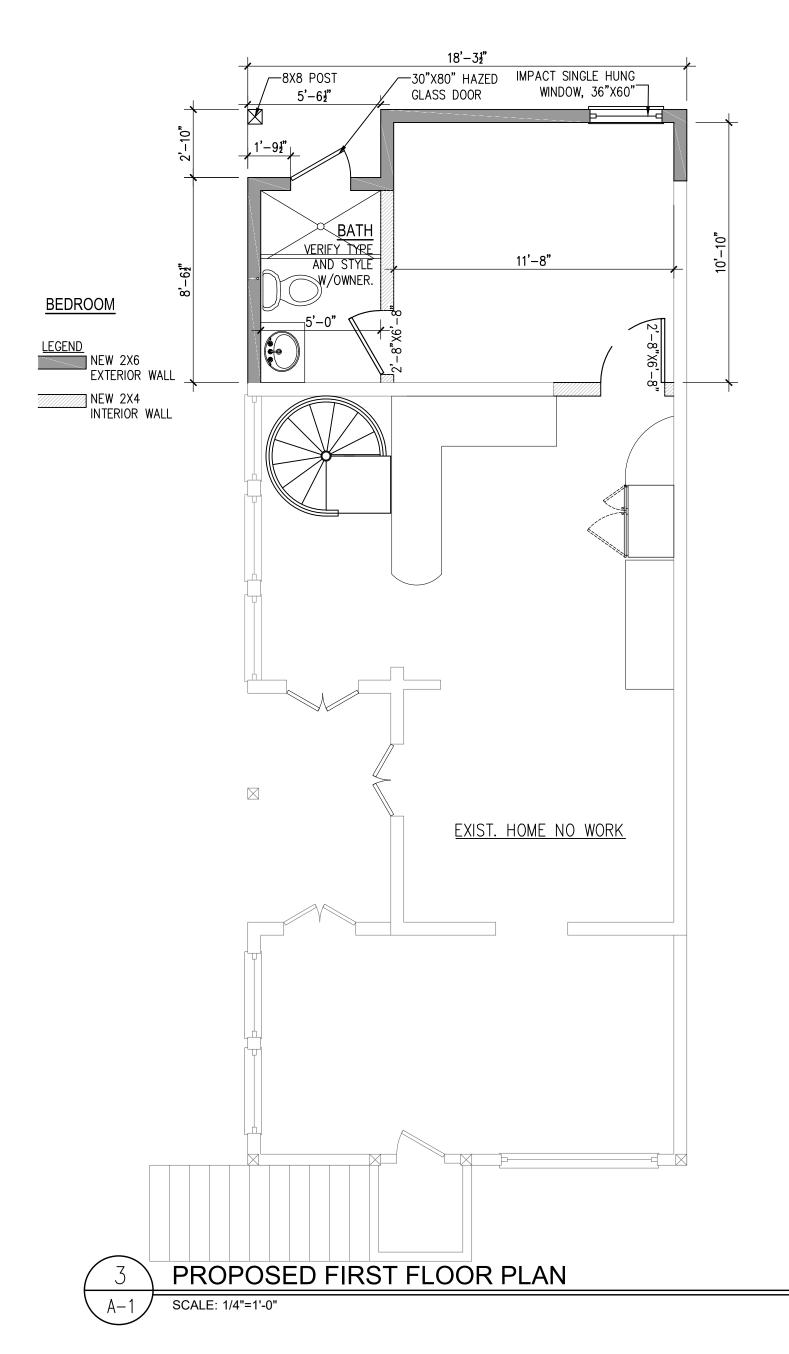
EXISTING AND PROPOSED

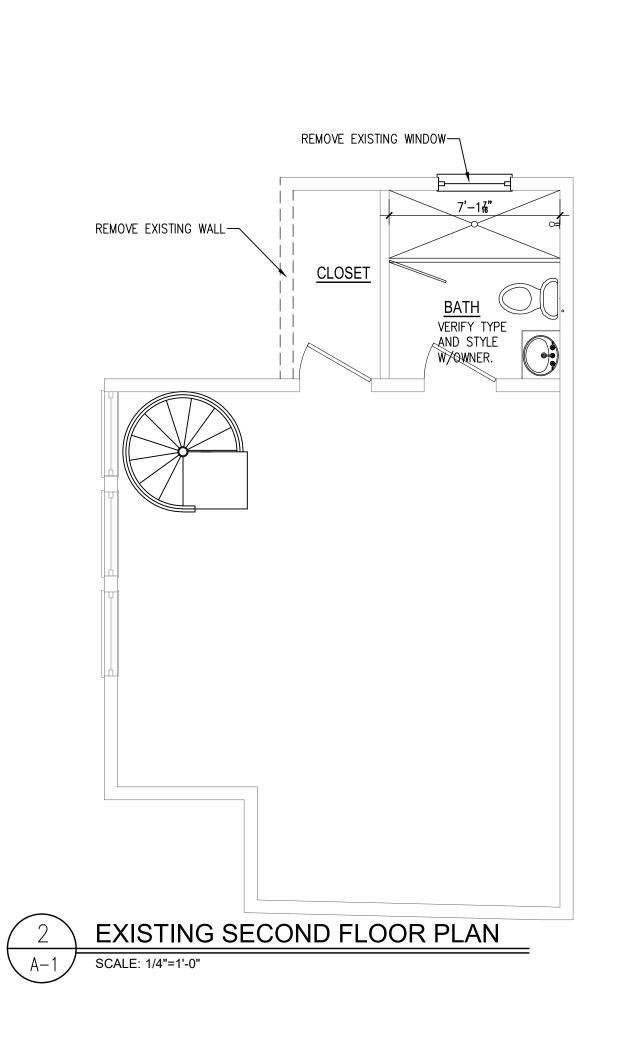
SURVEY

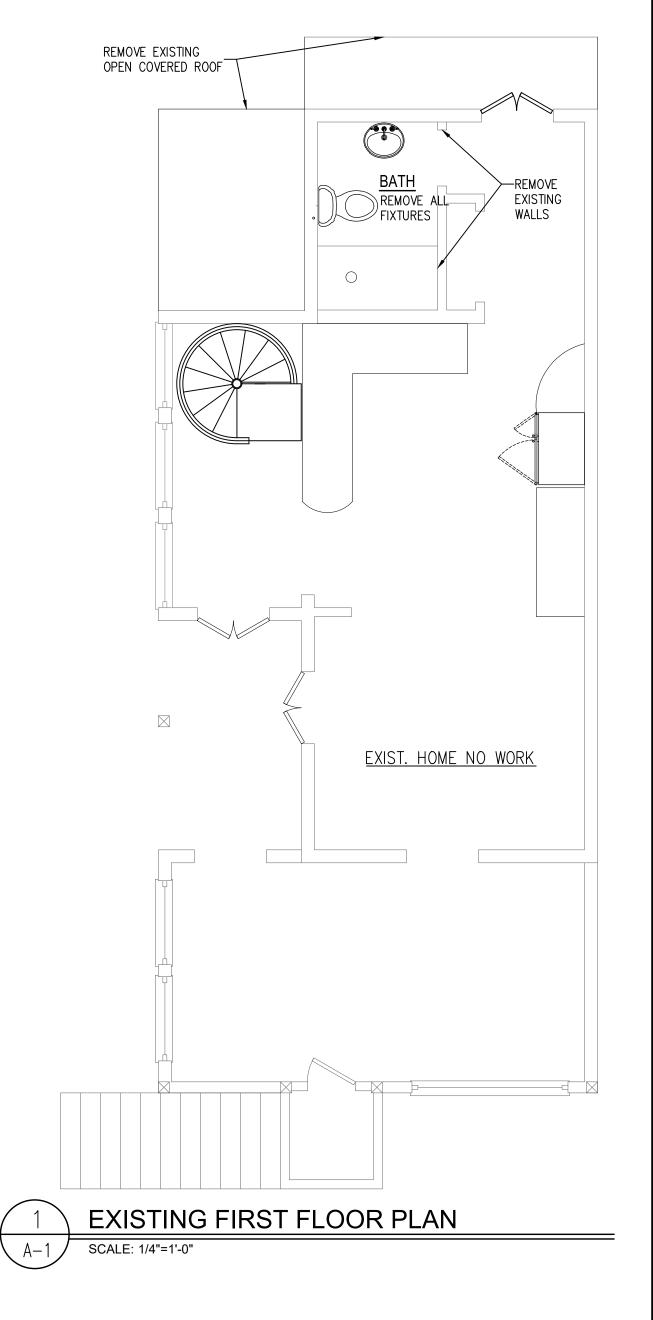
Sheet Number:

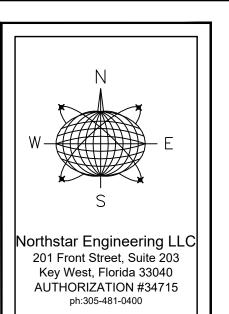
Date: MARCH 1,2021











NOT VALID FOR CONSTRUCTION UNLESS SIGNED AND SEALED IN THIS BLOCK

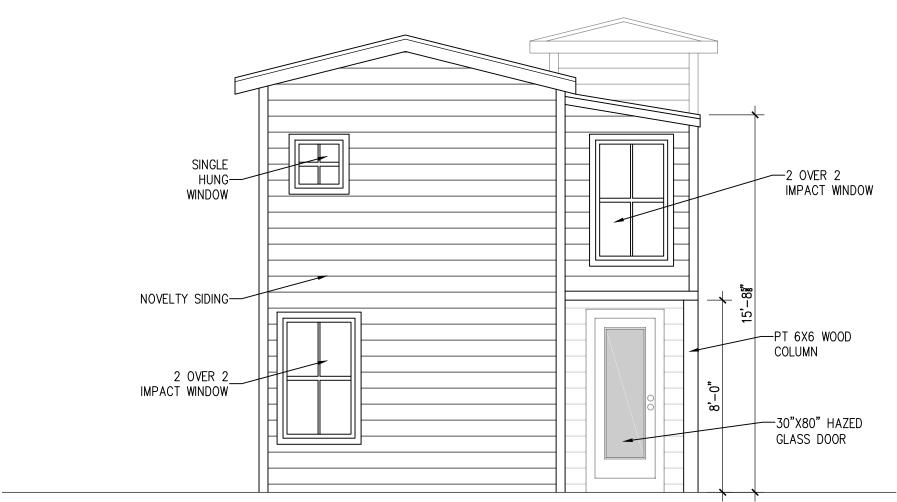
RICHARD J. MILELLI PE #58315

Drawn By: JMT Checked By: Project No. AS NOTED

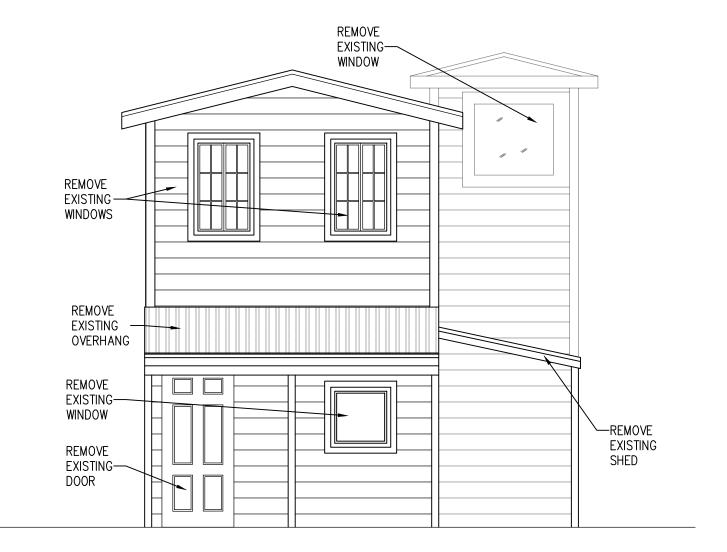
AutoCad File No.

EXISTING AND PROPOSED FLOOR

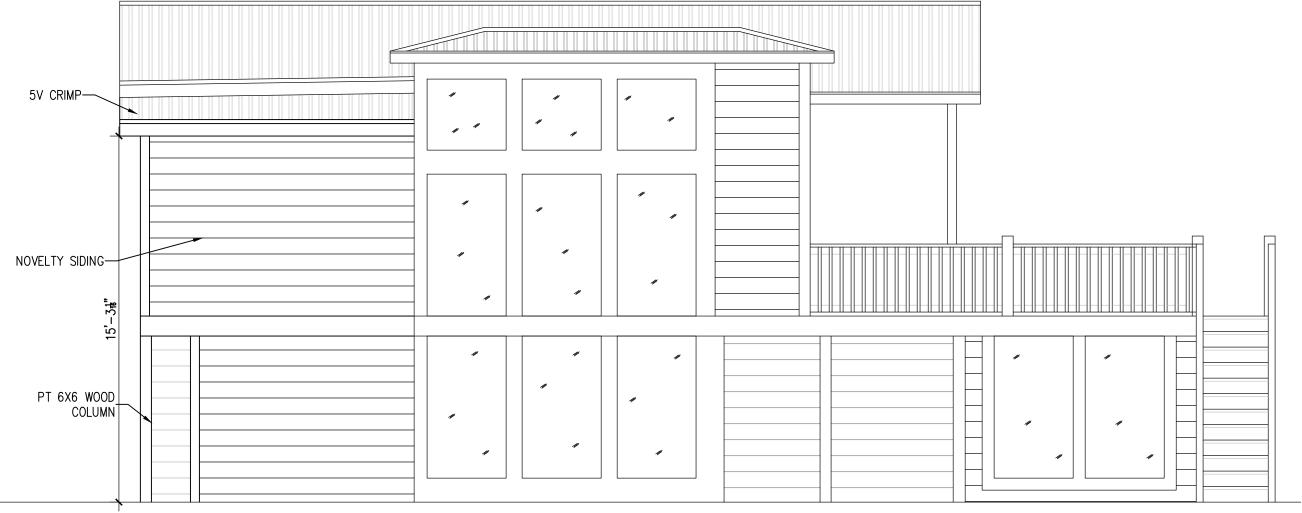
A-1 Date: MARCH 1,2021



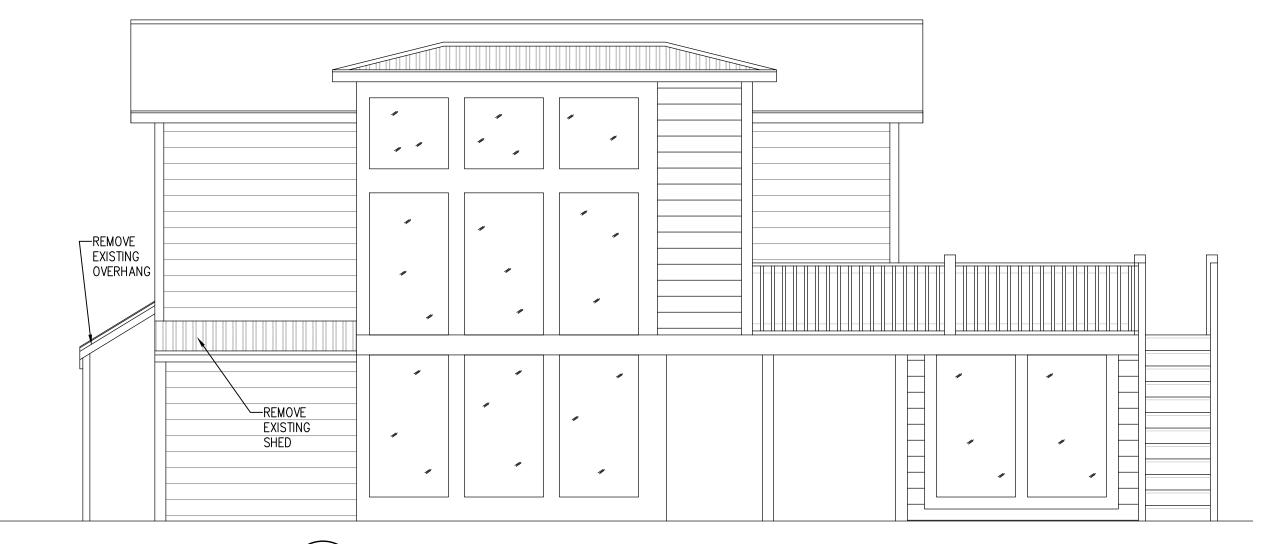




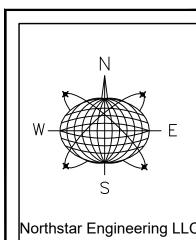












Northstar Engineering LLC 201 Front Street, Suite 203 Key West, Florida 33040 AUTHORIZATION #34715 ph:305-481-0400


Seal:

NOT VALID FOR CONSTRUCTION UNLESS SIGNED AND SEALED IN THIS BLOCK

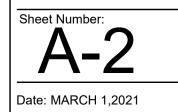
General Notes:

SIDENTIAL VARIANCE

Drawn By: Checked By: RJM
Project No. Scale: AS NOTED



EXISTING AND PROPOSED ELEVATION



The Historic Architectural Review Commission will hold a public meeting at 5:00 p.m., September 28, 2021 at City Hall, 1300 White Street, Key West, Florida. In order to view the live feed of the meeting, you can tune in to Comcast channel 77, AT&T Uverse channel 99, or type this link into your browser:

http://keywestcity.granicus.com/MediaPlayer.php?publish\_id=1&embed=1 If you wish to participate virtually, please contact HARC staff at 305-809-3975. The purpose of the hearing will be to consider a request for:

CONSTRUCT FIRST AND SECOND FLOOR ADDITIONS WITH NEW WINDOWS AND DOOR. DEMOLITION OF TWO SHED ROOFS AND POSTS. PARTIAL DEMOLITION OF EXISTING EXTERIOR WALL FOR NEW OPENINGS.

### **#1011 TRUMAN AVENUE**

Applicant – Rick Milelli Application #H2021-0047

If you wish to see the application or have any questions, you may visit the Planning Department during regular office hours at 1300 White Street, call 305-809-3975 or visit our website at <a href="https://www.citvofkevwest-fl.gov">www.citvofkevwest-fl.gov</a>.


THIS NOTICE CAN NOT BE REMOVED FROM THE SITE UNTIL HARC FINAL DETERMINATION

**ADA ASSISTANCE:** It is the policy of the City of Key West to comply with all requirements of the Americans with Disabilities Act (ADA). Please call the TTY number at 800-955-8771 or 800-955-8770 (Voice) or the ADA Coordinator at 305-809-3811 at least five business days in advance for sign language interpreters, assistive listening devices, or materials in accessible format.

### HARC POSTING AFFIDAVIT

STATE OF FLORIDA:

COUNTY OF MONROE:
BEFORE ME, the undersigned authority, personally appeared, who, first being duly sworn, on oath, depose and says that the following statements are true and correct to the best of his/her knowledge and belief:
1. That a legal notice for Public Notice of Hearing of the Historic Architectural Review Commission (HARC) was placed on the following address:    OII Train Are Recording of the Historic Architectural Review Commission (HARC) was placed on the following address:   OII Train Are Recording of the Historic Architectural Review Commission (HARC) was placed on the following address:   OII Train Are Recording of the Historic Architectural Review Commission (HARC) was placed on the following address:   OII Train Are Recording of the Historic Architectural Review Commission (HARC) was placed on the following address:   OII Train Are Recording of the Historic Architectural Review Commission (HARC) was placed on the following address:   OII Train Are Recording of the Historic Architectural Review Commission (HARC) was placed on the following address:   OII Train Are Recording of the Historic Architectural Review Commission (HARC) was placed on the following address:   OII Train Are Recording of the Historic Architectural Review Commission (HARC) was placed on the following address:   OII Train Are Recording of the Historic Architectural Review Commission (HARC) was placed on the following address:   OII Train Are Recording of the Historic Architectural Review Commission (HARC) was placed on the following address:   OII Train Are Recording of the Historic Architectural Review Commission (HARC) was placed on the following address:   OII Train Are Recording of the Historic Architectural Review Commission (HARC) was placed on the following address:   OII Train Are Recording of the Historic Architectural Review Commission (HARC) was placed on the following address:   OII Train Are Recording of the Historic Architectural Review Commission (HARC) was placed on the following address:   OII Train Are Recording of the Historic Architectural Review Commission (HARC) was placed on the following address:   OII Train Are Recording of the Historic Architectural Revolution (HARC) was placed on the following address:   OII Train Architec
The property was posted to notice a public hearing before the Key West Historic Architectural Review Commission to be held on
The legal notice(s) is/are clearly visible from the public street adjacent to the property.
The Certificate of Appropriateness number for this legal notice is Hance 2021-00.
2. A photograph of that legal notice posted in the property is attached hereto.
Signed Name of Affiant:  Date: 9/22/21  Address: 1011 Towney Ave Rest  City: 1/2 West  State, Zip: FC 330 70
The forgoing instrument was acknowledged before me on this
NOTARY PUBLIC  Sign Name:  Print Name:  Notary Public - State of Florida (seal)  My Commission Expires:  Notary Public - State of Florida (seal)  My Commission Expires:  Notary Public - State of Florida (seal)





# PROPERTY APPRAISER INFORMATION



### Disclaimer

The Monroe County Property Appraiser's office maintains data on property within the County solely for the purpose of fulfilling its responsibility to secure a just valuation for ad valorem tax purposes of all property within the County. The Monroe County Property Appraiser's office cannot guarantee its accuracy for any other purpose. Likewise, data provided regarding one tax year may not be applicable in prior or subsequent years. By requesting such data, you hereby understand and agree that the data is intended for ad valorem tax purposes only and should not be relied on for any other purpose.

By continuing into this site you assert that you have read and agree to the above statement.

### Summary

Parcel ID
Account#
Property ID
Millage Group
Location
Address
Legal
Description 00021000-000000 1021741 1021741 10KW

1011 TRUMAN Ave, KEY WEST

KW PT LOT 12 5QR 3 TR 6 OR45-294/95 OR314-470/71 OR466-131 OR875-790 OR943-1246 OR1010-1293 OR1345-981 OR1442-352 OR1780-370/72 OR2040-2424/26 OR2083-1081/83 OR2105-2327/28 OR2105-2318 OR2257-2250/52 OR2391-1744/45 OR2779-2/4 (Note: Not to be used on legal documents.)

6103 SINGLE FAMILY RESID (0100)

Neighborhood Property Class Subdivision Sec/Twp/Rng Affordable Housing



### Owner

HANSEN DOUGLAS E 2415 I St NW Washington DC 20037 CONLAN RUSSELL S 2415 | St NW Washington DC 20037

### Valuation

	2021	2020	2019	2018
+ Market Improvement Value	\$246,763	\$206,930	\$209,309	\$214,066
+ Market Misc Value	\$20,797	\$21,542	\$22,288	\$23,033
+ Market Land Value	\$415,960	\$378,266	\$357,104	\$328,007
= Just Market Value	\$683,520	\$606,738	\$588,701	\$565,106
= Total Assessed Value	\$683,520	\$606,738	\$588,701	\$565,106
- School Exempt Value	\$0	\$0	\$0	\$0
= School Taxable Value	\$683,520	\$606,738	\$588,701	\$565,106

### Land

Land Use	Number of Units	Unit Type	Frontage	Depth	
RESIDENTIAL DRY (010D)	2.593.35	Square Foot	43.5	49.5	

### Buildings Building ID

1594 2 STORY ELEV FOUNDATION S.F.R. - R1/R1 1496 1104 2 Floor Style Building Type Gross Sq Ft Finished Sq Ft | 110 | 110 | 110 | 110 | 110 | 110 | 110 | 110 | 110 | 110 | 110 | 110 | 110 | 110 | 110 | 110 | 110 | 110 | 110 | 110 | 110 | 110 | 110 | 110 | 110 | 110 | 110 | 110 | 110 | 110 | 110 | 110 | 110 | 110 | 110 | 110 | 110 | 110 | 110 | 110 | 110 | 110 | 110 | 110 | 110 | 110 | 110 | 110 | 110 | 110 | 110 | 110 | 110 | 110 | 110 | 110 | 110 | 110 | 110 | 110 | 110 | 110 | 110 | 110 | 110 | 110 | 110 | 110 | 110 | 110 | 110 | 110 | 110 | 110 | 110 | 110 | 110 | 110 | 110 | 110 | 110 | 110 | 110 | 110 | 110 | 110 | 110 | 110 | 110 | 110 | 110 | 110 | 110 | 110 | 110 | 110 | 110 | 110 | 110 | 110 | 110 | 110 | 110 | 110 | 110 | 110 | 110 | 110 | 110 | 110 | 110 | 110 | 110 | 110 | 110 | 110 | 110 | 110 | 110 | 110 | 110 | 110 | 110 | 110 | 110 | 110 | 110 | 110 | 110 | 110 | 110 | 110 | 110 | 110 | 110 | 110 | 110 | 110 | 110 | 110 | 110 | 110 | 110 | 110 | 110 | 110 | 110 | 110 | 110 | 110 | 110 | 110 | 110 | 110 | 110 | 110 | 110 | 110 | 110 | 110 | 110 | 110 | 110 | 110 | 110 | 110 | 110 | 110 | 110 | 110 | 110 | 110 | 110 | 110 | 110 | 110 | 110 | 110 | 110 | 110 | 110 | 110 | 110 | 110 | 110 | 110 | 110 | 110 | 110 | 110 | 110 | 110 | 110 | 110 | 110 | 110 | 110 | 110 | 110 | 110 | 110 | 110 | 110 | 110 | 110 | 110 | 110 | 110 | 110 | 110 | 110 | 110 | 110 | 110 | 110 | 110 | 110 | 110 | 110 | 110 | 110 | 110 | 110 | 110 | 110 | 110 | 110 | 110 | 110 | 110 | 110 | 110 | 110 | 110 | 110 | 110 | 110 | 110 | 110 | 110 | 110 | 110 | 110 | 110 | 110 | 110 | 110 | 110 | 110 | 110 | 110 | 110 | 110 | 110 | 110 | 110 | 110 | 110 | 110 | 110 | 110 | 110 | 110 | 110 | 110 | 110 | 110 | 110 | 110 | 110 | 110 | 110 | 110 | 110 | 110 | 110 | 110 | 110 | 110 | 110 | 110 | 110 | 110 | 110 | 110 | 110 | 110 | 110 | 110 | 110 | 110 | 110 | 110 | 110 | 110 | 110 | 110 | 110 | 110 | 110 | 110 | 110 | 110 | 110 | 110 | 110 | 110 | 110 | 110 | 110 | 110 | 110 | 110 | 110 | 110 | 110 | 110 | 110 | 110 | 110 | 110 | 110 | 110 | 110 | 110 | 110 | 110 | 110 | 110 | 110 | 110 | 110 | 110 | 110 | 110 | 110 | 110 | 110 | 110 | 110 | 110 AVERAGE 196 WD PANL/CUSTOM

Exterior Walls
Year Built
Effective Year Built
Foundation
Roof Type
Roof Coverage
Flooring Type
Heating Type
Bedrooms 1928 2015 CONCRETE SLAB IRR/CUSTOM METAL CONC S/B GRND FCD/AIR DUCTED with 0% NONE Full Bathrooms Half Bathrooms Grade Number of Fire PI

CUSTOM

Code	Description	Sketch Area	Finished Area	Perimeter
OPX	EXC OPEN PORCH	36	0	24
FLA	FLOOR LIV AREA	1,104	1,104	312
OUU	OP PR UNFIN UL	236	0	76
OPF	OP PRCH FIN LL	48	0	32
PTO	PATIO	72	0	36
TOTAL		1.496	1 104	480

### Yard Items

Description	Year Built	Roll Year	Quantity	Units	Grade
RES POOL	1996	1997	1	270 SF	4
FENCES	1996	1997	1	948 SF	2
WOOD DECK	2010	2011	1	292 SF	2

### Sales

Sale Date	Sale Price	Instrument	Instrument Number	Deed Book	Deed Page	Sale Qualification	Vacant or Improved
1/13/2016	\$670,000	Warranty Deed		2779	2	02 - Qualified	Improved
12/8/2008	\$475,000	Warranty Deed		2391	1744	D - Unqualified	Improved
11/30/2006	\$350,000	Quit Claim Deed		2257	2250	J - Unqualified	Improved
8/16/2004	\$795,000	Warranty Deed		2040	2424	Q - Qualified	Improved
4/18/2002	\$87,500	Quit Claim Deed		1780	0370	K - Unqualified	Improved
2/1/1997	\$265,000	Warranty Deed		1442	0352	Q - Qualified	Improved
4/1/1987	\$135,000	Warranty Deed		1010	1293	Q - Qualified	Improved
5/1/1985	\$138,000	Warranty Deed		943	1246	U - Unqualified	Improved
3/1/1983	\$90,000	Warranty Deed		875	790	U - Unqualified	Improved
2/1/1970	\$12,000	Conversion Code		466	131	Q - Qualified	Improved

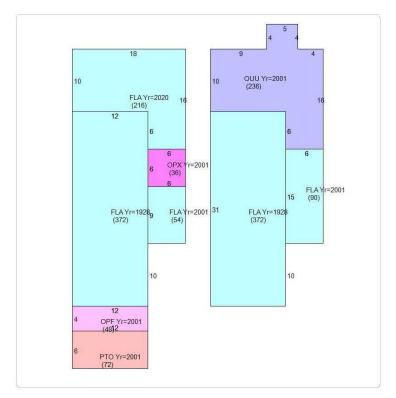
### Permits

N	Permit Type ♦	Amount <b>♦</b>	Date Completed <b>♦</b>	Date Issued 🕏	Number \$
ENCLOSE SPACE UNDER PORCH PER PL	Residential	\$43,461	10/28/2019	7/31/2019	18-0275
5 OUTLETS AND 2 EXISTING TO RMAIN PER	Residential	\$3,500	10/28/2019	7/31/2019	19-0439
INSTALL 2 12,000 BTU DUCTLESS MINI SPLIT SY		\$6,200	2/25/2011	2/10/2010	10-0436
REPLACE ROTTED PLYWOOD DECK SURFACE WITH NEW, APPLY NEW TILE DECK SU		\$2,400	2/25/2011	2/17/2009	09-0401
ROOF/ADDITIC	Residential	\$45,500	8/25/2002	4/23/2002	01-4026
FRENCH D	Residential	\$700	11/29/1999	5/26/1998	9801647
RENOVA	Residential	\$2,000	12/1/1997	10/1/1997	9703506
UPGRADE EXISTING SE	Residential	\$1,500	12/1/1997	10/1/1997	9703720
AW	Residential	\$800	12/1/1997	8/1/1997	9702567
ELECT	Residential	\$1,500	12/1/1997	8/1/1997	9702927
SWIMMING	Residential	\$15,000	12/1/1997	6/1/1997	9701937
Ĭ	Residential	\$1,800	12/1/1997	5/1/1997	9700615
UPSTAIRS	Residential	\$1,200	12/1/1997	5/1/1997	9701589
REPAINT	Residential	\$1	12/1/1997	3/1/1997	9700566
INSTALL SEC A	Residential	\$604	12/1/1997	3/1/1997	9700690
INSTALL 2 NEW/REPL	Residential	\$2,500	12/1/1997	3/1/1997	9700704
FENCE/REPAIRS TO F	Residential	\$1,600	12/1/1997	3/1/1997	9700901
RENOVA	Residential	\$850	12/1/1997	2/1/1997	9700403
ELECT	Residential	\$1,500	12/1/1997	2/1/1997	9700430
RENOVA	Residential	\$1	12/1/1997	2/1/1997	9700566
ELECT	Residential	\$1,700	12/1/1997	2/1/1997	9700616
MECHA	Residential	\$1,627	8/1/1996	5/1/1996	9601892
AW	Residential	\$900	12/1/1997	11/1/1907	9703771

View Tax Info

View Taxes for this Parcel

Sketches (click to enlarge)



### Photos





### Map



### TRIM Notice

2021 TRIM Notice (PDF)

2021 Notices Only

### $\textbf{No data available for the following modules:} Commercial Buildings. \\ \textbf{Mobile Home Buildings. Exemptions.}$

The Monroe County Property Appraiser's office maintains data on property within the County solely for the purpose of fulfilling its responsibility to secure a just valuation for ad valorem tax purposes of all property within the County. The Monroe County Property Appraiser's office cannot guarantee its accuracy for any other purpose. Likewise, data provided regarding one tax year may not be applicable in prior or subsequent years. By requesting such data, you hereby understand and agree that the

Schneider GEOSPATIAL

User Privacy Policy

Last Data Upload: 9/13/2021, 2:16:56 AM

Version 23.146