

RON DESANTIS GOVERNOR 1000 NW 111th Avenue Miami, FL 33172-5800 KEVIN J. THIBAULT, P.E. SECRETARY

May 27th, 2021

Kelly M. Crowe, P.E. CKW City Engineer The City of Key West P.O. BOX 1409 Key West, FL 33041-1409

SUBJECT: DONATION REQUEST FOR PERPETUAL EASEMENT(S)

Item/Segment No.: 250548-8

Managing District: Six F.A.P. No.: N/A

State Road No.: SR-A1A/S. Roosevelt BLVD

County: Monroe Parcel No. (s): 802

Greetings:

My name Mrs. Quivenia Lee and I am a Right of Way Agent with the Florida Department of Transportation (the Department). As you are aware the Department is planning an improvement project SR-A1A/South Roosevelt BLVD, in Monroe County, Florida (please see enclosed Project Fact Sheet for additional details).

In order to complete this project, the Department is requesting a Perpetual Easement Donation from the City of Key West. This requested area is being referred to as Parcel 802 consisting of 0.740 acres, more or less. The purpose of Perpetual Easement Parcel 802 is to construct, operate and implement a pump station system consisting of the pumps, wet well, generator, generator concrete pad, drainage wells, pollution control structure, electrical, mechanical, and communications components to address flooding of the State Road.

Pursuant to Section 337.25 and 337.29, Florida Statutes, the Department may accept donations of any land. Also pursuant to Section 337.29, Florida Statutes, by agreeing to the transfer or donation the above referenced parcel(s) the Miami-Dade County confirms that all applicable federal and state procedures and regulations were followed prior to the conveyance of said property.

Please accept this request for the Donation of the above referenced parcel(s) to the Florida Department of Transportation. I have attached the following documents for your review and to begin the process for approval:

- 1. Copy of the Letter of Intent from the City of Key West to the Florida Department of Transportation.
- 2. Project Fact Sheet
- 3. Easement Deed 802.1R for execution by the City of Key West
- 4. Donation Form
- 5. Sketch with Legal Description
- 6. Roadway Plans

I look forward to working together for the fulfillment of our Public Service mission. If you have a question or need additional information, please contact me, Quivenia Lee (Kiki), at (305) 470-5129 or QuiveniaShai.Lee@dot.state.fl.us. Thank you.

Sincerely,

Ouivenia S. Lee

Quivenia S. Lee (Kiki)
Senior Right of Way Agent
Florida Department of Transportation/FLAA
1000 Northwest 111th Avenue
District 6, Room 6105-B
Miami, FL 33172-5800

Enclosures Cc: File

Property Owner: The City of Key West

1. Copy of the Letter of Intent from the City of Key West to the Florida Department of Transportation.



Post Office Box 1409 Key West, FL 33041-1409 (305) 809-3700

Joaquin de la Cruz, P.E.
Project Manager - Consultant Management Office
Florida Department of Transportation, District 6
1000 NW 111 Avenue, Room 6247
Miami, FL 33172

Subject: South Roosevelt Boulevard (FM 250548-4) Pump Station Maintenance Agreement

Dear Mr. de la Cruz,

The purpose of this letter is to inform the Florida Department of Transportation (FDOT), District 6 that the City of Key West (CKW) intends to enter into maintenance agreement with FDOT for the operations and maintenance of a new pump station that is currently being designed by BCC Engineering in conjunction with the South Roosevelt Boulevard Reconstruction Project (FM 250548-4).

We look forward to working with FDOT staff to finalize the terms of the agreement as the project progresses through the design phase. The addition of the pump station along South Roosevelt Boulevard will be a tremendous improvement to help mitigate the effects of periodic flooding along South Roosevelt that both residents and visitors has been experiencing for years.

Sincerely.

OKANDA

Gregory W. Veliz City Manager

City of Key West

Cc: Steve McAlearney, CKW Director of Engineering John Paul Castro, CKW Director of Utilities

Kelly Crowe, P.E., CKW City Engineer

Daniel Iglesias, P.E., FDOT District 6 Director of Transportation Development

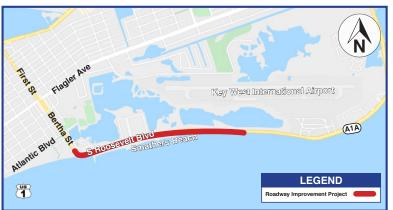
Key to the Caribbean - Average yearly temperature 77° F.

Property Owner: The City of Key West

2. Project Fact Sheet

Two New Roadway Improvement Projects are Coming Soon in Your Area

State Road (SR) A1A/South Roosevelt from Bertha Street to Smathers Street Project Identification Number: 250548-8-52-01 State Road (SR) A1A/South Roosevelt from Go Lane to SR 5/US 1/North Roosevelt Boulevard Project Identification Number: 446007-1-52-01





FOR MORE INFORMATION

If you have any questions or comments, please contact FDOT Community Outreach Specialist Rodolfo Roman by telephone at 786-519-7160 or by email at Roman@iscprgroup.com.









PUBLIC MEETING NOTIFICATION

FLORIDA DEPARTMENT OF TRANSPORTATION DISTRICT SIX

State Road (SR) A1A/South Roosevelt Boulevard From Bertha Street to Smathers Beach and from Go Lane to SR 5/US 1/ North Roosevelt Boulevard

Project Identification Numbers: 250548-8-52-01 and 446007-1-52-01

The Florida Department of Transportation (FDOT) is developing the design for two roadway improvement projects along SR A1A/South Roosevelt Boulevard from Bertha Street to Smathers Beach and from Go Lane to SR 5/US 1/North Roosevelt Boulevard, located in Monroe County.

PROJECT DETAILS

SR A1A/South Roosvelt Boulevard from Bertha Street to Smathers Beach

- Repaving and restriping the roadway
- Installing new signs and pavement markings
- Closing the retaining wall gaps at the beginning and end of the project limits
- Reconstructing the existing Promenade along the south side of SR A1A
- · Adding sidewalk along the northside
- Providing three pedestrain crossings with High-Intensity Activated Crosswalk (HAWK) pedestrain signals
- Elevating the roadway in specific locations
- Upgrading the drianage system and adding a pump station to address stormwater runoff

SR A1A/South Roosevelt Boulevard from Go Lane to SR 5/US 1/North Roosevelt

- · Repaving and restriping the roadway
- Upgrading curb ramps

ESTIMATED PROJECT COST

\$11.9 million (Combined)

PROJECT DATES

<u>SR A1A/South Roosvelt Boulevard from Bertha Street to Smathers Beach:</u> Work is expected to begin in October 2023 and last about 37 months.

SR A1A/South Roosevelt Boulevard from Go Lane to SR 5/US 1/

North Roosevelt: Work is expected to begin in December 2023 and last about five months

Please note that the construction duration is subject to change.

MUNICIPALITIES IN PROJECT AREA

City of Key West

POSSIBLE EFFECTS DURING CONSTRUCTION

Work will be done in phases to reduce the effects of construction on the community. Vehicular and pedestrain traffic will be impacted.

MAINTENANCE OF TRAFFIC

During construction, temporary lane closures will occur during construction. Flaggers will be used to control traffic flow. Pedestrian access will be maintained within the existing roadway. Access to businesses and residences will maintained within the existing roadway.

PUBLIC MEETING NOTICE: In order to offer you the opportunity to review these projects' design and answer your questions, we invite you to join us:

TIME AND DATE: 5 p.m. to 7 p.m., Wednesday, April 7, 2021

To participate in this Virtual Workshop from your computer, tablet, or smartphone please register using the following link:

https://attendee.gotowebinar.comregister/3413919145382432784
Or scan the QR code below:



Dial in number +1 (213) 929-42122 Access code: 147-590-192

Watch the meeting live online on the Monroe County website and on Monroe County TV Comcast Channel 77 or AT&T U-verse Channel 99.

In-Person Meeting
Key West City Hall
1300 White Street
Key West, FL 33040
To RSVP visit (Enter Website Link)



The meeting session will be in compliance with all current Centers for Disease Control and Prevention (CDC) guidelines and social distancing will be followed.

The meeting will consist of a formal presentation followed by an open discussion. Staff will be available to answer questions and provide assistance during the meeting. Questions will be responded to as time permits, in the order received. If your question is not responded to during the event, a response will be provided in writing following the meeting.

Public participation at this meeting is solicited without regard to race, color, national origin, age, sex, religion, disability or family status. Pursuant to the provisions of the Americans with Disabilities Act, any person requiring special accommodations to participate in this meeting is asked to advise the agency at least seven days before the meeting by contacting: Nicholas Danu, P.E. at 305-470-5219 or in writing: FDOT, 1000 NW 111 Avenue, Miami, FL 33172, email: Nicholas.Danu@dot.state. fl.us. If you are hearing or speech impaired, please contact the agency using the Florida Relay Service, 1-800-955-8771 (TDD) or 1-800-955-8770 (Voice).

Property Owner: The City of Key West

3. Easement Deed 802.1R for execution by the City of Key West

07-PE.13

This instrument prepared by, or under the direction of, Alicia Trujillo, Esq. District Six Chief Counsel State of Florida Department of Transportation 1000 N.W. 111th Avenue

000 N.W. 111th Avenue Parcel No. : 802.1R(5/26/2021)MF

Miami, Florida 33172 Item/Segment No. : 250548-8

April 30, 2021 – MF Managing District : 6

PERPETUAL EASEMENT

THIS EASEMENT Made the _____ day of ______, 20 _____, by **CITY OF KEY WEST**, a municipality of the State of Florida, Grantor, to the STATE OF FLORIDA DEPARTMENT OF TRANSPORTATION, its successors and assigns, Grantee.

WITNESSETH: That the Grantor for and in consideration of the sum of One Dollar and other valuable considerations paid, the receipt and sufficiency of which is hereby acknowledged, hereby grants unto the Grantee, its successors and assigns, a perpetual easement for the purpose of constructing, operating and implementing a pump station system consisting of the pumps, wet well, generator, generator concrete pad, drainage wells, pollution control structure, electrical, mechanical, and communications components to address flooding of the State Road, in, over, under, upon and through the following described land in Monroe County, Florida, viz:

Parcel 802 F.P. No. 250548-8

A portion of Tract 46, Part of Lands Formerly owned by Key West Improvement, Inc. according to the plat thereof, as recorded in Plat Book 4, at page 69, of the Public Records of Monroe County, Florida, lying and being in Section 4, Township 68 South, Range 25 East, Monroe County, Florida, more particularly described as follows:

Commence at the SW corner of said Tract 46; Thence N13°57'05"W along the westerly line of said Tract 46 for a distance of 18.00 feet to the point of intersection with the northerly Right of Way line State Road A-1-A / South Roosevelt Boulevard as recorded on ORB 2873, PG. 1062, said point also being the POINT OF BEGINNING of the hereinafter described parcel; Thence continue N13°57'05"W for a distance of 52.00 feet; Thence N76°02'55"E for a distance of 18.83 feet; Thence S13°57'05"E for a distance of 14.00 feet; Thence N76°02'55"E for a distance of 83.73 feet to a point of curvature of a circular curve concave to the South; Thence northeasterly and easterly along the arc of said curve to the Right, having a radius of 1,800.12 feet and a central angle of 05°13'04" for a distance of 163.93 feet to the point of tangency; Thence N81°15'59"E for a distance of 579.04 feet to a point of intersection with the East line of said Tract 46; Thence S01°33'05"E along the previously described East line of said Tract 46 for a distance of 38.30 feet to a point of intersection with the northerly Right of Way line State Road A-1-A / South Roosevelt Boulevard as recorded on ORB 2873, PG. 1062; Thence along the previously described northerly Right of Way line State Road A-1-A / South Roosevelt Boulevard for the following three courses; (1) Thence S81°15'59"W for a distance of 574.25 feet to a point of curvature of a circular curve concave to the South; (2) Thence Southwesterly and Southerly along the arc of said curve to the left, having a radius of 1,762.12 feet and a central angle of 05°13'04" for a distance of 160.48 feet; (3) Thence S76°02'55"W for a distance of 102.57 feet to the POINT OF BEGINNING.

Containing 0.740 acres, more or less.

Carlos E. Alonso

Professional Surveyor & Mapper No. 6669

Licensed Business: LB-2439

AS SHOWN ON EXHIBIT "A", ATTACHED HERETO AND MADE A PART HEREOF

TO HAVE AND TO HOLD the same unto said Grantee, its successors and assigns forever, and the Grantor will defend the title to said lands against all persons claiming by, through or under said Grantor.

IN WITNESS WHEREOF, the said Grantor has caused these presents to be executed in its name by its Mayor, and its seal to be hereto affixed, attested by its City Clerk, the date first above written.

ATTEST:	CITY OF KEY WEST
Its City Clerk	Ву:
	Its Mayor
	Address
	Audiess
STATE OF FLORIDA	
COUNTY OF	
The foregoing instrument was acknontarization, this day of	owledged before me by means of [] physical presence or [] onling
Mayor, who is personally known to me or wh	o has produced as identification
Notary Stamp	
	(Signature of person taking acknowledgment)
	(Type, print or stamp name under signature) Title or rank and serial number, if any:

EXHIBIT "A"

LEGAL DESCRIPTION - PARCEL 802

A portion of Tract 46, Part of Lands Formerly owned by Key West Improvement, Inc. according to the plat thereof, as recorded in Plat Book 4, at page 69, of the Public Records of Monroe County, Florida, lying and being in Section 4, Township 68 South, Range 25 East, Monroe County, Florida, more particularly described as follows:

Commence at the SW corner of said Tract 46; Thence N13°57'05"W along the westerly line of said Tract 46 for a distance of 18.00 feet to the point of intersection with the northerly Right of Way line State Road A-1-A / South Roosevelt Boulevard as recorded on ORB 2873, PG. 1062, said point also being the POINT OF BEGINNING of the hereinafter described parcel; Thence continue N13°57'05"W for a distance of 52.00 feet; Thence N76°02'55"E for a distance of 18.83 feet; Thence S13°57'05"E for a distance of 14.00 feet; Thence N76°02'55"E for a distance of 83.73 feet to a point of curvature of a circular curve concave to the South; Thence northeasterly and easterly along the arc of said curve to the Right, having a radius of 1,800.12 feet and a central angle of 05°13'04" for a distance of 163.93 feet to the point of tangency; Thence N81°15'59"E for a distance of 579.04 feet to a point of intersection with the East line of said Tract 46; Thence S01°33'05"E along the previously described East line of said Tract 46 for a distance of 38.30 feet to a point of intersection with the northerly Right of Way line State Road A-1-A / South Roosevelt Boulevard as recorded on ORB 2873, PG. 1062; Thence along the previously described northerly Right of Way line State Road A-1-A / South Roosevelt Boulevard for the following three courses; (1) Thence S81°15'59"W for a distance of 574.25 feet to a point of curvature of a circular curve concave to the South; (2) Thence Southwesterly and Southerly along the arc of said curve to the left, having a radius of 1,762.12 feet and a central angle of 05°13'04" for a distance of 160.48 feet; (3) Thence S76°02'55"W for a distance of 102.57 feet to the POINT OF BEGINNING.

Containing 0.740 acres, more or less.

Containing 0.740 acres, more or less.

SURVEYOR'S NOTES:

- Bearings and coordinates are relative to the State Plane Coordinate System, Florida East Zone (901), Transverse Mercator Projection, North American Datum 1983 (NAD83), 2011 adjustment, where the ፱ of survey of State Road A-1-A / South Roosevelt Boulevard bears N76°02'55"E.
- Additions and/or deletions to survey maps, sketches or reports by any party other than the signing party are prohibited without the written consent of the signing party.
- Not valid without the signature and original raised seal of a Florida Licensed Surveyor and Mapper.
- This Parcel Sketch and Legal is supported by a Florida Department of Transportation Right-of-Way Map for State Road A-1-A, Section 90003 dated June 23rd, 2000 and Right-of-Way Map for State Road A-1-A (South Roosevelt Boulevard), prepared by Manuel G. Vera and Associates Inc., Financial Project Identification Number 250548-8-52-01.
- Baseline of Survey and Right of Way Lines shown on this Sketch and Legal are based on a Right of Way Map of State Road A-1-A / South Roosevelt Boulevard, provided by Florida Department of Transportation, District VI.
- This sketch is intended to be displayed at the stated graphic scales in english units of measurements as depicted on the survey map. Attention is directed to the fact that said sketch may be altered in scale by reproduction and must be considered when obtaining scaled data.
- All stations and offsets refer to the Baseline of Survey.
- Title Search 14-708-119 from Paramount Title Services Inc., dated October 6, 2014.
- I hereby certify that the Sketch and Legal Description was prepared under my direction and that said Sketch and Legal Description is in compliance with Chapter 5J-17, Florida Administrative Code, pursuant to Section 472.027, Florida Statutes.

- Manuel G. Vera & Associates, Inc. does carry Professional Liability Insurance for Surveying and Mapping Services.

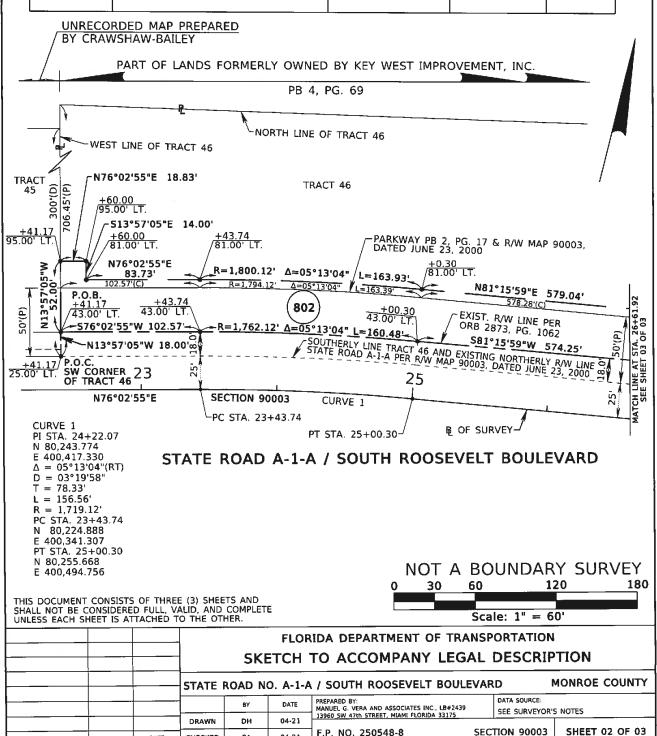
LEGEND: DELTA BASE LINE CENTER LINE CALCULATED DEFLECTION ANGLE F.P. NO FINANCIAL PROJECT NUMBER ORB - OFFICIAL RECORD BOOK SEC SECTION TWP TOWNSHIP RGE RANGE EXIST EXISTING L - LENGTH PB - PLAT BOOK PC - POINT OF CURVATURE PG PAGE P.O.B POINT OF BEGINNING P.O.C POINT OF BEGINNING P.O.C POINT OF COMMENCEMENT PI - POINT OF INTERSECTION	PT - POINT OF TANGENCY (P) - PLAT R - RADIUS T - TANGENT NO NUMBER LB LICENSED BUSINESS LT LEFT (D) - DEED SQ. FT SQUARE FEET SR - STATE ROAD R/W - RIGHT OF WAY P - PROPERTY LINE - SPRING LINE 802 - PARCEL NUMBER	Carlos E. Alonso- Professional Surveyor, & Mapper Florida Certificate-No. 6569 Licensed Business: 18-2439 13960 SW 47th Street Miami, Florida 33175 NOT A BOUNDARY SURVEY
PI - POINT OF INTERSECTION	- PARCEL NUMBER	NOT A BOUNDARY SURVEY

l			$\overline{}$	<u>′</u>		110171		11 3011121					
			-	FLORIDA DEPARTMENT OF TRANSPORTATION SKETCH TO ACCOMPANY LEGAL DESCRIPTION									
			STATE ROAD NO. A-1-A / SOUTH ROOSEVELT BOULEVARD MONROE COUNT										
				BY	DATE	PREPARED BY: MANUEL G. VERA AND ASSOCIATES INC., LB#2439	DATA SOURCE: SEE SURVEYOR*	S NOTES					
			DRAWN	DH	04-21	13960 SW 47th STREET, MIAMI FLORIDA 33175							
REVISION	BY	DATE	CHECKED	CA	04-21	F.P. NO. 250548-8	SECTION 90003	SHEET 01 OF 03					

EXHIBIT "A" PARCEL 802

SW 1/4 SECTION 4, TOWNSHIP 68 S., RANGE 25 E. MONROE COUNTY, FLORIDA

PARCEL NO.	OWNER'S NAME	PARCEL AREA	REMAINDER	COMMENTS
802	CITY OF KEY WEST	± 0.740 ACRES	N/A	



CHECKED

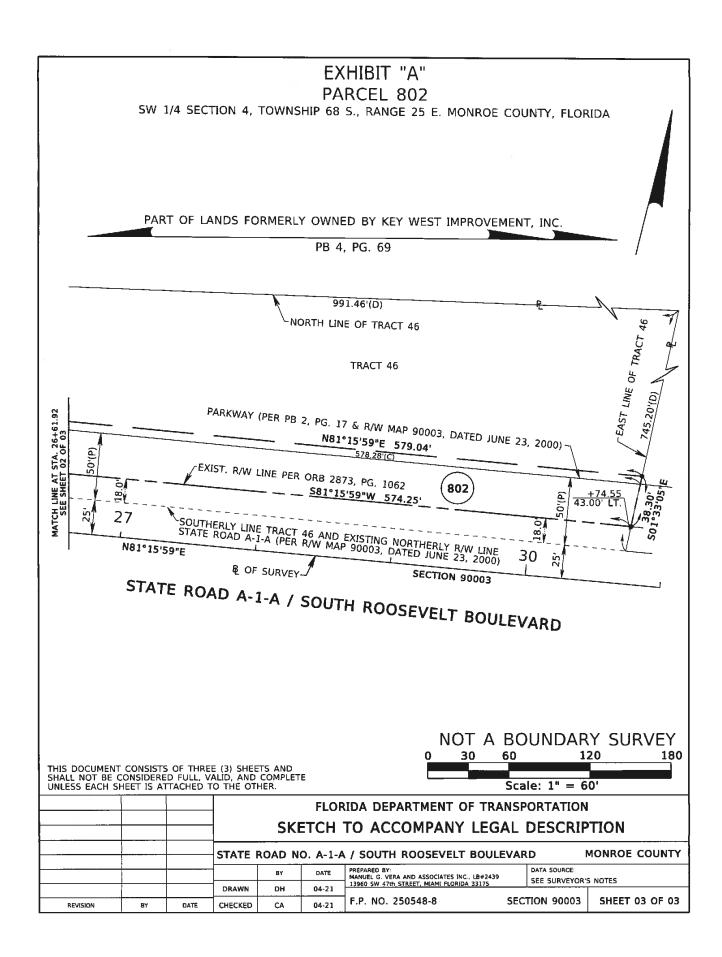
DATE

REVISION

CA

04-21

F.P. NO. 250548-8



Property Owner: The City of Key West

4. Donation Form



RON DESANTIS **GOVERNOR**

May 27th, 2021

1000 NW 111th Avenue, Room 6105-B Miami, FL 33172

KEVIN J. THIBAULT, P.E. **SECRETARY**

250548-8

Donation of Property to the Florida Department of Transportation

ITEM/SEGMENT NO.:

The City of Key West	MANAGING DISTRICT:	6
P.O. BOX 1409 Key West, FL 33041-1409	F.A.P. NO.:	N/A
	STATE ROAD NO.:	SR-A1A/S. Roosevelt BLVD
	COUNTY:	Monroe
	PARCEL NO.:	802
	INTEREST CONVEYED:	Perpetual Easement
This is to advise that the undersigned, as owner of the Right of Way maps for referenced project, desires to State of Florida for the use and benefit of the Florida. The undersigned hereby acknowledges that he/she he to have the referenced property or property interest a inspection of the property, to receive full compensation for reasonable fees and costs incurred, if any. Having unless otherwise noted below.	make a voluntary donation of sa Department of Transportation. as been fully advised by a Dep ppraised, to accompany the ap on for the above referenced pro	aid property or property interest to the artment representative of his/her right praiser during the appraisal perty, and to receive reimbursement
	Owner's Signature	
	Type or Print Property Ov	vner's Name
	Street Address	
	City, State, Zip Code	
	Oily, State, Zip Code	
	Date	



INSTRUCTIONS FOR COMPLETION OF THE DONATION OF PROPERTY TO THE FLORIDA DEPARTMENT OF TRANSPORTATION (FORM 575-030-12)

This form should be printed on official DOT letterhead.

DATE AND INSIDE ADDRESS:	Space is provided for a date and inside address of th	e property owner.
--------------------------	---	-------------------

PROJECT/PARCEL The following information can be located in the legal documents and Right of Way map for each project and is required on official Department forms:

Item/Segment No. Managing District F.A.P. No.

State Road No. County Parcel No.

OWNER'S SIGNATURE BLOCK: The owner must sign and provide an address and date before the Department

can accept the donation.

ORIGINAL: Parcel File

COPIES: Owner(s)

Property Owner: The City of Key West

5. Sketch with Legal Description

LEGAL DESCRIPTION - PARCEL 802

EXHIBIT "A"

A portion of Tract 46, Part of Lands Formerly owned by Key West Improvement, Inc. according to the plat thereof, as recorded in Plat Book 4, at page 69, of the Public Records of Monroe County, Florida, lying and being in Section 4, Township 68 South, Range 25 East, Monroe County, Florida, more particularly described as follows:

Commence at the SW corner of said Tract 46; Thence N13°57'05"W along the westerly line of said Tract 46 for a distance of 18.00 feet to the point of intersection with the northerly Right of Way line State Road A-1-A / South Roosevelt Boulevard as recorded on ORB 2873, PG. 1062, said point also being the POINT OF BEGINNING of the hereinafter described parcel; Thence continue N13°57'05"W for a distance of 52.00 feet; Thence N76°02'55"E for a distance of 18.83 feet; Thence S13°57'05"E for a distance of 14.00 feet; Thence N76°02'55"E for a distance of 83.73 feet to a point of curvature of a circular curve concave to the South; Thence northeasterly and easterly along the arc of said curve to the Right, having a radius of 1,800.12 feet and a central angle of 05°13'04" for a distance of 163.93 feet to the point of tangency; Thence N81°15'59"E for a distance of 579.04 feet to a point of intersection with the reet to the point of tangency; Thence N81°15'59"E for a distance of 579.04 feet to a point of intersection with the East line of said Tract 46; Thence S01°33'05"E along the previously described East line of said Tract 46 for a distance of 38.30 feet to a point of intersection with the northerly Right of Way line State Road A-1-A / South Roosevelt Boulevard as recorded on ORB 2873, PG. 1062; Thence along the previously described northerly Right of Way line State Road A-1-A / South Roosevelt Boulevard for the following three courses; (1) Thence S81°15'59"W for a distance of 574.25 feet to a point of curvature of a circular curve concave to the South; (2) Thence Southwesterly and Southerly along the arc of said curve to the left, having a radius of 1,762.12 feet and a central angle of 05°13'04" for a distance of 160.48 feet; (3) Thence S76°02'55"W for a distance of 102.57 feet to the POINT OF BEGINNING.

Containing 0.740 acres, more or less.

SURVEYOR'S NOTES:

- Bearings and coordinates are relative to the State Plane Coordinate System, Florida East Zone (901), Transverse Mercator Projection, North American Datum 1983 (NAD83), 2011 adjustment, where the B of survey of State Road A-1-A / South Roosevelt Boulevard bears N76°02'55"E.
- Additions and/or deletions to survey maps, sketches or reports by any party other than the signing party are prohibited without the written consent of the signing party.
- Not valid without the signature and original raised seal of a Florida Licensed Surveyor and Mapper.
- This Parcel Sketch and Legal is supported by a Florida Department of Transportation Right-of-Way Map for State Road A-1-A, Section 90003 dated June 23rd, 2000 and Right-of-Way Map for State Road A-1-A (South Roosevelt Boulevard), prepared by Manuel G. Vera and Associates Inc., Financial Project Identification Number 250548-8-52-01.
- Baseline of Survey and Right of Way Lines shown on this Sketch and Legal are based on a Right of Way Map of State Road A-1-A / South Roosevelt Boulevard, provided by Florida Department of Transportation, District VI.
- This sketch is intended to be displayed at the stated graphic scales in english units of measurements as depicted on the survey map. Attention is directed to the fact that said sketch may be altered in scale by reproduction and must be considered when obtaining scaled data.
- All stations and offsets refer to the Baseline of Survey.
- Title Search 14-708-119 from Paramount Title Services Inc., dated October 6, 2014.
- I hereby certify that the Sketch and Legal Description was prepared under my direction and that said Sketch and Legal Description is in compliance with Chapter 5J-17, Florida Administrative Code, pursuant to Section 472.027, Florida Statutes.

- Manuel G. Vera & Associates, Inc. does carry Professional Liability Insurance for Surveying and Mapping Services.

he history for LEGEND: - DELTA Δ () () - BASE LINE - POINT OF TANGENCY PT (1) - CENTER LINE (P) - PLAT 1-29-202/ - CALCULATED R - RADIUS - DEFLECTION ANGLE - TANGENT F.P. NO. - FINANCIAL PROJECT NUMBER Т 60 - OFFICIAL RECORD BOOK ORB No. - NUMBER SEC. - SECTION - LICENSED BUSINESS LB. TWP. TOWNSHIP Carlos E. Alonso- n - 9 IT. - LEFT RGE. - RANGE Licensed Business: 18-2439

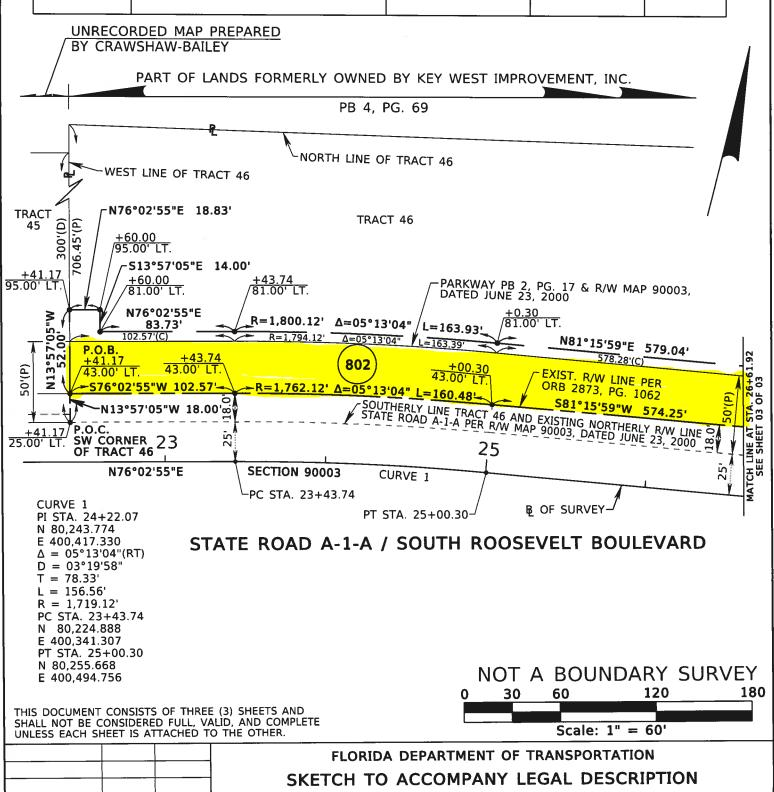
13960 SW 47th Street
Miami, Florida 33175 (D) - DEED EXIST. - EXISTING SQ. FT. - SQUARE FEET LENGTH PLAT BOOK - STATE ROAD PB SR PC - POINT OF CURVATURE - RIGHT OF WAY R/W PG. - PAGE - PROPERTY LINE P - POINT OF BEGINNING P.O.B. - SPRING LINE P.O.C. - POINT OF COMMENCEMENT - POINT OF INTERSECTION NOT A BOUNDARY SURVEY 802 - PARCEL NUMBER

				FLORIDA DEPARTMENT OF TRANSPORTATION SKETCH TO ACCOMPANY LEGAL DESCRIPTION									
			STATE F	STATE ROAD NO. A-1-A / SOUTH ROOSEVELT BOULEVARD MONROE COUNTY									
				BY	DATE	PREPARED BY: MANUEL G. VERA AND ASSOCIATES INC., LB#2439	DATA SOURCE: SEE SURVEYOR	'S NOTES					
			DRAWN	DH	04-21	13960 SW 47th STREET, MIAMI FLORIDA 33175							
REVISION	BY	DATE	CHECKED	CA	04-21	F.P. NO. 250548-8	SECTION 90003	SHEET 01 OF 03					

EXHIBIT "A" PARCEL 802

SW 1/4 SECTION 4, TOWNSHIP 68 S., RANGE 25 E. MONROE COUNTY, FLORIDA

PARCEL NO.	OWNER'S NAME	PARCEL AREA	REMAINDER	COMMENTS
802	CITY OF KEY WEST	± 0.740 ACRES	N/A	
UNRECOR	RDED MAP PREPARED		•	



				FLORIDA DEPARTMENT OF TRANSPORTATION SKETCH TO ACCOMPANY LEGAL DESCRIPTION									
			STATE F	ROAD N	O. A-1-A	\ / SOUTH ROOSEVELT BOULE\	ARD N	ONROE COUNTY					
		<u> </u>		BY	DATE	PREPARED BY: MANUEL G. VERA AND ASSOCIATES INC., LB#2439	DATA SOURCE: SEE SURVEYOR'S	NOTES					
			DRAWN	DH	04-21	13960 SW 47th STREET, MIAMI FLORIDA 33175							
REVISION	BY	DATE	CHECKED	CA	04-21	F.P. NO. 250548-8	SECTION 90003	SHEET 02 OF 03					

EXHIBIT "A" PARCEL 802

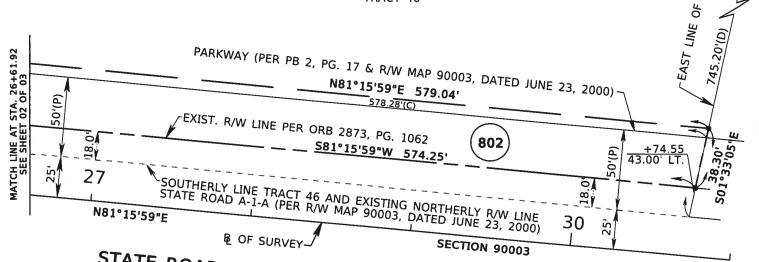
SW 1/4 SECTION 4, TOWNSHIP 68 S., RANGE 25 E. MONROE COUNTY, FLORIDA

PART OF LANDS FORMERLY OWNED BY KEY WEST IMPROVEMENT, INC.

PB 4, PG. 69

991.46'(D) NORTH LINE OF TRACT 46

TRACT 46



STATE ROAD A-1-A / SOUTH ROOSEVELT BOULEVARD

NOT A BOUNDARY SURVEY
30 60 120 180

0 30 60 120 Scale: 1" = 60'

THIS DOCUMENT CONSISTS OF THREE (3) SHEETS AND SHALL NOT BE CONSIDERED FULL, VALID, AND COMPLETE UNLESS EACH SHEET IS ATTACHED TO THE OTHER.

			SKETCH TO ACCOMPANY LEGAL DESCRIPTION									
			STATE ROAD NO. A-1-A / SOUTH ROOSEVELT BOULEVARD MONROE COUNTY									
				BY	DATE	PREPARED BY: MANUEL G. VERA AND ASSOCIATES INC., LB#2439	DATA SOURCE:	NOTES				
			DRAWN	DH	04-21	13960 SW 47th STREET, MIAMI FLORIDA 33175	SEE SURVETOR	3 NOTES				
REVISION	BY	DATE	CHECKED	CA	04-21	F.P. NO. 250548-8 SEC	CTION 90003	SHEET 03 OF 03				

Property Owner: The City of Key West

6. Roadway Plans

